# Ilinois Department of Transportation

# Section 4(f) De Minimis Documentation

MeadowHill Park Northbrook Park District

# AT MAPLE AVENUE



P-91-185-17 Village of Northbrook Cook County, Illinois

Illinois Department of Transportation
Office of Highways Project Implementation
District One
July 2023



# **TABLE OF CONTENTS**

ITEM					
I MINIMIS DOCUMENTATION					
Project Description	1				
Section 4(f) Resources	1				
Description and Intended Section 4 (f) Resource Use	2				
Description of Efforts to Avoid, Minimize, & Mitigate or Enhance Resource	3				
Evidence of Opportunity for Public Review and Comment	4				
Evidence of Coordination with Official(s) with Jurisdiction (OWJ)	4				
Supporting Documentation	5				
	Project Description Section 4(f) Resources Description and Intended Section 4 (f) Resource Use Description of Efforts to Avoid, Minimize,& Mitigate or Enhance Resource Evidence of Opportunity for Public Review and Comment Evidence of Coordination with Official(s) with Jurisdiction (OWJ)				

#### 1. Project Description

a. **Project Number:** P-91-185-17

**b. Project Name:** Illinois Route 43 at Maple Avenue

**c. Project Location:** Illinois Route 43 at Maple Avenue within the Village of Northbrook, Cook County

- **d. Project Type:** Intersection improvement. The scope of work consists of roadway widening to accommodate a northbound left turn at Maple Avenue, 4-ft HMA shoulder installation, drainage improvements, new swale installation, curb and gutter installation, ADA curb ramps improvement, and a 10-foot side-path along the project limits. Additional improvements include APS push buttons installation at IL 43 and Voltz Road, traffic signal modernization at IL 43 and Walters Avenue.
- e. Project Length: 0.36 miles (1,900-ft)
- f. NEPA Class of Action: State Approved Categorical Exclusion
- g. Purpose and Need of the Project: The purpose of this project is to improve safety, mobility and access to Maple Avenue. The improvement is needed in order to provide safe channelization needed to allow for vehicles turning into Maple Avenue access the Northbrook Junior High School, Meadowhill Park, and adjoining neighborhood. Currently vehicles must stop on IL 43 which causes queueing and an increased likelihood of rear end crashes occurring due to this stopping condition. At this intersection, 67% of the vehicular crashes are rear end crashes.
- h. Project Status: The Illinois Department of Transportation (Department) is currently engaged in a preliminary engineering and environmental study (Phase I) in accordance with State and Federal requirements. This improvement is not currently included in the Department's FY 2023-2028 Proposed Highway Improvement Program. However, this project will be included in the Department's priorities for future funding consideration among similar improvement needs throughout the region.

#### 2. <u>Section 4(f) Resources</u>

- a. Resource Type: Public Park
- **b.** Resource Name: Meadowhill Park
- **c. Official with Jurisdiction (OWJ):** Northbrook Park District, Park and Planning Department. 545 Academy Drive, Northbrook, IL 60062
- **d. Description of role/significance in the community:** This recreation area is 32.8 acres in size. Recreational activities allowed at Meadowhill Park are: Athletics (baseball, soccer), Teams Challenge Course, Climbing Wall, Aquatic Park, Inline/Ice Hockey Rink, basketball, Velodrome (Bike racing), walking/biking path. The existing and planned facilities include an Aquatic Center and 2 indoor programming facilities.

#### 3. <u>Description of Intended Section 4(f) Resource Use</u>

- a) **Type and Acres of Impact**: 0.852 acres
  - i. Fee-Simple (Proposed ROW) Acquisition: 0.15 acres for roadway widening to add a left turn lane on IL 43 to access the Northbrook Junior High School and Meadowhill Park as well as residences to the west, re-grading front slopes along the west side of Illinois Route 43 south of Maple Avenue, and ADA curb ramp improvement at the southwest corner of Maple Avenue. This portion of the Meadowhill Park, consists mostly of grass, bushes and trees, will be used to re-grade the front slope to match the existing condition with an acceptable recovery slope for future maintenance needs.
  - ii. Permanent Easement: 0.702 acres for installation and future maintenance of the proposed shared-use path along the west side of Illinois Route 43 south of Maple Avenue, as requested by the Village of Northbrook. This portion of MeadowHill Park consist of grass.
- b) **Existing Function of Impacted Areas**: The impacted areas are located adjacent to Illinois Route 43 south of Maple Avenue, away from recreational facilities and amenities. The impacted area is landscaped with trees and shrubs and functions as frontage to the remaining part of the park and buffers the property from the adjacent roadway.
- c) Description of the relationship of the impacted area to the Section 4(f) function and significance of the resource: The proposed installation of a shared-use path on the Park's property will enhance the recreational and public features of the MeadowHill Park facility by providing additional access and recreational facilities for bicycles and pedestrians.

# 4. <u>Description of Efforts to Avoid, Minimize, and Mitigate or Enhance the</u> Resource

#### a. Avoidance and minimization efforts made and benefits to resource:

Implementation of the proposed improvements will have impacts to Meadowhill Park property within the project limits. These impacts are unavoidable due to the topography in the area. Several alternatives were evaluated to minimize impacts.

#### No Action:

The No Action alternative while addressing the need to eliminate 4(f) land is not feasible or prudent since it would not address the existing safety hazards and operational deficiencies at the intersection. If the intersection of Illinois Route 43 at Maple Avenue remains in its current configuration, the frequency of crashes at the intersection is anticipated to worsen with time as traffic volumes increase. Not providing the shared-use path would avoid temporary impacts to the resource but it would not provide improved access to the facility by bicycles and pedestrians in the community.

#### Improve the Roadway without utilizing adjacent Section 4(f) Land:

It is not feasible to construct the proposed improvement at the intersection of Illinois Route 43 at Maple Avenue without impacting Meadowhill Park property. The intersection is at 60-degree skewed angle and is surrounded by MeadowHill Park property at the southwest quadrant. The use of MeadowHill Park land is necessary to accommodate the roadway widening for the proposed left turn and the installation of 10-foot sidepath. The improvements are required to address safety, mobility, and operational problems at the intersection. Shifting the roadway east, away from the MeadowHill Park, would impact numerous residential properties, provide a substandard roadway alignment and not provide public access to the park by bicycle or walking.

<u>Alternatives of the proposed improvement</u>: The proposed improvement includes a new northbound left-turn lane along IL 43 adjacent to the public park and the installation of a 10-ft shared-use path along the west side of IL 43 from Maple Avenue to north of Voltz Road.

#### b. Commitments for Mitigation or Enhancement:

The impacted areas contain 10 trees on MeadowHill Park property that are proposed to be removed, which will be replaced according to Department Policy D&E-18 Preservation and Replacement of Trees. Tree replacement provides an opportunity to replant trees that will enhance the quality of the park. A

landscaping plan will be prepared during Phase II, which can be coordinated with Northbrook Park District.

The Department will contact Northbrook Park District prior to the start of construction to inform them of the initiation of construction activities near their properties. A commitment will be included in the project report as follows: "The Construction Resident Engineer will contact Northbrook Park District prior to the start of construction to inform them of the initiation of construction activities near their properties."

#### 5. Evidence of Opportunity for Public Review and Comment:

- a. **Type of public availability**: The public was afforded the opportunity to review and comment on the effects of the project on District property as advertised on Daily Herald from September 14<sup>th</sup> to October 5th, 2022, and Northbrook Star from September 15 to October 6<sup>th</sup>, 2022. The comments period was from September 14<sup>th</sup> to October 14<sup>th</sup>, 2022. The Section 4(f) documentation was available for public viewing during the comment period at the Department (201 W. Center Court, Schaumburg, IL 60196). The documentation was also available for review on the Department's website at <a href="https://idot.illinois.gov/transportation-system/environment.html">https://idot.illinois.gov/transportation-system/environment.html</a>. Comments could be made by e-mail through the Department's website by clicking on the link above.
- b. **Summary of Comments:** No public comments regarding the Section 4(f) properties were received.

#### 6. Evidence of Coordination with Official(s) with Jurisdiction (OWJ)

The following evidence of coordination is found in Appendix B:

- a. July 11, 2023 FHWA Section 4(f) De Minimis Concurrence
- b. June 14, 2023 Signed Section 4f Concurrence Letter from Northbrook Park
- c. March 22, 2023 Support Letter from Northbrook School District 28
- d. December 9, 2021 Coordination meeting with IDOT, Northbrook Park District, Village of Northbrook and Northbrook Junior High School
- e. October 29, 2019 Northbrook Park District response letter dated October 3, 2019
- f. October 3, 2019 IDOT initial coordination letter to Northbrook Park District

# 7. Supporting Documentation

Appendix A- Exhibits

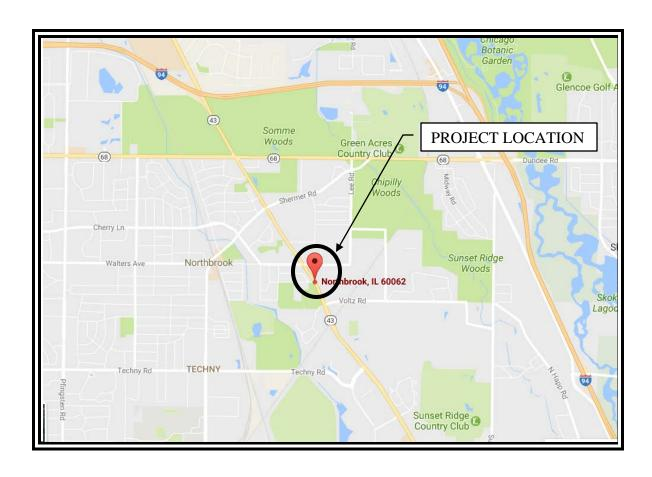
- **a.** Project Location Map (Exhibit 1).
- **b.** Aerial View (Exhibit 2)
- **c.** Section 4(f) Impact Exhibit (Exhibit 3)
- **d.** Proposed Improvements

Appendix B – Coordination

Appendix C – Public Review

Appendix A Exhibits

# LOCATION MAP



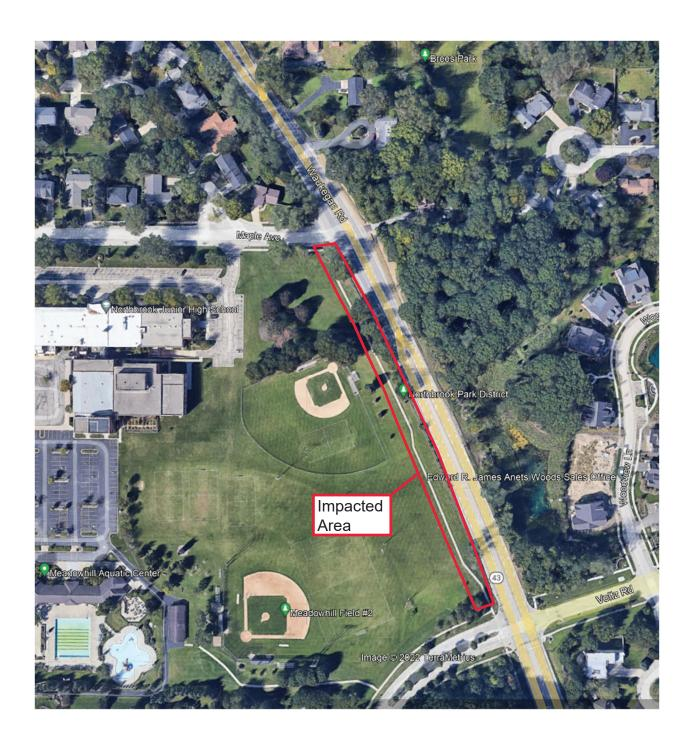
Route: IL Route 43 (Waukegan Rd.)

Limits: at Maple Ave.

**County: Cook** 

N

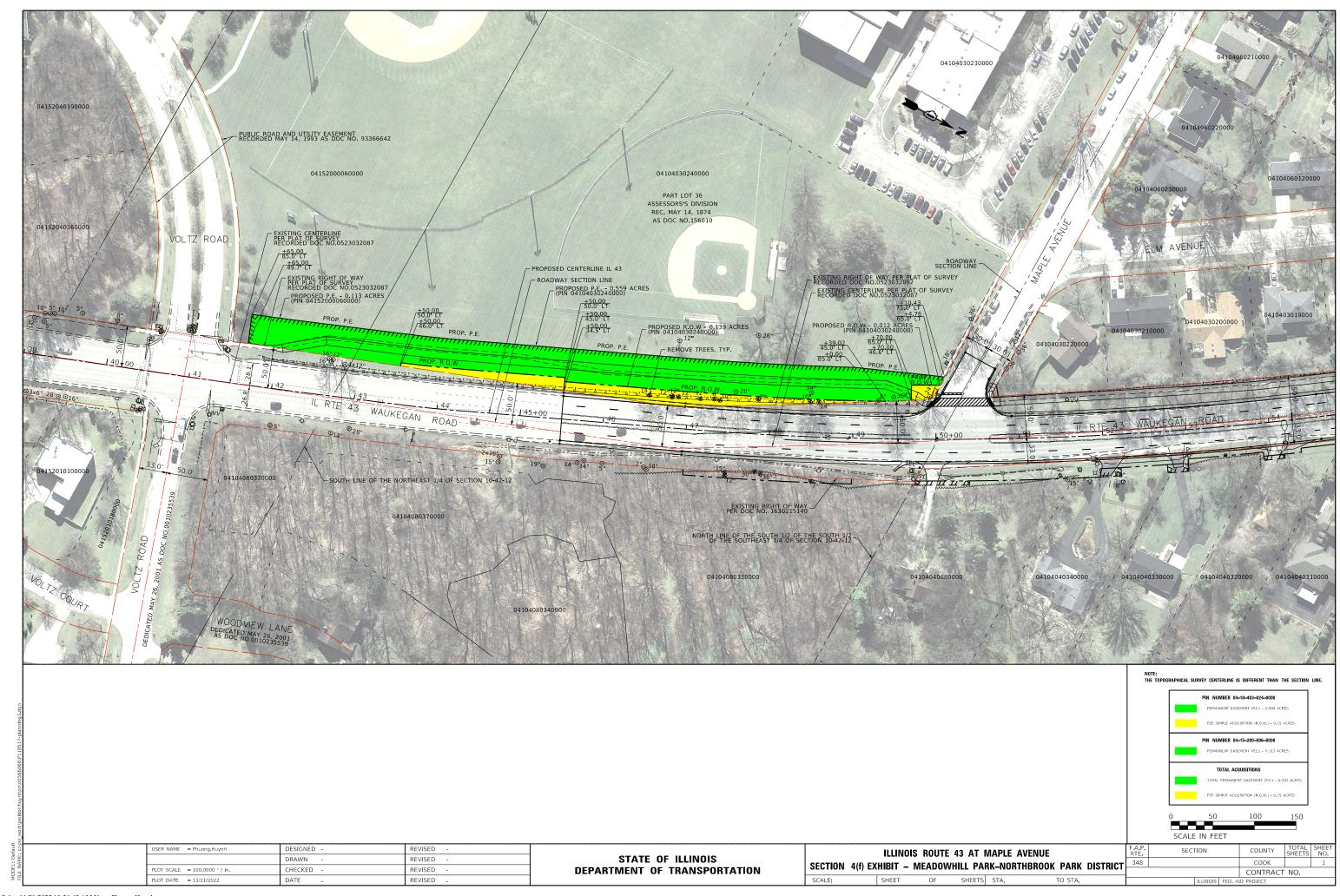
P-91-185-17

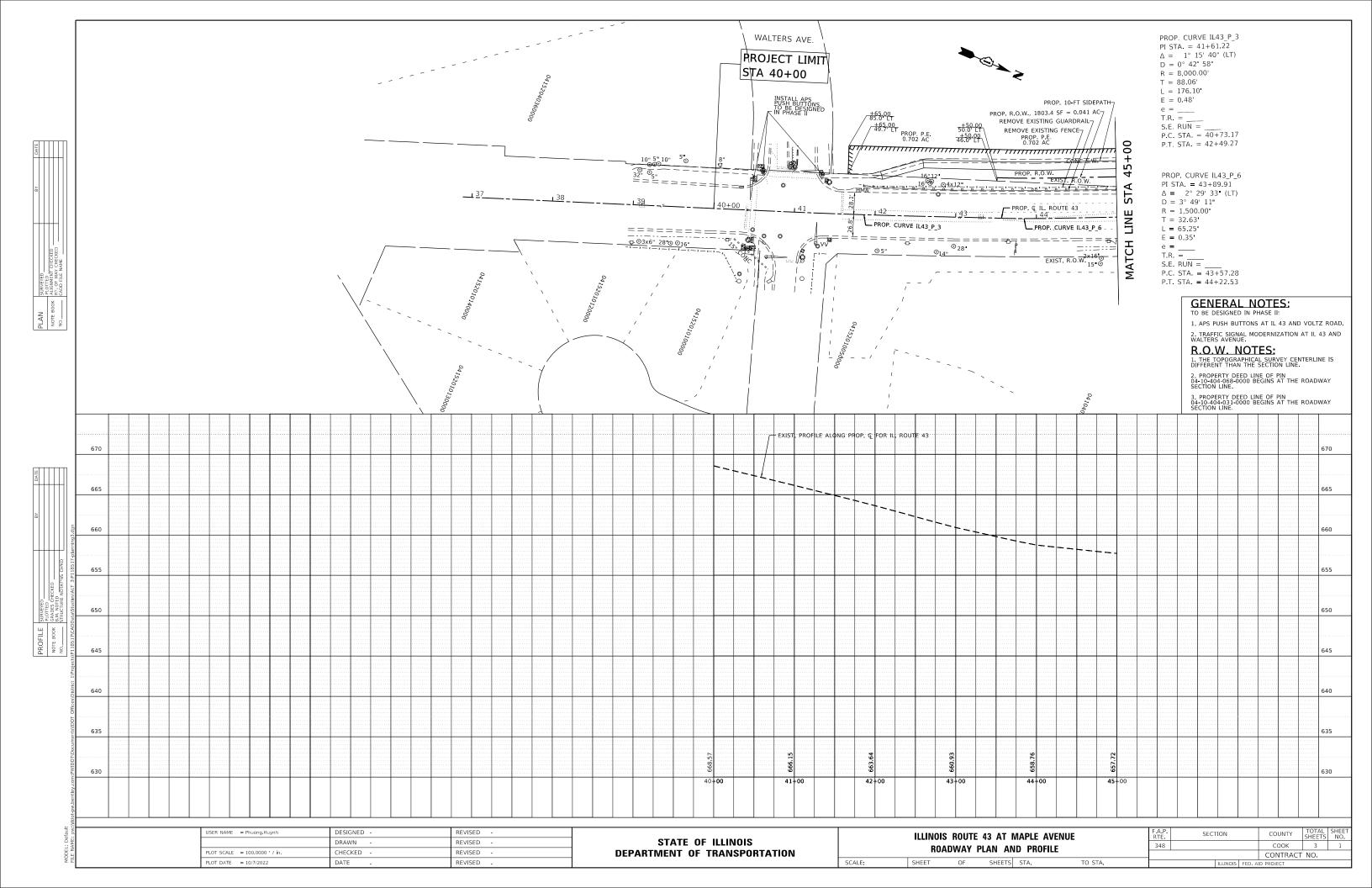


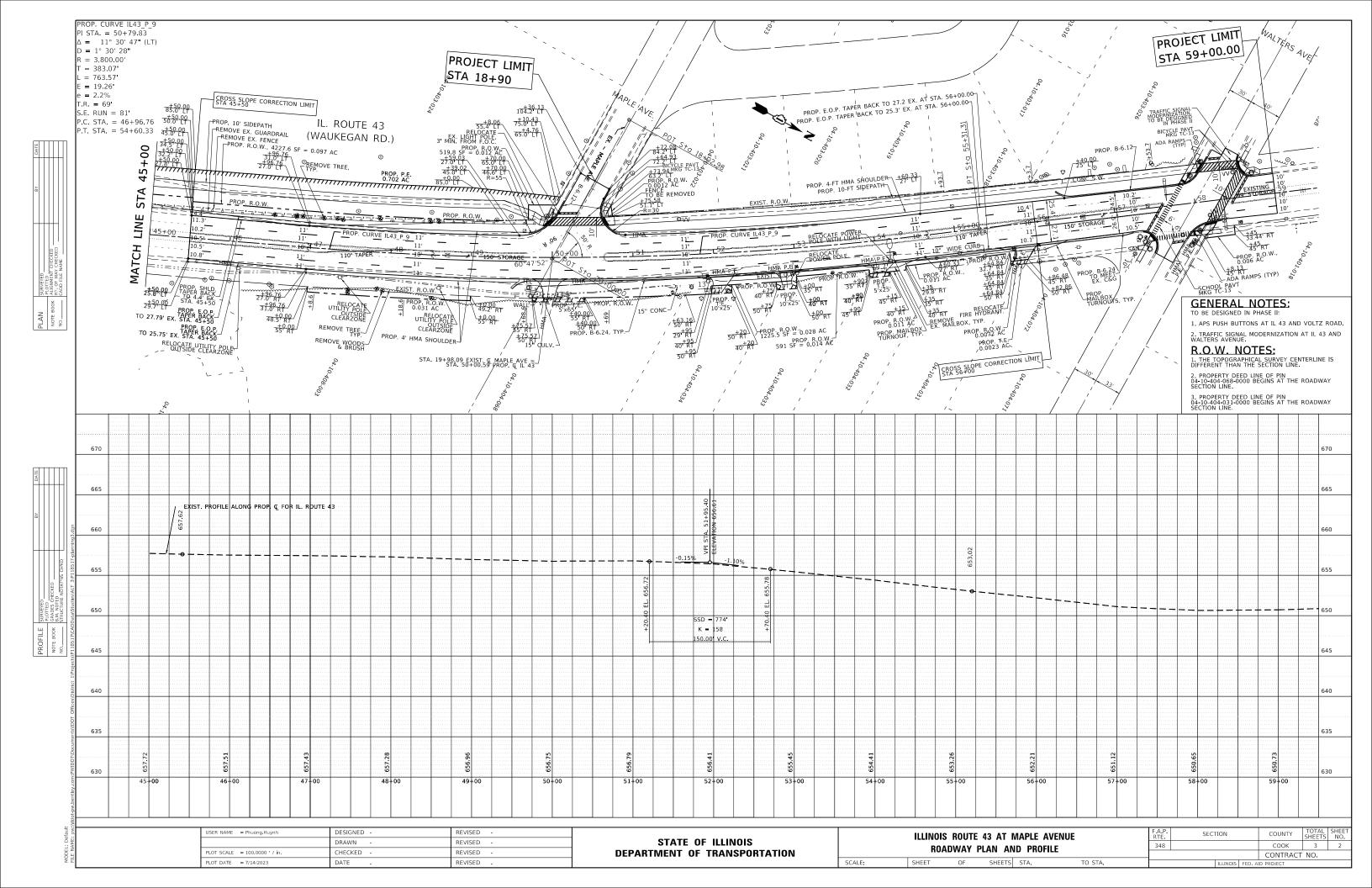


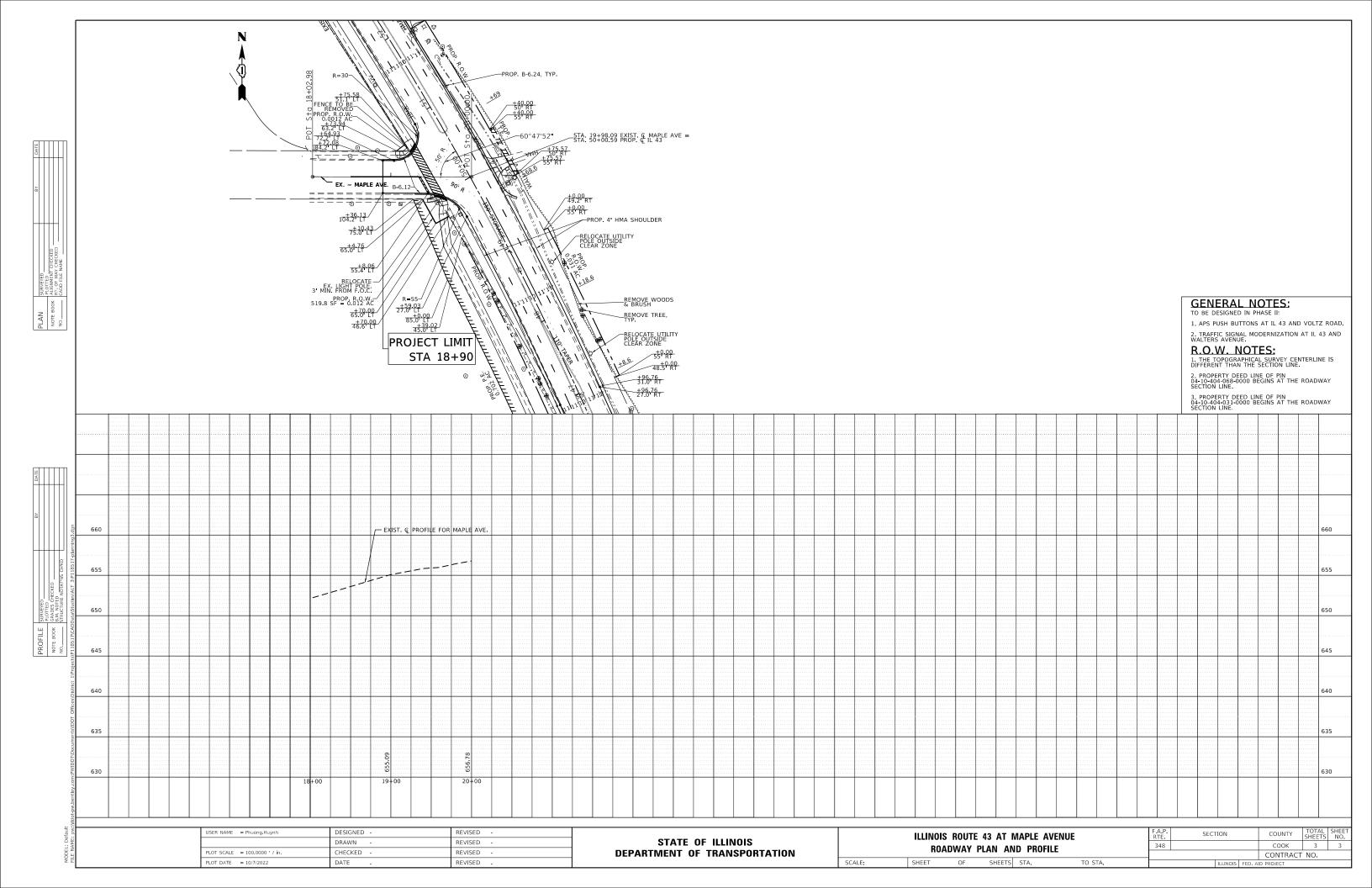
# **AERIAL VIEW**

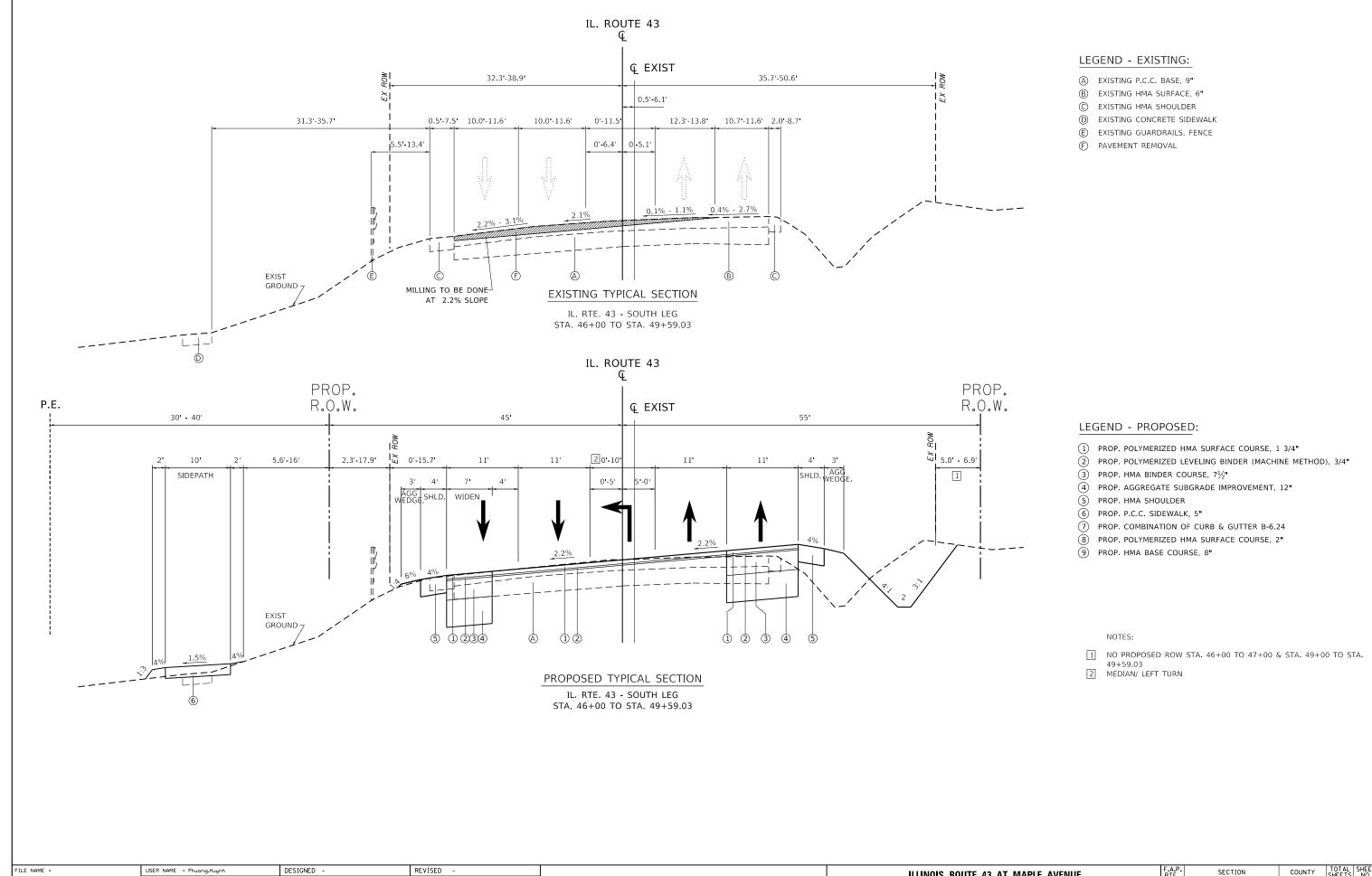
MeadowHill Park IL 43 at Maple Avenue



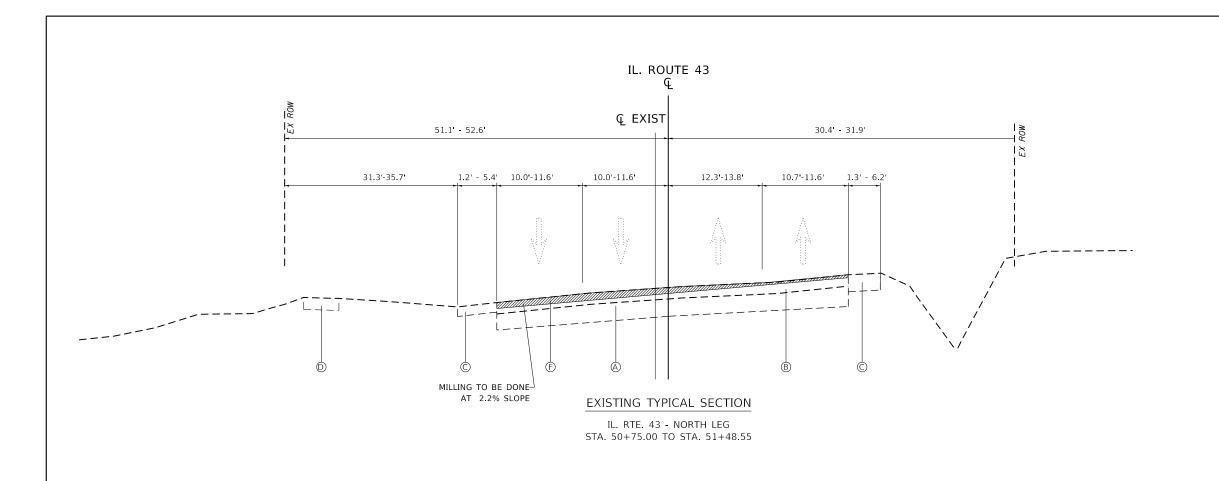






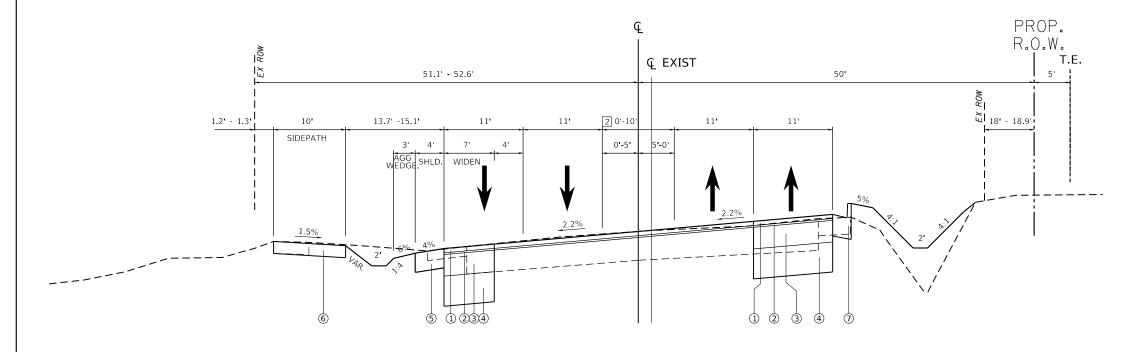


	FILE NAME =  pw:\\1ldot-pw.bentley.com:PWIDOT\Documents	USER NAME = Phuong.Huynh i\IDOT Offices\District I\Projects\P118517\CAI	DESIGNED - DORANNAudies\ALT 3\P118517-sht-typical.dg	REVISED - REVISED -	STATE OF ILLINOIS					MAPLE AVI		RTE. 348	SECTION	COUNTY	SHEETS NO.
		PLOT SCALE = 100.0000 ' / in.	CHECKED -	REVISED -	DEPARTMENT OF TRANSPORTATION	TYPICAL SECTIONS – ILLINOIS ROUTE 43					310		CONTRACT	NO.	
ı	Default	PLOT DATE = 10/8/2022	DATE -	REVISED -		SCALE: SHEET OF SHEETS STA. TO STA.							ILLINOIS FED. A	D PROJECT	



#### LEGEND - EXISTING:

- A EXISTING P.C.C. BASE, 9"
- B EXISTING HMA SURFACE, 6"
- © EXISTING HMA SHOULDER
- D EXISTING CONCRETE SIDEWALK
- (E) EXISTING GUARDRAILS, FENCE
- F PAVEMENT REMOVAL



NOTES:

- 1 NO PROPOSED ROW STA. 46+00 TO 47+00 & STA. 49+00 TO STA. 49+59.03

  2 MEDIAN/ LEFT TURN

LEGEND - PROPOSED:

5 PROP. HMA SHOULDER 6 PROP. P.C.C. SIDEWALK, 5"

3 PROP. HMA BINDER COURSE, 7½"

9 PROP. HMA BASE COURSE, 8"

1 PROP. POLYMERIZED HMA SURFACE COURSE, 1 3/4"

PROP. AGGREGATE SUBGRADE IMPROVEMENT, 12"

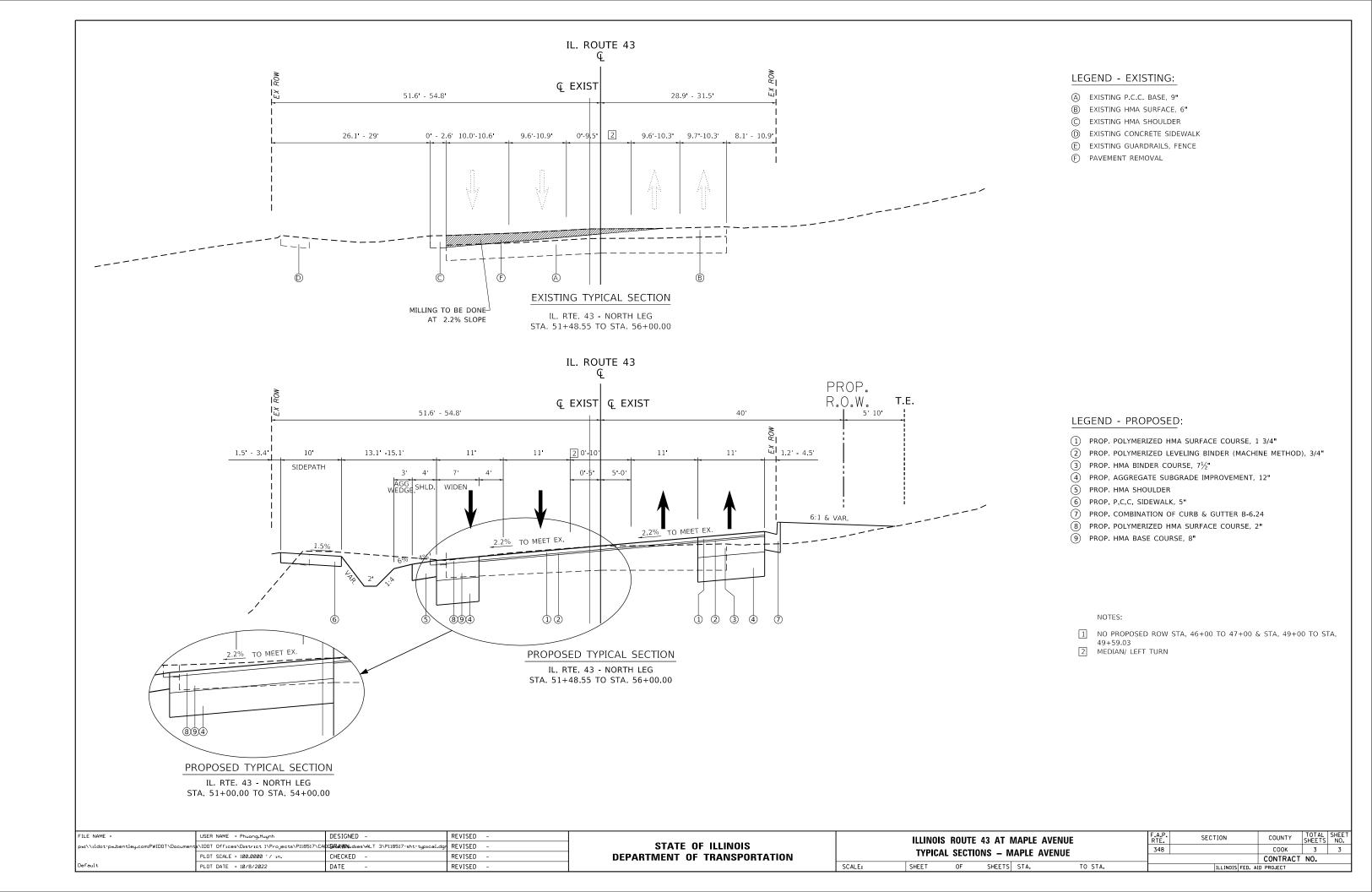
7) PROP. COMBINATION OF CURB & GUTTER B-6.24 (8) PROP. POLYMERIZED HMA SURFACE COURSE, 2"

PROP. POLYMERIZED LEVELING BINDER (MACHINE METHOD), 3/4"

#### PROPOSED TYPICAL SECTION

IL. RTE. 43 - NORTH LEG STA. 50+75.00 TO STA. 51.48.55

FILE NAME =	USER NAME = Phuong.Huynh	DESIGNED -	REVISED -		ILLINOIS ROUTE 43 AT MAPLE AVENUE TYPICAL SECTIONS — ILLINOIS ROUTE 43				FNIIF	F.A.P.	SECTION	COUNTY	TOTAL S	HEET NO.	
pw:\\ildot-pw.bentley.com:PWIDOT\Document	s\IDOT Offices\District 1\Projects\P118517\CA	DORAWANJudies\ALT 3\P118517-sht-typical.dg	REVISED -	STATE OF ILLINOIS						348		соок	3	2	
	PLOT SCALE = 100.0000 ' / in.	CHECKED -	REVISED -	DEPARTMENT OF TRANSPORTATION	TTPICAL SECTIONS - ILLINOIS ROUTE 43								CONTRACT	NO.	
Default	PLOT DATE = 10/8/2022	DATE -	REVISED -		SCALE:	SHEET	OF	SHEETS	STA.	TO STA.	ILLINOIS FED. AID PROJECT				



Appendix B Coordination

# Huynh, Phuong N.

**From:** Byars, Chris (FHWA) < Chris.Byars@dot.gov>

**Sent:** Tuesday, July 11, 2023 1:55 PM

**To:** Mate, Amruta P.

Cc: Sherrill, John; Feliciano, Carlos A; Ruiz, Vanessa V; Huynh, Phuong N.; Kyte, James

(FHWA)

Subject: [External] RE: IL 43 at Maple Ave - Cook County - Intersection Improvement -

P-91-185-17 - FHWA Concurrence on Section 4(f) de minimus impact

Attachments: IL 43 at Maple Avenue - Section 4f De Minimis Report.pdf

#### Amruta,

The IL 43 at Maple Ave project in the Village of Northbrook, Cook County will result in the use of Meadowhill Park of the Northbrook Park District, a Section 4(f) resource. Based on the information provided, FHWA hereby makes a De Minimis impact finding for this use as it will not adversely affect this resource's activities features and attributes. The De Minimis impact finding is based upon the impact avoidance, minimization, and mitigation or enhancement measures detailed in the documentation submitted on June 16, 2023.

#### Chris Byars P. E.

Metropolitan Transportation Engineer FHWA - Chicago Urban Satellite Office 200 W. Adams St. Suite 330 Chicago, IL. 60606 Phone: 312-886-1606 e-mail: chris.byars@dot.gov

From: Mate, Amruta P. < Amruta. Mate@Illinois.gov>

**Sent:** Friday, June 16, 2023 4:05 PM

To: Byars, Chris (FHWA) < Chris. Byars@dot.gov>

Cc: Sherrill, John <John.Sherrill@Illinois.gov>; Feliciano, Carlos A <Carlos.Feliciano@illinois.gov>; Ruiz, Vanessa V

<Vanessa.Ruiz@illinois.gov>; Huynh, Phuong N. <Phuong.Huynh@illinois.gov>

Subject: IL 43 at Maple Ave - Cook County - Intersection Improvement - P-91-185-17 - FHWA Concurrence on Section 4(f)

de minimus impact

**CAUTION:** This email originated from outside of the Department of Transportation (DOT). Do not click on links or open attachments unless you recognize the sender and know the content is safe.

#### Chris,

Attached for your review is the Section (4f) de minimus documentation of the improvement of IL 43 at Maple Ave in Village of Northbrook, Cook County.

We are requesting FHWA concurrence for a de minimus impact determination for the use mentioned in the attached documentation as it will not adversely affect the resource's activities, features, and attributes. Also included in the documentation is concurrence from the Officials with Jurisdiction (OWJ). The scope of work consists of intersection improvements. The proposed scope will impact Meadowhill Park of Northbrook Park District located on the west side of IL 43 south of Maple Avenue. The Department will be acquiring approximately 0.15 acres of fee simple acquisition for roadway widening, re-grading the front slope along the west side of IL 43 south of Maple Ave, and ADA curb ramp

improvement at the southwest corner of Maple Ave. This portion of the Meadowhill Park, consisting mostly of grass, bushes and trees, will be used to re-grade the front slope to match the existing condition with an acceptable recovery slope for future maintenance needs. A permanent easement of 0.702 acres is needed for installation and future maintenance of the proposed shared use path, as requested by the Village of Northbrook. This portion of Meadowhill park consists of grass. The Northbrook Park District has agreed to donate the easement to the Department.

Please let us know if you have any questions or need additional information/documentation.

# Ms. Amruta P. Mate, P.E.

Project Manager – In-House Studies Unit District 1 ADA Coordinator, ACTCP

#### **Illinois Department of Transportation**

District 1 | Bureau of Programming 201 W. Center Ct., Schaumburg, IL 60196 847-705-4330

State of Illinois - CONFIDENTIALITY NOTICE: The information contained in this communication is confidential, may be attorney-client privileged or attorney work product, may constitute inside information or internal deliberative staff communication, and is intended only for the use of the addressee. Unauthorized use, disclosure or copying of this communication or any part thereof is strictly prohibited and may be unlawful. If you have received this communication in error, please notify the sender immediately by return e-mail and destroy this communication and all copies thereof, including all attachments. Receipt by an unintended recipient does not waive attorney-client privilege, attorney work product privilege, or any other exemption from disclosure.

Project and Environmental Studies IL 43 at Maple Avenue Cook County

December 21, 2022

CERTIFIED MAIL

Ms. Lisa Chalem Board President Northbrook Park District 545 Academy Drive Northbrook, IL 60062

#### Dear Board President Chalem:

The Illinois Department of Transportation (Department) is nearing completion of preliminary engineering and environmental studies (Phase I) for the proposed improvement of IL 43 at Maple Avenue in the Village of Northbrook (Village), Cook County. A location map is attached for your reference. This improvement is not currently included in the Department's FY 2023-2028 Proposed Highway Improvement Program. However, this project will be included in the Department's priorities for future funding consideration among similar improvement needs throughout the region. The proposed scope of work for this improvement consists of intersection improvements.

As discussed in the meeting between the Department and the Northbrook Park District (District), the Village, and the Northbrook Junior High School staff on December 9th, 2021, the IL 43 at Maple Avenue improvements will require land use from the Meadowhill Park, a District property. Per coordination with the Village, the original proposal required a temporary easement to replace the existing sidewalk on District property with a 10-ft wide shared-use path in accordance with the Village's Bicycle Plan. Subsequent email coordination, dated September 13, 2022, noted that in order for the Village to maintain the shared-use path, a permanent acquisition would be needed to allow Village staff to enter and maintain the path. The original easements have been revised to reflect this requirement.

#### Section 4(f) Recreational Facilities:

As this project is being processed to utilize federal funds, the District property of Meadowhill Park is eligible for protection under federal regulations 23 U.S.C. 138 and 49 U.S.C. 303, which were originally enacted as Section 4(f) of the Department of Transportation Act of 1966 and are still commonly referred to as "Section 4(f)." Section 4(f), now implemented under 23 CFR 774, is the federal act that ensures publicly owned parks, recreational areas, historic sites, and wildlife and waterfowl refuges are protected and/or negative effects to the properties are avoided, minimized, and/or mitigated when transportation projects are implemented.

The impacted areas are located adjacent to IL 43 south of Maple Avenue, away from recreational facilities and amenities. The impacted area is landscaped with trees and shrubs, and functions as frontage to the remaining part of the park and buffers the property from the adjacent roadway. The Department has determined that the impacts of this transportation project on the District property qualify for *de minimis* finding as outlined in 23 CFR 774 because:

- The transportation use of the Section 4(f) Resource, together with the impacts and mitigation measures incorporated into the project, does not adversely affect the activities, features, and attributes that qualify the resource for protection under Section 4(f).
- 2. The District, with jurisdiction over Meadowhill Park, has been informed by the Department about the *de minimis* impact findings at a meeting on December 9th, 2021, that the project will not adversely affect the activities, features, and attributes that qualify the resource for protection under Section 4(f).
- 3. The public was afforded the opportunity to review and comment on the effects of the project on District property as advertised on the Daily Herald from September 14th to October 5th, 2022, and the Northbrook Star from September 15th to October 6th, 2022. No public comments regarding the Section 4(f) properties were received.

The Department requests your concurrence on determination of no adverse effects to District lands via a signature on the form at the end of this letter. Please use the attached form to indicate your concurrence with the Department's proposed acquisition. By signing the form, the District acknowledges that the Federal Highway Administration will use this concurrence as the basis for making a de minimis finding for each of the properties impacted and described in the enclosure. Your approval will help fulfill the environmental requirements for the project and expedite the Department's studies.

#### Land Donation:

In order to facilitate these improvements, the Department will require land acquisition from the District. The Department employs three basic types of land acquisition. The first is fee simple taking, or the acquisition of all rights and interests of real property. The second type of acquisition is permanent easement. In this case, the ownership of the property is retained by the property owner, but access is provided for maintenance activities such as cleaning drainage facilities. The third type of land acquisition is a temporary easement, in which access to the property is required only during construction, generally for grading work or other temporary work.

The proposed improvements would require land from PIN 04-10-403-024-0000 and 04-15-200-006-0000 and require 0.15 acres of fee simple acquisition and 0.702 acres of permanent easement from the District, noted in yellow and green respectively on the attached exhibit. These are required in order to add a left-turn lane on IL 43 to access the Northbrook Junior High School and Meadowhill Park

Ms. Lisa Chalem December 21, 2022 Page 3

as well as residences to the west, re-grading front slopes, ADA improvements, and installation and future maintenance of the proposed shared-use path. The Department requests donation of the right-of-way (ROW) to facilitate the bicyclist and pedestrian facilities on the District's property and to minimize project delays.

An electronic version of the Section 4(f) report is available on the Department's website at <a href="http://www.idot.illinois.gov/transportation-system/environment/index">http://www.idot.illinois.gov/transportation-system/environment/index</a> under the Section 4(f) tab.

For your convenience, enclosed is a self-addressed, stamped envelope. The Department requests your response at your earliest convenience so that the project schedule can effectively be maintained.

After environmental and engineering approvals are received for the improvement, the project can proceed into the contract plan preparation and land acquisition phase (Phase II). In that phase, a representative of the Department will contact you regarding any necessary acquisition.

If you have any questions or need additional information, please contact me or Mr. Carlos A. Feliciano, In-House Project Studies Unit Head, at (847) 705-4106 or via email <a href="mailto:carlos.feliciano@illinois.gov">carlos.feliciano@illinois.gov</a>.

Very truly yours,

Jose Rios, P.E. Region One Engineer

By:

Steven E. Schilke, P.E.

Project and Environmental Studies Section Chief

**Enclosures** 

CC:

Chris Leiner, CPRP - Northbrook Park District Jack Bielak, P.E. – Village of Northbrook Dr. Scott Meek - Northbrook Junior High School Ms. Lisa Chalem December 21, 2022 Page 4

Project and Environmental Studies IL 43 at Maple Avenue Cook County

Property Identification Number:

Concurrence on determination of no adverse effects to Northbrook Park District, Section 4(f) lands Executive Airector Concur Do Not Concur\_ Concur to the proposed property dedication and donation Concur Do Not Concur Name MOLLY HAMER EXECUTIVE PIRECTUR Title Date Comments

04-10-403-024-0000 04-15-200-006-0000

# Huynh, Phuong N.

From: Chris Leiner <cleiner@nbparks.org>
Sent: Wednesday, June 14, 2023 4:56 PM

**To:** Mate, Amruta P.

**Cc:** Molly Hamer; Huynh, Phuong N.; Cara.Pavlicek@northbrook.il.us;

smeek@northbrook28.net; LHewitt@northbrook28.net; Bielak, Jack; Feliciano, Carlos A

**Subject:** [External] RE: IL 43 at Maple Avenue Meadow Hills Park Section 4f Documentation

Transmittal

**Attachments:** IL 43 Section 4(f) Concurrence NB Park District.pdf

Amruta,

Please see attached Signed IL 43 at Maple Avenue Meadow Hills Park Section 4f Concurrence Letter.

#### Thanks,



Chris Leiner, CPRP
Director of Parks & Properties
545 Academy Drive
Northbrook, IL 60062

847-897-6115 | nbparks.org

Enhancing our community by providing outstanding services, parks and facilities

From: Mate, Amruta P. <Amruta.Mate@Illinois.gov>

**Sent:** Tuesday, June 6, 2023 9:08 AM **To:** Chris Leiner <cleiner@nbparks.org>

Cc: Molly Hamer < MHamer@nbparks.org>; Huynh, Phuong N. < Phuong. Huynh@illinois.gov>;

Cara.Pavlicek@northbrook.il.us; smeek@northbrook28.net; LHewitt@northbrook28.net; Bielak, Jack

<Jack.Bielak@northbrook.il.us>; Feliciano, Carlos A <Carlos.Feliciano@illinois.gov>

Subject: RE: IL 43 at Maple Avenue Meadow Hills Park Section 4f Documentation Transmittal

Good morning Chris,

I am following up on the email below. Please send us a signed copy of the 4f concurrence letter so we can proceed with our project and stay on schedule.

Thanks, Amruta

From: Mate, Amruta P.

**Sent:** Friday, April 28, 2023 3:08 PM **To:** Chris Leiner <cleiner@nbparks.org>

Cc: Molly Hamer < MHamer@nbparks.org >; Huynh, Phuong N. < Phuong.Huynh@illinois.gov >;

Cara.Pavlicek@northbrook.il.us; smeek@northbrook28.net; LHewitt@northbrook28.net; Bielak, Jack

<Jack.Bielak@northbrook.il.us>; Feliciano, Carlos A <Carlos.Feliciano@illinois.gov>

Subject: RE: IL 43 at Maple Avenue Meadow Hills Park Section 4f Documentation Transmittal

Chris,

I just left you a voicemail. I am following up on the email below regarding the concurrence signature for the IDOT letter. If you could provide us the concurrence, we can proceed with the project on schedule.

Thanks, **Amruta** 

From: Feliciano, Carlos A < Carlos. Feliciano@illinois.gov>

Sent: Wednesday, February 15, 2023 2:54 PM

To: Chris Leiner <cleiner@nbparks.org>

Cc: Molly Hamer <MHamer@nbparks.org>; Huynh, Phuong N. <Phuong.Huynh@illinois.gov>;

Cara.Pavlicek@northbrook.il.us; smeek@northbrook28.net; LHewitt@northbrook28.net; Bielak, Jack

<Jack.Bielak@northbrook.il.us>; Mate, Amruta P. <Amruta.Mate@Illinois.gov>

Subject: RE: IL 43 at Maple Avenue Meadow Hills Park Section 4f Documentation Transmittal

Hi Chris, I'm looking to follow up on the concurrence signature for the letter IDOT sent the Park District back in December. See attached concurrence request letter. We would appreciate you sending us a PDF of the concurrence so we can wrap up our study. Should you have any questions or need additional information please feel free to reach out to me. Thanks.

# Carlos A. Feliciano, P.E.

Illinois Department of Transportation

District I - Bureau of Programming - Engineering & Environmental Studies

In-House Studies Unit Head / ADA & Bicycle Coordinator

TEL. (847) 705-4106 / CEL. (847) 521-6066 / FAX (847) 705-4666



Chat with me on Teams



Please consider the environment before printing this email

PRIVILEGED & CONFIDENTIALITY NOTICE: This email and any attachments is intended only for the use of the individual or entity above. If you are not the named or intended recipient, you are hereby notified that any disclosure, copying, distribution, or the taking of any action in reliance on the contents of such information is strictly prohibited. If you have received this transmission in error, please immediately notify the sender by telephone to arrange for the secure return of the document.

From: Feliciano, Carlos A

Sent: Tuesday, September 6, 2022 1:51 PM To: Chris Leiner <cleiner@nbparks.org>

Cc: Molly Hamer <MHamer@nbparks.org>; Huynh, Phuong N. <Phuong.Huynh@illinois.gov>;

Cara.Pavlicek@northbrook.il.us; smeek@northbrook28.net; LHewitt@northbrook28.net; Bielak, Jack

<Jack.Bielak@northbrook.il.us>; Mate, Amruta P. <Amruta.Mate@Illinois.gov>

Subject: RE: IL 43 at Maple Avenue Meadow Hills Park Section 4f Documentation Transmittal

That's great thank you for letting us know. We'll advertise in the newspaper and allow for the appropriate comment period and then send the Park District a letter to sign off on concurrence. We'll be in touch.

# Carlos A. Feliciano. P.E.

Illinois Department of Transportation

District I - Bureau of Programming - Engineering & Environmental Studies

In-House Studies Unit Head / ADA & Bicycle Coordinator

TEL. (847) 705-4106 / CEL. (847) 521-6066 / FAX (847) 705-4666



Chat with me on Teams



#### Please consider the environment before printing this email

PRIVILEGED & CONFIDENTIALITY NOTICE: This email and any attachments is intended only for the use of the individual or entity above. If you are not the named or intended recipient, you are hereby notified that any disclosure, copying, distribution, or the taking of any action in reliance on the contents of such information is strictly prohibited. If you have received this transmission in error, please immediately notify the sender by telephone to arrange for the secure return of the document.

From: Chris Leiner < cleiner@nbparks.org> Sent: Tuesday, September 6, 2022 1:43 PM

To: Feliciano, Carlos A < Carlos. Feliciano@illinois.gov>

Cc: Molly Hamer <MHamer@nbparks.org>; Huynh, Phuong N. <Phuong.Huynh@illinois.gov>;

Cara.Pavlicek@northbrook.il.us; smeek@northbrook28.net; LHewitt@northbrook28.net; Bielak, Jack

<Jack.Bielak@northbrook.il.us>; Mate, Amruta P. <Amruta.Mate@Illinois.gov>

Subject: [External] RE: IL 43 at Maple Avenue Meadow Hills Park Section 4f Documentation Transmittal

Carlos,

At the August 24, 2022 Board of Commissioners meeting via the consent agenda the Board concurred with IDOT's De Minimis finding for the stated purpose of adding a northbound left turn lane on IL-43.

#### Thanks,



**Chris Leiner, CPRP Director of Parks & Properties** 545 Academy Drive Northbrook, IL 60062

847-897-6115 | nbparks.org

Enhancing our community by providing outstanding services, parks and facilities

From: Feliciano, Carlos A < Carlos. Feliciano@illinois.gov>

Sent: Tuesday, September 6, 2022 1:07 PM To: Chris Leiner <cleiner@nbparks.org>

Cc: Molly Hamer <MHamer@nbparks.org>; Huynh, Phuong N. <Phuong.Huynh@illinois.gov>;

Cara.Pavlicek@northbrook.il.us; smeek@northbrook28.net; LHewitt@northbrook28.net; Bielak, Jack

<Jack.Bielak@northbrook.il.us>; Mate, Amruta P. <Amruta.Mate@Illinois.gov>

Subject: RE: IL 43 at Maple Avenue Meadow Hills Park Section 4f Documentation Transmittal

Any updates from the Park District? IDOT will be advertising the Section 4f in the newspapers in the coming weeks to avoid further delays on the projects. Should we get any comments from the public we'll make sure to address these and bring them up to your attention.

# Carlos A. Feliciano. P.E.

Illinois Department of Transportation

District I - Bureau of Programming - Engineering & Environmental Studies

In-House Studies Unit Head / ADA & Bicycle Coordinator

TEL. (847) 705-4106 / CEL. (847) 521-6066 / FAX (847) 705-4666



Chat with me on Teams



Please consider the environment before printing this email

PRIVILEGED & CONFIDENTIALITY NOTICE: This email and any attachments is intended only for the use of the individual or entity above. If you are not the named or intended recipient, you are hereby notified that any disclosure, copying, distribution, or the taking of any action in reliance on the contents of such information is strictly prohibited. If you have received this transmission in error, please immediately notify the sender by telephone to arrange for the secure return of the document.

From: Feliciano, Carlos A

Sent: Wednesday, June 15, 2022 3:17 PM To: Chris Leiner <cleiner@nbparks.org>

Cc: Molly Hamer < MHamer@nbparks.org>; Huynh, Phuong N. < Phuong.Huynh@illinois.gov> Subject: RE: IL 43 at Maple Avenue Meadow Hills Park Section 4f Documentation Transmittal

Any updates on the results of the Park District presentation? We'd like to advertise and open it up for public input in the newspapers so we can close out the loop for Section 4f coordination. Thanks.

# Carlos A. Feliciano, P.E.

Illinois Department of Transportation

District I - Bureau of Programming - Engineering & Environmental Studies

In-House Studies Unit Head / ADA & Bicycle Coordinator

TEL. (847) 705-4106 / CEL. (847) 521-6066 / FAX (847) 705-4666



Chat with me on Teams



Please consider the environment before printing this email

PRIVILEGED & CONFIDENTIALITY NOTICE: This email and any attachments is intended only for the use of the individual or entity above. If you are not the named or intended recipient, you are hereby notified that any disclosure, copying, distribution, or the taking of any action in reliance on the contents of such information is strictly prohibited. If you have received this transmission in error, please immediately notify the sender by telephone to arrange for the secure return of the document.

From: Feliciano, Carlos A

**Sent:** Monday, May 23, 2022 10:55 AM To: Chris Leiner < cleiner@nbparks.org> Cc: Molly Hamer < MHamer@nbparks.org >

Subject: RE: IL 43 at Maple Avenue Meadow Hills Park Section 4f Documentation Transmittal

Hi Chris, any updates?

#### Carlos

From: Chris Leiner < cleiner@nbparks.org> **Sent:** Friday, May 6, 2022 11:55 AM

To: Feliciano, Carlos A < Carlos. Feliciano@illinois.gov> Cc: Molly Hamer < MHamer@nbparks.org>

Subject: [External] RE: IL 43 at Maple Avenue Meadow Hills Park Section 4f Documentation Transmittal

Carlos,

Hope all is well. The Northbrook Park District will be presenting this proposed improvement/land donation request to the Board of Commissioners this month for further consideration. I will be able to update you on the Boards position after the 5/16 committee meeting.

#### Thanks,



**Chris Leiner, CPRP Director of Parks & Properties** 545 Academy Drive Northbrook, IL 60062

847-897-6115 | nbparks.org

From: Feliciano, Carlos A < <a href="mailto:Carlos.Feliciano@illinois.gov">Carlos A <a href="mailto:Carlos.Feliciano.gov">Carlos A <a href="mailto:Carlos.

Sent: Tuesday, April 12, 2022 10:41 AM

To: Ed Dalton <EDalton@nbparks.org>; Farmer, Matt <<u>Matt.Farmer@northbrook.il.us</u>>; Molly Hamer

<MHamer@nbparks.org>; smeek@northbrook28.net; Nahrstadt, Rich <Rich.Nahrstadt@northbrook.il.us>; Hamill, Kelly

< Kelly. Hamill@northbrook.il.us>; Dr Larry Hewitt Dist 28 < LHewitt@northbrook28.net>; Bielak, Jack

<Jack.Bielak@northbrook.il.us>

Cc: Huynh, Phuong N. < <a href="mailto:Phuong.Huynh@illinois.gov">Phuong.Huynh@illinois.gov</a>; Mate, Amruta P. < <a href="mailto:Amruta.Mate@Illinois.gov">Amruta.Mate@Illinois.gov</a>; Abdullh, Reem F.

<Reem.Abdullh@illinois.gov>

Subject: IL 43 at Maple Avenue Meadow Hills Park Section 4f Documentation Transmittal

The Illinois Department of Transportation (Department) is nearing completion of preliminary engineering and environmental studies (Phase I) for the proposed improvement of IL 43 (S. Waukegan Road) at Maple Avenue in the Village of Northbrook, Cook County. This improvement is not currently included in the Department's FY 2022-2027 Proposed Highway Improvement Program. However, this project will be included in the Department's priorities for future funding consideration among similar improvement needs throughout the region. The general scope of work for this improvement consists of intersection improvement. Attached is the draft Section 4f Transmittal Letter that was sent to the Northbrook Park District on April 8, 2022.

https://idot.illinois.gov/Assets/uploads/files/Transportation-System/Pamphlets-&-Brochures/Environment/IL%2043%20at%20Maple%20-%20Section%204f%20De%20Minimis%20Report\_DRAFT\_020122.pdf

Per our December 9, 2021 meeting, in order to expedite the implementation of the proposed improvements which would benefit the Northbrook Park District, the Department requests the Northbrook Park District to consider the donation of the necessary land acquisition. After the comment period has ended, the Department will notify the Northbrook Park District of any comments received and submit the final Section 4(f) de minimis for your concurrence.

Please review the enclosed Section 4(f) de minimis documentation (link to document provided) for a more detailed description of Section 4(f) properties that will be affected. After your review and concurrence with the documentation, the Department will place a newspaper ad in the Daily Herald and Northbrook Star to allow the public to review and comment on the effects of the project on the Section 4(f) property. The notice will allow the public to review the documentation at our offices, on the Department's website or review the copy of the documentation being transmitted to you at this time in the Northbrook Park District office. Should you have any questions or need additional information please feel free to reach out to me.

# Carlos A. Feliciano, P.E.

Illinois Department of Transportation
District I - Bureau of Programming - Engineering & Environmental Studies
In-House Studies Unit Head / ADA & Bicycle Coordinator

### TEL. (847) 705-4106 / CEL. (847) 521-6066 / FAX (847) 705-4666




# Chat with me on Teams

Please consider the environment before printing this email

PRIVILEGED & CONFIDENTIALITY NOTICE: This email and any attachments is intended only for the use of the individual or entity above. If you are not the named or intended recipient, you are hereby notified that any disclosure, copying, distribution, or the taking of any action in reliance on the contents of such information is strictly prohibited. If you have received this transmission in error, please immediately notify the sender by telephone to arrange for the secure return of the document.

State of Illinois - CONFIDENTIALITY NOTICE: The information contained in this communication is confidential, may be attorney-client privileged or attorney work product, may constitute inside information or internal deliberative staff communication, and is intended only for the use of the addressee. Unauthorized use, disclosure or copying of this communication or any part thereof is strictly prohibited and may be unlawful. If you have received this communication in error, please notify the sender immediately by return e-mail and destroy this communication and all copies thereof, including all attachments. Receipt by an unintended recipient does not waive attorney-client privilege, attorney work product privilege, or any other exemption from disclosure.

WARNING- EXTERNAL EMAIL: If unknown sender, do not click links/attachments. Never give out your user ID or password.



1475 Maple Avenue Northbrook, IL 60062 MAIN 847.498.7900 FAX 847.498.7970 www.Northbrook28.net

March 22, 2023

Illinois Department of Transportation District 1 | Bureau of Programming 201 W. Center Ct. Schaumburg, IL 60196

RE: Project and Environmental Studies -IL43 at Maple Ave

To Whom it May Concern,

I have reviewed the letter from the Illinois Department of Transportation addressed to Lisa Chalem, Northbrook Park District Board President. The letter outlines the plans for adding a left turn lane at Waukegan and Maple.

I understand that the Park District will donate some of the land for this project. While the school district has no ownership of the involved land, there is no objection from Northbrook School District 28 to go forward.

Please let me know if you need anything further.

Sincerely,

Dr. Jason Pearson School Superintendent

#### Huynh, Phuong N.

From: Bielak, Jack <Jack.Bielak@northbrook.il.us>
Sent: Tuesday, September 13, 2022 8:16 AM

To: Mate, Amruta P.; Chris Leiner; Pavlicek, Cara; smeek@northbrook28.net; Dr Larry Hewitt

Dist 28; Molly Hamer

**Cc:** Huynh, Phuong N.; Feliciano, Carlos A; Hamill, Kelly

**Subject:** [External] RE: IL 43 at Maple Ave - Shared Use Path Maintenance

Hello Ms. Mate,

The Village would accept maintenance of the shared use path, and I agree the easement should be permanent rather than temporary for the Village to maintain access to the path.

#### Thank you,



Jack Bielak, P.E. Interim Village Engineer

Village of Northbrook 655 Huehl Rd. Northbrook, Illinois 60062 847-272-4711 (front desk) | 847-664-4124 (direct) Jack.Bielak@Northbrook.il.us

From: Mate, Amruta P. <Amruta.Mate@Illinois.gov>

Sent: Monday, September 12, 2022 2:01 PM

**To:** Chris Leiner <cleiner@nbparks.org>; Pavlicek, Cara <Cara.Pavlicek@northbrook.il.us>; smeek@northbrook28.net; Dr Larry Hewitt Dist 28 <LHewitt@northbrook28.net>; Bielak, Jack <Jack.Bielak@northbrook.il.us>; Molly Hamer <MHamer@nbparks.org>

Cc: Huynh, Phuong N. <Phuong.Huynh@illinois.gov>; Feliciano, Carlos A <Carlos.Feliciano@illinois.gov>

Subject: IL 43 at Maple Ave - Shared Use Path Maintenance

We are currently in the process of sending a letter of intent for the subject project. A location map is attached for reference.

We have proposed a temporary easement in order to build the shared use path on the west side of IL 43, south of Maple Ave (shown in green highlight on the attached exhibit). The path was requested by the Village of Northbrook in the meeting held on April 18, 2019.

We would like to know who would be accepting the maintenance of the shared use path. Also, should the temporary easement be changed to a permanent easement to allow the Village access to maintain the path?

Please let us know so that we can proceed with the letter of intent accordingly.

Thank you,

Ms. Amruta P. Mate, P.E.

Project Manager – In-House Studies Unit

#### District 1 ADA Coordinator, ACTCP

#### **Illinois Department of Transportation**

District 1 | Bureau of Programming 201 W. Center Ct., Schaumburg, IL 60196 847-705-4330

State of Illinois - CONFIDENTIALITY NOTICE: The information contained in this communication is confidential, may be attorney-client privileged or attorney work product, may constitute inside information or internal deliberative staff communication, and is intended only for the use of the addressee. Unauthorized use, disclosure or copying of this communication or any part thereof is strictly prohibited and may be unlawful. If you have received this communication in error, please notify the sender immediately by return e-mail and destroy this communication and all copies thereof, including all attachments. Receipt by an unintended recipient does not waive attorney-client privilege, attorney work product privilege, or any other exemption from disclosure.

**WARNING- EXTERNAL EMAIL:** If unknown sender, do not click links/attachments. Never give out your user ID or password.

# Huynh, Phuong N.

**From:** Feliciano, Carlos A

Sent: Tuesday, September 6, 2022 1:51 PM

To: Chris Leiner

Cc: Molly Hamer; Huynh, Phuong N.; Cara.Pavlicek@northbrook.il.us;

smeek@northbrook28.net; LHewitt@northbrook28.net; Bielak, Jack; Mate, Amruta P.

Subject: RE: IL 43 at Maple Avenue Meadow Hills Park Section 4f Documentation Transmittal

That's great thank you for letting us know. We'll advertise in the newspaper and allow for the appropriate comment period and then send the Park District a letter to sign off on concurrence. We'll be in touch.

# Carlos A. Feliciano, P.E.

Illinois Department of Transportation

District I - Bureau of Programming - Engineering & Environmental Studies

In-House Studies Unit Head / ADA & Bicycle Coordinator

TEL. (847) 705-4106 / CEL. (847) 521-6066 / FAX (847) 705-4666



Chat with me on Teams



Please consider the environment before printing this email

PRIVILEGED & CONFIDENTIALITY NOTICE: This email and any attachments is intended only for the use of the individual or entity above. If you are not the named or intended recipient, you are hereby notified that any disclosure, copying, distribution, or the taking of any action in reliance on the contents of such information is strictly prohibited. If you have received this transmission in error, please immediately notify the sender by telephone to arrange for the secure return of the document.

From: Chris Leiner <cleiner@nbparks.org>
Sent: Tuesday, September 6, 2022 1:43 PM

To: Feliciano, Carlos A < Carlos. Feliciano@illinois.gov>

Cc: Molly Hamer <MHamer@nbparks.org>; Huynh, Phuong N. <Phuong.Huynh@illinois.gov>;

Cara.Pavlicek@northbrook.il.us; smeek@northbrook28.net; LHewitt@northbrook28.net; Bielak, Jack

<Jack.Bielak@northbrook.il.us>; Mate, Amruta P. <Amruta.Mate@Illinois.gov>

Subject: [External] RE: IL 43 at Maple Avenue Meadow Hills Park Section 4f Documentation Transmittal

#### Carlos,

At the August 24, 2022 Board of Commissioners meeting via the consent agenda the Board concurred with IDOT's De Minimis finding for the stated purpose of adding a northbound left turn lane on IL-43.

#### Thanks,



Chris Leiner, CPRP
Director of Parks & Properties
545 Academy Drive
Northbrook, IL 60062

847-897-6115 | nbparks.org

Enhancing our community by providing outstanding services, parks and facilities

From: Feliciano, Carlos A < Carlos. Feliciano@illinois.gov>

Sent: Tuesday, September 6, 2022 1:07 PM To: Chris Leiner <cleiner@nbparks.org>

Cc: Molly Hamer <MHamer@nbparks.org>; Huynh, Phuong N. <Phuong.Huynh@illinois.gov>;

Cara.Pavlicek@northbrook.il.us; smeek@northbrook28.net; LHewitt@northbrook28.net; Bielak, Jack

<Jack.Bielak@northbrook.il.us>; Mate, Amruta P. <Amruta.Mate@Illinois.gov>

Subject: RE: IL 43 at Maple Avenue Meadow Hills Park Section 4f Documentation Transmittal

Any updates from the Park District? IDOT will be advertising the Section 4f in the newspapers in the coming weeks to avoid further delays on the projects. Should we get any comments from the public we'll make sure to address these and bring them up to your attention.

# Carlos A. Feliciano. P.E.

Illinois Department of Transportation

District I - Bureau of Programming - Engineering & Environmental Studies

In-House Studies Unit Head / ADA & Bicycle Coordinator

TEL. (847) 705-4106 / CEL. (847) 521-6066 / FAX (847) 705-4666



Chat with me on Teams



Please consider the environment before printing this email

PRIVILEGED & CONFIDENTIALITY NOTICE: This email and any attachments is intended only for the use of the individual or entity above. If you are not the named or intended recipient, you are hereby notified that any disclosure, copying, distribution, or the taking of any action in reliance on the contents of such information is strictly prohibited. If you have received this transmission in error, please immediately notify the sender by telephone to arrange for the secure return of the document.

From: Feliciano, Carlos A

Sent: Wednesday, June 15, 2022 3:17 PM To: Chris Leiner <cleiner@nbparks.org>

Cc: Molly Hamer <MHamer@nbparks.org>; Huynh, Phuong N. <Phuong.Huynh@illinois.gov> Subject: RE: IL 43 at Maple Avenue Meadow Hills Park Section 4f Documentation Transmittal

Any updates on the results of the Park District presentation? We'd like to advertise and open it up for public input in the newspapers so we can close out the loop for Section 4f coordination. Thanks.

# Carlos A. Feliciano, P.E.

Illinois Department of Transportation

District I - Bureau of Programming - Engineering & Environmental Studies

In-House Studies Unit Head / ADA & Bicycle Coordinator

TEL. (847) 705-4106 / CEL. (847) 521-6066 / FAX (847) 705-4666



Chat with me on Teams



Please consider the environment before printing this email

PRIVILEGED & CONFIDENTIALITY NOTICE: This email and any attachments is intended only for the use of the individual or entity above. If you are not the named or intended recipient, you are hereby notified that any disclosure, copying, distribution, or the taking of any action in reliance on the contents of such information is strictly prohibited. If you have received this transmission in error, please immediately notify the sender by telephone to arrange for the secure return of the document.

From: Feliciano, Carlos A

Sent: Monday, May 23, 2022 10:55 AM To: Chris Leiner <cleiner@nbparks.org> Cc: Molly Hamer < MHamer@nbparks.org>

Subject: RE: IL 43 at Maple Avenue Meadow Hills Park Section 4f Documentation Transmittal

#### Carlos

From: Chris Leiner < cleiner@nbparks.org> Sent: Friday, May 6, 2022 11:55 AM

To: Feliciano, Carlos A < Carlos. Feliciano@illinois.gov>

Cc: Molly Hamer < MHamer@nbparks.org>

Subject: [External] RE: IL 43 at Maple Avenue Meadow Hills Park Section 4f Documentation Transmittal

Carlos,

Hope all is well. The Northbrook Park District will be presenting this proposed improvement/land donation request to the Board of Commissioners this month for further consideration. I will be able to update you on the Boards position after the 5/16 committee meeting.

#### Thanks,



**Chris Leiner, CPRP Director of Parks & Properties** 545 Academy Drive Northbrook, IL 60062

847-897-6115 | nbparks.org

Enhancing our community by providing outstanding services, parks and facilities

From: Feliciano, Carlos A < Carlos. Feliciano@illinois.gov>

Sent: Tuesday, April 12, 2022 10:41 AM

To: Ed Dalton <EDalton@nbparks.org>; Farmer, Matt <Matt.Farmer@northbrook.il.us>; Molly Hamer

<MHamer@nbparks.org>; smeek@northbrook28.net; Nahrstadt, Rich <Rich.Nahrstadt@northbrook.il.us>; Hamill, Kelly

<Kelly.Hamill@northbrook.il.us>; Dr Larry Hewitt Dist 28 <LHewitt@northbrook28.net>; Bielak, Jack

<Jack.Bielak@northbrook.il.us>

Cc: Huynh, Phuong N. <Phuong.Huynh@illinois.gov>; Mate, Amruta P. <Amruta.Mate@Illinois.gov>; Abdullh, Reem F.

<Reem.Abdullh@illinois.gov>

Subject: IL 43 at Maple Avenue Meadow Hills Park Section 4f Documentation Transmittal

The Illinois Department of Transportation (Department) is nearing completion of preliminary engineering and environmental studies (Phase I) for the proposed improvement of IL 43 (S. Waukegan Road) at Maple Avenue in the Village of Northbrook, Cook County. This improvement is not currently included in the Department's FY 2022-2027 Proposed Highway Improvement Program. However, this project will be included in the Department's priorities for future funding consideration among similar improvement needs throughout the region. The general scope of work for this improvement consists of intersection improvement. Attached is the draft Section 4f Transmittal Letter that was sent to the Northbrook Park District on April 8, 2022.

https://idot.illinois.gov/Assets/uploads/files/Transportation-System/Pamphlets-&-Brochures/Environment/IL%2043%20at%20Maple%20-%20Section%204f%20De%20Minimis%20Report DRAFT 020122.pdf

Per our December 9, 2021 meeting, in order to expedite the implementation of the proposed improvements which would benefit the Northbrook Park District, the Department requests the Northbrook Park District to consider the donation of the necessary land acquisition. After the comment period has ended, the Department will notify the Northbrook Park District of any comments received and submit the final Section 4(f) de minimis for your concurrence.

Please review the enclosed Section 4(f) de minimis documentation (link to document provided) for a more detailed description of Section 4(f) properties that will be affected. After your review and concurrence with the documentation, the Department will place a newspaper ad in the Daily Herald and Northbrook Star to allow the public to review and comment on the effects of the project on the Section 4(f) property. The notice will allow the public to review the documentation at our offices, on the Department's website or review the copy of the documentation being transmitted to you at this time in the Northbrook Park District office. Should you have any questions or need additional information please feel free to reach out to me.

#### Carlos A. Feliciano, P.E.

Illinois Department of Transportation District I - Bureau of Programming - Engineering & Environmental Studies In-House Studies Unit Head / ADA & Bicycle Coordinator TEL. (847) 705-4106 / CEL. (847) 521-6066 / FAX (847) 705-4666



Chat with me on Teams

Please consider the environment before printing this email

PRIVILEGED & CONFIDENTIALITY NOTICE: This email and any attachments is intended only for the use of the individual or entity above. If you are not the named or intended recipient, you are hereby notified that any disclosure, copying, distribution, or the taking of any action in reliance on the contents of such information is strictly prohibited. If you have received this transmission in error, please immediately notify the sender by telephone to arrange for the secure return of the document.

State of Illinois - CONFIDENTIALITY NOTICE: The information contained in this communication is confidential, may be attorney-client privileged or attorney work product, may constitute inside information or internal deliberative staff communication, and is intended only for the use of the addressee. Unauthorized use, disclosure or copying of this communication or any part thereof is strictly prohibited and may be unlawful. If you have received this communication in error, please notify the sender immediately by return e-mail and destroy this communication and all copies thereof, including all attachments. Receipt by an unintended recipient does not waive attorney-client privilege, attorney work product privilege, or any other exemption from disclosure.

WARNING- EXTERNAL EMAIL: If unknown sender, do not click links/attachments. Never give out your user ID or password.

#### Huynh, Phuong N.

From: Ed Dalton <EDalton@nbparks.org>
Sent: Thursday, December 16, 2021 11:52 AM

To: Mate, Amruta P.; Farmer, Matt; Molly Hamer; smeek@northbrook28.net; EXT Village,

Northbrook; Huynh, Phuong N.; Feliciano, Carlos A; Hamill, Kelly;

lhewitt@northbrook28.net

**Cc:** Salley, Jason R; Lloyd, Jonathan M.; Bielak, Jack

Subject: [External] RE: IL 43 (Waukegan Rd) @ Maple Avenue P-91-185-17 - 4F Coordination

Meeting Minutes

Amruta, I have no comments. Thank you. Ed



# Edward Dalton Director of Parks & Properties 545 Academy Drive Northbrook, IL 60062

847-897-6115 | nbparks.org

Enhancing our community by providing outstanding services, parks and facilities

From: Mate, Amruta P. <Amruta.Mate@Illinois.gov>

Sent: Thursday, December 16, 2021 9:35 AM

**To:** Farmer, Matt <Matt.Farmer@northbrook.il.us>; Ed Dalton <EDalton@nbparks.org>; Molly Hamer <MHamer@nbparks.org>; smeek@northbrook28.net; EXT Village, Northbrook <rich.nahrstadt@northbrook.il.us>; Huynh, Phuong N. <Phuong.Huynh@illinois.gov>; Feliciano, Carlos A <Carlos.Feliciano@illinois.gov>; Hamill, Kelly <Kelly.Hamill@northbrook.il.us>; lhewitt@northbrook28.net

**Cc:** Salley, Jason R <Jason.Salley@illinois.gov>; Lloyd, Jonathan M. <Jonathan.Lloyd@illinois.gov>; Bielak, Jack <Jack.Bielak@northbrook.il.us>

Subject: IL 43 (Waukegan Rd) @ Maple Avenue P-91-185-17 - 4F Coordination Meeting Minutes

Please see attached meeting minutes for the subject project.

Thanks,

#### Ms. Amruta P. Mate, P.E.

Project Manager – In-House Studies Unit District 1 ADA Coordinator, ACTCP

#### **Illinois Department of Transportation**

District 1 | Bureau of Programming 201 W. Center Ct., Schaumburg, IL 60196 847-705-4330 State of Illinois - CONFIDENTIALITY NOTICE: The information contained in this communication is confidential, may be attorney-client privileged or attorney work product, may constitute inside information or internal deliberative staff communication, and is intended only for the use of the addressee. Unauthorized use, disclosure or copying of this communication or any part thereof is strictly prohibited and may be unlawful. If you have received this communication in error, please notify the sender immediately by return e-mail and destroy this communication and all copies thereof, including all attachments. Receipt by an unintended recipient does not waive attorney-client privilege, attorney work product privilege, or any other exemption from disclosure.

#### Huynh, Phuong N.

From: Farmer, Matt <Matt.Farmer@northbrook.il.us>
Sent: Thursday, December 16, 2021 10:36 AM

**To:** Mate, Amruta P.; edalton@nbparks.org; Molly Hamer; smeek@northbrook28.net; EXT

Village, Northbrook; Huynh, Phuong N.; Feliciano, Carlos A; Hamill, Kelly; Dr Larry Hewitt

Dist 28

**Cc:** Salley, Jason R; Lloyd, Jonathan M.; Bielak, Jack

Subject: [External] RE: IL 43 (Waukegan Rd) @ Maple Avenue P-91-185-17 - 4F Coordination

Meeting Minutes

Thank you Amruta. I have no comments.

## Matt Farmer, P.E., C.F.M. Village Engineer

From: Mate, Amruta P. <Amruta.Mate@Illinois.gov>

Sent: Thursday, December 16, 2021 9:35 AM

**To:** Farmer, Matt <Matt.Farmer@northbrook.il.us>; edalton@nbparks.org; Molly Hamer <MHamer@nbparks.org>;

 $smeek @ northbrook 28. net; \ Nahrstadt, \ Rich < Rich. Nahrstadt @ northbrook. il. us >; \ Huynh, \ Phuong \ N.$ 

<Phuong.Huynh@illinois.gov>; Feliciano, Carlos A <Carlos.Feliciano@illinois.gov>; Hamill, Kelly

<Kelly.Hamill@northbrook.il.us>; Dr Larry Hewitt Dist 28 <LHewitt@northbrook28.net>

Cc: Salley, Jason R < Jason. Salley@illinois.gov>; Lloyd, Jonathan M. < Jonathan. Lloyd@illinois.gov>; Bielak, Jack

<Jack.Bielak@northbrook.il.us>

Subject: IL 43 (Waukegan Rd) @ Maple Avenue P-91-185-17 - 4F Coordination Meeting Minutes

Please see attached meeting minutes for the subject project.

Thanks,

#### Ms. Amruta P. Mate, P.E.

Project Manager – In-House Studies Unit District 1 ADA Coordinator, ACTCP

#### **Illinois Department of Transportation**

District 1 | Bureau of Programming 201 W. Center Ct., Schaumburg, IL 60196 847-705-4330

State of Illinois - CONFIDENTIALITY NOTICE: The information contained in this communication is confidential, may be attorney-client privileged or attorney work product, may constitute inside information or internal deliberative staff communication, and is intended only for the use of the addressee. Unauthorized use, disclosure or copying of this communication or any part thereof is strictly prohibited and may be unlawful. If you have received this communication in error, please notify the sender immediately by return e-mail and destroy this communication and all copies thereof, including all attachments. Receipt by an unintended recipient does not waive attorney-client privilege, attorney work product privilege, or any other exemption from disclosure.

VARNING- EXTERNAL EMAIL: If unknown sender, do not click links/attachments. Never give out you ser ID or password.	ır

## Meeting Minutes December 9, 2021

Meeting Attendees	
IDOT	Carlos Feliciano, In-House Studies Unit Head//ADA & Bicycle Coordinator Amruta Mate, Project Manager/ADA Coordinator Phuong Huynh, Project Engineer Jason Sally, Geometric Studies Unit Head Jonathan Lloyd, Traffic Studies Engineer
Northbrook Park District	Ed Dalton, Director of Parks and Properties
Village of Northbrook	Matt Farmer, Village Engineer Jack Bielak, Assistant Village Engineer
Northbrook Junior Highschool	Larry Hewitt, District 28 Superintendent Scott Meek, School Principal – Northbrook Junior High School

**Subject:** Illinois Route 43 at Maple Avenue

Village of Northbrook

P-91-185-17

**Location:** WebEx

#### Discussion:

This is the first coordination meeting between IDOT, Northbrook Park District and the Northbrook Junior Highschool (D28). IDOT had met previously with the Village of Northbrook to discuss the proposed improvements on April 18, 2019. The purpose of this meeting was to coordinate IDOT's Illinois Route 43 at Maple Avenue project; which is currently in Phase I, Preliminary Engineering and Environmental Studies. The following exhibits were presented at the meeting:

- Location map
- IL 43 at Maple Avenue Proposed Plan
- IL 43 at Maple Avenue Proposed Plan and Profile
- IL 43 at Maple Avenue Cross Sections
- IL 43 at Maple Avenue Proposed Drainage

Proposed highway improvements are typically processed in three distinct phases. In Phase I, proposed geometry, environmental concerns, as well as right-of-way requirements are defined. During Phase II,

IL 43 at Maple Avenue Improvement Meeting Minutes December 9, 2021 Page 2

contract plans are prepared, and the necessary right-of-way is acquired. Phase III represents the actual construction of the improvement. The project is currently in Phase I preliminary engineering and environmental study coordination and is not currently funded beyond Phase I. IL 43 (Waukegan Road) is under the jurisdiction of the State and is classified as Other Principal Arterial that is included on the National Highway System (NHS), and is a Strategic Regional Arterial (SRA) and a designated truck route. Maple Avenue is a local route. The posted speed limit is 40 mph. IL 43 consists of two 11-foot through lanes for each travel direction. Shoulder exists on the both sides of IL 43 but discontinues at some locations. There are 5-ft wide sidewalks present on the west side of IL 43. The purpose of this project is to improve the safety, mobility, and operations for IL 43 at Maple Avenue. At this intersection, the critical movement was the northbound left turn direction. The predominant crash type were rear end crashes attributed to the lack of an exclusive left turn lane. Providing an exclusive left turn lane in the northbound direction of IL 43 is expected to reduce crashes at this intersection.

The project scope includes roadway widening to provide a northbound left-turn lane, 4-ft HMA shoulders installation, new swale installation, curb & gutter installation, drainage improvement and 10-ft side path. Additional work includes ADA curb ramps improvements at the intersection of IL 43 at Maple Avenue and at Walters Avenue. A 10-ft shared-use path is proposed to replace the existing sidewalk on the west side of the roadway within the project limits per the Village of Northbrook's request.

The Transportation Management Plan is still under development. At this time, it is expected that the improvement will be built using staged construction of half of the roadway at a time in order to allow two-way traffic to continue to utilize IL 43. There's a potential short distance detour for Walters Avenue due to the installation of a drainage connection on the east approach of the intersection. IDOT will coordinate with the Village if temporary pavement is not sufficient to avoid a detour.

The widening of IL 43 to accommodate an exclusive left turn lane onto Maple Avenue will necessitate the need of right-of-way acquisition as well as temporary construction easement from Northbrook Park District. This is needed to accommodate the grading and replacement of the existing sidewalk and ADA curb ramp improvements at the southwest corner of IL 43 and Maple Avenue. The temporary construction easement impact to Meadownhill Park is due to the construction of 10-ft sidepath and 4-ft temporary sidewalk on the west side of IL 43 south of Maple. Some trees and the existing fence along IL 43 will be removed along the west side of IL 43 because they are within the roadway clear zone and in conflict with the proposed grading. Any trees impacted will be replaced in accordance with IDOT's Tree Replacement Policy which consists of a 1.5:1 replacement within the State ROW and every effort will be made to plant the trees within the project limits if at all possible. In order to expedite the implementation of the proposed improvements which would benefit the Park District, the High School and the Village, IDOT inquired if the Northbrook Park District would be willing to donate the necessary land acquisition. The Park District staff noted they are interested in seeing these improvements

IL 43 at Maple Avenue Improvement Meeting Minutes December 9, 2021 Page 3

implemented and were willing to bring it up for the Board's approval once IDOT sends them more information for their review and approval.

#### **Drainage Comments:**

The Park District noted that they do have some concerns over drainage at Voltz Road and IL 43 but they're unsure if it's due to a drainage issue along Voltz Road, a municipal road, or due to drainage coming from IL 43. IDOT noted that the impervious area being increased along IL 43 has been kept to a minimum by using a narrower width cross section to minimize impacts to the Park District and nearby residences. The drainage along the west side of IL 43 from Voltz Road to Maple Avenue maintains the existing open drainage pattern which sheet flows from the roadway down to the park. The Village of Northbrook will evaluate the drainage and have additional discussions with the Park District to identify where the problem is coming from. IDOT will share this information with their drainage engineers to determine if there are any modifications needed to its proposed drainage plan based on this feedback.

North of Maple Avenue, the proposed drainage plan will include a shallow swale and 24" pipe combination. Water will drain through a proposed 24" pipe across IL 43 connecting to the existing manhole at the intersection of IL 43 and Walters Avenue.

The Village expressed interest in sidewalk improvements along IL 43 further north of Walters Avenue outside of this project's logical termini. IDOT noted that there are no current planned improvements along IL 43 north of Walters Avenue that would address sidewalks adjacent to IL 43. Should the Village wish to proceed with bicyclist and/or pedestrian accommodations along Waukegan Road, several potential alternative funding sources were identified and the improvement would need to be processed either thru IDOT's Bureau of Local Roads and Streets for local/federal funding or the IDOT's Permit Section.

#### **Northbrook Junior High School Comments**:

The school has been using more of the north field and south field but not areas close to Waukegan Road. The project improvement will not have real impact to Northbrook Junior High School property. The school will be kept informed about the construction duration and traffic control plans in order to assist them in modifying their school's transportation plans as appropriate.

Construction of the roadway is expected to last 1 to 2 construction seasons (typically March thru November) depending on when the project is let and starting time of the project. Typically, IDOT would time construction activities to have utilities relocated early spring and begin roadway construction during summertime to minimize impacts to school activities. It is not possible to avoid all construction while school is in session, so it is expected that there will be delays associated with the roadway

IL 43 at Maple Avenue Improvement Meeting Minutes December 9, 2021 Page 4

construction which would be typical for any roadway improvement; however, IDOT will maintain close coordination to ensure traffic pattern changes are being communicated with the public.

#### **Northbrook Park District Comments**:

Northbrook Park District noted that the replacement of the existing sidewalk is in line with their proposed plans to provide improved bicycle and pedestrian facilities at the park and are open to having board discussions about donating the land needed by IDOT.

IDOT will refine the Section 4f Document required by Federal regulations and share it with the Park District and will copy the Village. Once the Park District has reviewed the document and is in agreement with it, IDOT would open it up for public input on IDOT's website and in newspaper advertisements. IDOT will share and address any public comments received and obtain the necessary concurrences from the Park District and the FHWA.

#### **Next Steps:**

• IDOT will send the Draft Section 4f DeMinimis to the Northbrook Park District and the Village of Northbrook for review and concurrence.

Prepared by: Phuong Huynh/ Amruta Mate/Carlos Feliciano - IDOT



Parks and Planning Department 545 Academy Drive Northbrook, IL 60062

847.291.2960

nbparks.org

October 29, 2019

Anthony J. Quigley, P.E.
Region One Engineer
Office of Highways Project Implementation/Region 1/District 1
201 West Center Court
Schaumburg, IL 60196-1096

Illinois Department of Transportation

Project & Environmental Studies

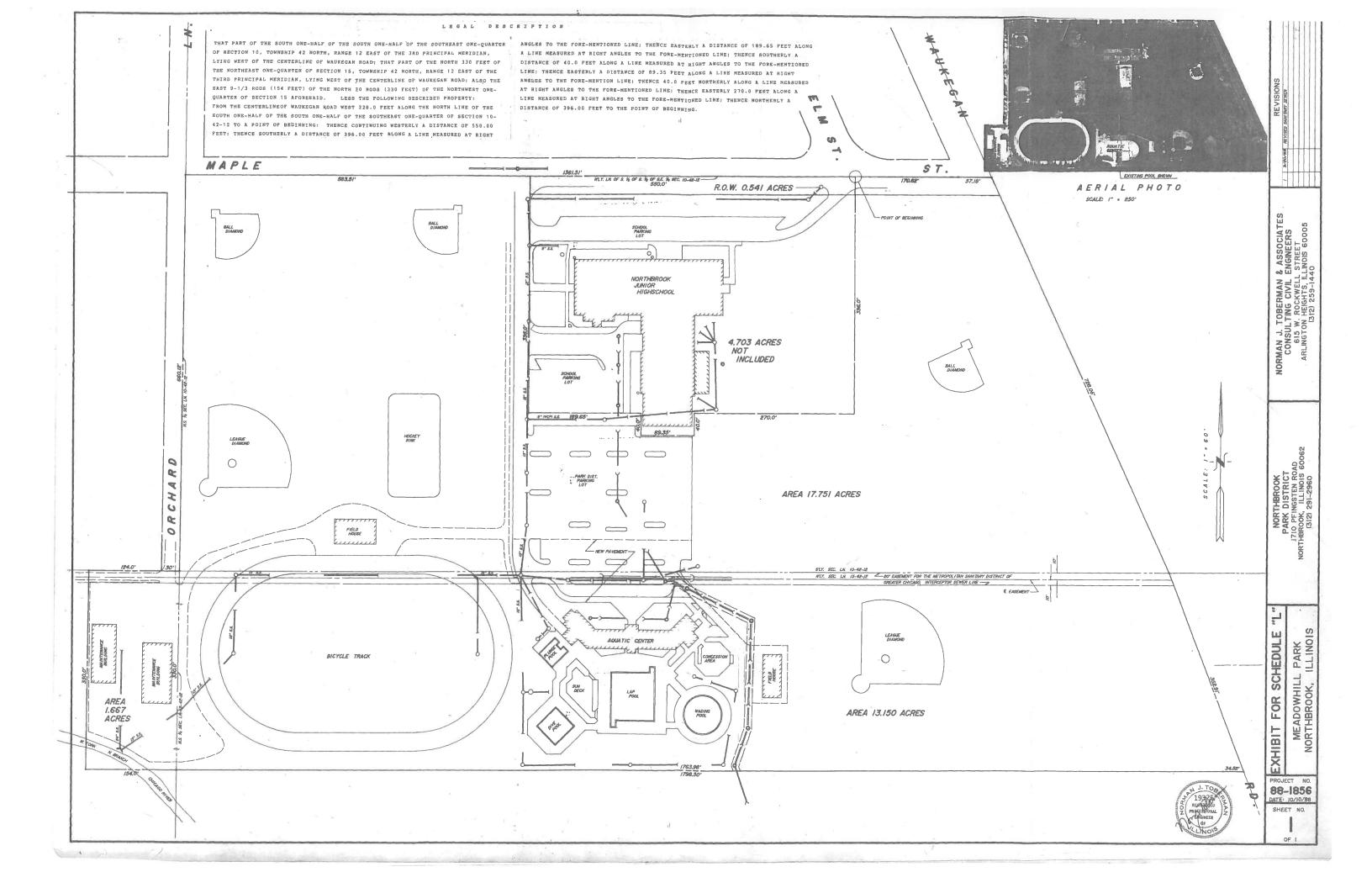
Route: Illinois Route 43 Limits: at Maple Avenue County: Cook County

- 1. Is the property publicly owned? Yes
- 2. Is it publicly used as a park, recreational area, wildlife and/or waterfowl refuge? It is publicly used as a park.
- 3. Is it on, or eligible for, the National Register of Historic Places (NRHP)? No
- 4. Size in acres, as well as a right-of-way plat and/or site plan. 32.8 (Site plan/Plat attached)
- 5. Common name and type of facility (recreation, historic, etc.) Meadowhill Park
- 6. Available recreational activities (fishing, swimming, bike trails, etc.) Athletics (baseball, soccer), Teams
  Challenge Course, Climbing Wall, Aquatic Park, Inline/Ice Hockey Rink, basketball, Velodrome (bike racing),
  Walking/biking path
- 7. Facilities, existing and planned (description and location) Aquatic Center, 2 indoor programming facilities. See attached site layout and Master Plan).
- 8. Usage (approximate number of users for each activity) Aquatics; Teams Course; Baseball; Soccer = 65,000
- 9. Relationship to other similarly used lands in the vicinity **Pathway connects Meadowhill Park to Techny Prairie**Park & Fields.
- 10. Access (pedestrian, bicycle, equestrian, and vehicular) Access is available by vehicle, bicycle or pedestrian.
- 11. Ownership and applicable clauses affecting title, such as covenants, restrictions or conditions including forfeiture or federal encumbrances (i.e. LAWCON funds) **Title has sanitary and water utility easements.**
- 12. Unusual characteristics of the property (flooding, vegetation, terrain conditions, or any other future plans) **The property receives stormwater from Waukegan Road. See #7.**
- 13. A map identifying the extent of your holdings in the area of the proposed improvement. **Site map attached. See**#4 & 7

Sincerely

**Ed Dalton** 

**Director of Parks & Properties** 



ALBERT SCHMITT, - PRES. ALBERT C. SCHMITT, SECY.-TREAS. Service Surveying & Engineering Company ENGINEERING BUILDING EOS W. WACKER DRIVE CHICAGO 6, ILLINOIS PLAT of SURVEY THAT PART OF THE 5.1/2 OF THE 5.1/2 OF THE 5.2.1/4 OF SECTION 10, T. 42 N., R. 12 E. OF THE 34° P.M., LYING WEST OF THE CENTER LINE OF WAUKEGAN ROAD; THAT PART OF THE NORTH 350 FEET OF THE N.E.1/4 OF SECTION 15, T. 42 N., R. 12 E. OF THE 34° P.M., LYING WEST OF THE CENTER LINE OF WAUKEGAN ROAD; ALSO THE EAST 9/3 RODS (154 FEET) OF THE NORTH 20 RODS (350 FEET) OF THE N.W.1/4 OF SECTION 15 AFORESAID. LOT A **"A"** MAPLE AVE WIRE FENCE T 36 ASSESSORS DIVN. MAPLE BREE'S TERRACE - REC. SEPT. 6, 1955 - DOC. # 16352545 - RE-REC. OCT. 7, 1955-DOC#16384854 (N. LINE OF 3/2 OF 3/2 OF 3E/4 OF SECTION 10-42-12-"B" DECHARO GROVE - REC. MAY 26, 1950 - DOC# 1297447 TORR. 12 SYCAMORE LANE ADD'N-REC. DEC. 18, 1946-DOC#19961552 13 JOSEPH F. ANETSBERGER'S RESUB.-REC. JUNE ZI, 1954 DOC. #15938553 -AREA - 22.9947 ACRES-5 LINE OF SECTION 10-42-12. CONNECTION ILLINOIS 5. LINE OF LOT 36 ASSESSORS DIV'N .-1673.d / LINE OF SECTION 15-42-12-OF ZOFT EASEMENT FOR SANITARY SEWER "D" VOLTZ RD. -WE57-L-AREA = 13.1496 ACRES . 1798.50 . . C. WIRE . FENCE .. C 5. LINE OF N. 330 FT. OF N.E.1/4 OF SECTION 15-42-12-STATE OF ILLINOIS) 55.

COUNTY OF COOK) 55.

I, ALBERT SCHMITT, an Illinois Land Surveyor, do hereby cartify that I have surveyed the property described above and that the Plat hereon drawn is a correct representation thereof.

All Measurements are corrected to tet? F.

CHICAGO, OCTOBER 24, 1957 TABLE OF AREAS 22.9947 ACRES IN S.E. 1/4 SECTION 10 13.1496 " " N.E.'/4 1.6667 " " N.W.'/4 FOR- SOCIETY OF THE DIVINE WORD BY- B. F. JOHNSTON, ATT'Y. 37.8/10 ACRES - TOTAL AREA IN THIS SURVEY ORDER Nº 6555 MEASUREMENTS ARE SHOWN IN FEET & DECIMALS SCALE LIN = 100 FT. REVISED SEPT 19, 1958

## MEADOWHILL MASTER PLAN | SITE PLAN



#### **LEGEND**

- 1 BASEBALL FIELD
- 2 GATEWAY SIGN
- 3 MEADOW
- 4 PEDWAY
- UPDATED PLAYGROUND (2-5 YEARS OLD)
- 6 STORMWATER
- SHELTER WITH ADDITIONAL STORAGE AND RESTROOMS
- 8 BASKETBALL COURT
- 9 HOCKEY RINK
- PLAYGROUND (2-12+ YEARS OLD)
- MULTI-PURPOSE SOCCER FIELD (40X60 YARDS)
- 12 U7 SOCCER FIELD
- 13 U8 SOCCER FIELD
- 14 U11 SOCCER FIELD
- INNER VELODROME SOCCER FIELD
- 16 MAINTENANCE FACILITY
- 17 WETLAND BOARDWALK
- TEAMS COURSE FOREST RESTORATION
- EXISTING CLIMBING WALL WITH NEW PLAZA SPACE
- VILLAGE PROPOSED BIKE LANE
- 21 BIKE PARKING
- 22 INDOOR SPACE ADDITION



Project and Environmental Studies

Route:

Illinois Route 43

Limits:

at Maple Avenue

County:

Cook County

October 3, 2019

Ms. Penelope Randel Board President Northbrook Park District 545 Academy Drive Northbrook, IL 60062

#### Dear Board President Randel:

The Illinois Department of Transportation (Department) has recently initiated preliminary engineering and environmental studies (Phase I) for the improvement of Illinois Route 43 (S. Waukegan Avenue) at Maple Avenue in the Village of Northbrook in Cook County. A location map is enclosed for your reference. This improvement is not currently included in the Department's FY 2019-2024 Proposed Highway Improvement Program. However, this project will be included in the Department's priorities for future funding consideration among similar improvement needs throughout the region. The proposed project is anticipated to consist of intersection improvements.

The subject improvement is in the vicinity of the Meadowhill Park of the Northbrook Park District. At this early stage in project development, the Department requests that you provide some background information concerning these holdings. The following information would be of particular interest to the Department:

- 1. Is this property publicly owned?
- 2. Is it publicly used as a park, recreational area, wildlife and/or waterfowl refuge?
- 3. Is it on, or eligible for, the National Register of Historic Places (NRHP)?
- 4. Size in acres, as well as a right-of-way plat and/or site plan
- 5. Common name and type of facility (recreation, historic, etc.)
- 6. Available recreational activities (fishing, swimming, bike trails, etc.)
- 7. Facilities, existing and planned (description and location)
- 8. Usage (approximate number of users for each activity)
- 9. Relationship to other similarly used lands in the vicinity
- 10. Access (pedestrian, bicycle, equestrian, and vehicular)
- Ownership and applicable clauses affecting title, such as covenants, restrictions or conditions including forfeiture or federal encumbrances (i.e., LAWCON funds)

- 12. Unusual characteristics of the property (flooding, vegetation, terrain conditions, or any other future plans)
- 13. A map identifying the extent of your holdings in the area of the proposed improvement

If you have any questions or need additional information, please contact Carlos A. Feliciano, In-House Project Studies Unit Head, at (847) 705-4106.

Very truly yours,

Anthony J. Quigley, P.E. Region One Engineer

By:

Steven E. Schilke, P.E.

Project and Environmental Studies Section Chief

#### Attachment

cc: Mr. Ed Dalton, Director of Park & Planning, Northbrook Park District

Dr. Scott Meek, Principal, Northbrook Junior High School

bcc: File

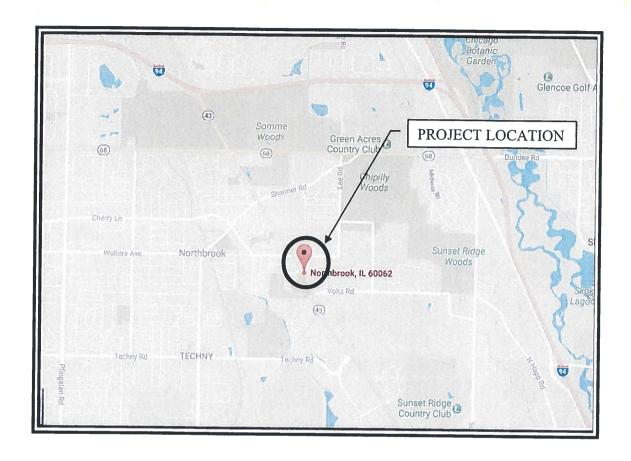
#### **CC Mailing List:**

Mr. Ed Dalton
 Director of Parks & Planning
 Northbrook Park District
 545 Academy Drive
 Northbrook, IL 60062

Dr. Scott Meek
 Principal
 Northbrook Junior High School
 1475 Maple Avenue
 Northbrook, IL 60062

S:\Gen\WP\p&es\INHSE\Projects- Active\IL 43 at Maple Avenue\5. Project Report\2-Coordination-Documentation\D-3 Coordination\D-3.6 Forest Preserve\Initial Letter- Forest Preserve-Park-Public Property.docx

#### LOCATION MAP



Route: IL Route 43 (Waukegan Rd.)

Limits: at Maple Ave.

County: Cook

P-91-185-17



#### Illinois Route 43 at Maple Avenue - Section 4(f) *De Minimis* Documentation MeadowHill Park Northbrook Park District

Appendix C
Public Review

The Illinois Department of Transportation (IDOT) is currently engaged in engineering and environmental studies for the improvement of Illinois Route 43 at Maple Avenue in the Village of Northbrook, in Cook County. The scope of work for the improvement consists of intersection improvements. IDOT is seeking public comments on impacts the Illinois Route 43 at Maple Avenue improvement will have on the Meadowhill Park, which is owned and operated by the Northbrook Park District.

The Meadowhill Park is protected under federal regulations originally enacted as Section 4(f) of the Department of Transportation Act of 1966, which protect public parks, recreational areas, and wildlife and waterfowl refuges, as well as public or private historical sites. IDOT anticipates a de minima impact finding for the Meadowhill Park, based on the determination that the project will not adversely affect the features, attributes, or activities qualifying the property for protection under Section 4(f).

The project will impact 0.15 acres of right-of-way in fee simple acquisition for the construction of the proposed roadway widening, proposed shoulder and regrading, and 0.811 acres of right-of-way in temporary easement for the construction of a 10-ft side-path and temporary sidewalk. Documentation of this proposed action and its impacts, including avoidance, minimization, mitigation, or enhancement measures will be available at the following locations:

DATE: September 14th, 2022 to October 14th, 2022 TIBE 9:00 AM to 3:00 PM, Monday thru Friday PLACE: Illinois Department of Transportation Bureau of Programming – 4th Floor 201 West Center Court Schaumburg. IL 60196

OR

Northbrook Park District 545 Academy Drive Northbrook, IL 60062

An electronic version of this documentation is available on the IDOT website at https://idot.illinois.gov/transportation-system/environment/index

Written comments can be submitted at the IDOT office, mailed to the IDOT office, or sent electronically to the above referenced website. Comments received by October 14, 2022, will become part of the public record.

This comment period will be accessible to people with disabilities. Anyone needing special assistance including Spanish interpretation should contact Carlos Feliciano at (847) 705-4106. Persons planning to visit the site to review the documents who will need a sign language interpreter or other similar accommodations should notify the Department's TTYITTO number (866) 273-3681 at least five (5) days prior to the visit.

All correspondence regarding this project should be sent to:

Illinois Department of Transportation 201 W. Center Court Schaumburg, IL 60196-1096 Attn: Bureau of Programming Amruta Mate. P.E. / Amruta.Mate@lllinois.gov

#### CERTIFICATE OF PUBLICATION

Paddock Publications, Inc.

## Northwest Suburbs Daily Herald

Corporation organized and existing under and by virtue of the laws of the State of Illinois, DOES HEREBY CERTIFY that it is the publisher of the Northwest Suburbs DAILY HERALD. That said Northwest Suburbs DAILY HERALD is a secular newspaper, published in Arlington Heights and has been circulated daily in the Village(s) of: Arlington Heights, Barrington, Barrington Hills, Bartlett, Buffalo Grove. Deer Park, Des Plaines, Elk Grove, Franklin Park, Glenview, Hanover Park, Hoffman Estates, Inverness, Melrose Park, Morton Grove Mt Prospect, Niles, Northbrook, Northfield, Northlake, Palatine, Park Ridge, Prospect Heights, River Grove, Rolling Meadows, Rosemont, Schaumburg, Schiller Park, South Barrington, Streamwood, Wheeling, Wilmette

County(ies) of Cook

and State of Illinois, continuously for more than one year prior to the date of the first publication of the notice hereinafter referred to and is of general circulation throughout said Village(s), County(ies) and State.

I further certify that the Northwest Suburbs DAILY HERALD is a newspaper as defined in "an Act to revise the law in relation to notices" as amended in 1992 Illinois Compiled Statutes, Chapter 715, Act 5, Section 1 and 5. That a notice of which the annexed printed slip is a true copy, was published 09/14/2022, 10/05/2022 in said Northwest Suburbs DAILY HERALD.

IN WITNESS WHEREOF, the undersigned, the said PADDOCK PUBLICATIONS, Inc., has caused this certificate to be signed by, this authorized agent, at Arlington Heights, Illinois.

PADDOCK PUBLICATIONS, INC. DAILY HERALD NEWSPAPERS

Designee of the Publisher and Officer of the Daily Herald

Control # 4588228

TORRES, Respondent. Case Number 2022DN000327 DOMESTIC RELATIONS PUBLICATION -

PUBLICATION The requisite offidavit of publication having been file:
NOTICE IS HEREBY GIVEN TO YOU RAFAEL.
RAMIREZ TORRES, Respondent in the above entitled sult that said sult has been commenced in the Circuit Court of DuPage County, Domestic Relations Division, 505 N County Farm Rd, Wheaton, IL 60187 by the said petitioner against you for JUDG-MENT FOR DISSOLUTION OF MARRIAGE and for other relief; that summons was duly issued out of the said court against you as provided by law, and that he said sult is now pending. Now, therefore, unless RA-FAEL RAMIREZ TORRES, the said down and that he said sult is now pending. Now, therefore, unless RA-FAEL RAMIREZ TORRES, the said above named respondent file your answer to said Complaint or otherwise make your appearance therein, on or before OCTO-BER 11, 2022, JUDGMENT FOR DISSOLUTION OF MARRIAGE, may be entered against you at any time ofter that day and Judgment entered in accordance with the privace provider. Visit http://www.lilinois.courfs.gov/service.provider.sov/service.provider.lr you need additianal help or have trouble e-filing, visit http://www.lilinois.courfs.gov/service.provider.lf you need additianal help or have trouble e-filing, visit http://www.lilinois.courfs.gov/service.provider.lf you need additianal help or have trouble e-filing, visit http://www.lilinois.courfs.gov/service.provider.lf you need additianal help or have trouble e-filing, visit http://www.lilinois.courfs.gov/service.provider.lf you need additianal help or have trouble e-filing, visit http://www.lilinois.courfs.gov/service.provider.lf you need additianal help or have trouble e-filing. Dated AUGUST 22, 2022 (ALUSVI RODRIGUEZ DE LEON Candice Adams Clerk of the Circuit Court

#### al@alkolalaw.com 6212-926499 (4587453) LOST YOUR PET?

Al Kola 1751 S Naperville Rd Wheaton IL 60189 6304070200

Ger the whole Northwest Suburban area looking for it. Place an ad in the DAILY HERALD Classified.

tition to act as surery in me Eighteenth Judicial Circuit Court, DuPage County, Illinois, as provided by Rules 21.00 et sea, of the rules of said Court. That a hearing upon said petition has been set for OCTOBER 12, 2022 at 19:00 a.m. before the Honorable Judge ANNE T. HAYES in courtroom 2005 at the DuPage County Judicial Center 950. N. County Farm Road, Wheaton, IL 60187. Any person objecting to said Corporation to act as surely in the Eighteenth Judicial Circuit Court, DuPage County, Illinois may file an objection thereto and appear and be heard on said objection at the time and place specified for hearing on said petition. WITNESS CANDICE ADAMS Cierk of the 18th Judicial Circuit Court Duty 222 Wichael J Weber Dinsmore & Shohl LLP 222 West Adams St Suite 3400 Chicage IL 60606

3400 Chicago IL 60606 312-775-1742 michael.weber@din-smore.com 6212-926519 (4587502)

FOUND A LOST PET? Reunite it with its owner quickly DAILY HERALD Classified Found Ad.

#### Did You Know That Ali **Real Estate Advertisments** Can Also Be Found Online?

Just Go To: marketplace. dailyherald.com

Then Click on the Homes For Sale or Rental Links Under the Marketplace
Heading to Find All
of Your Local
Real Estate

Parcel Nos. : IN90112. IN90112TE
Job No. R. 91-801-83
JURN DEMAND
PUBLICATION NOTICE
The requisite affidavit having been duly filed herein, NoTICE 15 HEREBY GIVEN TO ALL UNKNOWN OWNERS
and NON-RECORD CLAIMANTS IN THE ABOVE-ENTITILED ACTION, that said action has been commenced in
said Court by the Pilaintiff, naming you as Defendant(s)
therein and praying that just compensation be made for the
properties sought in such action; that Pilaintiff be granted
fee simple title and temporary eosements to same, said
properties possessing legal descriptions as listed:
Route: IL RT 56 (Butterfield Road) Section:
County: DuPage
Job No.: R-91-001-03
Parcel No.: 1870112
Station: 175+10.61 (IL RTE 56) to 762+22.98 (IL RTE 53)
Index No.: 05-26-40-014
That part of Lot 2 in Butterfield Commons Resubdivision,
In the Southeast quarter of Section 26, Township 39 North,
Range 10 East of the Third Principal Meridian, according
to the plat thereof recorded March 17, 2021 as document
number R2021-042477, in DuPage County, Illinois, bearings
and distances are based on the Illinois State Plane Coordinate System, Eost Zone, NAD83 (2011 Adiustment), with a
combined factor of 0.99995005; described as follows:
Beginning of the Northeast carner of said Lot 2; thence
South 01 degree 57 minutes 01 seconds West, clong the East
line of said Lot 2 to the Southeast carner of said Lot 2; thence
South 01 degree 57 minutes 01 seconds West, clong the East
line of said Lot 2 to the Southeast carner of said Lot 2; thence
South 01 degree 57 minutes 01 seconds West, 1001 segrees 57 minutes 22 seconds
East, 123.09 feet; thence North 04 degrees 03 minutes
34 seconds West, 5.05 feet; thence North 10 degrees 03 minutes
34 seconds West, 5.05 feet; thence North 10 degrees 03 minutes
34 seconds West, 5.05 feet; thence North 10 degrees 04 minutes
35 seconds West, 5.05 feet; thence North 10 degrees 05 minutes
36 seconds West, 5.05 feet; thence North 10 degrees 05 minutes
37 feet to the Point of Beginning.
36 feet to the Point of Beginning.
36 feet to the Point

#### **Public Hearings** & Notices

#### **Public Hearings** & Notices

Special Assistant Attorney General 23383 SCHMIDT & BARBROW, P.C., 300 S. County Form Road, Suite F Wheaton, Illinois 60187, 630-690-0100 ibarbrow@Schmidtbarbrow.com 6212-926502 (4587455)

The Illinois Department of Transportation (IDOT) is currently engaged in engineering and environmental studies for the improvement of Illinois Route 43 at Maple Avenue in the Village of Northbrook, in Cook County. The scope of work for the improvement consists of intersection improvements. IDOT is seeking public comments on impacts the Illinois Route 43 at Maple Avenue improvements. IDOT is seeking public with the provided of the provided in ments. IDOT is seeking

The Meadowhill Park is protected under federal regulations originally enacted as Section 4(f) of the Department of Transportation Act of 1966, which protect public parks, recreational areas, and wildlife and waterflow refuges, as well as public or private historical sites. IDOT anticipates a de minimis impact finding for the Meadowhill Park, based on the determination that the project will not adversely affect the features, attributes, or activities qualifying the property for protection under Section 4(f).

The project will impact 0.15 acres of right-of-way in fee simple acquisition for the construction of the The project will impact of to acted or injurtur-way in red ships acquisition to the constructor of the proposed roadway widening, proposed shoulder and regreding, and 0.811 acres of right-of-way in temporary easement for the construction of a 10-B side-path and temporary sidewalk. Documentation of this proposed action and its impacts, including avoidance, minimization, mitigation, or enhancement sures, will be available at the following locations:

DATE: September 14th, 2022 to October 14th, 2022 TIME: 9:00 AM to 3:00 PM, Monday thru Friday PLACE: Illinois Department of Transportation Bureau of Programming – 4th Floor 201 West Center Court Schaumburg, IL 60196

Northbrook Park District 545 Academy Drive Northbrook II 60062

Written comments can be submitted at the IDOT office, mailed to the IDOT office, or sent electronically to the above referenced website. Comments received by October 14, 2022, will become part of the public

This comment period will be accessible to people with disabilities. Anyone needing special assistance including Spenish Interpretation should contact Carlos Feliciano at (847) 705-4106. Persons plenning to visit the site to review the documents who will need a sign lenguage interpreter or other similar accommodations should notify the Department's TTYTTD number (868) 273-3681 at least five (5) days prior to the visit.

All correspondence regarding this project should be sent to:

Illinois Department of Transportation 201 W. Center Court Schaumburg, IL 60198-1096 Attn: Bureau of Programming Amruta Mata, P.E. / Amruta Mate@illinois.gov

**Transportation** Ilinois Department of Public Comment



Job No.: R. 491-WI-143
Parcel No.: 1 N90111A
Station: 761 + 46.87 1 76
017That part of Lof 1 16
Plat No. 2, being a subd
quarter of section 26 and
35, both in Township 30 N
Principal, Median, accor
augusouth 101 Minots, bear
the Illinais State Plane
NAD83 (201) Adjustmen
0.9995005; described as fc
Commencing at the most
1; thence North 01 degree
along an East line of said
Way line of Illinais Route;
recorded September 18, 1
178 and Book 21 of Plats,
178 and Book 21 of Plats
20,03 feet; thence South
West along said East and
Beginning.
Said parcel containing 0.0
Route: IL RT 56 (Butterfit
County: DuPage
Job No.: R-91-001-03
Parcel No.: 1 N90111 B
Station: 759+14.03 to 759+
That port of Lof 1 in Butte
No. 2, being a subdivision
of Section 26 and the North
1878, as Document Numb
Illinois, bearings and dis
State Plane Coordinate S
Adjustment), with a cor
scribed as follows:
Beginning of the most South
West along said East and
1878, as Document Numb
Illinois, bearings and dis
State Plane Coordinate S
Adjustment), with a cor
scribed as follows:
Beginning of the most South
West along soid East and
Degraning and the Most
State Plane Coordinate S
Adjustment), with a cor
scribed as follows:
Beginning of the most South
West along soid East and
Degraning of the most South
West along soid East and
Degraning of the most South
West along soid East ond
Degraning of the Most
North 10 degrees 57 minut
Doundary line of said Lof
North 11 of Section 18 and
North 11 of Section 18 and
North 18 and Book 21 of
Degranics on the Most
North 18 and Book 21 of
Degranics on the Most
North 18 and Book 21 of
Nort

NOW, THERRETORE, univise make your appearar inling the same in the Offi Courthouse in DuPage Co SEPTEMBER 30, 2022. A BE ENTERED AGAINSTONE ANDICE ADAINSTONE CIRCUIT Clerk, Clerk of the Name: The Department Illinois Plaintiffs Attorney: Jank Attorney General, Firm SCHMIDT & BARBROV Farm Road, Suite F, City Telephone: 330-490-0100 e-mail: joborbrow@schmi6212-926484 (4587424)



#### media group

Sold To: Images Inc - CU00036406 1250 E Diehl Rd, Ste 401 Naperville,IL 60563-9389

Bill To: Images Inc - CU00036406 1250 E Diehl Rd, Ste 401 Naperville,IL 60563-9389

#### **Certificate of Publication:**

Order Number: 7284949

Purchase Order: 7284949 (IDOT) Public Comment

State of Illinois - Cook

**Chicago Tribune Media Group** does hereby certify that it is the publisher of the Northbrook Star. The Northbrook Star is a secular newspaper, has been continuously published Weekly for more than fifty (50) weeks prior to the first publication of the attached notice, is published in the City of Northbrook, Township of Northfield, State of Illinois, is of general circulation throughout that county and surrounding area, and is a newspaper as defined by 715 IL CS 5/5.

This is to certify that a notice, a true copy of which is attached, was published 2 time(s) in the Northbrook Star, namely one time per week or on 2 successive weeks. The first publication of the notice was made in the newspaper, dated and published on 9/15/2022, and the last publication of the notice was made in the newspaper dated and published on 10/06/2022.

This notice was also placed on a statewide public notice website as required by 715 ILCS 5/2. 1.

PUBLICATION DATES: Sep 15, 2022; Oct 06, 2022.

#### Northbrook Star

In witness, an authorized agent of The Chicago Tribune Media Group has signed this certificate executed in Chicago, Illinois on this

7th Day of October, 2022, by

**Chicago Tribune Media Group** 

Jeremy Gates

#### CHICAGO TRIBUNE

media group

#### Illinois Department of Transportation Public Comment

The Illinois Department of Transportation (IDOT) is currently engaged in engineering and environmental studies for the improvement of Illinois Route 43 at Maple Avenue in the Village of Northbrook, in Cook County. The scope of work for the improvement consists of intersection improvements. IDOT is seeking public comments on impacts the Illinois Route 43 at Maple Avenue improvement will have on the Meadowhill Park, which is owned and operated by the Northbrook Park District.

The Meadowhill Park is protected under federal regulations originally enacted as Section 4(f) of the Department of Transportation Act of 1966, which protect public parks, recreational areas, and wildlife and waterfowl refuges, as well as public or private historical sites. IDOT anticipates a de minimis impact finding for the Meadowhill Park, based on the determination that the project will not adversely affect the features, attributes, or activities qualifying the property for protection under Section 4(f).

The project will impact 0.15 acres of right-of-way in fee simple acquisition for the construction of the proposed roadway widening, proposed shoulder and regrading, and 0.811 acres of right-of-way in temporary easement for the construction of a 10-ft side-path and temporary sidewalk. Documentation of this proposed action and its impacts, including avoidance, minimization, mitigation, or enhancement measures, will be available at the following locations:

DATE: September 14th, 2022 to October 14th, 2022 TIME: 9:00 AM to 3:00 PM, Monday thru Friday PLACE: Illinois Department of Transportation Bureau of Programming – 4th Floor 201 West Center Court Schaumburg, IL 60196

#### OR

Northbrook Park District 545 Academy Drive Northbrook, IL 60062

An electronic version of this documentation is available on the IDOT website at https://idot.illinois.gov/transportation-system/environment/index Written comments can be submitted at the IDOT office, mailed to the IDOT office, mailed to the IDOT office, or sent electronically to the above referenced website. Comments received by October 14, 2022, will become part of the public record.

Chicago Tribune - chicagotribune.com 160 N Stetson Avenue, Chicago, IL 60601 (312) 222-2222 - Fax: (312) 222-4014

#### CHICAGO TRIBUNE

media group

This comment period will be accessible to people with disabilities. Anyone needing special assistance including Spanish interpretation should contact Carlos Feliciano at (847) 705-4106. Persons planning to visit the site to review the documents who will need a sign language interpreter or other similar accommodations should notify the Department's TTY/TTD number (866) 273-3681 at least five (5) days prior to the visit.

All correspondence regarding this project should be sent to:

Illinois Department of Transportation 201 W. Center Court Schaumburg, IL 60196-1096 Attn: Bureau of Programming Amruta Mate, P.E. / Amruta.Mate@illinois.gov Sep. 15 & Oct. 6, 2022 -7284949 **LEGAL NOTICE** 

**PUBLIC HEARING** 

VILLAGE OF NORRIDGE -

ZONING BOARD OF APPEALS

# A Chicago Tribune Publication

ZONING BOARD OF APPEALS

NOTICE is hereby given that a public hearing will be held by the Zoning Board of Appeals on Monday, October 3, 2022, at 7:00 p.m. at the Village Hall, 4000 North Olcott Avenue, in the Village of Norridge, to consider a petition by the Village of Norridge, 4000 North Olcott Avenue, Norridge, Honor Son Control Control

The topics to be addressed at the public hearing on the proposed text amendments regarding the prohibition of short term rentals in various zoning districts in the Village of Norridge, include, but may not be limited, to changes or amendments to the following Articles of the Village of

(1) ARTICLE II Definitions, Repeal Subsection 1.9 - Boarding House, Amend Subsection 1.37 - Home Occupation, Amend Subsection 1.38 - Hotel, Motel, Repeal Subsection 1.40 Lodging House, and enact Subsection 1.56.1 defining Nort Term Residential Rental; (2) ARTICLE IV "H-I" Supplie-Family Residence District, Amend by enacting Section 1.4 - Prohibited Uses Subsection 1.4.1 Short Term Rentals;

Section IA. – Prohibited Uses Subsection IA.1 Short Term Rentals:
(3) ARTIGLE IV.A. "8-1.4" Single-Family Residence District, Amend by enacting Section IA. – Prohibited Uses Subsection IA.1 Short Term Rentals;
(4) ARTIGLE V. Pr.2. Two-Family Residence District, Amend by enacting Section IA. – Prohibited Uses Subsection IA.1 Short Term Rentals;
(5) ARTIGLE V.A. "R-2.4" Two-Family Residence District", Amend by enacting Section IA. – Prohibited Uses Subsection IA.1 Short Term Rentals;
(6) ARTIGLE V.A. "R-2.4" Internally Residence District", Amend by enacting Section IA. – Prohibited Uses Subsection IA.1 Short Term Rentals;
(7) ARTIGLE VIA. "S.4" Multiple-Family Residence District, Repeal Permitted Uses Subsection IA.1 Short Term Rentals;
(7) ARTIGLE VIA. "R-4" Multiple-Family Residential District Special Condominism Use Amend by enacting Section IA. – Prohibited Uses Subsection IA.1 Short Term Rentals;
(7) ARTIGLE VIA. "R-4" Multiple-Family Residential District Special Condominism Use Amend by enacting Section IA. – Short Term Rentals;

um Use Amend by enacting Section 2A – Prohibited Uses Subsection

minium Use Amend by enacting Section 2A – Promitteo uses outsets.

(8) ARTICLE VI-B "R-S" Multiple Family Residence District (Housing for the Elderly) Amend by enacting: Section 1A – Prohibited Uses Subsection 1A.1 Short Term Rentals;

(9) ARTICLE VII Business Districts, Amend by enacting: Section 1A Subsection 1.1 - Prohibited Uses Subsection 1A.1 Short Term Rentals;

(10) ARTICLE VIII "B-1" Restricted Neighborhood Business District,

Amend Required Conditions Subsection 2.1 by repealing the term "and odging", Amend by enacting Section 4A – Prohibited Uses Subsection

AA.1 Short Term Retails; staff of the AA.1 Short Term Retails; staff of the AA.1 Short Term Retails; staff of the AA.1 Short Term Retails; Amend Required Conditions Subsection 2.1 by repealing the term "and lodging", Amend by enacting Section 5A – Prohibited Uses Subsection 5A.1 Short Term Retails;

ba. I Short Term Rentals; (12) ARTICLEX "B-3" General Business District, Amend Required Conditions (12) ATTICLE X "8-3" General Business District, Amend Required Conditions. Subsection 2.1 by repealing the term "and Lodging rooms", Amend by enacting Section 5A – Prohibited Uses Subsection 5A.1 Short Term Rentals; (13) ARTICLE X-A" 8-4" Public Accommodations Business District, Amend by enacting Section 2A – Prohibited Uses Subsection 2A.1 Short Term Rentals; (14) ARTICLE X-B "C" Commercial District, Amend Required Conditions. Subsection 3A – Prohibited Uses Subsection 3A.1 Short Term Rentals; (15) ARTICLE X-M" Restricted Light Maufacturing District Amend Required Conditions Subsection 3A – Prohibited Uses Subsection 3A.1 Short Term Rentals; (15) ARTICLE X-M" Restricted Light Maufacturing District Amend Required Conditions Subsection 3A – Prohibited Uses of any type, by repealing the terms "dwelling rooms, lodging rooms and the like", Amend Section 6 Prohibited Uses by eracting Subsection 6.1 Short Term Rentals; (16) ARTICLE X-A Planced Illini Evenionments. Amend by eracting Section 6

(16) ARTICLE XI–A Planned Unit Developments, Amend by eracting Section 5A – Prohibited Uses Subsection 5A.1 Short Term Rentals.

Such other Zoning Amendments as may be determined to be appropriate as identified in the course of the public hearing.

as identified in the course of the public hearing.

The proposed text amendments are available for inspection at the office of the Village Engineer, at Village Hall 4000 N. Oloctt, Norridge Illinois 60706. The proposed text amendments may be added to or otherwise revised as a sesual of the public hearing. All interested persons should attend and will be given an opportunity to be heard. During the public hearing the Zoning Board Appeals will have testimory throm and consider any evidence presented by persons interested to speak on these matters. Persons wishing to appear at this hearing may do so in person or by attorney or other representative and may speak for or against the proposed text amendments. Communications in writing in relation thereto may be filed at such hearing or with the Zoning Board of Appeals in advance by submission to the Village Engineer at Village and the Village Engineer at Village Enginee

Janice J. Magnuson.

PUBLISHED by me this 15th day of September 2022 in the Norridge and Harwood Heights News. Gabriela Krasinski, Village Clerk

#### LEGALS

#### Bid Notice

#### LEGAL NOTICE CITY OF

EVANSTON

Itil and Request for Proposals
Available Offline
Report attors Resorative Housing
Refo Aumber: 22-58
All City of Evanston
solicitations will be advertised
on our wetstie:
Itil and the solicitations will be advertised
on our wetstie:
Itil and the solicitations will be advertised
on our wetstie:
Itil and the solicitation wetsties
and the solicitation of the solicitation wetsties
to a solicitation will be advertised
on our wetsties
to divide the solicitation of the solicitat

#### **APARTMENT FOR** RENT?

here! Many apartment and home hunters check the Classifieds before looking for a new place to live. Advertise your rental units with us to get a jump on the competition! Call

866-399-0537 or visit placeanad. tribunesuburbs.com

#### Bid Notice

#### Village of Lincolnwood Invitation for Sealed

PUBLIC NOTICE IS HEREBY GIVEN THAT the Village of Lin-colnwood ("Village") is solicit-ing proposals for the Village in order to retain the services of a qualified firm or individual to order to retain the services or a qualified tim or Individual to provide printing and mailing and qualified tim or Individual to provide printing and mailing and furtilliment service for vehicle and pet licersing, mailing and furtilliment service for vehicle and pet licersing. Proposals will be received by the Vilage of Lincolnwoot unfolding the proposals will be received by the Vilage of Lincolnwoot provided the proposals supplied to the vehicle of vehicle of the vehicle of veh one general response memo-randum on September 24, 2022. Electronic proposal packets will be available beginning Septem-ber 18, 2022. by confacting the 18, 2022 by confacting the 1745-4703 or confact benise Joseph at djosepholwu.org me Village respress the right to reject any or all proposals and to wave any irregularities and informatities.

#### DOES YOUR HOUSE **NEED REPAIRS?**

Find a repairman in the Business Service Directory.

#### Bid Notice

#### Village of Skokle Notice to Bidders

The Village of Skokle Is now accepting sealed BIDS for

Skokle North Shore Center for the Performing Arts UPS Reha-bilitation

Notice is hereby given that the Village of Skokle Will receive sealed BIDS at 5127 Oakton Street, Skokle, Illinois 60077 At-tention. Michael Aleksić, Assis-tant Finance Director until 11:00 a.m. local time on Thursday, September 29, 2022.

A mandatory pre-bld confer-ence will be held at 10:00a.m. Monday, September 19, 2022 at the North Shore Center for the Performing Arts, 9501 Skokle Blvd., Skokle, IL 60077.

Bilders will be required to certify that for all work to be performed pursuant to the Contract Documents, at least the prevailing rate of wages as found and determined by the illinois Department of Labor for Cook County will be paid to all workers and employees employed ers and employees employed and working on the project.

Any bid or proposal submitted unsealed, unsigned, faxed or reinfsealed, urlsighed, awed or re-ceived subsequent to the afore-mentioned date and time will be disqualified and returned to the bildder. The Village of Skokle reserves the right to reject any and all bids or barts thereor, to walve any irregularities or infor-malities in bildding procedures and to awed the contract in a man to awed the contract in a first procedure.

Michael Aleksic Assistant Finance Director Village of Skokle 9/15/22 7287237

#### Legal Notices

#### TIEW PARK DISTRICT COUNTY, ILLINOIS FOR PROPOSALS FIREWORKS DISPLAY

Notice is hereby given that sealed proposals will be received by the Board of Park Commissioners of the Glernview Park District, Glernview, Illinois for providing all labor, materials equipment, and services for the presentation of all Fourth of July Freenance Display.

Fireworks Display.

Proposals will be received until HURSDAY, OCTOBER 13, 2022. TOO PAN, at the clientwey many proposal properties of the properties of the

All proposals must use the forms supplied in the RFP and be enclosed in a sealed envelope and marked on the outside, "SEALED PROPOSAL; FIRE-WORKS DISPLAY 2023"

An electronic version of the RFP package can be obtained by calling 224-521-2246, or by email at Melissa.Marsh@glenvlewparks.

Proposals should be addressed

to: Melissa Marsh Glenvlew Park District 1930 Prairie Glenview, IL, 60025

The Board of Park Commissioners of the Gierniew Park District. Cook Country, Illinois reserves the right to reject any or all proposals or any part thereor, and to accept the proposal deemed to be in the best interests of the Gierniew Park District.

By order of the Board of Park Commissioners of the Glenview Park District, Cook County, Il-linois.

Dated this 15th day of September, 2022.

#### Michael McCarty Executive Director

Publication Date: September 15, 2022 9/15/2022 7288182

#### Place your automobile classified ad online at placeanad.

BUY LOW. SELL HIGH

#### **Sell Your Stuff** in the Classifieds!



to Place an Ad Call: 866-399-0537

#### Legal Notices

The Illinois Department of Transportation (IDDT) is currently engaged in engineering and environmental studies for the improvement of illinois Route 43 improvement of illinois Route 43 improvement of illinois Route 43 improvement consists of intersection improvements. DOT is seeking improvements in the Illinois Route 43 immobile in the Illinois Avenue improvement will have on the Meadowhill Park, which is owned and operated by the is owned and operated Northbrook Park District.

Northbrook Park District.

The Meadowhill Park is protected under federal regulations originally enacted as Section 40 of the Department of Transportation Act of 1956, which protect public parks, recreational act of 1956, which protect public parks, recreational enaction protect public parks, recreational enaction of 1956, which is sufficiently recreated to the protection of the protecti

The project will impact 0.15 acres of right-of-way in fee simple acquisition for the constitution of the proposed foaduay widening proposed shoulder and registaling and 0.811 acres of right-of-way in temporary assement for the construction of a 10-ft side-path and temporary sidewalk. Documentation or this proposed action and its rary sidewalk. Documentation of this proposed action and its impacts, including avoidance, minimization, mitigation, or enhancement imeasures, will be available at the following loca-

DATE: September 14th, 2022 to October 14th, 2022 TME: 9:00 AM to 3:00 PM, Monday thru Friday PLACE: Illinois Department of Transportation Bureau of Programming – 4th Floor 201 West Center Court Schaumburg, IL 60196

An electronic version of this documentation is available on documentation is available on the IDOT website at https://doc.illinois.gov/trans-portation-system/environ-ment/index written comments can be submitted at the IDOT office, mailed to the IDOT office, mailed to the IDOT office of the above referenced website. Comments received by October 14, 2022, will become part of the public record.

record.
This comment period will be accessible to people with dispolities. Anyone needing speak less around the provided assistance including Spanish interpretation should contract Carlos Feliciano at (847) 705-4106. Site of the provided at the provided assistance including spanish with the provided as the provided assistance in relief with the provided as the pro

All correspondence regarding this project should be sent to:

Illinois Department of Transpor-tation
201 W. Center Court
Schaumburg, II. 60196-1096
Attn: Bureau of Programming
Amruta Mate, P.E.
Amruta, Mateballilinois.gov
Sep. 15 & Oct. 6, 2022 7284949

#### APARTMENT FOR RENT?

The search begins here! Many apartment and home hunters check the Classifieds before looking for a new place to live. Advertise your rental

units with us to get a jump on the competition! Call 866-399-0537 or visit

placeanad. tribunesuburbs.com

#### Legal Notices

Glenview Park Board Com-missioner Candidate informa-tion for April 4, 2022 Election two seats on the seven-mem-ber Glenview Park District Board for April 4, 2022 Consolidated election, Each term is for six years. An individual interested years. An individual interested years. An individual interested years. An individual interested park Cistrict resident for at least one year prior to the election. Park Cistrict resident for at least one year prior to the election. Candidated posteriors are impala-able and may be picked up at the park District Administration under the park District Administration under the park District Administration produced to the park of the par

through Friday.

Nominating petitions may be circulated beginning september 20, 2022. An estimated minimum of 159 registered voters' signatures is required in order signatures is required in order filling period for the April electron will be 900 a.m. Month of the control of the April electron will be 900 a.m. Month of the control of the April electron will be 900 a.m. Month of the April electron will be 900 a.m. Month of the April electron of the April elec

Please Note: Glern/lew Park Dis-trict provides elections informa-Please Note: Glerniew Park Distion provides ear consistences for
the office of Park Commissioner
the office of Park Commissioner
only as a convenience and public Service. All efforts are made
accurate and current. However,
users should not consider this
information as an official or
authorate some as an official or
authorate some as an official
representation of the provided of the
proposition of the provided of the
construction of the provided and should contact an attorney
and should contact an attorney
to the provided as legal advice,
and should contact an attorney
to the provided as legal advice,
and should contact an attorney
to the provided as legal advice,
and should contact an attorney
to the provided as legal advice,
and should contact an attorney
to the provided as legal advice,
and should contact an attorney
to the provided as legal advice,
and should contact and attorney
to the provided as legal advice.

Information regarding the Glen-view Park District is available on the Park District website: www. glenviewparks.org 9/15/2022 7288198

NOTICE is hereby given that the Norwood Park Fire Protection District is accepting sealed bids for the purchase and installation of a Cassiment windows at its of a cassiment windows at the cassiment of a cassiment windows at the cassiment of the cassiment of a cassiment of a

above address.
Sealed Bids will be accepted at
Shorwood Park. File Protection
District unit A.OP Mon october
14, 2022 and no late bids will be
publicly opened at the Fire
Station at 3.0 pm. during the
Board of Trustees. The Norwood
Park Fire Protection District
reserves the right to reject any
or all bids received, to walve
any formalities or elect adulties
are formalities or elect adulties
of the Common of the Norwood
of the Norwood Park Fire Protection
Obstrict.

tion District. September 15, 2022 - 7286884

#### FROM TRASH TO TREASURE

Find yours in the Classified Garage Sale listings

**CALL** 

#### Legal Notices

The Village of Northfield has received an application for a minimal relief variance of 10% or less from the standards of the Village of Northfield Zoning Ordinance for the following:

Consideration of a request for a variation from Appendix A, Article VIII, Section 8.4, of the Zorian Code for a floor area ratio (FAB) variance to allow at FAR existing a lower far a floor and a flo

Submitted by Anthony and Kath-erine Divalerio

LEGALLY DESCRIBED AS:
LOT 21 AND THE SOUTH 17
FET OF LOT 22 IN BLOCK 10
IN ECORGE TROUN'S HOME
FIELD A SUBDIVISION OF LOT
20 AND THE WEST 1/2 OF LOT
19 IN COUNTY CLERK'S DIVINISION
OF SECTION 24, TOWNSHIP 20, TOWN

Real Estate Index No. 04-24-407-027

The application is available for review at the Building Department and the Village Welcomes submittal of written comments for fifteen (15) days from the date of publication which is Thursday, September 15, 2022.

Upon written notice of objection by any owner of property within two hundred fifty feet (250) of the site and received by the Building Department within the fifteen (15) day comment period, a hearing will be scheduled before the Zonling Board of Appendix Appeals, 9/15/2022 7286778

PUBLIC NOTICE
If you live in Niles 700 Kes who
have a child in grades K-8 who
have a child in grades K-8 who
have a child in grades K-8 who
have a private school and you are
oncerned about their educational growth and development,
heads of the child in the child in
hard the child in the child
hard the child
hard

#### APARTMENT FOR RENT?

here! Many apartment and home hunters check the Classifieds before looking for a new place to live.

Advertise your rental units with us to get a jump on the competition! Call 866-399-0537 or visit placeanad. tribunesuburbs.com

866-399-0537 TO 866-399-0537 **PLACE** 866-399-0537 ANAD 866-399-0537

> 866-399-0537 866-399-0537

> 866-399-0537