# For The Record 50223













1/////



## TABLE OF CONTENTS

#### Introduction..... 1 thru 4

#### PART I: PROPOSED IMPROVEMENTS FOR ILLINOIS HIGHWAYS ON THE STATE SYSTEM

Summary of Improvements to the State System FY 2023	I-1 thru I-3
State Program Accomplishments	Exhibit A

#### PART II: PROPOSED IMPROVEMENTS FOR ILLINOIS HIGHWAYS ON THE LOCAL SYSTEM

Summary of Improvements to the Local System FY 2023	II-1 thru II-2
Local Program Accomplishments Ex	khibit B

#### PART III: SUMMARY OF LOCAL BENEFITS FROM STATE ASSISTANCE

Summary of Local Benefits from State Assistance	III-1 thru III-17
---	-------------------

#### INTRODUCTION

The mission of the Illinois Department of Transportation is to provide safe, cost-effective transportation in ways that enhance quality of life, promote economic prosperity, and demonstrate respect for our environment. This report presents the accomplishment of projects included in the <u>State Fiscal Year 2023</u> <u>Proposed Improvements for Illinois Highways</u> that achieve this mission.

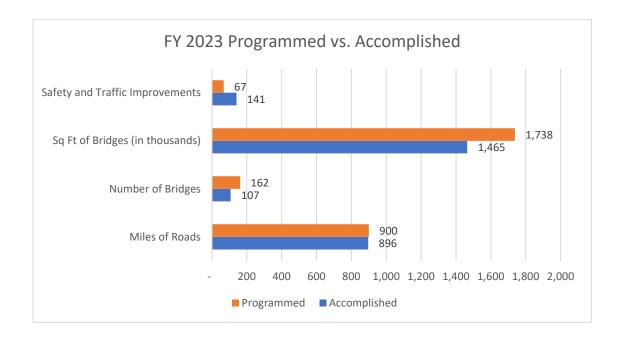
This report, For the Record, is an annual report of the awards and obligations of programmed projects in the FY 2023 Proposed Improvements for Illinois Highways, which is also referred to as the Annual Highway Improvement Program. For the Record meets the requirement for an annual report required by Illinois Statute 20ILCS 2705/2705-200(c) for FY 2023.

With the implementation of the Rebuild Illinois capital program on July 1, 2019, the program continues to be significantly larger than the Annual Highway Improvement Program in previous fiscal years. This historic increase allowed the department to move forward toward meeting the <u>Transportation Asset</u> <u>Management Plan (TAMP)</u> goals and fixing our state's crumbling infrastructure. The table below displays the total accomplishments for the past three fiscal years of the Rebuild Illinois capital program. For real time data on Rebuild Illinois Accomplishments, visit <u>our dashboard</u>.

4 Year Rebuild Illinois Totals - FY 2020 - FY 2023			
Total Investment	\$11.996B		
State System	\$9.170B		
Local System	\$2.826B		
Total Improvements			
State # of Projects	5,814		
State Miles	3,835		
State Bridges	267		
State Safety Improvements	501		
Local # of Projects	2,430		
Local Miles	1,474		
Local Bridges	250		
Local Safety Improvements	258		

The FY 2023 Annual Highway Improvement Program shows the projects IDOT planned to implement during state fiscal year 2023 from July 1, 2022, to June 30, 2023. The FY 2023 Annual Highway Improvement Program totaled \$3.962 billion, including \$2.765 billion for improvements on the state system and \$1.197 billion for improvements on local highways. As circumstances arose throughout the fiscal year, modifications were made to the program. After these modifications were made, the FY 2023 adjusted annual Highway Improvement program totaled \$4.202 billion - \$3.486 billion of which was awarded during the fiscal year.

A total of 900 miles of roads, 1,738,177 square feet of deck area (162 bridges) and 67 safety and traffic improvements were scheduled to be accomplished in the FY 2023 Annual Highway Improvement Program. In FY 2023, IDOT accomplished 896 miles of roads, 1,464,699 square feet of deck area (107 bridges) and 141 safety and traffic improvements. These figures are illustrated in the chart below.



The following tables display the number of projects awarded and their total cost during FY 2023.

FY 2023 Program Awards Summary in Dollars (\$Billions)				
	Annual Program	Adjusted Program		
Total Program Dollars	\$3.961	\$4.202		
Total Awarded Dollars	\$2.591	\$3.486		
% of Program	65.4%	82.9%		

FY 2023 Program Awards Summary in Number of Projects				
_	Annual Program	Adjusted Program		
Total # Programmed	1,493	2,241		
Total # of Awards	802	1,981		
% of Program	53.7%	88.4%		

The following notable projects were awarded during FY 2023:

- Interstate 90 (Kennedy Expressway) from Interstate 94 (Edens Expressway) to Hubbard Street (Express Reversible Lanes) in Cook County (District 1) This project consists of rehabilitating 36 bridge structures and the Reversible Lane Access Control (REVLAC) system, replacing overhead sign-structures, installing new signage, modernized LED lights, and pavement patching. The project was awarded at approximately \$69.9 million.
- Interstate 280 Designed Overlay in Rock Island County (District 2) This project involves the milling, overlay, patching, and guardrail replacement along Interstate 280 from East of the Illinois 92 interchange in Milan to East of the Milan Beltway. This project was awarded at approximately \$16 million.
- Illinois 71 from 0.5 Miles East of Illinois 126 to West of Orchard Road West of Oswego in Kendall County (District 3) This project includes a reconstruction of 3.8 miles of the existing two-lane pavement with two 12-foot lanes in each direction along with a 22-foot raised median. The project was awarded at approximately \$33 million.
- Illinois 17 over Illinois River in Marshall County (District 4) This project consists of the preservation and rehabilitation of the structure carrying Illinois 17 over the Illinois River at Lacon. The bridge preservation activities included bridge deck scarification, micro silica concrete overlay and bridge painting. Rehabilitation work included pier protection repairs, structural steel repairs and strengthening, roadway and navigational lighting, bridge drainage improvements and other collateral work. The project was awarded at approximately \$10.1 million.
- Designed Overlay Resurfacing of Interstate 55 from Logan County Line to 1.8 Miles South of Shirley in McLean County (District 5) This project is a designed overlay resurfacing project on Interstate 55 to inlay the deteriorating pavement surface and improve the integrity of the pavement structure. Included within the project limits are the ramps of the interchange between Interstate 55 and U.S. Route 136 and the termini of the ramps with the Funks Grove rest area to the point the ramps begin PCC pavement. Replacement of existing guardrail along the highway corridor is also included with the improvements. The project was awarded at approximately \$22.6 million.
- Interstate 55 in Montgomery County (District 6) This project includes resurfacing from 1.3 mile south of Waggoner to Macoupin Creek 0.4 mile south of County Highway 17 (Mine Avenue) at the Farmersville Interchange (5.5 miles). Bridge deck replacements were constructed on three local overhead bridges (County Highway 16 E of Waggoner, Township Road 37/Morrisonville Avenue, & County Highway 17/Mine Avenue at the Farmersville Interchange). The project was awarded at approximately \$24.8 million.
- US 40/Illinois 33/Fayette Avenue in Effingham County (District 7) This project is a reconstruction and add lane project. The improvements include reconstruction of the existing four 10-foot lane roadway to four 12-foot lanes and a center 12-foot two way left turn lane, storm sewer replacement, traffic signal modernization, and addition of bike/pedestrian

accommodations. This project begins west of Raney Street and extends to Banker Street in Effingham. The total length of the project is 0.82 miles. The project was awarded at approximately \$21.8 million.

- Interstate 270 Bridge Replacement over the Mississippi River in Madison County IL & City of St. Louis, MO (District 8) – This project includes the replacement of the existing Interstate 270 structure over the Mississippi River with two new structures. The new structures will accommodate a future widening of Interstate 270 to six lanes. The project was awarded at approximately \$496.2 million.
- Interstate 64 in Jefferson County (District 9) This interstate pavement reconstruction project will construct continuously reinforced concrete (CRC) pavement on top of the original CRC pavement with a bituminous bond breaker between the CRC pavements from the Washington County Line to Interstate 57 in Mt Vernon. The bridge decks will have a micro-silica overlay with joint repairs. The project was awarded at approximately \$94 million.

This report is divided into three sections: Part I for the state system, Part II for the local system and Part III for the local benefits. Also included are two exhibits. Exhibit A displays the awarded projects in the program, as well as projects carried over and additions made to the program throughout FY 2023 on the state highway system. Maps are at the end of each section for the highway districts and display the project locations. Exhibit B displays the awarded projects in the program, as well as projects carried over and additions made to the program.

PART I:

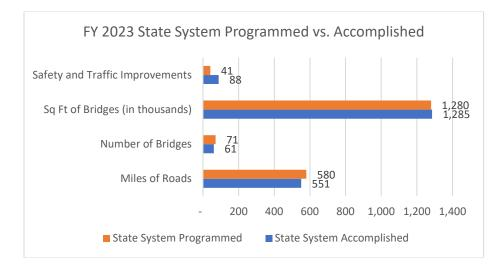
# FOR THE RECORD – 2023

## ILLINOIS HIGHWAY PROGRAM ACCOMPLISHMENTS

**ON THE STATE SYSTEM** 

#### **STATE SYSTEM**

The FY 2023 Annual Highway Improvement Program totaled \$3.962 billion, including \$2.765 billion for improvements on the state system. This investment allowed for 580 miles of roadway to be improved or added to the existing highway system, along with 1,280,136 square feet of deck area improvements (71 bridges) and 41 safety and traffic improvements. The actual accomplishments for FY 2023 are 551 miles of roadway improvements, 1,284,759 square feet of deck area improvements (61 bridges) and 88 safety and traffic improvements. These figures are illustrated in the chart below.



The following tables display the FY 2023 Annual Highway Improvement Program and awards summary for the state program. The adjusted program total for FY 2023 is \$3.067 billion. The program is adjusted because projects are delayed or moved ahead, projects are added, and some projects are deferred or determined not to be needed throughout the year. Improvements awarded on the state highway system using federal, state, and local funds during FY 2023 were \$2.743 billion for an accomplishment rate of 89.4% in dollars and an accomplishment rate of 86.4% for the number of projects.

FY 2023 State Program Awards Summary in Dollars (\$Billions)					
	Annual Program	Adjusted Program			
Total Program Dollars	\$2.765	\$3.067			
Total Awarded Dollars	\$2.190	\$2.743			
% of Program	79.2%	89.4%			
FY 2023 State Program Awards Summary in Number of Projects					
FY 2023 State Program	n Awards Summary i	n Number of Projects			
FY 2023 State Program	n Awards Summary in Annual Program	n Number of Projects Adjusted Program			
<b>FY 2023 State Program</b> Total # Programmed		-			
	Annual Program	Adjusted Program			

The state program awards are listed in Exhibit A. Additions to the program are noted with an "ADD," carryovers are noted with a "C/O".

#### **GUIDE TO THE LISTINGS**

For each project accomplished, the following information is provided:

- Route/City- the marked route designation and/or street name and identifies the city. For those
  improvements on unmarked state routes and local system routes, the system designation and route
  number are provided. Some funds have been awarded for improvements at various locations. In these
  cases, "Various" is noted in the route designation. Also shown is the identification number for each
  project (0-XXXXX-XXXX), which corresponds to the number in the program.
- County the county or counties where the improvement is located.
- Description this item includes both a description of the location of the project and the type of improvement.
- Award Date for awards this is the date the program item was awarded. For obligations, this is the date the obligation was approved.
- TAMP Category identifies the Transportation Asset Management Plan (TAMP) category that the projects fall within.
- Award Cost total of awards or obligations charged to the program item.
- The first digit of each page number indicates the district in which a project is located. For example, all projects shown on page 6 4 are located in District 6.

### **GLOSSARY OF TERMS**

AVE	Avenue	NE	Northeast
BLKTP	Blacktop	NW	Northwest
BLVD	Boulevard	PE	Preliminary Engineering
BUSN	Business Route	PHASE I	Location Studies
BYPS	Bypass	PHASE II	Plan Preparations
CFA	Chicago Force Account	PKWY	Parkway
СН	County Highway	RD	Road
CL	Corporate Limits	RECONSTN	Reconstruction
CO	County	REHAB	Rehabilitation
DR	Drive	ROW	Right of Way
E	East	RR	Railroad
EB	Eastbound	S	South
ECL	East Corporate Limits	SB	Southbound
EXPY	Expressway	SBI	State Bond Issue Route
EXT	Extension	SCL	South Corporate Limits
FR	Frontage Road	SE	Southeast
FY	Fiscal Year	SEC	Section
HWY	Highway	ST	Street
I	Interstate Route	STR	Structure
ILL	Illinois Route	SW	Southwest
INTCHG	Interchange	SWCL	Southwest Corporate Limits
JCT	Junction	TR	Township Road
MI	Mile(s)	TRIB	Tributary
ML	Mainline	US	US Route
Ν	North	W	West
NB	Northbound	WB	Westbound
NCL	North Corporate Limits	WCL	West Corporate Limits

# EXHIBIT A – STATE SYSTEM

# ILLINOIS HIGHWAY PROGRAM ACCOMPLISHMENTS FY 2023

#### ILLINOIS HIGHWAY PROGRAM ACCOMPLISHMENTS FY 2023 REBUILD ILLINOIS PROGRAM - STATE PROJECTS

Route / City		County	Description	TAMP Category	Award Date	Award Cost
Other Roads	& Streets	<u> </u>				
VARIOUS 0-00818-0001	(ADD)	STATE-WIDE	STATEWIDE TRAILER MOUNTEE ATTENUATORS MISCELLANEOUS	)	05-12-2023	2,201,318
				MISCELLANE	OUS IMPROVE	MENTS
VARIOUS 0-05020-0000		VARIOUS	CENTRAL MATERIALS TESTING ENGINEERING SERVICES CE QA/MATERIALS TESTING	&	08-16-2022	500,000
				MISCELLANE	OUS IMPROVE	MENTS
VARIOUS 0-00578-0000		STATE-WIDE	HIGHWAY SAFETY ENGINEERIN P.E. (PHASE I)	IG	03-30-2023	7,500,000
				MISCELLANE	OUS IMPROVE	MENTS
VARIOUS 0-00850-0001	(ADD)	VARIOUS	UPGRADING UPRR REMOTE MO GRADE CROSSINGS ON THE ST SYSTEM		08-29-2022	424,823
			RR CROSSING IMPROVEMENT	MISCELLANE	OUS IMPROVE	MENTS
VARIOUS 0-01461-0001	(ADD)	VARIOUS	REGION 2 & 3 SIGN MAINTENAN SIGN MAINTENANCE	NCE 23-12	08-25-2022	3,841,160
				MISCELLANE	OUS IMPROVE	MENTS
VARIOUS 0-01461-0002	(ADD)	VARIOUS	REGION 4 & 5 SIGN MAINTENAN SIGN MAINTENANCE	NCE 23-13	08-25-2022	3,839,960
				MISCELLANE	OUS IMPROVE	MENTS
VARIOUS 0-01559-0001	(ADD)	STATE-WIDE	SIGNAL COORDINATION AND TI DIST. 2-5 PRELIMINARY ENGINEERING	MING (SCAT),	10-28-2022	300,000
				MISCELLANE	OUS IMPROVE	MENTS
VARIOUS 0-01559-0002	(ADD)	STATE-WIDE	SIGNAL COORDINATION AND TI DIST. 6-9 PRELIMINARY ENGINEERING	MING (SCAT),	09-23-2022	200,000
			FRELIMINART ENGINEERING	MISCELLANE	OUS IMPROVE	MENTS
VARIOUS 0-01883-0000		STATE-WIDE	MISCELLANEOUS TRAFFIC CON MISC TRAFFIC CONTROL	NTROL	07-12-2022	241,100
0-01000-0000				MISCELLANE	OUS IMPROVE	MENTS

#### ILLINOIS HIGHWAY PROGRAM ACCOMPLISHMENTS FY 2023 REBUILD ILLINOIS PROGRAM - STATE PROJECTS

Route / City		County	Description	TAMP Category	Award Date	Award Cost
VARIOUS 0-00691-0000		STATE-WIDE	WORK ZONE SAFETY (STATE PO HIREBACK) MISC TRAFFIC CONTROL	DLICE	07-18-2022	6,000,000
				MISCELLANE	OUS IMPROVE	MENTS
VARIOUS 0-01803-0001	(ADD)	STATE-WIDE	OVERHEAD SIGN STRUCTURES INSPECTIONS, D1-D9	3	10-28-2022	250,000
			PRELIMINARY ENGINEERING	MISCELLANE	OUS IMPROVE	MENTS
VARIOUS 0-01803-0002	(ADD)	DISTRICT-WIDE	SIGN STRUCTURES AND LIGHT INSPECTIONS, D1 PRELIMINARY ENGINEERING	TOWER	10-06-2022	250,000
				MISCELLANE	OUS IMPROVE	MENTS
VARIOUS 0-00918-0000		STATE-WIDE	PHOTO ENFORCEMENT ACTIVI MISC TRAFFIC CONTROL	TIES	06-13-2023	25,197
0-00918-0000			MISC TRAFFIC CONTROL	MISCELLANE	OUS IMPROVE	MENTS
VARIOUS	(ADD)	STATE-WIDE	AUTOMATED LICENSE PLATE R MISC TRAFFIC CONTROL	EADERS (SA)	02-07-2023	20,000,000
0-05240-0000			MISC TRAFFIC CONTROL	MISCELLANE	OUS IMPROVE	MENTS
VARIOUS 0-05241-0000	(ADD)	STATE-WIDE	AUTOMATED LICENSE PLATE R MISC TRAFFIC CONTROL	EADERS	02-07-2023	2,500,000
0.00211.0000				MISCELLANE	OUS IMPROVE	MENTS
VARIOUS 0-05090-0000	(C/O)	STATE-WIDE	OPERATIONS HIGH COST EQUI	PMENT	10-06-2022	517,462
				MISCELLANE	ous improve	MENTS
VARIOUS 0-01123-0000		STATE-WIDE	BIOLOGICAL & AGRICULTURAL BIOLOGICAL SURVEYS	SURVEYS	11-17-2022	2,200,000
			AGRICULTURAL SURVEY	MISCELLANE	OUS IMPROVE	MENTS
VARIOUS 0-02095-0001	(ADD)	STATE-WIDE	DEVELOPMENT OF THE ILLINOI ASSESSMENT FOR INFRASTRU (I-SAFIR)		08-25-2022	195,897
			P.E. (PHASE II)	MISCELLANE	OUS IMPROVE	MENTS
VARIOUS 0-02105-0000	(C/O)	STATE-WIDE	ROAD WEATHER INFORMATION	SYSTEM	08-05-2022	241,394
			MISCELLANEOUS	MISCELLANE	OUS IMPROVE	MENTS

#### ILLINOIS HIGHWAY PROGRAM ACCOMPLISHMENTS FY 2023 REBUILD ILLINOIS PROGRAM - STATE PROJECTS

	County	Description	TAMP Category	Award Date	Award Cost
(ADD)	STATE-WIDE	COLLECTION FOR 24 LOCATION STATEWIDE. CONTRACT 21-494 DOT-FINAD-P-25174	IS	07-12-2022	86,400
		WIGGELLANEOUG	MISCELLANE	OUS IMPROVE	MENTS
	STATE-WIDE	ARCHAEOLOGICAL SURVEY	AL SURVEYS	09-12-2022	4,050,000
			MISCELLANE	OUS IMPROVE	MENTS
	STATE-WIDE	HAZARDOUS MATERIAL STUDIE HAZARDOUS MATERIAL PE	S (PHASE I)	09-22-2022	2,740,000
			MISCELLANE	OUS IMPROVE	MENTS
(ADD)	STATE-WIDE	ENVIRONMENTAL COMPLIANCE ASSESSMENTS STATEWIDE		07-29-2022	5,250,001
		HAZARDOUS MATERIAL PE	MISCELLANE	OUS IMPROVE	MENTS
(ADD)	STATE-WIDE	HAZARDOUS MATERIAL SURVE HAZARDOUS MATERIAL PE	YS (PHASE II)	08-18-2022	30,000
			MISCELLANE	OUS IMPROVE	MENTS
(ADD)	STATE-WIDE	HAZARDOUS MATERIAL SURVE HAZARDOUS MATERIAL PE	YS (PHASE II)	09-22-2022	30,000
			MISCELLANE	OUS IMPROVE	MENTS
(ADD)	STATE-WIDE	SURVEYS AND DESIGNS STATE	,	06-20-2023	1,940,000
		HAZARDOUS MATERIAL FE	MISCELLANE	OUS IMPROVE	MENTS
(ADD)	STATE-WIDE	WITH ASSURANCES	GREEMENT	01-06-2023	19,055
		MISCELLANEOUS	MISCELLANE	OUS IMPROVE	MENTS
	STATE-WIDE	WETLAND SURVEYS		10-07-2022	1,700,000
		P.E. SURVEYS (PHASE I)	MISCELLANE	OUS IMPROVE	MENTS
	(ADD) (ADD) (ADD)	(ADD)STATE-WIDE(ADD)STATE-WIDE(ADD)STATE-WIDE(ADD)STATE-WIDE(ADD)STATE-WIDE(ADD)STATE-WIDE(ADD)STATE-WIDE(ADD)STATE-WIDE(ADD)STATE-WIDE	(ADD)       STATE-WIDE       ANNUAL SITE MONITORING AND COLLECTION FOR 24 LOCATION STATEWIDE. CONTRACT 21-494 DOT-FINAD-P-25174 MISCELLANEOUS         STATE-WIDE       ARCHAEOLOGICAL & HISTORICA ARCHAEOLOGICAL & SURVEY HISTORICAL SURVEY         STATE-WIDE       ARCHAEOLOGICAL SURVEY HISTORICAL SURVEY         STATE-WIDE       HAZARDOUS MATERIAL STUDIE HAZARDOUS MATERIAL SURVEY         (ADD)       STATE-WIDE       HAZARDOUS MATERIAL STUDIE HAZARDOUS MATERIAL PE         (ADD)       STATE-WIDE       REGULATED SUBSTANCES SUF HAZARDOUS MATERIAL PE         (ADD)       STATE-WIDE       HAZARDOUS MATERIAL SURVE HAZARDOUS MATERIAL PE         (ADD)       STATE-WIDE       HAZARDOUS MATERIAL PE         (ADD)       STATE-WIDE       REGULATED SUBSTANCES STUD SURVEYS AND DESIGNS STATE HAZARDOUS MATERIAL PE         (ADD)       STATE-WIDE       CANDIDATE CONSERVATION AC WITH ASSURANCES MISCELLANEOUS         STATE-WIDE       WETLAND SURVEYS       STATE-WIDE	County     Description     Category       (ADD)     STATE-WIDE     ANNUAL SITE MONITORING AND DATA COLLECTION FOR 24 LOCATIONS STATEWIDE CONTRACT 21-494 DOT-FINAD-P-25174 MISCELLANEOUS     MISCELLANE       STATE-WIDE     ARCHAEOLOGICAL & HISTORICAL SURVEY HISTORICAL SURVEY     MISCELLANE       STATE-WIDE     ARCHAEOLOGICAL SURVEY HISTORICAL SURVEY     MISCELLANE       STATE-WIDE     HAZARDOUS MATERIAL STUDIES (PHASE I) HAZARDOUS MATERIAL PE     MISCELLANE       (ADD)     STATE-WIDE     REGULATED SUBSTANCES SURVEYS AND ENVIRONMENTAL COMPLIANCE ASSESSMENTS STATEWIDE HAZARDOUS MATERIAL PE     MISCELLANE       (ADD)     STATE-WIDE     HAZARDOUS MATERIAL SURVEYS (PHASE II) HAZARDOUS MATERIAL PE     MISCELLANE       (ADD)     STATE-WIDE     HAZARDOUS MATERIAL SURVEYS (PHASE II) HAZARDOUS MATERIAL PE     MISCELLANE       (ADD)     STATE-WIDE     HAZARDOUS MATERIAL SURVEYS (PHASE II) HAZARDOUS MATERIAL PE     MISCELLANE       (ADD)     STATE-WIDE     HAZARDOUS MATERIAL SURVEYS (PHASE II) HAZARDOUS MATERIAL PE     MISCELLANE       (ADD)     STATE-WIDE     REGULATED SUBSTANCES STUDIES, SURVEYS AND DESIGNS STATEWIDE HAZARDOUS MATERIAL PE     MISCELLANE       (ADD)     STATE-WIDE     CANDIDATE CONSERVATION AGREEMENT WITH ASSURANCES MISCELLANEOUS     MISCELLANE       (ADD)     STATE-WIDE     CANDIDATE CONSERVATION AGREEMENT WITH ASSURANCES MISCELLANE     MISCELLANE <td>County         Description         Category         Date           (ADD)         STATE-WIDE         ANNUAL SITE MONITORING AND DATA COLLECTION FOR 24 LOCATIONS STATEWIDE. CONTRACT 21-494 DOT-FINAD-P-25174 MISCELLANEOUS         07-12-2022           STATE-WIDE         ARCHAEOLOGICAL &amp; HISTORICAL SURVEYS         09-12-2022 ARCHAEOLOGICAL SURVEY         09-12-2022           STATE-WIDE         ARCHAEOLOGICAL SURVEY         MISCELLANEOUS IMPROVE         MISCELLANEOUS IMPROVE           STATE-WIDE         HAZARDOUS MATERIAL STUDIES (PHASE I)         09-22-2022           HAZARDOUS MATERIAL PE         MISCELLANEOUS IMPROVE           (ADD)         STATE-WIDE         REGULATED SUBSTANCES SURVEYS AND         07-29-2022           ENVIRONMENTAL COMPLIANCE ASSESSMENTS STATEWIDE         MISCELLANEOUS IMPROVE         MISCELLANEOUS IMPROVE           (ADD)         STATE-WIDE         HAZARDOUS MATERIAL SURVEYS (PHASE II)         08-18-2022           (ADD)         STATE-WIDE         HAZARDOUS MATERIAL PE         MISCELLANEOUS IMPROVE           (ADD)         STATE-WIDE         HAZARDOUS MATERIAL SURVEYS (PHASE II)         08-18-2022           (ADD)         STATE-WIDE         HAZARDOUS MATERIAL SURVEYS (PHASE II)         09-22-2022           (ADD)         STATE-WIDE         HAZARDOUS MATERIAL PE         MISCELLANEOUS IMPROVE           (ADD)         STATE-WIDE</td>	County         Description         Category         Date           (ADD)         STATE-WIDE         ANNUAL SITE MONITORING AND DATA COLLECTION FOR 24 LOCATIONS STATEWIDE. CONTRACT 21-494 DOT-FINAD-P-25174 MISCELLANEOUS         07-12-2022           STATE-WIDE         ARCHAEOLOGICAL & HISTORICAL SURVEYS         09-12-2022 ARCHAEOLOGICAL SURVEY         09-12-2022           STATE-WIDE         ARCHAEOLOGICAL SURVEY         MISCELLANEOUS IMPROVE         MISCELLANEOUS IMPROVE           STATE-WIDE         HAZARDOUS MATERIAL STUDIES (PHASE I)         09-22-2022           HAZARDOUS MATERIAL PE         MISCELLANEOUS IMPROVE           (ADD)         STATE-WIDE         REGULATED SUBSTANCES SURVEYS AND         07-29-2022           ENVIRONMENTAL COMPLIANCE ASSESSMENTS STATEWIDE         MISCELLANEOUS IMPROVE         MISCELLANEOUS IMPROVE           (ADD)         STATE-WIDE         HAZARDOUS MATERIAL SURVEYS (PHASE II)         08-18-2022           (ADD)         STATE-WIDE         HAZARDOUS MATERIAL PE         MISCELLANEOUS IMPROVE           (ADD)         STATE-WIDE         HAZARDOUS MATERIAL SURVEYS (PHASE II)         08-18-2022           (ADD)         STATE-WIDE         HAZARDOUS MATERIAL SURVEYS (PHASE II)         09-22-2022           (ADD)         STATE-WIDE         HAZARDOUS MATERIAL PE         MISCELLANEOUS IMPROVE           (ADD)         STATE-WIDE

#### ILLINOIS HIGHWAY PROGRAM ACCOMPLISHMENTS FY 2023 REBUILD ILLINOIS PROGRAM - STATE PROJECTS

Route / City	County	Description	TAMP Category	Award Date	Award Cost
VARIOUS 0-01163-0000	STATE-WIDE	WETLAND MONITORING PRELIMINARY ENGINEERING		10-07-2022	250,000
			MISCELLANE	OUS IMPROVE	MENTS
VARIOUS 0-01692-0000	STATE-WIDE	NOISE ANALYSIS CONSULTANT PRELIMINARY ENGINEERING	-	08-16-2022	100,000
			MISCELLANE	OUS IMPROVE	MENTS
VARIOUS 0-00707-0001	(ADD) STATE-WIDE	VARIOUS LIGHTING PROJECTS PRELIMINARY ENGINEERING	3	02-23-2023	2,550,000
			MISCELLANE	ous improve	MENTS
VARIOUS 0-00707-0002	(ADD) STATE-WIDE	PROGRAM SUPPORT FOR THE DEPARTMENT'S ENVIRONMEN' PRELIMINARY ENGINEERING		08-16-2022	1,000,000
			MISCELLANE	OUS IMPROVE	MENTS
VARIOUS 0-00431-0001	(ADD) STATE-WIDE	REIMBURSEMENT PROGRAM F TRAINING	OR DBES	07-25-2022	20,000
			MISCELLANE	ous improve	MENTS
VARIOUS 0-00431-0002	(ADD) STATE-WIDE	SERVICES RENDERED BY SOU ILLINOIS COLLEGE IN THE ADM OF THE HIGHWAY CONSTRUCT TRAINING PROGRAM. (HCCTP) TRAINING	INISTRATION	08-01-2022	382,420
			MISCELLANE	OUS IMPROVE	MENTS
VARIOUS 0-00431-0003	(ADD) STATE-WIDE	SERVICES RENDERED BY SOU COLLEGE IN THE ADMINISTRAT HIGHWAY CONSTRUCTION CAI TRAINING PROGRAM. (HCCTP)	TION OF THE REER	08-01-2022	684,628
		TRAINING	MISCELLANE	ous improve	MENTS
VARIOUS 0-00431-0004	(ADD) STATE-WIDE	SERVICES RENDERED BY ROC COMMUNITY COLLEGE IN THE ADMINISTRATION OF THE HIGH CONSTRUCTION CAREER TRA PROGRAM. (HCCTP) TRAINING	IWAY	08-01-2022	336,419
			MISCELLANE	OUS IMPROVE	MENTS

#### ILLINOIS HIGHWAY PROGRAM ACCOMPLISHMENTS FY 2023 REBUILD ILLINOIS PROGRAM - STATE PROJECTS

Route / City	Coun	ty	Description	TAMP Category	Award Date	Award Cost
VARIOUS 0-00431-0005	(ADD) STATE		SERVICES RENDERED BY LINC COMMUNITY COLLEGE IN THE ADMINISTRATION OF THE HIGH CONSTRUCTION CAREER TRAIL PROGRAM. (HCCTP) TRAINING	WAY	08-01-2022	520,376
				MISCELLANE	OUS IMPROVE	MENTS
VARIOUS (ADD) S 0-00431-0006			SERVICES RENDERED BY KANF COMMUNITY COLLEGE IN THE ADMINISTRATION OF THE HIGH CONSTRUCTION CAREER TRAIL PROGRAM. (HCCTP) TRAINING	WAY	08-01-2022	382,420
				MISCELLANE	OUS IMPROVE	MENTS
VARIOUS 0-00431-0007	(ADD) STATE		SERVICES RENDERED BY JOHN A LOG COLLEGE IN THE ADMINISTRATION OF HIGHWAY CONSTRUCTION CAREER TRAINING PROGRAM. (HCCTP) TRAINING		08-01-2022	698,721
				MISCELLANE	OUS IMPROVE	MENTS
VARIOUS 0-00431-0008	(ADD) STATE	STATE-WIDE SERVICES RENDERED BY ILLING COLLEGE IN THE ADMINISTRATI HIGHWAY CONSTRUCTION CAR TRAINING PROGRAM. (HCCTP)		ION OF THE	08-01-2022	382,420
			TRAINING	MISCELLANE	OUS IMPROVE	MENTS
VARIOUS 0-00431-0009	(ADD) STATE		SERVICES RENDERED BY BLAC COLLEGE IN THE ADMINISTRAT HIGHWAY CONSTRUCTION CAR TRAINING PROGRAM. (HCCTP)	ION OF THE	08-01-2022	382,420
			TRAINING	MISCELLANE	OUS IMPROVE	MENTS
VARIOUS 0-00431-0010	(ADD) STATE		SERVICES RENDERED BY PARK COLLEGE IN THE ADMINISTRAT HIGHWAY CONSTRUCTION CAR TRAINING PROGRAM. (HCCTP) TRAINING	ION OF THE	08-01-2022	382,420
				MISCELLANE	OUS IMPROVE	MENTS
VARIOUS 0-00431-0011	(ADD) STATE		DISPARITY/AVAILABILITY ASSES STUDY TRAINING	SSMENT	08-30-2022	1,044,880
				MISCELLANE	OUS IMPROVE	MENTS

#### ILLINOIS HIGHWAY PROGRAM ACCOMPLISHMENTS FY 2023 REBUILD ILLINOIS PROGRAM - STATE PROJECTS

Route / City	С	county	Description	TAMP Category	Award Date	Award Cost
VARIOUS 0-00431-0012	(ADD) S	TATE-WIDE	TECHNICAL SUPPORTIVE SERV D1,D2,D3 TRAINING	ICES FOR	09-08-2022	354,728
				MISCELLANE	OUS IMPROVEN	MENTS
VARIOUS 0-00431-0013	(ADD) S	TATE-WIDE	BBC DBE GOAL SETTING REPO TRAINING	RTS	10-17-2022	43,106
				MISCELLANE	OUS IMPROVEN	MENTS
VARIOUS 0-00431-0014	(ADD) S	(ADD) STATE-WIDE SERVICES RENDERED BY LAK COLLEGE IN THE ADMINISTRA HIGHWAY CONSTRUCTION CA TRAINING PROGRAM. (HCCTP		ION OF THE	10-24-2022	382,420
			TRAINING	MISCELLANE	OUS IMPROVEN	MENTS
VARIOUS 0-00431-0015	(ADD) S	TATE-WIDE	SUPPORTIVE SERVICES FOR TE WORKSHOPS, AND TCTR	ECH,	11-14-2022	10,000
			TRAINING	MISCELLANE	OUS IMPROVE	MENTS
VARIOUS 0-00431-0016	(ADD) S	TATE-WIDE	SERVICES RENDERED BY RICH COLLEGE IN THE ADMINISTRAT HIGHWAY CONSTRUCTION CAR TRAINING PROGRAM. (HCCTP) TRAINING	ION OF THE	12-05-2022	382,420
				MISCELLANE	OUS IMPROVEN	MENTS
VARIOUS 0-00431-0017	(ADD) S	TATE-WIDE	SERVICES RENDERED BY DAWS TECHNICAL INSTITUTE I IN THE ADMINISTRATION OF THE HIGH CONSTRUCTION CAREER TRAIN PROGRAM. (HCCTP)	WAY	12-05-2022	382,420
			TRAINING	MISCELLANE	OUS IMPROVE	MENTS
VARIOUS 0-00431-0018	(ADD) S	TATE-WIDE	TODAY'S CHALLENGE TOMORR REWARD CONFERENCE HOTEL TRAINING		04-06-2023	92,475
				MISCELLANE	OUS IMPROVEN	MENTS
VARIOUS 0-00431-0019	(ADD) S	TATE-WIDE	SOFTWARE LICENSE FOR WOR EVENTS TRAINING	KSHOPS AND	04-17-2023	17,079
				MISCELLANE	OUS IMPROVE	MENTS

#### ILLINOIS HIGHWAY PROGRAM ACCOMPLISHMENTS FY 2023 REBUILD ILLINOIS PROGRAM - STATE PROJECTS

Route / City	County	Description	TAMP Category	Award Date	Award Cost
VARIOUS 0-00016-0000	STATE-WIDE	ASBESTOS INSPECTION HAZARDOUS MATERIAL PE		08-16-2022	250,000
			MISCELLANE	OUS IMPROVE	MENTS
VARIOUS 0-01237-0000	VARIOUS	OPERATIONS VARIOUS CONSU P.E. (CONSULTANT TSL)	LTING TASKS	09-16-2022	300,000
		, , , , , , , , , , , , , , , , , , ,	MISCELLANE	OUS IMPROVE	MENTS
VARIOUS 0-01183-0001	(ADD) STATE-WIDE	FABRICATION SHOP INSPECTIO		07-29-2022	500,000
				OUS IMPROVE	MENTS
VARIOUS 0-01263-0001	(ADD) STATE-WIDE	VARIOUS STRUCTURAL ENGINI PROJECTS STATEWIDE P.E. (PHASE II)	EERING	11-01-2022	1,500,000
			MISCELLANEOUS IMPROVEMENTS		
VARIOUS 0-01263-0002	(ADD) STATE-WIDE	VARIOUS STRUCTURAL ENGINI PROJECTS STATEWIDE P.E. (PHASE II)		11-04-2022	1,500,000
			MISCELLANE	OUS IMPROVE	MENTS
VARIOUS 0-01263-0003	(ADD) STATE-WIDE	MAJOR BRIDGE INSPECTION P.E. (PHASE II)		05-09-2023	2,000,000
			MISCELLANEOUS IMPROVEMENTS		
VARIOUS 0-01092-0000	STATE-WIDE	ENGINEERING SERVICES FOR RESEARCH PRELIMINARY ENGINEERING	BUREAU OF	11-23-2022	1,750,000
			MISCELLANE	OUS IMPROVE	MENTS
VARIOUS 0-02234-0001	(ADD) STATE-WIDE	PAVEMENT TESTING, ENGINEE EVALUATIONS & PERFORMANC MONITORING CE QA/MATERIALS TESTING	E	11-21-2022 OUS IMPROVE	1,900,000

# DISTRICT ONE PROJECTS

#### ILLINOIS HIGHWAY PROGRAM ACCOMPLISHMENTS FY 2023 REBUILD ILLINOIS PROGRAM - STATE PROJECTS

TAMP Award Award Description Date Route / City County Category Cost Interstates N OF RIVER RD TO N OF I&M CANAL I 55 (C/O) WILL 12-08-2022 105,712 CHANNAHON CONSTRUCTION ENGINEERING 1-80514-0510 **PRESERVATION - PAVEMENTS** I 55 WILL 0.8 MI S OF I-80 TO 0.5 MI S OF WEBER RD 08-26-2022 1,734,319 (NORTHBOUND) CONSTRUCTION ENGINEERING ROMEOVILLE CHANNAHON SHOREWOOD JOLIET 1-79525-0510 **REHABILITATION - PAVEMENTS** WILL 0.8 MI S OF I-80 TO 0.5 MI S OF WEBER RD I 55 08-26-2022 1,734,319 (SOUTHBOUND) (SB) SHOREWOOD **CONSTRUCTION ENGINEERING** JOLIET CHANNAHON ROMEOVILLE 1-80297-0510 **REHABILITATION - PAVEMENTS** I-80 TO US 52 (JEFFERSON ST) I 55 (C/O) WILL 07-31-2022 7,723 SHOREWOOD LAND ACQUISITION LAND ACQ FINAL JUDGMENT 1-79967-0441 **RECONSTRUCTION - PAVEMENTS** I 55 WILL I-80 TO US 52 (JEFFERSON ST) 09-30-2022 6,206,915 CONSTRUCTION ENGINEERING SHOREWOOD 1-79967-0310 **INITIAL CONSTRUCTION - PAVEMENTS** I 55 (ADD) WILL AT ILL 59 12-08-2022 570,427 1-79967-1525 CONSTRUCTION ENGINEERING

DISTRICT 1

**RECONSTRUCTION - PAVEMENTS** 

#### ILLINOIS HIGHWAY PROGRAM ACCOMPLISHMENTS FY 2023 REBUILD ILLINOIS PROGRAM - STATE PROJECTS

#### TAMP Award Award Route / City Description County Category Date Cost (C/O) WEBER RD TO WILLOW SPRINGS RD I 55 WILL 08-25-2022 1,264,073 STEVENSON EXPWY DUPAGE **CRACK & JOINT SEALING** WOODRIDGE COOK WILLOWBROOK VARIOUS **BURR RIDGE** DARIEN COUNTRYSIDE INDIAN HEAD PARK JOLIET BOLINGBROOK ROMEOVILLE 1-80610-0000 **PRESERVATION - PAVEMENTS** WILL AT JOLIET RD EXIT & AT ILL 53 I 55 08-23-2022 1,277,469 BOLINGBROOK CONSTRUCTION ENGINEERING 1-77634-0510 **REHABILITATION - BRIDGES** I 55 (ADD) WILL NB OFF RAMP TO I-355 02-08-2023 108,081 WOODRIDGE DIAMOND GROOVING DUPAGE 1-79388-1000 MISCELLANEOUS IMPROVEMENTS I 55 (C/O) DUPAGE AT LEMONT RD 02-09-2023 488,449 WOODRIDGE P.E. (PHASE II) 1-70250-0220 **RECONSTRUCTION - BRIDGES** AT US 12/20/45 (LAGRANGE RD) I 55 COOK 07-12-2023 1,656,000 STEVENSON EXPWY BRIDGE DECK OVERLAY COUNTRYSIDE BRIDGE JOINT REPLACE/REPAIR 1-81062-0000 **PRESERVATION - BRIDGES** AT ILL 43 (HARLEM AVE) I 55 COOK 11-23-2022 3,165,000 STEVENSON EXPWY P.E. (PHASE II) FOREST VIEW 1-79899-0200 **RECONSTRUCTION - BRIDGES** AT PAULING RD 24,281 I 57 (C/O) WILL 01-31-2023 1-78736-0400 LAND ACQUISITION **RECONSTRUCTION - BRIDGES** I 57 (ADD) COOK AT VOLLMER RD 05-11-2023 300,000 MATTESON P.E. (PHASE I) 1-81117-0100 **REHABILITATION - BRIDGES**

#### ILLINOIS HIGHWAY PROGRAM ACCOMPLISHMENTS FY 2023 REBUILD ILLINOIS PROGRAM - STATE PROJECTS

EXHIBIT A

#### TAMP Award Award County Description Route / City Category Date Cost COOK AT FLOSSMOOR RD I 57 05-11-2023 300,000 1-79753-0100 P.E. (PHASE I) **REHABILITATION - BRIDGES** I 57 (ADD) COOK AT 183RD ST 05-11-2023 300,000 COUNTRY CLUB HILLS P.E. (PHASE I) 1-79748-0100 **RECONSTRUCTION - BRIDGES** (ADD) COOK AT I-80 INTERCHANGE I 57 02-08-2023 1,383,300 COUNTRY CLUB HILLS BRIDGE PAINTING 0-01376-1001 **PRESERVATION - BRIDGES** COOK S OF I-294 (TRI-STATE TOLLWAY) TO ILL 1 I 57 11-04-2022 2,634,755 DIXMOOR (HALSTED ST) CONSTRUCTION ENGINEERING RIVERDALE **BLUE ISLAND** CALUMET PARK CHICAGO MARKHAM POSEN 1-79527-0510 **REHABILITATION - PAVEMENTS** AT 123RD ST I 57 (ADD) COOK 03-29-2023 347,375 CALUMET PARK BRIDGE JOINT REPLACE/REPAIR 0-02177-1014 SIDEWALKS LIGHTING MAINTENANCE - BRIDGES I 80 WILL RIDGE RD TO RIVER RD 07-12-2023 55,371,028 MINOOKA GRUNDY RECONSTRUCTION 1-77247-0110 **KENDALL** CULVERT (NEW) MILES = 3.57 **RECONSTRUCTION - PAVEMENTS** (C/O) I 80 WILL RIDGE RD TO RIVER RD 12-19-2022 8,063,411 MINOOKA GRUNDY SHOULDER RECONSTRUCTION 1-77247-1100 KENDALL VARIOUS **MAINTENANCE - PAVEMENTS** I 80 (ADD) WILL RIDGE RD TO RIVER RD, AT SHEPLEY RD, 12-12-2022 683,392 GRUNDY WHEELER AVE & BRIGGS ST MINOOKA JOLIET KENDALL TREE REMOVAL VARIOUS 1-77247-8000 **INITIAL CONSTRUCTION - PAVEMENTS**

#### ILLINOIS HIGHWAY PROGRAM ACCOMPLISHMENTS FY 2023 REBUILD ILLINOIS PROGRAM - STATE PROJECTS

Route / City		County	Description	TAMP Category	Award Date	Award Cost
I 80 MINOOKA JOLIET NEW LENOX 1-77247-3471	(C/O)	WILL GRUNDY KENDALL	RIDGE RD TO US 30 (LINCOL LAND ACQUISITION	N HWY)	08-31-2022	55,765
1-11241-3411				RECONSTRU	UCTION - BRIDG	BES
I 80 MINOOKA JOLIET NEW LENOX	(C/O)	WILL GRUNDY KENDALL	RIDGE RD TO US 30 (LINCOL LAND ACQUISITION	N HWY)	09-30-2022	220,050
1-77247-0155				INITIAL CON	STRUCTION - P	AVEMENTS
l 80 MINOOKA JOLIET NEW LENOX		WILL GRUNDY KENDALL	RIDGE RD TO US 30 (LINCOL (CORRIDOR MANAGER) CONSTRUCTION ENGINEERI	,	01-18-2023	2,000,000
1-77247-0131				RECONSTR	UCTION - PAVEN	MENTS
I 80 MINOOKA JOLIET NEW LENOX	(C/O)	WILL GRUNDY KENDALL	CHICAGO ST TO US 30, BRIG GROUP A BRIDGES P.E. (PHASE II)	GS ST INTCHG,	& 03-10-2023	2,772,400
1-77247-3124				INITIAL CON	STRUCTION - P	AVEMENTS
l 80 MINOOKA JOLIET NEW LENOX	(C/O)	WILL GRUNDY KENDALL	HOUBOLT RD TO CENTER ST INTCHG, & CORRIDOR MANA P.E. (PHASE II)		03-07-2023	4,726,792
1-77247-5124				INITIAL CON	STRUCTION - P	AVEMENTS
l 80 1-77247-1200	(C/O)	WILL	AT SHEPLEY RD BRIDGE REPLACEMENT RETAINING WALL		12-19-2022	4,283,283
			STRUCTURES = 1	RECONSTR	UCTION - BRIDO	<b>BES</b>
l 80 1-74997-0300		WILL	AT RIVER RD BRIDGE REPLACEMENT RETAINING WALL		06-02-2023	6,338,106
			STRUCTURES = 1	RECONSTR	UCTION - BRIDG	ES

#### ILLINOIS HIGHWAY PROGRAM ACCOMPLISHMENTS FY 2023 REBUILD ILLINOIS PROGRAM - STATE PROJECTS

EXHIBIT A

Route / City		County	Description	TAMP Category	Award Date	Award Cost
l 80 JOLIET 1-77247-2000		WILL	AT WHEELER RD BRIDGE REPLACEMENT ADA IMPROVEMENTS STRUCTURES = 1		12-19-2022	5,740,241
				RECONSTRU	JCTION - BRIDO	GES
l 80 JOLIET 1-77247-2500	(C/O)	WILL	AT WHEELER RD CONSTRUCTION ENGINEERING	3	04-11-2023	1,442,558
				RECONSTRU	JCTION - BRIDO	GES
l 80 JOLIET 1-77247-3391		WILL	ILL 53 (CHICAGO ST) TO ROWE (GROUP A STRUCTURES EB) CONSTRUCTION ENGINEERING		08-23-2022	440,930
				RECONSTRU	JCTION - PAVE	MENTS
I 80 (WESTBOUND) JOLIET 1-77247-3400		WILL	GARDNER ST TO ROWELL AVE STRUCTURES WB) RECONSTRUCTION BRIDGE REPLACEMENT BRIDGE WIDENING BRIDGE REPAIR RR FLAGGER RETAINING WALL BRIDGE SUPERSTRUCTURE RE MILES = 1.05		07-27-2022	38,303,613
			STRUCTURES = 2	RECONSTRU	JCTION - PAVEI	MENTS
l 80 JOLIET 1-77247-3410		WILL	ILL 53 (CHICAGO ST) TO ROWE (GROUP A STRUCTURES WB) CONSTRUCTION ENGINEERING	G	08-16-2022 JCTION - PAVEI	1,200,000
				RECONSTRU		VIENTS
l 80 1-77247-3300	(ADD)	WILL	AT BRIGGS ST BRIDGE REPLACEMENT BRIDGE WIDENING STRUCTURES = 1		03-29-2023	7,287,827
				RECONSTRU	JCTION - BRIDO	GES
l 80 NEW LENOX 1-77247-0480	(C/O)	WILL	AT US 30 (LINCOLN HWY) CONSTRUCTION ENGINEERING	3	12-08-2022	299,483
				RECONSTRU	JCTION - PAVEI	MENTS
l 80 MOKENA 0-00751-1000	(ADD)	WILL	EB FRANKFORT WEIGH STATIO TOWNLINE RD) WEIGH STATION REPAIRS	N (E OF	09-09-2022	1,453,486
				MISCELLAN	Eous Improve	EMENTS

#### ILLINOIS HIGHWAY PROGRAM ACCOMPLISHMENTS FY 2023 REBUILD ILLINOIS PROGRAM - STATE PROJECTS

EXHIBIT A

Route / City		County	Description	TAMP Category	Award Date	Award Cost
l 80 1-79759-0100		СООК	AT 183RD ST P.E. (PHASE I)		05-11-2023	300,000
				RECONSTRU	JCTION - BRID	GES
I 90 KENNEDY EXPWY (WESTBOUND) ILL 72 CHICAGO 1-74681-1360	(ADD)	СООК	I-90: I-190 TO ILL 43 (HARLEI 72 / BRYN MAWR AVE: W OF (CUMBERLAND AVE) TO ILL CONSTRUCTION ENGINEEF	FILL 171 43 (HARLEM AVE)		199,625
1-7-601-1000				RECONSTRU	JCTION - PAVE	MENTS
I 90 I 94 KENNEDY EXPWY (SOUTHBOUND) CHICAGO		СООК	I-94 (EDENS EXPWY) TO HU (EXPRESS / REVERSIBLE LA PATCHING LIGHTING		02-08-2023	3,485,699
1-78162-0110				MAINTENAN	CE - PAVEMEN	TS
I 90 I 94 KENNEDY EXPWY (SOUTHBOUND) CHICAGO		СООК	I-94 (EDENS EXPWY) TO HU (EXPRESS / REVERSIBLE LA SIGN MAINTENANCE	IBBARD ST ANES)	02-08-2023	963,815
1-78162-0120				MISCELLAN	Eous Improve	EMENTS
I 90 I 94 KENNEDY EXPWY (SOUTHBOUND) CHICAGO		СООК	I-94 (EDENS EXPWY) (SB) TO BRIDGE DECK OVERLAY BRIDGE JOINT REPLACE/RE BRIDGE APPROACH ROADV	EPAIR	02-08-2023	36,094,483
1-78162-0200				PRESERVAT	ION - BRIDGES	
I 90 I 94 CHICAGO	(C/O)	СООК	AT I-290 / CONGRESS PKWY INTCHG) LAND ACQ FINAL JUDGMEN		07-31-2022	46,248
1-78691-1041				RECONSTRU	JCTION - PAVE	MENTS
I 90 I 94 CHICAGO	(C/O)	СООК	AT I-290 / CONGRESS PKWY INTCHG) LAND ACQ FINAL JUDGMEN	,	07-31-2022	2,222
1-78691-1059				RECONSTRU	JCTION - PAVE	MENTS

#### ILLINOIS HIGHWAY PROGRAM ACCOMPLISHMENTS FY 2023 REBUILD ILLINOIS PROGRAM - STATE PROJECTS

Route / City		County	Description	TAMP Category	Award Date	Award Cost
I 90 I 94 CHICAGO 1-78691-1660		СООК	AT I-290 / CONGRESS PKWY (JA INTCHG) - GREEN SPACE CONT VARIOUS LOCATIONS LANDSCAPING MISCELLANEOUS		10-12-2022	8,491,788
			WIGGELEANLOUG	MISCELLANE	OUS IMPROVE	MENTS
I 90 I 94 CHICAGO 1-78691-1791		соок	I-290 / CONGRESS PKWY (JANE INTCHG) - ADAMS ST & JACKSC I-90/94 (DAN RYAN EXPWY) CONSTRUCTION ENGINEERING	N BLVD OVER	08-23-2022	809,965
					CTION - BRIDO	ES
I 90 I 94 KENNEDY EXPWY CHICAGO	(ADD)	СООК	AT GRAND AVE (EB) BRIDGE PAINTING LIGHTING		02-08-2023	2,136,232
1-81118-1000				PRESERVATIO	ON - BRIDGES	]
I 90 I 94 CHICAGO	(C/O)	СООК	INTCHG) - I-90/94 (NB): ROOSÈVELT RD TO LAKE ST / MADISON ST		12-08-2022	1,220,502
1-78691-1732			CONSTRUCTION ENGINEERING		CTION - PAVEN	MENTS
I 90 I 94 CHICAGO	(C/O)	СООК	AT I-290 / CONGRESS PKWY (JA INTCHG) - I-90/94 (SB): ROOSEV LAKE ST / MADISON ST		12-27-2022	1,078,754
1-78691-1762			CONSTRUCTION ENGINEERING		CTION - PAVEN	<b>MENTS</b>
I 90 I 94 KENNEDY EXPWY CHICAGO		СООК	AT FOSTER AVE & LAWRENCE A ST (REHAB OF EXISTING KENNE REVERSIBLE LANE) CONSTRUCTION ENGINEERING	EDY EXPWY	11-16-2022	2,791,454
1-78992-0003				MISCELLANE	OUS IMPROVE	MENTS
I 90 I 94 KENNEDY EXPWY (SOUTHBOUND) CHICAGO 1-78162-0100		СООК	I-94 (EDENS EXPWY) TO HUBBA (EXPRESS / REVERSIBLE LANE: BRIDGE DECK OVERLAY BRIDGE JOINT REPLACE/REPAI BRIDGE APPROACH ROADWAY BRIDGE REPAIR LIGHTING RR FLAGGER	S)	02-08-2023	29,402,704
				PRESERVATIO	ON - BRIDGES	]

#### ILLINOIS HIGHWAY PROGRAM ACCOMPLISHMENTS FY 2023 REBUILD ILLINOIS PROGRAM - STATE PROJECTS

Route / City	County	Description	TAMP Category	Award Date	Award Cost
I 90 I 94 KENNEDY EXPWY CHICAGO 1-78162-1300	СООК	I-94 (EDENS EXPWY) (SB) (EXPRESS / REVERSIBLE I CONSTRUCTION ENGINEE	LANES)	12-08-2022	2,000,000
1-70102-1000			PRESERVATIO	ON - BRIDGES	
I 94 US 41 WADSWORTH 1-77122-0110	(ADD) LAKE	WISCONSIN STATE LINE T ADDITIONAL LANES INTERCHANGE RECONSTI MILES = 0.56		08-02-2022	48,000
			INITIAL CONS	STRUCTION - P	AVEMENTS
I 94 US 41 EDENS EXPWY METTAWA LAKE FOREST BANNOCKBURN NORTHBROOK DEERFIELD NORTHFIELD WILMETTE SKOKIE MORTON GROVE LINCOLNWOOD CHICAGO WADSWORTH OLD MILL CREEK GURNEE WAUKEGAN 1-79195-0040	(ADD) LAKE COOK	WISCONSIN STATE LINE T EXPWY) SMART HIGHWAY P.E. (PHASE I) P.E. (PHASE II)	'S (ITS)	03-07-2023 OUS IMPROVE	249,750
I 94 EDENS EXPWY CHICAGO SKOKIE MORTON GROVE LINCOLNWOOD 0-00818-1000	(ADD) COOK	LINCOLN AVE TO MONTRO SMART HIGHWAY) LIGHTING MISCELLANEOUS		10-24-2022	6,060,454
			MAINTENANC	CE - PAVEMEN	rs
I 94 EDENS EXPWY LINCOLNWOOD SKOKIE MORTON GROVE CHICAGO 1-79195-4110	(ADD) COOK	LINCOLN AVE TO MONTRO SMART HIGHWAY) CONSTRUCTION ENGINEE	ERING	03-10-2023	963,327
			MAINTENANC	E - PAVEMEN	S

TAMP Award Award Route / City Description County Category Date Cost COOK AT DEVON AVE 03-10-2023 I 94 939,965 EDENS EXPWY P.E. (PHASE II) CHICAGO 1-79996-0200 **RECONSTRUCTION - BRIDGES** I 94 (C/O) COOK AT DEVON AVE 11-30-2022 4,800 EDENS EXPWY LAND ACQUISITION CHICAGO 1-79996-0300 **RECONSTRUCTION - BRIDGES** 94 (ADD) COOK AT HUBBARD ST (EB) 02-08-2023 1,071,479 1 BRIDGE PAINTING I 90 KENNEDY EXPWY LIGHTING CHICAGO 1-80292-0000 **PRESERVATION - BRIDGES** I 94 (ADD) COOK KINZIE ST TO WAYMAN ST (HUBBARDS CAVE) 02-08-2023 13,671,733 (EB) I 90 BRIDGE PAINTING KENNEDY EXPWY LIGHTING CHICAGO 1-80290-0000 PRESERVATION - BRIDGES I 94 (ADD) COOK AT GREEN ST (EB) 02-08-2023 893,887 BRIDGE PAINTING I 90 KENNEDY EXPWY LIGHTING CHICAGO 1-80291-0000 **PRESERVATION - BRIDGES** COOK AT 111TH ST 09-30-2022 1 94 (C/O) 1.800.000 **BISHOP FORD EXPWY** P.E. (PHASE I) CHICAGO 1-78737-1110 **RECONSTRUCTION - PAVEMENTS** I 290 COOK CENTRAL AVE TO LARAMIE AVE 07-27-2022 2,296,339 RETAINING WALL ILL 110 EISENHOWER EXPWY MEDIAN BARRIER CHICAGO 1-80898-0000

#### **DISTRICT 1**

MISCELLANEOUS IMPROVEMENTS

EXHIBIT A

EXHIBIT A

Route / City		County	Description	TAMP Category	Award Date	Award Cost
I 290 ILL 110 EISENHOWER EXPWY CHICAGO 1-75204-1231		СООК	AT LARAMIE AVE P.E. (PHASE II)		06-20-2023	500,000
				RECONSTRUC	CTION - BRIDGE	S
I 290 (( EISENHOWER EXPWY CHICAGO 1-80009-0210	C/O)	СООК	AT INDEPENDENCE BLVD P.E. (PHASE II)		11-29-2022	1,094,117
				REHABILITATI	ON - BRIDGES	
I 290 (0 EISENHOWER EXPWY CHICAGO 1-80008-0210	C/O)	СООК	AT CENTRAL PARK AVE P.E. (PHASE II)		11-29-2022	750,000
				REHABILITATI	ON - BRIDGES	
EISENHOWER EXPWY CHICAGO	C/O)	СООК	AT SACRAMENTO AVE P.E. (PHASE II)		02-07-2023	474,452
1-80006-0210				REHABILITATI	ON - BRIDGES	
I 290 (( ILL 110 EISENHOWER EXPWY CHICAGO	C/O)	СООК	LEAVITT ST TO RACINE AVE P.E. (PHASE I)		06-08-2023	80,417
1-79222-0170				REHABILITATI	ON - BRIDGES	
I 290 EISENHOWER EXPWY CHICAGO		СООК	AT LEAVITT ST P.E. (PHASE II)		08-16-2022	297,929
1-80596-0110				REHABILITATI	ON - BRIDGES	
EISENHOWER EXPWY CHICAGO	C/O)	СООК	AT PAULINA AVE P.E. (PHASE II)		02-07-2023	1,067,479
1-80005-0210				REHABILITATI	ON - BRIDGES	
I 290 (( CHICAGO 1-80593-0210	C/O)	СООК	AT ASHLAND AVE P.E. (PHASE II)		08-16-2022	404,734
1 00000-02 10				REHABILITATI	ON - BRIDGES	

EXHIBIT A

Route / City		County	Description	TAMP Category	Award Date	Award Cost
I 290 I 90 I 94 CIRCLE INTERCHANGI CHICAGO 0-01292-1001		СООК	AT VARIOUS LOCATIONS BRIDGE JOINT REPLACE/REPAIL BRIDGE DECK REPAIRS BRIDGE DECK SEALING	٦	594,565	
0-01232-1001				PRESERVATIO	ON - BRIDGES	
U.S. Routes						
US 6 US 52 MCDONOUGH ST JOLIET 0-01292-1007	(ADD)	WILL	OVER DES PLAINES RIVER BRIDGE PAINTING		05-19-2023	3,633,300
0 01202 1001				PRESERVATIO	ON - BRIDGES	
US 6 SOUTHWEST HWY HOMER GLEN NEW LENOX 1-77445-0340	(ADD)	WILL	E OF CEDAR RD TO WILL-COOK CONSTRUCTION ENGINEERING		12-08-2022	38,508
1-77445-0540				RECONSTRU	CTION - PAVEM	ENTS
US 6 ILL 7 159TH ST ORLAND PARK	(C/O)	СООК	WILL-COOK RD TO 94TH AVE LAND ACQ FINAL JUDGMENT		07-31-2022	53,755
1-90033-0195				INITIAL CONS	TRUCTION - PA	VEMENTS
US 6 159TH ST MARKHAM OAK FOREST	(C/O)	СООК	AT KEDZIE AVE, PULASKI RD / C AVE, CENTRAL AVE & CENTRAL LAND ACQ FINAL JUDGMENT		09-30-2022	30,111
1-78721-0064				INITIAL CONS	TRUCTION - PA	VEMENTS
US 12 US 45 B GRACELAND AVE DES PLAINES	(ADD)	СООК	S OF THACKER ST RR CROSSING IMPROVEMENT		02-10-2023	595,466
0-00850-1003				MISCELLANE	OUS IMPROVEI	MENTS

EXHIBIT A

Route / City		County	Description	TAMP Category	Award Date	Award Cost
US 12 US 20 US 45 LA GRANGE RD LA GRANGE PARK WESTCHESTER 1-80862-0000		СООК	CERMAK RD TO 31ST ST SMART OVERLAY ADA IMPROVEMENTS MILES = 1.14		07-27-2022	1,190,920
				PRESERVATI	ON - PAVEMEN	TS
US 12 US 20 US 45 LA GRANGE RD WILLOW SPRINGS HODGKINS	(C/O)	СООК	OVER SANTA FE DR, S & S CA & ICG RR P.E. (PHASE II)	NAL, IM CANAL	12-28-2022	53,231
1-79430-0280				REHABILITAT	ION - BRIDGES	5
US 12 US 20 US 45		СООК	OVER SANTA FE DR, S & S CA & ICG RR CONSTRUCTION ENGINEERIN		08-23-2022	249,974
LA GRANGE RD WILLOW SPRINGS HODGKINS 1-79430-0310						
				REHABILITAT	ION - BRIDGES	5
US 12 US 20 US 45 LA GRANGE RD (EASTBOUND)	(ADD)	СООК	AT ILL 171 (ARCHER AVE/79TH P.E. (PHASE II)	I ST)	02-28-2023	78,532
WILLOW SPRINGS 1-76637-0123				RECONSTRU	CTION - BRIDO	FS
US 14 1-80346-0000		MCHENRY	AT DITCH 3 MI S OF STATE LIN CULVERT REPLACEMENT	١E	03-29-2023	1,004,302
				RECONSTRU	CTION - BRIDO	ES
US 14 NORTHWEST HWY ARLINGTON HEIGHTS MOUNT PROSPECT DES PLAINES 1-78660-0340	(ADD)	СООК	W OF ARLINGTON HEIGHTS R HWY & AT WISCONSIN CENTF MI NW OF US 12/45 (DES PLAI (PUMP STATION #8) CONSTRUCTION ENGINEERIN	AL & UP RR 0.7 NES RIVER RD)	05-11-2023	155,455
1-7 0000-0040				REHABILITAT	ION - PAVEMEI	NTS

# ILLINOIS HIGHWAY PROGRAM ACCOMPLISHMENTS FY 2023 REBUILD ILLINOIS PROGRAM - STATE PROJECTS

Route / City		County	Description	TAMP Category	Award Date	Award Cost	
US 14 NORTHWEST HWY DES PLAINES 1-79071-0450	(C/O)	СООК	AT MT. PROSPECT RD LAND ACQ FINAL JUDGMENT		03-31-2023	4,500	
				MISCELLANE	OUS IMPROVE	MENTS	
US 14 MINER ST DES PLAINES 1-80595-0120	(C/O)	СООК	AT DES PLAINES RIVER BRIDGE DECK OVERLAY BRIDGE JOINT REPLACE/REPAI	R	12-12-2022	925,882	
				PRESERVAT	ON - BRIDGES	]	
US 20 GRANT HWY MARENGO 1-80899-0000	ANT HWY STANDARD OVERLAY RENGO ADA IMPROVEMENTS			08-26-2022	638,758		
				REHABILITATION - PAVEMENTS			
US 20 GRANT HWY 1-77872-0320	(C/O)	MCHENRY	MCHENRY AT CREEK 0.4 MI W OF BECK RD CONSTRUCTION ENGINEERING	-	01-03-2023	508,422	
1-11612-0320				MISCELLANE	OUS IMPROVE	MENTS	
US 20 GRANT HWY 1-78296-0051	(C/O) MCHENRY	MCHENRY	RY AT MARENGO-BECK RD / SOUTH LAND ACQ FINAL JUDGMENT	H UNION RD	08-31-2022	3,130	
					MISCELLANEOUS IMPROVEMENTS		
US 20 LAKE ST ELGIN 1-77865-0521	(C/O)	KANE COOK	W OF RANDALL RD TO E OF SH LAND ACQUISITION	ALES PKWY	02-28-2023	47,175	
1-11003-0321				MISCELLANE	OUS IMPROVE	MENTS	
US 20 ELGIN 1-77945-0000		KANE	AT ILL 31 BRIDGE REPLACEMENT CHANNELIZATION ADA IMPROVEMENTS		07-12-2023	18,715,185	
		STRUCTURES = 1	RECONSTRU	ICTION - BRIDG	ES		
				L		]	
US 20 ELGIN 1-77945-0240	(C/O)	KANE	AT ILL 31 P.E. (PHASE II)		03-07-2023	164,257	
1 77 070-0240				RECONSTRU	ICTION - BRIDG	ES	

# ILLINOIS HIGHWAY PROGRAM ACCOMPLISHMENTS FY 2023 REBUILD ILLINOIS PROGRAM - STATE PROJECTS

	County	Description	TAMP Category	Award Date	Award Cost
(C/O)	KANE	AT ILL 31 LAND ACQUISITION		08-31-2022	39,737
			RECONSTRU	JCTION - BRIDG	ES
(C/O)	СООК	AT OAK AVE & AT BARTLETT RD LAND ACQUISITION		10-31-2022	750
			MISCELLAN	EOUS IMPROVE	MENTS
D DUPAGE AT GARY AVE ST TRAF SIGNAL MODERNIZATION VER PARK CHANNELIZATION 12-0000 SIGNING (NEW) ADA IMPROVEMENTS			07-11-2023	5,675,64	
			MISCELLAN	EOUS IMPROVE	MENTS
(C/O)	DUPAGE	AT GARY AVE LAND ACQUISITION		08-31-2022	598,11
			MISCELLAN	EOUS IMPROVE	MENTS
(ADD)	СООК			12-19-2022	61,520
			MISCELLANE	EOUS IMPROVE	MENTS
(C/O)	KANE KENDALL	GASTVILLE RD	DR /	09-30-2022	12,143
			MISCELLAN	EOUS IMPROVE	MENTS
	WILL	AT DES PLAINES RIVER P.E. (PHASE II)		08-16-2022	18,046
			REHABILITA	ΓΙΟΝ - BRIDGES	•
	WILL	I-80 TO E OF CHURCH ST SMART OVERLAY ADA IMPROVEMENTS RR FLAGGER		07-27-2022	1,638,840
		MILES = 1.51			<b>TO</b>
	(C/O) (C/O) (ADD)	(С/О)       КАNE         (С/О)       СООК         (С/О)       DUPAGE         (С/О)       DUPAGE         (С/О)       DUPAGE         (С/О)       COOK         (С/О)       COOK         (С/О)       WILL	(C/O)       KANE       AT ILL 31 LAND ACQUISITION         (C/O)       COOK       AT OAK AVE & AT BARTLETT RD LAND ACQUISITION         DUPAGE       AT GARY AVE TRAF SIGNAL MODERNIZATION CHANNELIZATION SIGNING (NEW) ADA IMPROVEMENTS         (C/O)       DUPAGE       AT GARY AVE LAND ACQUISITION         (C/O)       DUPAGE       AT GARY AVE LAND ACQUISITION         (C/O)       DUPAGE       AT GARY AVE LAND ACQUISITION         (C/O)       DUPAGE       AT CHICAGO HEIGHTS WEIGH S ARCHITECTURAL ENGINEERING         (C/O)       KANE KENDALL       AT CHICAGO HEIGHTS WEIGH S ARCHITECTURAL ENGINEERING         (C/O)       KANE KENDALL       AT HARVEY RD & AT TREASURE GASTVILLE RD LAND ACQ FINAL JUDGMENT         WILL       AT DES PLAINES RIVER P.E. (PHASE II)         WILL       I-80 TO E OF CHURCH ST SMART OVERLAY ADA IMPROVEMENTS	County     Description     Category       (C/O)     KANE     ATILL 31 LAND ACQUISITION     RECONSTRU- (C/O)     RECONSTRU- (C/O)     RECONSTRU- COOK     AT OAK AVE & AT BARTLETT RD LAND ACQUISITION     MISCELLANG       (C/O)     COOK     AT GARY AVE TRAF SIGNAL MODERNIZATION CHANNELIZATION SIGNING (NEW) ADA IMPROVEMENTS     MISCELLANG       (C/O)     DUPAGE     AT GARY AVE TRAF SIGNAL MODERNIZATION CHANNELIZATION SIGNING (NEW) ADA IMPROVEMENTS     MISCELLANG       (C/O)     DUPAGE     AT GARY AVE LAND ACQUISITION     MISCELLANG       (C/O)     DUPAGE     AT GARY AVE LAND ACQUISITION     MISCELLANG       (C/O)     COOK     AT CHICAGO HEIGHTS WEIGH STATION ARCHITECTURAL ENGINEERING MISCELLANG     MISCELLANG       (C/O)     KANE     AT HARVEY RD & AT TREASURE DR / GASTVILLE RD LAND ACQ FINAL JUDGMENT     MISCELLANG       WILL     AT DES PLAINES RIVER P.E. (PHASE II)     MISCELLANG       WILL     I-80 TO E OF CHURCH ST SMART OVERLAY ADA IMPROVEMENTS RR FLAGGER MILES = 1.51     REHABILITAR	County         Description         Category         Date           (C/O)         KANE         AT ILL 31 LAND ACQUISITION         98-31-2022           (C/O)         COOK         AT OAK AVE & AT BARTLETT RD         10-31-2022           (C/O)         COOK         AT OAK AVE & AT BARTLETT RD         10-31-2022           (C/O)         COOK         AT GARY AVE TRAF SIGNAL MODERNIZATION OHANNELIZATION SIGNING (NEW) ADA IMPROVEMENTS         07-11-2023           (C/O)         DUPAGE         AT GARY AVE TRAF SIGNAL MODERNIZATION OHANNELIZATION SIGNING (NEW) ADA IMPROVEMENTS         08-31-2022           (C/O)         DUPAGE         AT GARY AVE LAND ACQUISITION         08-31-2022           (C/O)         KANE KENDALL         AT HARVEY RD & AT TREASURE DR / QASTVILLE RD LAND ACQ FINAL JUDGMENT         09-30-2022           WILL         AT DES PLAINES RIVER P.E. (PHASE II)         08-16-2022           WILL         HARVEY RD & AT TREASURE RIVER P.E. (PHASE II)         07-27-2022<

# ILLINOIS HIGHWAY PROGRAM ACCOMPLISHMENTS FY 2023 REBUILD ILLINOIS PROGRAM - STATE PROJECTS

Route / City		County	Description	TAMP Category	Award Date	Award Cost
US 30 LINCOLN HWY MATTESON 1-79210-0000		СООК	AT ILL 50 (CICERO AVE) TRAF SIGNAL MODERNIZATION CHANNELIZATION ADA IMPROVEMENTS	l	07-11-2023	12,192,447
				MISCELLANE	OUS IMPROVE	EMENTS
US 30 LINCOLN HWY MATTESON 1-79210-0230	(C/O)	СООК	AT ILL 50 (CICERO AVE) P.E. (PHASE II)		12-08-2022	32,492
1-7 32 10-0230				MISCELLANE	EOUS IMPROVE	MENTS
US 30 LINCOLN HWY MATTESON	(C/O)	СООК	AT ILL 50 (CICERO AVE) LAND ACQUISITION		07-31-2022	210,740
1-79210-0420				MISCELLANE	EOUS IMPROVE	EMENTS
US 30 A CASS ST JOLIET		WILL	AT DES PLAINES RIVER P.E. (PHASE II)		08-16-2022	103,332
1-79771-0210				REHABILITAT	ION - BRIDGE	6
US 30 A CASS ST JOLIET	(C/O)	WILL	AT DES PLAINES RIVER (CASS LAND ACQUISITION	ST)	04-30-2023	3,433
1-79771-0410				REHABILITAT	ION - BRIDGES	6
US 34 OGDEN AVE NAPERVILLE	(C/O)	DUPAGE	RICKERT DR TO FELDOTT LN LAND ACQUISITION		08-31-2022	1,237
1-79887-0310				MISCELLANEOUS IMPROVEMENTS		
US 34 OGDEN AVE WESTERN SPRINGS	(C/O)	соок	AT WOLF RD LAND ACQUISITION		10-31-2022	8,900
1-79909-0300				MISCELLANE	EOUS IMPROVE	EMENTS

# ILLINOIS HIGHWAY PROGRAM ACCOMPLISHMENTS FY 2023 REBUILD ILLINOIS PROGRAM - STATE PROJECTS

#### DISTRICT 1

Route / City		County	Description	TAMP Category	Award Date	Award Cost
US 41 I 94 EDENS EXPWY MORTON GROVE DEERFIELD NORTHBROOK NORTHFIELD WILMETTE SKOKIE 0-00818-1001	(ADD)	COOK LAKE	LAKE-COOK RD TO LINCOLN AV SMART HIGHWAY) LIGHTING CONTROLLERS MISCELLANEOUS	/E - (ITS -	10-24-2022	7,139,420
US 41 I 94 EDENS EXPWY MORTON GROVE DEERFIELD NORTHBROOK NORTHFIELD	LAKE SMART HIGHWAY) S EXPWY CONSTRUCTION ENGINEERING ON GROVE FIELD HBROOK		,	03-10-2023	1,031,966	
WILMETTE SKOKIE						
1-79195-4112				MAINTENANCE	- PAVEMENTS	5
US 52 JEFFERSON ST SHOREWOOD 1-79897-0000		WILL	L AT I-55 & AT NE/SE FR RD TRAF SIGNAL REPLACEMENT CHANNELIZATION	(	07-27-2022	6,157,939
1-79897-0000			BRIDGE REPAIR	MISCELLANEOU	IS IMPROVEN	MENTS
US 52 JEFFERSON ST SHOREWOOD		WILL	AT I-55 & AT NE/SE FR RD CONSTRUCTION ENGINEERING		)9-30-2022	539,732
1-79897-0500				MISCELLANEOU	IS IMPROVEN	MENTS
Illinois Routes						
ILL 1 HALSTED ST HARVEY	(C/O)	СООК	AT ILL 83 (147TH ST) LAND ACQUISITION	(	)9-30-2022	164,019
1-79904-0420						<b>IENTS</b>

MISCELLANEOUS IMPROVEMENTS

# ILLINOIS HIGHWAY PROGRAM ACCOMPLISHMENTS FY 2023 REBUILD ILLINOIS PROGRAM - STATE PROJECTS

Route / City		County	Description	TAMP Category	Award Date	Award Cost
ILL 1 CHICAGO RD HOMEWOOD GLENWOOD SOUTH CHICAGO HTS STEGER CHICAGO HEIGHTS 1-80854-0000	i	СООК	STRIEFF LN TO 34TH ST CRACK & JOINT SEALING		07-28-2022	293,168
				PRESERVATI	ON - PAVEMEN	TS
ILL 1 CHICAGO RD CHICAGO HEIGHTS	(ADD)	DD) COOK N OF 23RD ST RR CROSSING IMPROVEMENT		03-09-2023	191,895	
0-00850-1015				MISCELLANEOUS IMPROVEMENTS		
ILL 1 CHICAGO RD STEGER		WILL	34TH ST TO SCREMENTI LN CRACK & JOINT SEALING		07-28-2022	25,608
1-80855-0000				PRESERVATI	ON - PAVEMEN	ГS
ILL 1 MAIN ST CRETE 1-80859-0000		WILL	UNION AVE TO BURVILLE RD SMART OVERLAY ADA IMPROVEMENTS MILES = 1.68		07-27-2022 ON - PAVEMEN	1,316,006
				FRESERVAII	ON - FAVEIVIEN	
ILL 1 MAIN ST CRETE	(C/O)	WILL	DEER CREEK S OF CHICAGO R LAND ACQ FINAL JUDGMENT	D	09-30-2022	11
1-77951-0460				RECONSTRUCTION - BRIDGES		
ILL 1 ILL 394 MAIN ST CRETE 1-80582-1000		WILL	EXCHANGE ST TO KENTUCKY I OF EXCHANGE ST DRAINAGE GRADING	RD & 1050 FT S	S 09-09-2022	1,159,774
1-80382-1000				MAINTENANCE - PAVEMENTS		
ILL 7 ILL 53 BROADWAY ST CREST HILL 1-81060-0000		WILL	AT ROCK RUN CREEK TRIB BRIDGE DECK OVERLAY BRIDGE JOINT REPLACE/REPA	IR	06-02-2023	1,624,761
1-01000-0000				PRESERVATI	ON - BRIDGES	

EXHIBIT A

Route / City		County	Description	TAMP Category	Award Date	Award Cost
ILL 7 ILL 53 BROADWAY ST CREST HILL 1-78473-0000		WILL	0.1 MI N OF CATON FARM RD T (THEODORE ST) DESIGNED OVERLAY ADA IMPROVEMENTS RR FLAGGER MILES = 1.07	O ILL 7	06-02-2023	193,334
				REHABILITAT	ΓΙΟΝ - PAVEME	NTS
ILL 7 9TH ST LOCKPORT 1-80857-0000		WILL	W OF CANAL ST TO 0.1 MI E OF SMART OVERLAY ADA IMPROVEMENTS MISCELLANEOUS MILES = 1.48	READ ST	12-12-2022	882,683
				PRESERVAT	ION - PAVEMEN	ITS
ILL 7 159TH ST LOCKPORT HOMER GLEN 1-90021-1193	TH ST WILL-COOK RD CKPORT LAND ACQ FINAL JUD MER GLEN		I-355 (VETERANS MEMORIAL TO WILL-COOK RD LAND ACQ FINAL JUDGMENT	OLLWAY) TO	08-31-2022	313,354
1 00021 1100				INITIAL CON	STRUCTION - F	AVEMENTS
ILL 7 SOUTHWEST HWY PALOS PARK 1-77823-0000		СООК	131ST ST TO 135TH ST RECONSTRUCTION TRAF SIGNAL MODERNIZATION GRADING RETAINING WALL ADA IMPROVEMENTS RR FLAGGER MILES = 0.51	I	08-10-2023	13,597,490
				RECONSTRU	JCTION - PAVE	MENTS
ILL 7 SOUTHWEST HWY PALOS PARK 1-77823-0001		СООК	131ST ST TO 135TH ST RECONSTRUCTION TRAF SIGNAL MODERNIZATION GRADING RETAINING WALL	1	08-10-2023	6,970,031
			MILES = 0.01	RECONSTRU	JCTION - PAVE	MENTS
ILL 7 SOUTHWEST HWY PALOS PARK	(C/O)	СООК	131ST ST TO 135TH ST LAND ACQUISITION		07-31-2022	320,247
1-77823-0571				RECONSTRUCTION - PAVEMENT		MENTS
ILL 7 SOUTHWEST HWY PALOS PARK	(ADD)	СООК	131ST ST TO 135TH ST UTILITY ADJUSTMENT		02-10-2023	730,000
1-77823-0400				RECONSTRU	JCTION - PAVE	MENTS

# ILLINOIS HIGHWAY PROGRAM ACCOMPLISHMENTS FY 2023 REBUILD ILLINOIS PROGRAM - STATE PROJECTS

Route / City		County	Description	TAMP Category	Award Date	Award Cost
ILL 7 SOUTHWEST HWY PALOS PARK 1-77823-0500		СООК	131ST ST TO 135TH ST CONSTRUCTION ENGINEERING	6	06-13-2023	1,000,000
				RECONSTRU	JCTION - PAVEN	IENTS
ILL 7 SOUTHWEST HWY PALOS HILLS 0-02177-1000	(ADD)	(ADD) COOK CAL-SAG CHANNEL 0.5 MI NE OF BRIDGE DECK REPAIRS MISCELLANEOUS	DF ILL 83	07-11-2023	521,589	
				PRESERVAT	ION - BRIDGES	]
ILL 19 IRVING PARK RD HANOVER PARK 1-71609-0440	(C/O)	СООК	AT BARRINGTON RD LAND ACQ FINAL JUDGMENT		09-30-2022	56,063
1-7 1009-0440				MISCELLANEOUS IMPROVEMENTS		
ILL 19 IRVING PARK RD SCHAUMBURG	IRVING PARK RD INTERSECTION IMPROVEMEN		03-29-2023	2,443,180		
1-79329-0000				MISCELLAN	EOUS IMPROVE	MENTS
ILL 19 IRVING PARK RD SCHAUMBURG	(C/O)	СООК	AT WISE RD LAND ACQUISITION		07-31-2022	58,998
1-79329-0440				MISCELLANEOUS IMPROVEMENTS		
ILL 19 IRVING PARK RD SCHILLER PARK	(C/O)	СООК	AT SCOTT ST & AT JUDD AVE LAND ACQ FINAL JUDGMENT		09-30-2022	4,797
1-78610-0460				MISCELLAN	MISCELLANEOUS IMPROVEMENTS	
ILL 21 MILWAUKEE AVE LIBERTYVILLE 1-80129-0000		LAKE	S OF FINSTAD DR TO CHURCH DESIGNED OVERLAY ADA IMPROVEMENTS RR FLAGGER	ST	07-27-2022	2,379,343
			MILES = 1.08	1.08 REHABILITATION - PAVEMEI		
ILL 21 MILWAUKEE AVE GLENVIEW 1-71621-0115		СООК	N OF SANDERS RD TO S OF EU LAKE AVE P.E. (PHASE II)	ICLID AVE /	08-16-2022	61,586
				MISCELLAN	EOUS IMPROVE	MENTS

EXHIBIT A

Route / City		County	Description	TAMP Category	Award Date	Award Cost
ILL 21 MILWAUKEE AVE GLENVIEW 1-80867-0000		СООК	GLENVIEW RD TO N OF KENNIC SMART OVERLAY ADA IMPROVEMENTS MISCELLANEOUS MILES = 0.46	COTT LN	12-12-2022	1,158,710
				PRESERVATIO	ON - PAVEMEN	TS
ILL 22 HALF DAY RD KILDEER LONG GROVE 1-71354-0253		LAKE	QUENTIN RD TO E OF ILL 83 (MI P.E. (PHASE II) P.E. (CONSULTANT PLANS)	UNDELEIN RD)	08-16-2022	31,867
1-7 1004-0200				INITIAL CONS	TRUCTION - PA	AVEMENTS
ILL 22 HALF DAY RD KILDEER LONG GROVE	(C/O)	LAKE WILL COOK	L RD)		09-30-2022	10,214
1-71354-0181				INITIAL CONS	TRUCTION - PA	AVEMENTS
ILL 22 HALF DAY RD KILDEER LONG GROVE	LF DAY RD WILL RD) DEER COOK LAND ACQ FINAL JUDGMENT		,	UNDELEIN	09-30-2022	11,159
1-71354-0184			INITIAL CONS	TRUCTION - PA	AVEMENTS	
ILL 22 HALF DAY RD LONG GROVE	(C/O)	LAKE	W OF ILL 83 (MUNDELEIN RD) (4 WILLOWBROOK RD, LONG GRC DEMOLITION		07-11-2023	345,708
1-71354-0140			CULVERT REPAIR	INITIAL CONSTRUCTION - PAVEMENTS		
ILL 23 STATE ST MARENGO	(C/O)	MCHENRY	DRAINAGE DITCH 0.1 MI N OF IL LAND ACQUISITION	LL 176	08-31-2022	18,594
1-78875-0420				MISCELLANE	OUS IMPROVE	MENTS
ILL 25 DUNDEE AVE ELGIN EAST DUNDEE 1-80868-0000		KANE COOK	0.1 MI S OF ILL 72 (HIGGINS RD) ADDAMS MEMORIAL TOLLWAY) SMART OVERLAY MILES = 1.78		09-09-2022	1,051,036
1-00000-0000				PRESERVATIO	DN - PAVEMEN	TS
ILL 25 1-79206-0400	(C/O)	KANE	AT MAY LN, COURIER AVE & SEI LAND ACQUISITION		08-31-2022 DUS IMPROVE	66,676 MENTS

# ILLINOIS HIGHWAY PROGRAM ACCOMPLISHMENTS FY 2023 REBUILD ILLINOIS PROGRAM - STATE PROJECTS

Route / City		County	Description	TAMP Category	Award Date	Award Cost
ILL 31 LAKE ST MONTGOMERY 0-00850-1011	(ADD)	KANE	AT ALLSTEEL DR (RR CROSSIN RR CROSSING IMPROVEMENT	G)	12-21-2022	12,627
				MISCELLANE	OUS IMPROVE	MENTS
ILL 31 FRONT ST MC HENRY PRAIRIE GROVE CRYSTAL LAKE RINGWOOD 1-75939-0531	(C/O)	MCHENRY	S OF ILL 120 (BELVIDERE RD) T (TERRA COTTA AVE) & DRAINAG S OF US 12 LAND ACQUISITION		08-31-2022	973,643
1-75939-0531				INITIAL CONS	TRUCTION - PA	AVEMENTS
ILL 31 FRONT ST MC HENRY PRAIRIE GROVE CRYSTAL LAKE RINGWOOD 1-75939-1512	(C/O)	MCHENRY	S OF ILL 120 (BELVIDERE RD) T (TERRA COTTA AVE) & DRAINAG S OF US 12 LAND ACQUISITION		07-31-2022	2,804,325
				INITIAL CONS	TRUCTION - PA	AVEMENTS
ILL 31 ( CRYSTAL LAKE 1-76296-0189	(C/O)	MCHENRY	AT ILL 176 (E TERRA COTTA AVE) & AT TERRA 09-30-20 COTTA RD LAND ACQ FINAL JUDGMENT		09-30-2022	6,146
110200 0100				MISCELLANE	OUS IMPROVE	MENTS
ILL 31 MAIN ST 1-77206-0074	(C/O)	KANE	AT MILLER RD LAND ACQ FINAL JUDGMENT		08-31-2022	2,560
111200 0014				MISCELLANE	OUS IMPROVE	MENTS
ILL 31 LA FOX ST SOUTH ELGIN	(C/O)	KANE	DITCH 2.3 MI S OF US 20 CULVERT REPLACEMENT ADA IMPROVEMENTS		02-08-2023	1,536,744
1-78886-0000				MISCELLANE	OUS IMPROVE	MENTS
ILL 31 LA FOX ST SOUTH ELGIN	(C/O)	KANE	DITCH 2.3 MI S OF US 20 LAND ACQUISITION		09-30-2022	14,987
1-78886-0420				MISCELLANEOUS IMPROVEMENTS		MENTS
ILL 31 BATAVIA AVE	(ADD)	KANE	AT MILL CREEK MISCELLANEOUS		07-11-2023	361,958
0-02177-1012				MISCELLANE	OUS IMPROVE	MENTS

# ILLINOIS HIGHWAY PROGRAM ACCOMPLISHMENTS FY 2023 REBUILD ILLINOIS PROGRAM - STATE PROJECTS

	County	Description	TAMP Category	Award Date	Award Cost
	KANE	ILL 47 TO ILL 31 (FIRST ST) CRACK & JOINT SEALING		07-28-2022	322,192
			PRESERVAT	ION - PAVEMEN	TS
	DUPAGE	AT WINFIELD CREEK BRIDGE DECK OVERLAY BRIDGE JOINT REPLACE/REPA	NR	07-11-2023	945,438
			PRESERVAT	ION - BRIDGES	
(C/O)	СООК	AT CERMAK RD / 22ND ST LAND ACQUISITION		07-31-2022	82,733
			MISCELLAN	MENTS	
(C/O)	СООК	OVER MWRD SLUDGE RR 0.2 MI (STEVENSON EXPY) P.E. (PHASE II)	MI N OF I-55	07-29-2022	20,570
3-0152			RECONSTRU	JCTION - BRIDG	ES
(ADD)	СООК	SANITARY & SHIP CANAL TO H SMART OVERLAY ADA IMPROVEMENTS	ANOVER ST	02-08-2023	1,284,283
			PRESERVAT	ION - PAVEMEN	TS
	СООК	AT SANITARY & SHIP CANAL P.E. (PHASE II)		11-23-2022	1,250,000
			REHABILITA	TION - BRIDGES	
(C/O)	СООК	AT BRC RR (65TH ST) P.E. (PHASE II)		10-13-2022	5,782,643
			INITIAL CON	STRUCTION - BI	RIDGES
(C/O)	соок	AT BRC RR (65TH ST) LAND ACQUISITION		08-31-2022	81,910
			INITIAL CON	STRUCTION - BI	RIDGES
	(C/O) (ADD)	КАМЕ DUPAGE (С/О) СООК (С/О) СООК (АDD) СООК	KANE       ILL 47 TO ILL 31 (FIRST ST) CRACK & JOINT SEALING         DUPAGE       AT WINFIELD CREEK BRIDGE DECK OVERLAY BRIDGE JOINT REPLACE/REPA         (C/O)       COOK       AT CERMAK RD / 22ND ST LAND ACQUISITION         (C/O)       COOK       OVER MWRD SLUDGE RR 0.21 (STEVENSON EXPY) P.E. (PHASE II)         (ADD)       COOK       SANITARY & SHIP CANAL TO H SMART OVERLAY ADA IMPROVEMENTS         (C/O)       COOK       AT SANITARY & SHIP CANAL TO H SMART OVERLAY ADA IMPROVEMENTS         (C/O)       COOK       AT SANITARY & SHIP CANAL P.E. (PHASE II)         (C/O)       COOK       AT BRC RR (65TH ST) P.E. (PHASE II)         (C/O)       COOK       AT BRC RR (65TH ST)         (C/O)       COOK       AT BRC RR (65TH ST)	County     Description     Category       KANE     ILL 47 TO ILL 31 (FIRST ST) CRACK & JOINT SEALING     PRESERVAT       DUPAGE     AT WINFIELD CREEK BRIDGE DECK OVERLAY BRIDGE JOINT REPLACE/REPAR     PRESERVAT       (C/O)     COOK     AT CERMAK RD / 22ND ST LAND ACQUISITION     PRESERVAT       (C/O)     COOK     AT CERMAK RD / 22ND ST LAND ACQUISITION     MISCELLAND       (C/O)     COOK     OVER MWRD SLUDGE RR 0.2 MI N OF I-55 (STEVENSON EXPY) P.E. (PHASE II)     RECONSTRI       (ADD)     COOK     SANITARY & SHIP CANAL TO HANOVER ST SMART OVERLAY ADA IMPROVEMENTS     PRESERVAT       (C/O)     COOK     AT SANITARY & SHIP CANAL P.E. (PHASE II)     REHABILITAT       (C/O)     COOK     AT BRC RR (65TH ST) P.E. (PHASE II)     INITIAL CON       (C/O)     COOK     AT BRC RR (65TH ST) P.E. (PHASE II)     INITIAL CON	County     Description     Category     Date       KANE     ILL 47 TO ILL 31 (FIRST ST) CRACK & JOINT SEALING     07-28-2022       PRESERVATION - PAVEMEN     PRESERVATION - PAVEMEN       DUPAGE     AT WINFIELD CREEK BRIDGE DECK OVERLAY BRIDGE DOINT REPLACE/REPAIR     07-11-2023       (C/0)     COOK     AT CERMAK RD / 22ND ST LAND ACQUISITION     07-31-2022       (C/0)     COOK     OVER MWRD SLUDGE RR 0.2 MI N OF I-55     07-29-2022       (C/0)     COOK     OVER MWRD SLUDGE RR 0.2 MI N OF I-55     07-29-2022       (C/0)     COOK     OVER MWRD SLUDGE RR 0.2 MI N OF I-55     07-29-2022       (C/0)     COOK     SANITARY & SHIP CANAL TO HANOVER ST     02-08-2023       MART OVERLAY ADA IMPROVEMENTS     PRESERVATION - PAVEMENT     02-08-2023       (ADD)     COOK     AT SANITARY & SHIP CANAL TO HANOVER ST     02-08-2023       (C/0)     COOK     AT SANITARY & SHIP CANAL     11-23-2022       (C/0)     COOK     AT BRC RR (65TH ST)     10-13-2022       (C/0)     COOK     AT BRC RR (65TH ST)     10-13-2022       (C/0)     COOK     AT BRC RR (65TH ST)     08-31-2022

# ILLINOIS HIGHWAY PROGRAM ACCOMPLISHMENTS FY 2023 REBUILD ILLINOIS PROGRAM - STATE PROJECTS

#### TAMP Award Award Route / City Description Category County Date Cost 78TH ST TO 90TH ST ILL 43 (C/O) COOK 10-31-2022 123,172 LAND ACQUISITION HARLEM AVE BRIDGEVIEW 1-79742-0410 MISCELLANEOUS IMPROVEMENTS ILL 47 (C/O) MCHENRY N OF ILL 120 (MCHENRY AVE) TO US 14 07-31-2022 4,954,818 LAND ACQUISITION SEMINARY ST WOODSTOCK 1-90013-1430 **INITIAL CONSTRUCTION - PAVEMENTS** ILL 47 AT ILL 176 (N & S JCT) & AT PLEASANT (C/O) MCHENRY 07-31-2022 1,007,113 ILL 176 VALLEY RD LAKEWOOD LAND ACQUISITION 1-79372-0441 MISCELLANEOUS IMPROVEMENTS ILL 47 (C/O) MCHENRY AT ILL 176 (N & S JCT) & AT PLEASANT 07-18-2022 575,776 ILL 176 VALLEY RD PLEASANT VALLEY RD UTILITY ADJUSTMENT LAKEWOOD 1-79372-0400 MISCELLANEOUS IMPROVEMENTS ILL 47 (ADD) MCHENRY S OF ILL 176 TO REED RD 12-08-2022 15,000 P.E. (PHASE II) LAKEWOOD 1-75135-1222 **INITIAL CONSTRUCTION - PAVEMENTS** ILL 47 (C/O) MCHENRY AT KISHWAUKEE RIVER 01-31-2023 27.573 LAND ACQ FINAL JUDGMENT 1-76037-0450 **RECONSTRUCTION - BRIDGES** ILL 47 (ADD) KANE AT MAIN ST S OF ELBURN 12-08-2022 327,485 CONSTRUCTION ENGINEERING 1-79099-0520 MISCELLANEOUS IMPROVEMENTS ILL 47 (ADD) KANE CROSS ST TO S OF GALENA BLVD 07-31-2022 4,436,878 KENDALL LAND ACQUISITION US 30 SUGAR GROVE DISTRICT-WIDE YORKVILLE WILL 1-77727-0034 MCHENRY **INITIAL CONSTRUCTION - PAVEMENTS**

EXHIBIT A

Route / City		County	Description	TAMP Category	Award Date	Award Cost
ILL 50 ILL 83 CICERO AVE CRESTWOOD 1-78994-0000		СООК	AT MIDLOTHIAN TURNPIKE, AT CAL SAG RD INTERSECTION IMPROVEMENT TRAF SIGNAL MODERNIZATION RIGHT TURN LANE ADA IMPROVEMENTS		03-29-2023	3,101,824
				MISCELLANEO	DUS IMPROVE	MENTS
ILL 50 ILL 83 CICERO AVE CRESTWOOD 1-78994-0420	(C/O)	СООК	AT MIDLOTHIAN TURNPIKE, AT CAL SAG RD LAND ACQUISITION	135TH ST & AT	10-31-2022	42,588
1-76994-0420				MISCELLANEC	DUS IMPROVE	MENTS
ILL 53 COLUMBINE AVE LOMBARD 1-79896-0000		DUPAGE	AT GREAT WESTERN TRAIL 0.8 (NORTH AVE) BRIDGE NEW DECK BRIDGE BEAM REPLACEMENT BRIDGE REPAIR STRUCTURES = 1	MI S OF ILL 64	02-08-2023	3,360,385
				REHABILITATI	ON - BRIDGES	]
ILL 53 ARLINGTON HEIGHTS 1-80193-0210		СООК	LAKE-COOK RD TO ILL 68 (DUN P.E. (PHASE II)	DEE RD)	08-16-2022	495,567
				MISCELLANEC	DUS IMPROVE	MENTS
ILL 53 DOWNERS GROVE 1-76272-0513	(C/O)	DUPAGE	S OF ILL 56 (BUTTERFIELD RD) LAND ACQUISITION	TO PARK BLVD	07-31-2022	560,859
110212 0010				INITIAL CONS	TRUCTION - PA	VEMENTS
ILL 53 ROLLING MEADOWS ARLINGTON HEIGHTS PALATINE		СООК	S OF US 12 (RAND RD) TO ILL 6; RD) P.E. (PHASE II)	2 (ALGONQUIN	11-16-2022	3,020,000
1-79433-0200				REHABILITATI	ON - BRIDGES	]
ILL 56 BUTTERFIELD RD AURORA 1-80870-0000		KANE	0.1 MI W OF CHURCH RD TO DU LINE SMART OVERLAY ADA IMPROVEMENTS MILES = 1.22	JPAGE CO	05-19-2023	2,738,581
				PRESERVATIO	N - PAVEMENT	S

# ILLINOIS HIGHWAY PROGRAM ACCOMPLISHMENTS FY 2023 REBUILD ILLINOIS PROGRAM - STATE PROJECTS

Route / City		County	Description	TAMP Category	Award Date	Award Cost
ILL 56 22ND ST CERMAK RD BUTTERFIELD RD OAKBROOK TERRACE AURORA DOWNERS GROVE WHEATON WARRENVILLE OAK BROOK WESTCHESTER BROADVIEW NORTH RIVERSIDE BERWYN CICERO LOMBARD 1-79916-0210		DUPAGE COOK	ILL 59 TO YORK RD P.E. (PHASE II)	MISCELLANEO	08-23-2022 DUS IMPROVE	1,139,205 MENTS
ILL 56 22ND ST BUTTERFIELD RD LOMBARD OAK BROOK OAKBROOK TERRACE AURORA DOWNERS GROVE WHEATON WARRENVILLE 1-79916-0400	(C/O)	DUPAGE	ILL 59 TO YORK RD LAND ACQUISITION		11-30-2022	70,735
	-79910-0400			MISCELLANEO	OUS IMPROVE	MENTS
ILL 56 BUTTERFIELD RD DOWNERS GROVE	(C/O)	DUPAGE KANE	W OF ILL 53 TO W OF I-355 & AT LAND ACQUISITION	TILL 53	07-31-2022	1,222,081
1-76978-0561				RECONSTRUCTION - PAVEMENTS		
ILL 58 GOLF RD DES PLAINES	(ADD)	СООК	W OF RAND RD RR CROSSING IMPROVEMENT		02-10-2023	452,906
0-00850-1001				MISCELLANE	DUS IMPROVE	MENTS
ILL 58 DEMPSTER ST SKOKIE	(C/O)	СООК	AT NILES CENTER RD & US 41 ( LAND ACQ FINAL JUDGMENT	(SKOKIE BLVD)	08-31-2022	27,959
1-71562-0561				MISCELLANE	OUS IMPROVE	MENTS
ILL 59 SUTTON RD BARTLETT	(C/O)	СООК	AT W BARTLETT RD LAND ACQ FINAL JUDGMENT		10-31-2022	225
1-78285-0064				MISCELLANE	OUS IMPROVE	MENTS

# ILLINOIS HIGHWAY PROGRAM ACCOMPLISHMENTS FY 2023 REBUILD ILLINOIS PROGRAM - STATE PROJECTS

Route / City		County	Description	TAMP Category	Award Date	Awarc Cost
ILL 59 SUTTON RD BARTLETT 1-78852-0084	(C/O)	DUPAGE	AT STEARNS RD LAND ACQ FINAL JUDGMENT		10-31-2022	90
1-70032-0004				MISCELLANEO	OUS IMPROVE	MENTS
ILL 59 NELTNOR BLVD WEST CHICAGO 1-79740-0000		DUPAGE	AT JAMES AVE & AT JOLIET ST TRAF SIGNAL MODERNIZATION INTERSECTION IMPROVEMENT		10-24-2022	1,558,813
1-13140-0000				MISCELLANEO	OUS IMPROVE	MENTS
ILL 60 ROUND LAKE 0-02177-1015	(ADD)	LAKE	DITCH W OF PETERSON RD MISCELLANEOUS		05-19-2023	378,118
				MISCELLANE	OUS IMPROVE	MENTS
ILL 62 ALGONQUIN RD BARRINGTON HILLS		COOK KANE	ILL 25 (KENNEDY DR) TO ILL 68 P.E. (PHASE I)	(DUNDEE RD)	08-16-2022	86,352
1-90029-0114				INITIAL CONS	TRUCTION - P	AVEMENTS
ILL 64 NORTH AVE GLENDALE HEIGHTS LOMBARD VILLA PARK ELMHURST CHICAGO OAK PARK MELROSE PARK ELMWOOD PARK NORTHLAKE RIVER FOREST RIVER GROVE ST. CHARLES WEST CHICAGO CAROL STREAM 1-79935-0210		DUPAGE COOK	SMITH / KAUTZ RD TO YORK RD P.E. (PHASE II)	MISCELLANE	08-23-2022	1,036,005
				MISCELLANEO	DUS IMPROVE	MENTS
ILL 64 NORTH AVE GLENDALE HEIGHTS LOMBARD VILLA PARK ELMHURST ST. CHARLES WEST CHICAGO CAROL STREAM 1-79935-0421	(C/O)	DUPAGE	SMITH/KAUTZ ROAD TO YORK F LAND ACQUISITION	RD	06-30-2023	7,500

# ILLINOIS HIGHWAY PROGRAM ACCOMPLISHMENTS FY 2023 REBUILD ILLINOIS PROGRAM - STATE PROJECTS

Route / City		County	Description	TAMP Category	Award Date	Award Cost	
ILL 68 DUNDEE RD BARRINGTON HILLS INVERNESS PALATINE BARRINGTON 1-80852-0000		СООК	NEW SUTTON RD TO 0.2 MI W C RD CRACK & JOINT SEALING	DF QUENTIN	07-28-2022	213,224	
1 00002 0000				PRESERVATIO	ON - PAVEMEN	ITS	
ILL 68 DUNDEE RD PALATINE 1-78880-0420		СООК	E BRANCH SALT CREEK 0.6 MI RD LAND ACQUISITION	E OF QUENTIN	01-31-2023	23,525	
1.0000 0.20				MISCELLANE	CategoryDateCostQUENTIN07-28-2022213,224PRESERVATION - PAVEMENTSOF QUENTIN01-31-202323,525MISCELLANEOUS IMPROVEMENTS03-09-2023759,660MISCELLANEOUS IMPROVEMENTS10-31-2022550MISCELLANEOUS IMPROVEMENTS10-31-2022550MISCELLANEOUS IMPROVEMENTS02550MISCELLANEOUS IMPROVEMENTS0210-31-2022OR12-12-20222,095,749PRESERVATION - PAVEMENTS06-06-202310,836,196NITIAL CONSTRUCTION - PAVEMENTS		
ILL 68 DUNDEE RD WHEELING	(ADD)	СООК	e of wheeling RD RR Crossing improvement		03-09-2023	759,660	
0-00850-1002				MISCELLANE	OUS IMPROVE	MENTS	
ILL 72 OAK KNOLL DR HAMPSHIRE 1-76739-1470	(C/O)	KANE	AT STATE ST / GETZELMAN RD LAND ACQ FINAL JUDGMENT		10-31-2022	550	
1-10100-1410				MISCELLANE	OUS IMPROVE	MENTS	
ILL 83 LAKE VILLA ROUND LAKE BEACH 1-80878-0000		LAKE	LAKE AVE TO 0.1 MI S OF HOOK SMART OVERLAY ADA IMPROVEMENTS MISCELLANEOUS MILES = 2.63	DR	12-12-2022	2,095,749	
				PRESERVATIO	DN - PAVEMEN	ITS	
ILL 83 ILL 137 BARRON BLVD GRAYSLAKE 1-75972-0000	(C/O)	LAKE	ILL 120 (BELVIDERE RD) TO ILL ATKINSON RD (STAGE 1B) NEW CONSTRUCTION MILES = 1.14	137 & AT	06-06-2023	10,836,196	
1-73972-0000				INITIAL CONS	TRUCTION - P	AVEMENTS	
ILL 83 ILL 137 BARRON BLVD GRAYSLAKE 1-75972-0100	(C/O)	LAKE	ILL 120 (BELVIDERE RD) TO ILL ATKINSON RD (STAGE 1B) INTERSECTION RECONSTN RECONSTRUCTION ADA IMPROVEMENTS RR FLAGGER	137 & AT	06-06-2023	5,089,895	
			MILES = 1.14	MISCELLANE	OUS IMPROVE	MENTS	

# ILLINOIS HIGHWAY PROGRAM ACCOMPLISHMENTS FY 2023 REBUILD ILLINOIS PROGRAM - STATE PROJECTS

Route / City		County	Description	TAMP Category	Award Date	Award Cost
ILL 83 BARRON BLVD GRAYSLAKE 1-75972-0153	(C/O)	LAKE	ILL 120 (BELVIDERE RD) TO ILL ATKINSON RD P.E. (PHASE II)	137 & AT	02-28-2023	118,766
1-73372-0133				MISCELLANE	OUS IMPROVE	MENTS
ILL 83 ILL 137 BARRON BLVD GRAYSLAKE 1-75972-0471	(C/O)	LAKE	AT ILL 120 (BELVIDERE RD) TO ATKINSON RD LAND ACQUISITION	ILL 137 & AT	07-31-2022	101,518
1-10012-0411				MISCELLANE	OUS IMPROVE	MENTS
ILL 83 BARRON BLVD GRAYSLAKE 1-75972-0250	(C/O)	LAKE	ILL 120 (BELVIDERE RD) TO ILL ATKINSON RD CONSTRUCTION ENGINEERING		03-23-2023	1,476,553
1-1 331 2-02 30				MISCELLANE	OUS IMPROVE	MENTS
ILL 83 IVANHOE RD 1-79731-0000		LAKE	AT WINCHESTER RD TRAF SIGNAL INSTALLATION CHANNELIZATION		09-22-2022	1,550,000
				MISCELLANE	MISCELLANEOUS IMPROVEMENTS	
ILL 83 LAKE ST BUFFALO GROVE 1-80875-0000		LAKE	0.1 MI N OF BUFFALO GROVE R OLD CHECKER RD SMART OVERLAY ADA IMPROVEMENTS	D TO S OF	09-09-2022	1,250,000
			MILES = 0.59	PRESERVATI	ON - PAVEMEN	TS
ILL 83 111TH ST ALSIP PALOS PARK PALOS HEIGHTS		СООК	0.3 MI E OF ILL 171 TO 0.3 MI W CRACK & JOINT SEALING	OF 127TH ST	08-25-2022	437,582
1-80853-0000				PRESERVATI	ON - PAVEMEN	TS
ILL 83 127TH ST ALSIP	(C/O)	СООК	AT CAL SAG CHANNEL P.E. (PHASE II)		06-13-2023	108,684
1-79431-0230				REHABILITAT	ION - BRIDGES	
ILL 83 127TH ST ALSIP		СООК	AT CAL SAG CHANNEL CONSTRUCTION ENGINEERING	3	06-02-2023	1,902,786
1-79431-0500				REHABILITAT	ION - BRIDGES	]

EXHIBIT A

Route / City		County	Description	TAMP Category	Award Date	Award Cost
ILL 83 ALGONQUIN RD DES PLAINES PARK RIDGE MOUNT PROSPECT 1-78662-0000		СООК	ALGONQUIN RD - 1) ILL 83 (E WOLF RD, 2) I-294 (TRI-STAT SIBLEY ST & ILL 83 - S OF U (NORTHWEST HWY) TO S OF AVE STANDARD OVERLAY NEW SHOULDERS ADA IMPROVEMENTS MILES = 2.33	E TOLLWAY) TÓ S 14	D 03-29-2023	2,823,438
				REHABILITAT	ION - PAVEMEI	NTS
ILL 120 BELVIDERE RD HAINESVILLE ROUND LAKE PARK GRAYSLAKE VOLO ROUND LAKE		LAKE	0.2 MI E OF ILL 60 TO 0.1 MI E RD SMART OVERLAY ADA IMPROVEMENTS MILES = 5.36	E OF ALLEGHENY	02-08-2023	2,492,285
1-80871-0000				PRESERVATI	ON - PAVEMEN	ITS
ILL 120 BELVIDERE RD GURNEE	(C/O)	LAKE	AT O'PLAINE RD LAND ACQUISITION		07-31-2022	27,641
1-79246-0410				MISCELLANE	OUS IMPROVE	MENTS
ILL 129 WASHINGTON ST WILMINGTON 1 7700 0144	(C/O)	WILL	AT COAL CITY RD LAND ACQ FINAL JUDGMEN	г	09-30-2022	963
1-77070-0141				MISCELLANE	OUS IMPROVE	MENTS
ILL 132 GRAND AVE LAKE VILLA 1-77868-0000		LAKE	DRY LAND BRIDGE E OF CEI BRIDGE REPLACEMENT RR FLAGGER ADA IMPROVEMENTS STRUCTURES = 1	DAR LAKE RD	02-08-2023	8,715,212
				RECONSTRU	ICTION - BRIDO	SES
ILL 132 GRAND AVE LAKE VILLA	(C/O)	LAKE	DRY LAND BRIDGE E OF CEI LAND ACQ FINAL JUDGMEN		07-31-2022	1,011,973
1-77868-0450				RECONSTRU	ICTION - BRIDO	GES
ILL 132 GRAND AVE LAKE VILLA		LAKE	DRY LAND BRIDGE E OF CEI CONSTRUCTION ENGINEER		02-23-2023	500,000
1-77868-0500				RECONSTRU	ICTION - BRIDO	BES

Award

559,489

130,000

34.555

277

Cost

# ILLINOIS HIGHWAY PROGRAM ACCOMPLISHMENTS FY 2023 REBUILD ILLINOIS PROGRAM - STATE PROJECTS

# County Description Category W OF CENTRAL AVE (ADD) LAKE **RR CROSSING IMPROVEMENT** MISCELLANEOUS IMPROVEMENTS (ADD) LAKE W OF CENTRAL RD **RR CROSSING IMPROVEMENT** LAKE W OF SHEEHAN DR TO MUNN RD CONSTRUCTION ENGINEERING

0-01332-1002 MISCELLANEOUS IMPROVEMENTS 08-23-2022 1,388,323 GRAND AVE LINDENHURST LAKE VILLA 1-79218-0350 **RECONSTRUCTION - BRIDGES** DEEP LAKE RD TO MUNN RD (DRY LAND (C/O) LAKE 09-30-2022 GRAND AVE BRIDGE) LINDENHURST LAND ACQUISITION 1-79218-0460 **RECONSTRUCTION - BRIDGES** BULL CREEK 0.2 MI S OF WADSWORTH RD (C/O) LAKE 06-22-2023 175,813 SHERIDAN RD P.E. (PHASE II) **BEACH PARK** 1-78889-0220 MISCELLANEOUS IMPROVEMENTS (C/O) LAKE BULL CREEK 0.2 MI S OF WADSWORTH RD 08-31-2022 SHERIDAN RD LAND ACQUISITION **BEACH PARK** 1-78889-0442 MISCELLANEOUS IMPROVEMENTS (ADD) LAKE BULL CREEK 0.2 MI S OF WADSWORTH RD 02-21-2023 618,991 SHERIDAN RD UTILITY ADJUSTMENT **BEACH PARK** 1-78889-0400 **INITIAL CONSTRUCTION - BRIDGES** 

ILL 137 LAKE BULL CREEK 0.2 MI S OF WADSWORTH RD 05-19-2023 750,000 SHERIDAN RD CONSTRUCTION ENGINEERING **BEACH PARK** 1-78889-0500

**RECONSTRUCTION - BRIDGES** 

D	S	TF	RIC	Т	1

Route / City

GRAND AVE

LAKE VILLA 0-00850-1000

ILL 132

ILL 132

ILL 132

ILL 132

ILL 137

ILL 137

ILL 137

GRAND AVE

LAKE VILLA

TAMP

Award

Date

02-10-2023

02-14-2023

# ILLINOIS HIGHWAY PROGRAM ACCOMPLISHMENTS FY 2023 REBUILD ILLINOIS PROGRAM - STATE PROJECTS

#### TAMP Award Award Route / City County Description Category Date Cost S OF BELMONT AVE ILL 171 (ADD) COOK 05-11-2023 967,570 THATCHER AVE **RR CROSSING IMPROVEMENT RIVER GROVE** 0-00850-1009 MISCELLANEOUS IMPROVEMENTS ILL 171 (ADD) COOK 0.4 MI W OF 95TH ST 07-27-2022 96,015 ARCHER AVE CULVERT REPAIR 0-02177-1011 **MAINTENANCE - BRIDGES** ILL 171 (C/O) COOK AT 95TH ST 10-31-2022 6,600 ARCHER AVE LAND ACQUISITION 1-76940-0522 MISCELLANEOUS IMPROVEMENTS ILL 171 (ADD) COOK N & S OF I-55 03-29-2023 131,491 SUMMIT BRIDGE DECK SEALING LYONS 0-01292-1002 **PRESERVATION - BRIDGES** COOK JOLIET RD TO SANITARY SHIP CANAL & AT BN 07-28-2022 ILL 171 1,144,508 MC COOK RR SUMMIT **BRIDGE REPAIR** 1-80268-0000 **MAINTENANCE - BRIDGES** ILL 173 (ADD) MCHENRY AT DITCHES (ILL 173 - 1.43 MI E OF US 14 AND 07-12-2023 800,774 ILL 176 ILL 176 - 1.9 MI E OF ILL 47) MISCELLANEOUS **CRYSTAL LAKE** 0-02177-1016 MISCELLANEOUS IMPROVEMENTS BROWN AVE TO HUNT CLUB RD 01-20-2023 3,296,603 LAKE ILL 173 ROSECRANS RD DESIGNED OVERLAY (Low Bid) ADA IMPROVEMENTS ANTIOCH OLD MILL CREEK MILES = 5.12 1-79864-0000 **REHABILITATION - PAVEMENTS** ILL 176 MCHENRY DEERPASS RD TO DEAN ST 08-23-2022 603,809 **TELEGRAPH ST** CONSTRUCTION ENGINEERING 1-79037-0310 MISCELLANEOUS IMPROVEMENTS

# ILLINOIS HIGHWAY PROGRAM ACCOMPLISHMENTS FY 2023 REBUILD ILLINOIS PROGRAM - STATE PROJECTS

Route / City		County	Description	TAMP Category	Award Date	Award Cost
ILL 394 BISHOP FORD EXPY LYNWOOD 0-01376-1002	(ADD)	СООК	UNDER GLENWOOD DYER RD & LANSING RD BRIDGE PAINTING	& GLENWOOD	02-08-2023	1,013,300
0 01010 1002				PRESERVATIO	ON - BRIDGES	
ILL 394 CALUMET EXPWY 1-79886-0000		WILL	AT BURVILLE RD INTERSECTION IMPROVEMENT CULVERT REPAIR WING WALL REPAIR		07-25-2023	4,196,716
				MISCELLANE	OUS IMPROVE	MENTS
ILL 394 CALUMET EXPWY 1-79886-0431	(C/O)	WILL	AT BURVILLE RD LAND ACQUISITION		08-31-2022	24,742
1-7 3000-043 1				MISCELLANE	OUS IMPROVE	MENTS
Other Roads & S		<u>B</u> DUPAGE COOK	YORK RD TO ILL 50 (CICERO AV LAND ACQUISITION	AVE) 10-31-2022		27,150
				MISCELLANE	OUS IMPROVE	MENTS
55TH ST HINSDALE WESTERN SPRINGS COUNTRYSIDE	(ADD)	СООК	E OF I-294 (TRI-STATE TOLLWAY PLAINFIELD RD LAND ACQUISITION	Y) TO W OF	07-31-2022	43,862
1-78760-0451				MISCELLANE	OUS IMPROVE	MENTS
55TH ST COUNTRYSIDE		соок	US 12/20/45 (LA GRANGE RD) TO AT US 12/20/45	D EAST AVE &	07-31-2022	308,990
1-77179-0005			LAND ACQUISITION	REHABILITATI	ION - PAVEMEN	ITS
87TH ST CHICAGO	(ADD)	СООК	OVER I-94 (DAN RYAN EXPWY)/ BRIDGE SUBSTRUCTURE REHA		12-12-2022	328,903
0-02177-1002				MISCELLANE	OUS IMPROVE	MENTS

# ILLINOIS HIGHWAY PROGRAM ACCOMPLISHMENTS FY 2023 REBUILD ILLINOIS PROGRAM - STATE PROJECTS

#### TAMP Award Award Route / City County Description Category Date Cost E OF TORRENCE AVE 100TH ST (ADD) COOK 12-21-2022 13,672 **RR CROSSING IMPROVEMENT** CHICAGO 0-00850-1012 MISCELLANEOUS IMPROVEMENTS 115TH ST (ADD) COOK W OF I-57 04-04-2023 100,381 CHICAGO **RR CROSSING IMPROVEMENT** 0-00850-1013 MISCELLANEOUS IMPROVEMENTS 123RD ST (C/O) COOK AT CREEK 0.3 MI E OF US 45 05-31-2023 7,352 PALOS PARK LAND ACQUISITION 1-79233-0411 MISCELLANEOUS IMPROVEMENTS 123RD ST (C/O) COOK W OF 90TH AVE 09-30-2022 7,898 PALOS PARK LAND ACQUISITION 1-80110-0400 MISCELLANEOUS IMPROVEMENTS 127TH ST OVER METRA RR (0.5 MI W OF I-57) (ADD) COOK 05-19-2023 753,500 **BLUE ISLAND** BRIDGE JOINT REPLACE/REPAIR **BRIDGE REPAIR** 0-01292-1006 BRIDGE DECK SEALING PRESERVATION - BRIDGES (C/O) COOK AT CREEK CROSSING DR 143RD ST 10-31-2022 19.465 ORLAND PARK LAND ACQUISITION 1-76773-0021 MISCELLANEOUS IMPROVEMENTS 183RD ST COOK AT CENTRAL AVE 03-29-2023 (C/O) 2,706,023 1-77223-0200 WILL CHANNELIZATION TRAF SIGNAL INSTALLATION ADA IMPROVEMENTS MISCELLANEOUS IMPROVEMENTS 03-29-2023 ARSENAL RD OVER BNSF RR AND JACKSON CREEK (ADD) WILL 258.287 ELWOOD BRIDGE JOINT REPLACE/REPAIR 0-02177-1003 MAINTENANCE - BRIDGES

EXHIBIT A

Route / City		County	Description	TAMP Category	Award Date	Award Cost
BARRINGTON RD LAKE COOK RD INVERNESS BARRINGTON HILLS DEER PARK 1-78953-0000		COOK LAKE	BARRINGTON RD: N OF W STOI CIRCLE TO S OF FARMINGTON LAKE-COOK RD: 0.1 MI E OF WA LN DESIGNED OVERLAY DRAINAGE MILES = 1.79	DR; ALLINGFORD	03-29-2023	1,750,124
				REHABILITAT	ION - PAVEMEI	NTS
BELMONT AVE FRANKLIN PARK 1-79451-0000		СООК	25TH AVE TO W OF ELM ST DESIGNED OVERLAY ADA IMPROVEMENTS MILES = 0.68		03-29-2023	1,381,362
				REHABILITAT	ION - PAVEMEI	NTS
CENTRAL RD DES PLAINES 0-01332-1001	(ADD)	СООК	E OF WOLF RD RR CROSSING IMPROVEMENT		03-03-2023	100,000
				MISCELLANE	OUS IMPROVE	MENTS
DES PLAINES AVE FOREST PARK 1-81139-0000		СООК	MADISON ST TO ROOSEVELT R STANDARD OVERLAY ADA IMPROVEMENTS MILES = 1.07	D	02-08-2023	1,473,887
				REHABILITAT	ION - PAVEMEI	NTS
DES PLAINES RIVER DES PLAINES 1-71372-0127	(C/O)	СООК	US 12 (RAND RD) TO 0.4 MI N O RR FLAGGER	F TOUHY AVE	08-17-2022	524,685
				RECONSTRU	CTION - PAVEN	MENTS
DES PLAINES RIVER RD SCHILLER PARK	(C/O)	СООК	N OF WINONA AVE LAND ACQUISITION		09-30-2022	4,025
1-79969-0431				MISCELLANE	OUS IMPROVE	MENTS
DES PLAINES RIVER RIVER GROVE 0-00850-1010	(ADD)	соок	S OF KENNEDY ST RR CROSSING IMPROVEMENT		05-16-2023	1,067,296
				MISCELLANE	OUS IMPROVE	MENTS
DESPLAINES R RD DES PLAINES 1-71372-0116	(C/O)	СООК	US 12 (RAND RD) TO 0.4 MI N O CONSTRUCTION ENGINEERING		08-17-2022	2,191,308
				RECONSTRU	CTION - PAVEN	MENTS

# ILLINOIS HIGHWAY PROGRAM ACCOMPLISHMENTS

EXHIBIT A

# FY 2023 REBUILD ILLINOIS PROGRAM - STATE PROJECTS

Route / City		County	Description	TAMP Category	Award Date	Award Cost
DESPLAINES R RD DES PLAINES 1-71372-0126	(C/O)	СООК	US 12 (RAND RD) TO 0.4 MI N O RECONSTRUCTION RETAINING WALL MILES = 2.66	F TOUHY AVE	08-17-2022	1,274,007
				RECONSTRU	CTION - PAVEN	<b>IENTS</b>
DIXIE HWY MARKHAM HARVEY 1-80849-0000		СООК	149TH ST TO 159TH ST SMART OVERLAY ADA IMPROVEMENTS MILES = 1.28		05-19-2023	1,639,672
1-00043-0000				PRESERVATIO	ON - PAVEMEN	TS
DIXIE HWY HARVEY 1-79335-0451	(C/O)	СООК	AT DITCH 1 MI N OF US 6 LAND ACQ FINAL JUDGMENT		08-31-2022	718
1-79000-0401				MISCELLANE	OUS IMPROVE	MENTS
DOTY AVE CHICAGO 1-79733-0420	(C/O)	СООК	110TH ST TO S OF KENSINGTON	NAVE (PS #27)	10-31-2022	8,000
1-79733-0420				MISCELLANE	OUS IMPROVE	MENTS
EAST AVE MC COOK COUNTRYSIDE	(C/O)	СООК	AT 47TH ST LAND ACQUISITION		08-31-2022	172,736
1-78761-0440				MISCELLANE	OUS IMPROVE	MENTS
EAST AVE MC COOK COUNTRYSIDE	(C/O)	СООК	55TH ST TO JOLIET RD P.E. (PHASE II)		07-29-2022	112,264
1-78751-0215				INITIAL CONS	TRUCTION - P	AVEMENTS
EAST AVE MC COOK COUNTRYSIDE	(C/O)	СООК	55TH ST TO JOLIET RD LAND ACQ FINAL JUDGMENT		07-31-2022	6,528
1-78751-0461				MISCELLANE	OUS IMPROVE	MENTS
EAST AVE MC COOK COUNTRYSIDE		СООК	55TH ST TO JOLIET RD CONSTRUCTION ENGINEERING	3	08-23-2022	819,378
1-78751-0310				MISCELLANE	OUS IMPROVE	MENTS

EXHIBIT A

Route / City	County	Description	TAMP Category	Award Date	Award Cost
GLENWOOD DYER RD (C/C LYNWOOD 1-79010-0450	D) COOK	STONEY ISLAND AVE TO ILL 83 AVE) LAND ACQ FINAL JUDGMENT	(TORRENCE	12-31-2022	1,626
			REHABILITATI	ON - PAVEMEN	NTS
GOVERNORS HWY UNIVERSITY PARK 1-80952-0110	WILL	AT UNIVERSITY PKWY P.E. (PHASE I) P.E. (PHASE II)		08-08-2022	410,995
		( ,	MISCELLANE	OUS IMPROVE	MENTS
I-290 EB TO US-20 (AD ELMHURST 0-02177-1001	D) DUPAGE	I-290 EB RAMP TO US 20 OVER AVE) WING WALL REPAIR BRIDGE JOINT REPLACE/REPAI	,	07-28-2022	362,100
		MISCELLANEOUS	PRESERVATIO	DN - BRIDGES	
I-290 WB TO I-355 (AD 0-01292-1000	D) DUPAGE	RAMP TO US 20 / LAKE ST & I-3 BRIDGE JOINT REPLACE/REPA		03-10-2023 DN - BRIDGES	915,316
I-94 EB TO I-55 SB (AD CHICAGO 0-00167-1000	D) СООК	RAMP TO SB I-55 STEVENSON I 53C) EMERGENCY RESERVE	EXPWY (EXIT	12-12-2022	187,150
		BRIDGE REPAIR	MISCELLANE	OUS IMPROVE	MENTS
JOLIET	D) WILL	AT DES PLAINES RIVER P.E. (PHASE II)		01-06-2023	821,934
1-79809-0230			REHABILITATI	ON - BRIDGES	5
JOLIET RD (C/O BOLINGBROOK ROMEOVILLE 1-79388-0000	D) WILL DUPAGE	I-55 TO SHERMAN RD DESIGNED OVERLAY NEW SHOULDERS ADA IMPROVEMENTS RR FLAGGER		02-08-2023	2,179,970
		MILES = 1.60	REHABILITATI	ON - PAVEMEN	NTS
LEMONT	D) СООК	WHEELER DR TO ILL 83/171 (AF LAND ACQUISITION	RCHER AVE)	07-31-2022	100,130
1-79180-0431			MISCELLANE	OUS IMPROVE	MENTS

# ILLINOIS HIGHWAY PROGRAM ACCOMPLISHMENTS FY 2023 REBUILD ILLINOIS PROGRAM - STATE PROJECTS

Route / City		County	Description	TAMP Category	Award Date	Award Cost
MCLEAN BLVD CH 18 SOUTH ELGIN 1-79213-0400	(C/O)	KANE	SPRING ST TO N OF STEARNS	RD	05-31-2023	832
1-7-92-13-04-00				INITIAL CONS	TRUCTION - PA	VEMENTS
OAKTON ST DES PLAINES 0-00850-1016	(ADD)	СООК	AT BITTERSWEET CT RR CROSSING IMPROVEMENT		03-21-2023	101,684
				MISCELLANE	IENTS	
OHIO ST CHICAGO 1-79999-0220	(C/O)	СООК	AT N BRANCH CHICAGO RIVER ST & UP RR P.E. (PHASE II)	, KINGSBURY	01-10-2023	633,934
				PRESERVATIO	ON - BRIDGES	
OLD ARLINGTON HTS RD ARLINGTON HEIGHTS 1-79464-0000		СООК	ILL 68 (DUNDEE RD) TO ARLING RD STANDARD OVERLAY ADA IMPROVEMENTS MILES = 0.45	TON HEIGHTS	03-29-2023	607,596
				REHABILITATI	ON - PAVEMEN	TS
PARK AVE HARVEY 1-72917-1202	(C/O)	СООК	152ND ST TO BROADWAY AVE JURISDICTIONAL TRANSFER		10-24-2022	276,700
				MISCELLANE	OUS IMPROVEN	IENTS
PETERSON RD LIBERTYVILLE 1-78881-0000		LAKE	DITCH 0.4 MI E OF US 45 (LAKE CULVERT REPAIR	ST)	08-25-2022	219,788
				MISCELLANE	OUS IMPROVEN	IENTS
PULASKI RD CHICAGO 1-81064-0000		СООК	AT NORTH BRANCH CHICAGO F BRIDGE DECK OVERLAY BRIDGE JOINT REPLACE/REPAI		07-25-2023	885,626
			ADA IMPROVEMENTS	PRESERVATIO	DN - BRIDGES	
PULASKI RD CHICAGO 1-80586-0000		СООК	I-290 (EISENHOWER EXPY) TO ( (22ND ST) SMART OVERLAY ADA IMPROVEMENTS MILES = 1.60	CERMAK RD	07-12-2023	755,754
				PRESERVATIO	ON - PAVEMENT	S

TAMP Award Award County Route / City Description Category Date Cost DES PLAINES RIVER RAND RD (C/O) COOK 11-23-2022 185,126 DES PLAINES P.E. (PHASE II) 1-70254-0170 **RECONSTRUCTION - BRIDGES** RAND RD (C/O) COOK AT DES PLAINES RIVER 07-31-2022 418,205 DES PLAINES LAND ACQUISITION 1-70254-0440 **RECONSTRUCTION - BRIDGES** ROOSEVELT RD COOK DES PLAINES AVE TO BELT RAILWAY 02-08-2023 3,816,869 OAK PARK SMART OVERLAY FOREST PARK MILES = 4.08 CHICAGO BERWYN 1-80865-0000 **PRESERVATION - PAVEMENTS** SHERIDAN RD LAKE CREEK 1 MI & 1.3 MI N OF LAKE COOK RD 10-06-2022 677,018 HIGHLAND PARK P.E. (PHASE II) 1-79127-0210 **RECONSTRUCTION - BRIDGES** SHERIDAN RD LAKE CREEK 1 MI & 1.3 MI N OF LAKE COOK RD 07-31-2022 234,738 HIGHLAND PARK LAND ACQUISITION 1-79127-0420 **RECONSTRUCTION - BRIDGES** TOUHY AVE COOK AT DES PLAINES RIVER 07-27-2022 458,553 **BRIDGE REPAIR** DES PLAINES 1-80889-0000 MAINTENANCE - BRIDGES TOUHY AVE (C/O) COOK AT KOSTNER AVE 10-31-2022 52,576 LINCOLNWOOD LAND ACQUISITION 1-79889-0310 MISCELLANEOUS IMPROVEMENTS VARIOUS DISTRICT-WIDE VARIOUS DISTRICT WIDE PAVEMENT & 10-06-2022 3,500,000 (C/O) **BRIDGE PRESERVATION** 1-80451-1310 P.E. (PHASE II) **PRESERVATION - PAVEMENTS** VARIOUS **VARIOUS DISTRICT WIDE PAVEMENT &** DISTRICT-WIDE 12-28-2022 3,000,000 1-80451-1320 BRIDGE PRESERVATION P.E. (PHASE II) **PRESERVATION - PAVEMENTS** 

#### 1 - 38

# ILLINOIS HIGHWAY PROGRAM ACCOMPLISHMENTS FY 2023 REBUILD ILLINOIS PROGRAM - STATE PROJECTS

Route / City		County	Description	TAMP Category	Award Date	Award Cost
VARIOUS 1-80451-1400			MENT &	03-29-2023	4,000,000	
			( , , , , , , , , , , , , , , , , , , ,	PRESERVATI	ON - PAVEMEN	TS
VARIOUS 1-78752-0730	(C/O)	DUPAGE WILL	VARIOUS LOCATIONS (ADA RAI	MPS)	04-30-2023	3,467
110102 0100				MISCELLAN		
VARIOUS 1-80400-0000		DISTRICT-WIDE	VARIOUS LOCATIONS (SOUTH / DRAINAGE	AREA)	06-02-2023	1,595,538
1-00-00-0000					Eous Improve	MENTS
VARIOUS 1-80340-0000		DISTRICT-WIDE	VARIOUS EXPRESSWAY LOCAT IMPACT ATTENUATORS MISC TRAFFIC CONTROL	IONS	02-08-2023	2,404,235
				MISCELLANEOUS IMPROVEMENTS		
VARIOUS 0-01770-1001				12-19-2022	148,160	
				MISCELLANE	Eous Improve	MENTS
VARIOUS 0-01476-1004	(ADD)	VARIOUS	D-1 GRVD INT PVMNT MRK 22-1 PAVEMENT MARKING	12	10-12-2022	5,800,895
				MISCELLANE	EOUS IMPROVE	MENTS
VARIOUS 0-01476-1005	(ADD)	СООК	D1 APP PAINT PVT MKG 23-27 PAVEMENT MARKING		07-11-2023	2,944,000
				MISCELLANE	EOUS IMPROVE	MENTS
VARIOUS 0-01476-1007	(ADD)	LAKE WILL	D1 APP PAINT PVT MKG 23-28 PAVEMENT MARKING		07-11-2023	1,816,500
				MISCELLANE	Eous Improve	MENTS
VARIOUS 0-01826-1001	(ADD)	DUPAGE	D-1 REFLECTOR REPL 23-04 RAISED PAVEMENT MARKERS		07-27-2022	1,443,259
				MISCELLANE	EOUS IMPROVE	MENTS
VARIOUS 0-01826-1002	(ADD)	WILL	D-1 REFLECTOR REPL 23-14 RAISED PAVEMENT MARKERS		10-12-2022	1,669,973
				MISCELLANE	EOUS IMPROVE	MENTS

# ILLINOIS HIGHWAY PROGRAM ACCOMPLISHMENTS FY 2023 REBUILD ILLINOIS PROGRAM - STATE PROJECTS

Route / City		County	Description	TAMP Category	Award Date	Award Cost
VARIOUS 0-01826-1003			D-1 REFLECTOR REPL 23-15 RAISED PAVEMENT MARKERS		10-12-2022	502,490
				MISCELLANE	OUS IMPROVE	MENTS
VARIOUS 0-01826-1005	(ADD)	LAKE	D1 REFLECTOR REPL 24-08 RAISED PAVEMENT MARKERS		07-11-2023	1,279,775
0-01020-1000				MISCELLANE	OUS IMPROVE	MENTS
VARIOUS	US (ADD) MCHENRY D1 REFLECTOR REPL 24-09			07-11-2023	510,312	
0-01826-1006			RAISED PAVEMENT MARKERS	MISCELLANEOUS IMPROVEMENTS		
VARIOUS ALSIP PALOS PARK	(ADD)	COOK	VARIOUS BRIDGES IN DISTRIC BRIDGE PAINTING	IONE	03-29-2023	883,300
0-01376-1000				PRESERVATIO	ON - BRIDGES	
VARIOUS	(חחג)	LAKE	VARIOUS BRIDGES IN DISTRIC		07-11-2023	598,044
WADSWORTH WAUKEGAN	(100)		BRIDGE PAINTING	I ONE	07 11 2020	000,044
NORTH CHICAGO 0-01376-1007				PRESERVATIO	ON - BRIDGES	
						1
VARIOUS ALSIP PALOS PARK	(ADD)	COOK	VARIOUS BRIDGES IN DISTRIC RR FLAGGER	T ONE	03-02-2023	65,736
1-81161-0000				PRESERVATIO	ON - BRIDGES	
						4
VARIOUS 0-02177-1006	(ADD)	DISTRICT-WIDE	VARIOUS LOCATIONS (DEAD TR TREE REMOVAL		02-08-2023 OUS IMPROVE	550,775 MENTS
VARIOUS 0-01873-1000	(ADD)	DISTRICT-WIDE	MAINTENANCE OF HIGH TENSI CABLE BARRIER	ON MEDIAN	10-12-2022	187,000
			MEDIAN CABLE	MISCELLANE	OUS IMPROVE	MENTS
VARIOUS	(מחט)	DISTRICT-WIDE	MAINTENANCE OF HIGH TENSI		10-12-2022	419,809
0-02177-1005	(ADD)		CABLE BARRIER MEDIAN CABLE			
				MISCELLANE	OUS IMPROVE	MENTS

# ILLINOIS HIGHWAY PROGRAM ACCOMPLISHMENTS FY 2023 REBUILD ILLINOIS PROGRAM - STATE PROJECTS

Route / City		County	Description	TAMP Category	Award Date	Award Cost
VARIOUS 0-02177-1010	(ADD)	DISTRICT-WIDE	VARIOUS SIGN INSTALLATION 8 SIGN MAINTENANCE SIGNING (NEW)	REPAIR	02-08-2023	374,700
				MISCELLANE	OUS IMPROVE	MENTS
VARIOUS 0-01495-1000	(ADD)	СООК	TRAFFIC SIGNAL MAST ARM RE TRAF SIGNAL MODERNIZATION		05-19-2023	1,124,923
				MISCELLANEOUS IMPROVEMENTS		
VARIOUS 0-00751-1002	(ADD)	DISTRICT-WIDE	VARIOUS SOUTHERN WEIGH S <sup></sup> (MOWING) LANDSCAPING	TATIONS	04-18-2023	21,780
				MISCELLANE	OUS IMPROVE	MENTS
VARIOUS 0-00751-1003	(ADD)	DISTRICT-WIDE	VARIOUS NORTHERN WEIGH S <sup>-</sup> (MOWING) LANDSCAPING	TATIONS	04-18-2023	27,000
				MISCELLANE	OUS IMPROVE	MENTS
VARIOUS 1-79049-0435		DISTRICT-WIDE	BUREAU OF MATERIALS - VARIO ASSURANCE TESTING CE QA/MATERIALS TESTING	OUS QUALITY	01-31-2023	250,000
				MISCELLANE	OUS IMPROVE	MENTS
VARIOUS 1-79049-1830		DISTRICT-WIDE	BUREAU OF MATERIALS - VARIO ASSURANCE TESTING CE QA/MATERIALS TESTING	OUS QUALITY	08-16-2022	1,000,000
				MISCELLANE	OUS IMPROVE	MENTS
VARIOUS 1-79049-2111		DISTRICT-WIDE	BUREAU OF MATERIALS - VARIO ASSURANCE TESTING CE QA/MATERIALS TESTING	OUS QUALITY	08-16-2022	500,000
				MISCELLANE	OUS IMPROVE	MENTS
VARIOUS 1-79049-1910		DISTRICT-WIDE	BUREAU OF MATERIALS - VARIO ASSURANCE TESTING CONSTRUCTION ENGINEERING		08-16-2022	750,000
					OUS IMPROVE	MENTS
VARIOUS 1-79049-0430		DISTRICT-WIDE	BUREAU OF MATERIALS - VARIO MATERIALS DOCUMENTATION CE QA/MATERIALS TESTING	DUS	10-06-2022	500,000
				MISCELLANE	OUS IMPROVE	MENTS

# ILLINOIS HIGHWAY PROGRAM ACCOMPLISHMENTS FY 2023 REBUILD ILLINOIS PROGRAM - STATE PROJECTS

Route / City		County	Description	TAMP Category	Award Date	Award Cost
VARIOUS 1-79099-0215		DISTRICT-WIDE	BUREAU OF CONSTRUCTION - CONSTRUCTION ENGINEERING DOCUMENTATION CONSTRUCTION ENGINEERING	i	03-17-2023	749,941
				MISCELLANE	EOUS IMPROVEN	MENTS
VARIOUS 1-79099-0230		DISTRICT-WIDE	BUREAU OF CONSTRUCTION - CONSTRUCTION ENGINEERING CONSTRUCTION ENGINEERING	i	04-06-2023	750,000
				MISCELLANE	EOUS IMPROVEN	MENTS
VARIOUS 1-79099-0240		DISTRICT-WIDE	STRICT-WIDE BUREAU OF CONSTRUCTION - CONSTRUCTION ENGINEERING CONSTRUCTION ENGINEERING		04-14-2023	250,000
				-	EOUS IMPROVEN	MENTS
VARIOUS 1-79099-0260		DISTRICT-WIDE	CONSTRUCTION ENGINEERING CONSTRUCTION ENGINEERING	i	03-17-2023	500,000
				MISCELLANE	EOUS IMPROVEN	MENTS
VARIOUS 1-79099-2325		DISTRICT-WIDE	BUREAU OF CONSTRUCTION - CONSTRUCTION ENGINEERING CONSTRUCTION ENGINEERING	i	08-05-2022	977,624
				MISCELLANE	EOUS IMPROVEN	MENTS
VARIOUS 1-79099-2415		DISTRICT-WIDE	BUREAU OF CONSTRUCTION - CONSTRUCTION ENGINEERING CONSTRUCTION ENGINEERING	i	08-16-2022	500,874
				MISCELLANE	EOUS IMPROVEN	MENTS
VARIOUS 1-79099-2520		DISTRICT-WIDE	BUREAU OF CONSTRUCTION - CONSTRUCTION ENGINEERING CONSTRUCTION ENGINEERING	i	07-29-2022	875,001
					EOUS IMPROVEN	MENTS
VARIOUS JOLIET 1-77596-0292	(ADD)	WILL	MOVABLE BRIDGES IN JOLIET A CONSTRUCTION ENGINEERING		03-16-2023	300,000
1-11000-0202				MISCELLANE	EOUS IMPROVEN	MENTS
VARIOUS 1-79099-0233		DISTRICT-WIDE	BUREAU OF CONSTRUCTION - CONSTRUCTION ENGINEERING INSPECTIONS	i	11-16-2022	500,000
			CONSTRUCTION ENGINEERING		EOUS IMPROVEN	MENTS

# ILLINOIS HIGHWAY PROGRAM ACCOMPLISHMENTS FY 2023 REBUILD ILLINOIS PROGRAM - STATE PROJECTS

Route / City		County	Description	TAMP Category	Award Date	Awarc Cost
VARIOUS (A 1-79099-2005	(ADD)	DISTRICT-WIDE	BUREAU OF CONSTRUCTION - CONSTRUCTION ENGINEERING CONSTRUCTION ENGINEERING		01-18-2023	404,18 <sup>-</sup>
				[	OUS IMPROVE	MENTS
VARIOUS 1-79099-2530	(C/O)	DISTRICT-WIDE	BUREAU OF CONSTRUCTION - V CONSTRUCTION ENGINEERING PAINTING CONSTRUCTION ENGINEERING	BRIDGE	10-19-2022 OUS IMPROVE	749,918 MENTS
VARIOUS 1-79099-0270		DISTRICT-WIDE	BUREAU OF CONSTRUCTION - CONSTRUCTION ENGINEERING CONSTRUCTION ENGINEERING	- PCM	09-15-2022	250,000
				MISCELLANE	OUS IMPROVE	MENTS
VARIOUS 1-79050-0320		DISTRICT-WIDE	BUREAU OF MAINTENANCE - VA BRIDGE INSPECTIONS P.E. (PHASE II)	ARIOUS	08-16-2022	400,000
			г. <b>с.</b> (гназен)	MISCELLANEOUS IMPROVEMENTS		
VARIOUS 1-79050-4030		DISTRICT-WIDE	BUREAU OF MAINTENANCE - VA CONTRACT MAINTENANCE CE CONSTRUCTION ENGINEERING		08-16-2022	1,750,000
			CONSTRUCTION ENGINEERING	MISCELLANEOUS IMPROVEMENTS		
VARIOUS 1-79050-4130		DISTRICT-WIDE	BUREAU OF MAINTENANCE - VA LANDSCAPE ARCHITECTURAL S ROADSIDE P.E. (PHASE I) P.E. (PHASE II)		08-16-2022	1,250,000
			CONSTRUCTION ENGINEERING		OUS IMPROVE	MENTS
VARIOUS (C/C 1-81147-0000	(C/O)	DISTRICT-WIDE	VARIOUS LOCATIONS (FENCE R FENCING	EPAIR)	07-28-2022	841,454
				MISCELLANE	OUS IMPROVE	MENTS
VARIOUS 1-79046-8120		DISTRICT-WIDE	BUREAU OF PROGRAMMING - V DRAINAGE STUDIES & HYDRAU - PROJECT MANAGEMENT P.E. (PHASE I) P.E. PROJECT MANAGERS		11-16-2022	800,000
				MISCELLANE	OUS IMPROVE	MENTS
VARIOUS	(ADD)	DISTRICT-WIDE	VARIOUS LOCATIONS - GUARDF	RAIL REPAIRS	12-19-2022	2,195,262
0-02177-1007			GUARDRAIL		OUS IMPROVE	

# ILLINOIS HIGHWAY PROGRAM ACCOMPLISHMENTS FY 2023 REBUILD ILLINOIS PROGRAM - STATE PROJECTS

DISTRICT-WIDE				
	BUREAU OF PROGRAMMING - ROADWAY INVENTORY, FUNCT CLASSIFICATION, STRUCTURE PAVEMENT PRESERVATION P.E. (PHASE I)	IONAL	08-16-2022	1,000,000
		MISCELLANE	OUS IMPROVE	MENTS
DISTRICT-WIDE	COUNTS/CRASH ANALYSIS	TRAFFIC	01-31-2023	1,000,000
		MISCELLANE	OUS IMPROVE	MENTS
DISTRICT-WIDE	STUDIES/ IN-HOUSE UNIT /PRC MANAGEMENT P.E. (PHASE I)		08-16-2022	500,000
	P.E. PROJECT MANAGERS	MISCELLANE	EOUS IMPROVE	MENTS
DISTRICT-WIDE	STUDIES/ IN-HOUSE UNIT /PRC MANAGEMENT P.E. (PHASE I)		08-16-2022	500,000
		MISCELLANEOUS IMPROVEMEN		MENTS
DISTRICT-WIDE	STUDIES/ IN-HOUSE UNIT /PRO MANAGEMENT		09-30-2022	500,000
		MISCELLANE	EOUS IMPROVE	MENTS
DISTRICT-WIDE	STUDIES/ IN-HOUSE UNIT /PRC MANAGEMENT		04-14-2023	500,000
	P.E. (PHASE I)	MISCELLANE	OUS IMPROVE	MENTS
DISTRICT-WIDE			09-15-2022	1,000,000
	P.E. (PHASE I)	MISCELLANE	EOUS IMPROVE	MENTS
DISTRICT-WIDE	STUDIES - CONSULTANT STUD PROGRAM MANAGEMENT		01-18-2023	500,000
	P.E. (PHASE I)	MISCELLANE	OUS IMPROVE	MENTS
	DISTRICT-WIDE DISTRICT-WIDE DISTRICT-WIDE DISTRICT-WIDE	P.E. (PHASE I)DISTRICT-WIDEBUREAU OF PROGRAMMING - COUNTS/CRASH ANALYSIS P.E. (PHASE I)DISTRICT-WIDEBUREAU OF PROGRAMMING - STUDIES/ IN-HOUSE UNIT /PRO MANAGEMENT P.E. (PHASE I) P.E. PROJECT MANAGERSDISTRICT-WIDEBUREAU OF PROGRAMMING - STUDIES/ IN-HOUSE UNIT /PRO MANAGEMENT P.E. (PHASE I) P.E. PROJECT MANAGERSDISTRICT-WIDEBUREAU OF PROGRAMMING - STUDIES/ IN-HOUSE UNIT /PRO MANAGEMENT P.E. (PHASE I)DISTRICT-WIDEBUREAU OF PROGRAMMING - STUDIES/ IN-HOUSE UNIT /PRO MANAGEMENT P.E. (PHASE I)DISTRICT-WIDEBUREAU OF PROGRAMMING - STUDIES/ IN-HOUSE UNIT /PRO MANAGEMENT P.E. (PHASE I)DISTRICT-WIDEBUREAU OF PROGRAMMING - STUDIES / IN-HOUSE UNIT /PRO MANAGEMENT P.E. (PHASE I)DISTRICT-WIDEBUREAU OF PROGRAMMING - STUDIES - CONSULTANT STUD PROGRAM MANAGEMENT P.E. (PHASE I)DISTRICT-WIDEBUREAU OF PROGRAMMING - STUDIES - CONSULTANT STUD PROGRAM MANAGEMENT P.E. (PHASE I)DISTRICT-WIDEBUREAU OF PROGRAMMING - STUDIES - CONSULTANT STUDDISTRICT-WIDEBUREAU OF PROGRAMMING - STUDIES - CONSULTANT STUD	P.E. (PHASE I) MISCELLANE DISTRICT-WIDE BUREAU OF PROGRAMMING - TRAFFIC COUNTS/CRASH ANALYSIS P.E. (PHASE I) MISCELLANE DISTRICT-WIDE BUREAU OF PROGRAMMING - PROJECT STUDIES/ IN-HOUSE UNIT /PROGRAM MANAGEMENT P.E. (PHASE I) P.E. PROJECT MANAGERS MISCELLANE DISTRICT-WIDE BUREAU OF PROGRAMMING - PROJECT STUDIES/ IN-HOUSE UNIT /PROGRAM MANAGEMENT P.E. (PHASE I) P.E. (PHASE I) DISTRICT-WIDE BUREAU OF PROGRAMMING - PROJECT STUDIES/ IN-HOUSE UNIT /PROGRAM MANAGEMENT P.E. (PHASE I) MISCELLANE DISTRICT-WIDE BUREAU OF PROGRAMMING - PROJECT STUDIES/ IN-HOUSE UNIT /PROGRAM MANAGEMENT P.E. (PHASE I) MISCELLANE DISTRICT-WIDE BUREAU OF PROGRAMMING - PROJECT STUDIES/ IN-HOUSE UNIT /PROGRAM MANAGEMENT P.E. (PHASE I) MISCELLANE DISTRICT-WIDE BUREAU OF PROGRAMMING - PROJECT STUDIES - CONSULTANT STUDIES UNIT/ PROGRAM MANAGEMENT P.E. (PHASE I) MISCELLANE DISTRICT-WIDE BUREAU OF PROGRAMMING - PROJECT STUDIES - CONSULTANT STUDIES UNIT/ PROGRAM MANAGEMENT P.E. (PHASE I) MISCELLANE DISTRICT-WIDE BUREAU OF PROGRAMMING - PROJECT STUDIES - CONSULTANT STUDIES UNIT/ PROGRAM MANAGEMENT P.E. (PHASE I) MISCELLANE DISTRICT-WIDE BUREAU OF PROGRAMMING - PROJECT STUDIES - CONSULTANT STUDIES UNIT/ PROGRAM MANAGEMENT P.E. (PHASE I) MISCELLANE DISTRICT-WIDE BUREAU OF PROGRAMMING - PROJECT STUDIES - CONSULTANT STUDIES UNIT/ PROGRAM MANAGEMENT P.E. (PHASE I) MISCELLANE DISTRICT-WIDE BUREAU OF PROGRAMMING - PROJECT STUDIES - CONSULTANT STUDIES UNIT/ PROGRAM MANAGEMENT P.E. (PHASE I) MISCELLANE DISTRICT-WIDE BUREAU OF PROGRAMMING - PROJECT STUDIES - CONSULTANT STUDIES UNIT/ PROGRAM MANAGEMENT P.E. (PHASE I) MISCELLANE DISTRICT-WIDE BUREAU OF PROGRAMMING - PROJECT STUDIES - CONSULTANT STUDIES UNIT/ PROGRAM MANAGEMENT P.E. (PHASE I) MISCELLANE DISTRICT-WIDE BUREAU OF PROGRAMMING - PROJECT STUDIES - CONSULTANT STUDIES UNIT/ PROGRAM MANAGEMENT P.E. (PHASE I)	P.E. (PHASE I)       MISCELLANEOUS IMPROVE         DISTRICT-WIDE       BUREAU OF PROGRAMMING - TRAFFIC       01-31-2023         COUNTS/CRASH ANALYSIS       P.E. (PHASE I)       MISCELLANEOUS IMPROVE         DISTRICT-WIDE       BUREAU OF PROGRAMMING - PROJECT       08-16-2022         DISTRICT-WIDE       BUREAU OF PROGRAMMING - PROJECT       09-30-2022         DISTRICT-WIDE       BUREAU OF PROGRAMMING - PROJECT       04-14-2023         STUDIES/ IN-HOUSE UNIT / PROGRAM       MISCELLANEOUS IMPROVE         DISTRICT-WIDE       BUREAU OF PROGRAMMING - PROJECT       09-15-2022         DISTRICT-WIDE       BUREAU OF PROGRAMMING - PROJECT       09-15-2022         DISTRICT-WIDE       BUREAU OF PROGRAMMING - PROJECT       09-15-2022         DISTRICT

## ILLINOIS HIGHWAY PROGRAM ACCOMPLISHMENTS FY 2023 REBUILD ILLINOIS PROGRAM - STATE PROJECTS

Route / City	County	Description	TAMP Category	Award Date	Award Cost		
VARIOUS 1-79046-1840	DISTRICT-WIDE	BUREAU OF PROGRAMMING - STUDIES - CONSULTANT STUD UNIT/PROGRAM MANAGEMEN' P.E. (PHASE I) P.E. PROJECT MANAGERS	IES	08-16-2022	500,000		
		F.E. FROJECT WANAGERS	MISCELLANE	EOUS IMPROVEI	MENTS		
VARIOUS 1-79046-2830	DISTRICT-WIDE	BUREAU OF PROGRAMMING - STUDIES - CONSULTANT STUD UNIT/PROGRAM MANAGEMEN <sup>-</sup> P.E. (PHASE I) P.E. PROJECT MANAGERS	IES	08-16-2022	500,000		
			MISCELLANE	MISCELLANEOUS IMPROVEMENTS			
VARIOUS 1-79046-5010				08-16-2022	500,000		
			MISCELLANE	EOUS IMPROVEI	MENTS		
VARIOUS 1-79046-5110	DISTRICT-WIDE	BUREAU OF PROGRAMMING - ENVIRONMENTAL STUDIES PR MANAGEMENT P.E. (PHASE I)		08-16-2022	500,000		
		P.E. PROJECT MANAGERS	MISCELLANEOUS IMPROVEMENTS				
VARIOUS 1-79046-5920	DISTRICT-WIDE	BUREAU OF PROGRAMMING - ENVIRONMENTAL STUDIES PR MANAGEMENT P.E. (PHASE I)		08-16-2022	500,000		
		P.E. PROJECT MANAGERS	MISCELLANE	EOUS IMPROVEI	MENTS		
VARIOUS 1-80752-1200	DISTRICT-WIDE	VARIOUS LOCATIONS - USACO REVIEW SERVICES MISCELLANEOUS	E PERMIT	10-27-2022	100,000		
			MISCELLANE	EOUS IMPROVEI	MENTS		
VARIOUS 1-79046-5720	DISTRICT-WIDE	BUREAU OF PROGRAMMING - GEOMETRIC PROGRAM MNGT P.E. (PHASE I) P.E. PROJECT MANAGERS	VARIOUS	08-16-2022	500,000		
		F.E. PRUJEUT MANAGERS	MISCELLANE	EOUS IMPROVEI	MENTS		

## ILLINOIS HIGHWAY PROGRAM ACCOMPLISHMENTS FY 2023 REBUILD ILLINOIS PROGRAM - STATE PROJECTS

Route / City		County	Description	TAMP Category	Award Date	Award Cost
VARIOUS 1-79046-5730		DISTRICT-WIDE	BUREAU OF PROGRAMMING - GEOMETRIC PROGRAM MNGT P.E. (PHASE I) P.E. PROJECT MANAGERS	VARIOUS	06-08-2023	500,000
				MISCELLANEO	OUS IMPROVE	MENTS
VARIOUS 1-77900-3410		DISTRICT-WIDE	BUREAU OF PROGRAMMING - P.E. SURVEYS (PHASE I)	SURVEY	12-27-2022	500,000
				MISCELLANE	OUS IMPROVE	MENTS
VARIOUS 1-77900-3515	DISTRICT-WIDE BUREAU OF PROGRAMMING - P.E. SURVEYS (PHASE I)		SURVEY	08-16-2022	300,000	
				MISCELLANEO	OUS IMPROVE	MENTS
VARIOUS 1-79043-0315		DISTRICT-WIDE	BUREAU OF TRAFFIC - TRAFFI P.E. (PHASE I)	C STUDIES	02-09-2023	400,000
				MISCELLANEOUS IMPROVEMENTS		
VARIOUS 1-79043-4210		DISTRICT-WIDE	BUREAU OF TRAFFIC - TRAFFI P.E. (PHASE I)	C STUDIES	08-16-2022	400,000
				MISCELLANE	OUS IMPROVE	MENTS
VARIOUS 1-79043-0015		DISTRICT-WIDE	BUREAU OF TRAFFIC - SCAT T P.E. (PHASE II)	MING	06-08-2023	400,000
			( ,	MISCELLANE	OUS IMPROVE	MENTS
VARIOUS 1-79043-2310		DISTRICT-WIDE	BUREAU OF TRAFFIC - SCAT M P.E. (PHASE II)	ONITORING	09-30-2022	800,000
				MISCELLANEOUS IMPROVEMENTS		
VARIOUS 0-02177-1009	(ADD)	COOK WILL	VARIOUS LOCATIONS - EXPRE (MOWING)	SSWAY SOUTH	02-08-2023	524,210
		VARIOUS	LANDSCAPING	MISCELLANE	OUS IMPROVE	MENTS
VARIOUS 1-79043-0420		DISTRICT-WIDE	BUREAU OF TRAFFIC - TRAFFI MANAGEMENT	C PROGRAM	10-13-2022	2,249,000
			P.E. (PHASE II)	MISCELLANEO	OUS IMPROVE	MENTS
VARIOUS 1-79044-0205		DISTRICT-WIDE	BUREAU OF TRAFFIC - SIGNAI P.E. (PHASE II)	DESIGN	08-16-2022	400,000
i 'i 00 <del>14</del> -0200				MISCELLANEO	OUS IMPROVE	MENTS

#### ILLINOIS HIGHWAY PROGRAM ACCOMPLISHMENTS FY 2023 REBUILD ILLINOIS PROGRAM - STATE PROJECTS

#### TAMP Award Award Route / City County Description Category Date Cost **BUREAU OF TRAFFIC - SIGNAL DESIGN** VARIOUS DISTRICT-WIDE 08-18-2022 400,000 1-79044-0225 P.E. (PHASE II) MISCELLANEOUS IMPROVEMENTS VARIOUS DISTRICT-WIDE **BUREAU OF TRAFFIC - SIGNAL DESIGN** 10-28-2022 800,000 1-79044-0235 P.E. (PHASE II) MISCELLANEOUS IMPROVEMENTS VARIOUS DISTRICT-WIDE BUREAU OF TRAFFIC/ELECTRICAL - VARIOUS 08-16-2022 600,000 1-79045-1210 ITS P.E. (PHASE II) MISCELLANEOUS IMPROVEMENTS VARIOUS DISTRICT-WIDE **BUREAU OF TRAFFIC - OPERATIONS** 08-25-2022 1.000.000 PAVEMENT MARKING OTHER TRAFFIC 1-79043-4510 CONTROL CONSTRUCTION ENGINEERING MISCELLANEOUS IMPROVEMENTS VARIOUS COOK **CENTRAL TRAFFIC MANAGEMENT SYSTEM -**10-12-2022 1,490,238 CONTRACT #1 1-80252-0000 MISCELLANEOUS MISCELLANEOUS IMPROVEMENTS VARIOUS CENTRAL TRAFFIC MANAGEMENT SYSTEM -COOK 02-08-2023 3,452,216 1-80252-1000 CONTRACT #2 MISCELLANEOUS MISCELLANEOUS IMPROVEMENTS VARIOUS COOK CENTRAL TRAFFIC MANAGEMENT SYSTEM -07-11-2023 3,706,914 CONTRACT #3 1-80252-2000 DUPAGE MISCELLANEOUS MISCELLANEOUS IMPROVEMENTS VARIOUS DISTRICT-WIDE **BUREAU OF DESIGN - VARIOUS PLAN** 08-16-2022 750,000 **PREPARATION - STRUCTURES** 1-79042-0090 P.E. (PHASE II) MISCELLANEOUS IMPROVEMENTS VARIOUS DISTRICT-WIDE **BUREAU OF DESIGN - VARIOUS PLAN** 08-16-2022 1,000,000 1-79042-0125 **PREPARATION - STRUCTURES** P.E. (PHASE II) MISCELLANEOUS IMPROVEMENTS

## ILLINOIS HIGHWAY PROGRAM ACCOMPLISHMENTS FY 2023 REBUILD ILLINOIS PROGRAM - STATE PROJECTS

Route / City		County	Description	TAMP Category	Award Date	Award Cost
VARIOUS 1-79042-0140		DISTRICT-WIDE	BUREAU OF DESIGN - VARIOUS PREPARATION - STRUCTURES P.E. (PHASE II)	9 PLAN	08-16-2022	500,000
				MISCELLANE	OUS IMPROVE	MENTS
VARIOUS 1-79042-0040		DISTRICT-WIDE	BUREAU OF DESIGN - VARIOUS PREPARATION - ROADWAYS P.E. (PHASE II)	PLAN	12-29-2022	1,000,000
				MISCELLANE	OUS IMPROVE	MENTS
VARIOUS 1-79042-0450		DISTRICT-WIDE	BUREAU OF DESIGN - VARIOUS PREPARATION - ROADWAYS P.E. (PHASE II)	PLAN	06-20-2023	250,000
				MISCELLANE	OUS IMPROVE	MENTS
VARIOUS 1-79042-1510			ROADWAY	08-16-2022	1,000,000	
					OUS IMPROVE	MENTS
VARIOUS 1-79042-0530		DISTRICT-WIDE	BUREAU OF DESIGN - VARIOUS WASTE ASSESSMENT P.E. (PHASE II)	HAZARDOUS	09-16-2022	2,000,000
			, , , , , , , , , , , , , , , , , , ,	MISCELLANE	OUS IMPROVE	MENTS
VARIOUS 1-79042-2820		DISTRICT-WIDE	BUREAU OF DESIGN - VARIOUS WASTE ASSESSMENT P.E. (PHASE II)	HAZARDOUS	08-16-2022	2,000,000
				MISCELLANE	OUS IMPROVE	MENTS
VARIOUS 1-79042-3930		DISTRICT-WIDE	BUREAU OF DESIGN - VARIOUS WASTE ASSESSMENT P.E. (PHASE II)	HAZARDOUS	08-16-2022	1,000,000
				MISCELLANE	OUS IMPROVE	MENTS
VARIOUS 1-79042-1020	(C/O)	DISTRICT-WIDE	BUREAU OF DESIGN - VARIOUS WASTE ASSESSMENT P.E. (PHASE II)	HAZARDOUS	05-23-2023	500,000
				MISCELLANE	OUS IMPROVE	MENTS
VARIOUS 1-79042-0250		DISTRICT-WIDE	BUREAU OF DESIGN - VARIOUS SUBSURFACE UTILITY ENGINEE P.E. (PHASE II)		04-06-2023	1,000,000
				MISCELLANE	OUS IMPROVE	MENTS

## ILLINOIS HIGHWAY PROGRAM ACCOMPLISHMENTS FY 2023 REBUILD ILLINOIS PROGRAM - STATE PROJECTS

Route / City		County	Description	TAMP Category	Award Date	Award Cost	
VARIOUS 1-79042-0940		DISTRICT-WIDE	BUREAU OF DESIGN - VARIOUS SUBSURFACE UTILITY ENGINE P.E. (PHASE II)		08-16-2022	1,000,000	
				MISCELLANE	EOUS IMPROVE	MENTS	
VARIOUS 1-79042-4203		DISTRICT-WIDE	BUREAU OF DESIGN - VARIOUS SUBSURFACE UTILITY ENGINE P.E. (PHASE II)		07-29-2022	1,500,000	
				MISCELLANE	EOUS IMPROVE	MENTS	
VARIOUS 1-79042-4330		DISTRICT-WIDE	BUREAU OF DESIGN - VARIOUS SUBSURFACE UTILITY ENGINE P.E. (PHASE II)		08-16-2022	1,000,000	
			F.L. (FHAGE II)	MISCELLANE	EOUS IMPROVE	MENTS	
VARIOUS 1-79042-4720	DISTRICT-WIDE BUREAU OF DESIGN - VARIOUS SUBSURFACE UTILITY ENGINEI P.E. (PHASE II)		-	07-29-2022	1,000,000		
				MISCELLANE	Eous Improve	MENTS	
VARIOUS 1-79042-4205	(C/O)	DISTRICT-WIDE	BUREAU OF DESIGN - VARIOUS P.E. (PHASE II)	SUE	07-29-2022	1,500,000	
				MISCELLANE	EOUS IMPROVE	MENTS	
VARIOUS 1-79042-4710	(C/O)	DISTRICT-WIDE	BUREAU OF DESIGN - VARIOUS P.E. (PHASE II)	SUE	07-29-2022	2,000,000	
				MISCELLANE	EOUS IMPROVE	MENTS	
VARIOUS 1-79042-0430		DISTRICT-WIDE	BUREAU OF DESIGN - VARIOUS SUPPORT P.E. (PHASE II)	S PROJECT	08-16-2022	1,000,000	
			F.L. (FHAGE II)	MISCELLANEOUS IMPROVEMENTS			
VARIOUS 1-79047-0220		DISTRICT-WIDE	BUREAU OF LAND ACQUISITIOI PE ROW (LAND SURVEYING) P.E. (ROW)	N - VARIOUS	08-16-2022	300,000	
			1.L. (NOW)	MISCELLANE	EOUS IMPROVE	MENTS	
VARIOUS 1-79047-0235		DISTRICT-WIDE	BUREAU OF LAND ACQUISITIOI PE ROW (LAND SURVEYING) P.E. (ROW)	N - VARIOUS	08-16-2022	300,000	
				MISCELLANE	MISCELLANEOUS IMPROVEMENTS		

## ILLINOIS HIGHWAY PROGRAM ACCOMPLISHMENTS FY 2023 REBUILD ILLINOIS PROGRAM - STATE PROJECTS

Route / City	County	Description	TAMP Category	Award Date	Award Cost	
VARIOUS 1-79047-0245	DISTRICT-WIDE	BUREAU OF LAND ACQUISITION PE ROW (LAND SURVEYING) P.E. (ROW)	I - VARIOUS	08-16-2022	400,000	
			MISCELLANE	EOUS IMPROVE	MENTS	
VARIOUS 1-79047-0250	DISTRICT-WIDE	BUREAU OF LAND ACQUISITION PE ROW (LAND SURVEYING) P.E. (ROW)	I - VARIOUS	07-29-2022	500,000	
		· · ·	MISCELLANE	EOUS IMPROVE	MENTS	
VARIOUS 1-79047-0310	DISTRICT-WIDE	BUREAU OF LAND ACQUISITION PE ROW (LAND SURVEYING) P.E. (ROW)	I - VARIOUS	10-06-2022	500,000	
			MISCELLANEOUS IMPROVEMENTS			
1-79047-0315 PE ROW (LAND SURVEY		BUREAU OF LAND ACQUISITION PE ROW (LAND SURVEYING) P.E. (ROW)	I - VARIOUS	10-27-2022	500,000	
			MISCELLANE	EOUS IMPROVE	MENTS	
VARIOUS 1-79047-0320	DISTRICT-WIDE	BUREAU OF LAND ACQUISITION PE ROW (LAND SURVEYING) P.E. (ROW)	I - VARIOUS	01-31-2023	500,000	
			MISCELLANE	EOUS IMPROVE	MENTS	
VARIOUS 1-79047-0325	DISTRICT-WIDE	BUREAU OF LAND ACQUISITION PE ROW (LAND SURVEYING) P.E. (ROW)	I - VARIOUS	04-06-2023	500,000	
		· · ·	MISCELLANE	EOUS IMPROVE	MENTS	
VARIOUS 1-79047-1015	DISTRICT-WIDE	BUREAU OF LAND ACQUISITION PE ROW (LAND SURVEYING) P.E. (ROW)	I - VARIOUS	08-16-2022	250,000	
		1.L. (NOW)	MISCELLANEOUS IMPROVEMENTS			
VARIOUS 1-79047-1040	DISTRICT-WIDE	BUREAU OF LAND ACQUISITION PE ROW (LAND SURVEYING)	I - VARIOUS	08-16-2022	250,000	
		P.E. (ROW)	MISCELLANE	EOUS IMPROVE	MENTS	
VARIOUS 1-80024-0410	DISTRICT-WIDE	LOCAL ROADS CONSULTANT P.E. PROJECT MANAGERS	MISCELLANE	08-16-2022 EOUS IMPROVE	1,750,000 MENTS	

## ILLINOIS HIGHWAY PROGRAM ACCOMPLISHMENTS FY 2023 REBUILD ILLINOIS PROGRAM - STATE PROJECTS

Route / City		County	Description	TAMP Category	Award Date	Award Cost
VARIOUS 1-79046-6425		DISTRICT-WIDE	BUREAU OF PROGRAMMING - R STREAM & NPDES/SURVEY P.E. (PHASE I)	OADWAY,	02-09-2023	400,000
			(	MISCELLANEC	DUS IMPROVEI	MENTS
VARIOUS 1-79043-3610	(C/O)	DISTRICT-WIDE	BUREAU OF TRAFFIC - VARIOUS PHASE II PROJECT MANAGEMEI P.E. (PHASE II)		06-13-2023	600,000
				MISCELLANEO	DUS IMPROVEI	MENTS
VARIOUS 1-74805-0780	(ADD)	DISTRICT-WIDE KANE LAKE COOK MCHENRY WILL	POST-LAND ACQUISITION ACTIV POST-ACQUISITION ACTIVITY	ΊΤΥ	07-31-2022	1,520,961
		VVILL		MISCELLANEO	DUS IMPROVEI	MENTS
WILLOW RD NORTHBROOK GLENVIEW 1-72414-1330		СООК	AT W FORK N BRANCH CHICAGO P.E. (PHASE II)	D RIVER	06-02-2023	249,000
1-72414-1000				RECONSTRUC	CTION - BRIDG	ES
WILLOW RD GLENVIEW NORTHBROOK 1-80861-0000		СООК	LANDWEHR RD TO 0.2 MI W OF I (WAUKEGAN RD) SMART OVERLAY ADA IMPROVEMENTS RR FLAGGER	ILL 43	03-29-2023	3,921,219
			MILES = 2.87	PRESERVATIO	DN - PAVEMEN	S
WILLOW RD GLENVIEW 1-78320-0450	(C/O)	СООК	AT PFINGSTEN RD LAND ACQ FINAL JUDGMENT		08-31-2022	5,092
1-70320-0430				MISCELLANEO	DUS IMPROVEI	MENTS
WILLOW RD GLENVIEW 1-77455-0044	(C/O)	СООК	OVER LEHIGH AVE / PATRIOT BL LAND ACQUISITION	VD & SOO RR	09-30-2022	90,181
				REHABILITATI	ON - BRIDGES	]
WILLOW SPRINGS RD WILLOW SPRINGS COUNTRYSIDE 1-79106-0000	(C/O)	СООК	N OF 55TH ST TO ILL 171 (ARCHI DESIGNED OVERLAY NEW SHOULDERS ADA IMPROVEMENTS MILLED RUMBLE STRIP	ER AVE)	09-09-2022	3,271,013
			MILES = 4.44	REHABILITATI	ON - PAVEMEN	TS

## ILLINOIS HIGHWAY PROGRAM ACCOMPLISHMENTS FY 2023 REBUILD ILLINOIS PROGRAM - STATE PROJECTS

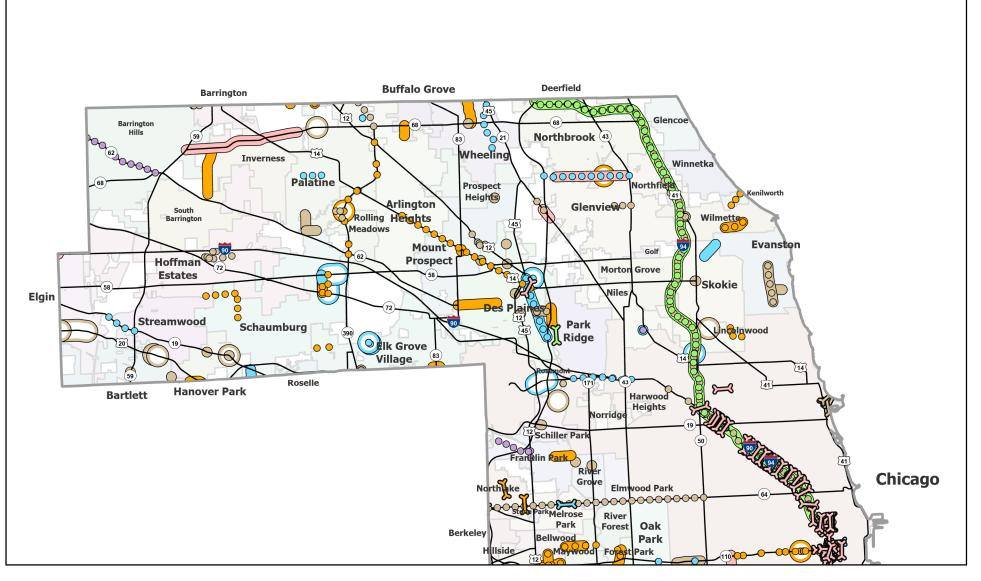
Route / City		County	Description	TAMP Category	Award Date	Award Cost
WOLF RD WHEELING 1-72413-0320	(C/O)	COOK	ILL 21 (MILWAUKEE AVE) TO N ( CONSTRUCTION ENGINEERING		12-08-2022	481,505
112110 0020				RECONSTRU	ICTION - PAVEN	<b>MENTS</b>
WOLF RD PROSPECT HEIGHTS 0-01332-1003	(ADD)	СООК	S OF CAMP MCDONALD RD RR CROSSING IMPROVEMENT		05-02-2023	90,000
				MISCELLANE	OUS IMPROVE	MENTS
WOLF RD NORTHLAKE 0-02177-1004	(ADD)	СООК	OVER ADDISON CREEK WING WALL REPAIR ADA IMPROVEMENTS		07-27-2022	306,804
				MAINTENANO	CE - BRIDGES	
WOLF RD ORLAND PARK 1-80180-0000		COOK WILL	US 6 (SOUTHWEST HWY) TO 18 DESIGNED OVERLAY ADA IMPROVEMENTS	37TH ST	09-09-2022	1,377,200
			MILES = 1.62	REHABILITAT	ION - PAVEMEN	NTS
WOLF RD ORLAND PARK 1-79412-0000		СООК	AT MARLEY CREEK 0.1 MI S OF (SOUTHWEST HWY) CULVERT REPAIR	JCT US 6	09-09-2022	672,759
				MAINTENANO	CE - BRIDGES	
WOOD ST DIXMOOR HARVEY BLUE ISLAND RIVERDALE	(C/O)	СООК	N OF LITTLE CALUMET RIVER 1 (159TH ST) ADDITIONAL LANES MILES = 3.70	TO S OF US 6	04-10-2023	32,327,081
1-90046-0100				INITIAL CONS	STRUCTION - P	AVEMENTS
			2014 CAPITAL PROGRAM			
WOOD ST DIXMOOR HARVEY BLUE ISLAND RIVERDALE 1-90046-1100	(C/O)	СООК	N OF LITTLE CALUMET RIVER T (159TH ST) RECONSTRUCTION WATER MAIN RETAINING WALL ADA IMPROVEMENTS MILES = 3.70	IO S OF US 6	04-10-2023	24,529,009
				RECONSTRU	ICTION - PAVEN	<b>MENTS</b>
			2014 CAPITAL PROGRAM			


## ILLINOIS HIGHWAY PROGRAM ACCOMPLISHMENTS FY 2023 REBUILD ILLINOIS PROGRAM - STATE PROJECTS

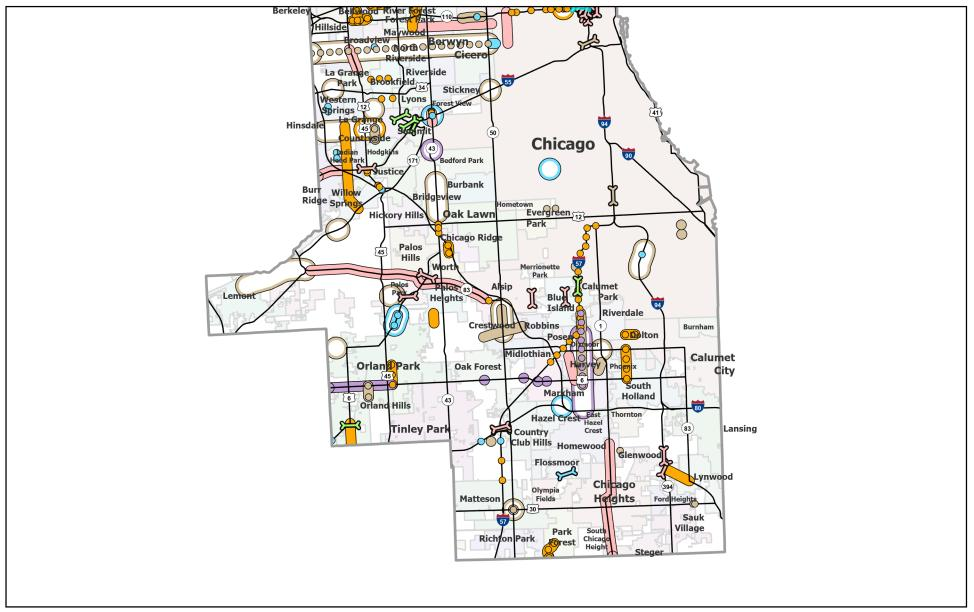
#### DISTRICT 1

Route / City		County	Description	TAMP Category	Award Date	Award Cost
WOOD ST DIXMOOR HARVEY BLUE ISLAND RIVERDALE 1-90046-1200	(ADD)	СООК	N OF LITTLE CALUMET RI (159TH ST) LIGHTING	IVER TO S OF US 6	04-10-2023	418,845
				MISCELLANE	OUS IMPROVE	MENTS
WOOD ST DIXMOOR HARVEY BLUE ISLAND RIVERDALE	(C/O)	СООК	N OF LITTLE CALUMET RI (159TH ST) - (AT CSX RR) RR ENGINEERING		07-08-2022	50,000
1-90046-5170				RECONSTRU	CTION - PAVEN	IENTS
WOOD ST MARKHAM HAZEL CREST DIXMOOR HARVEY	(C/O)	СООК	N OF LITTLE CALUMET RI (159TH STREET) LAND ACQUISITION	IVER TO S OF US 6	07-31-2022	1,037,887
1-90046-0182				INITIAL CONS	STRUCTION - PA	AVEMENTS
WOOD ST MARKHAM HAZEL CREST DIXMOOR HARVEY	(C/O)	СООК	N OF LITTLE CALUMET RI (159TH STREET) LAND ACQUISITION	IVER TO S OF US 6	07-31-2022	309,134
1-90046-1182				INITIAL CONS	STRUCTION - P	AVEMENTS
WOOD ST DIXMOOR HARVEY BLUE ISLAND RIVERDALE	(ADD)	СООК	N OF LITTLE CALUMET RI (159TH ST) CONSTRUCTION ENGINE		11-04-2022	49,999
1-90046-0113				INITIAL CONS	STRUCTION - P	AVEMENTS

INTIAL CONSTRUCTION - LAVEMEN







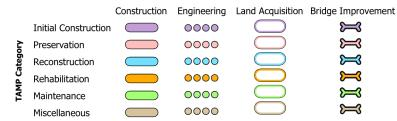


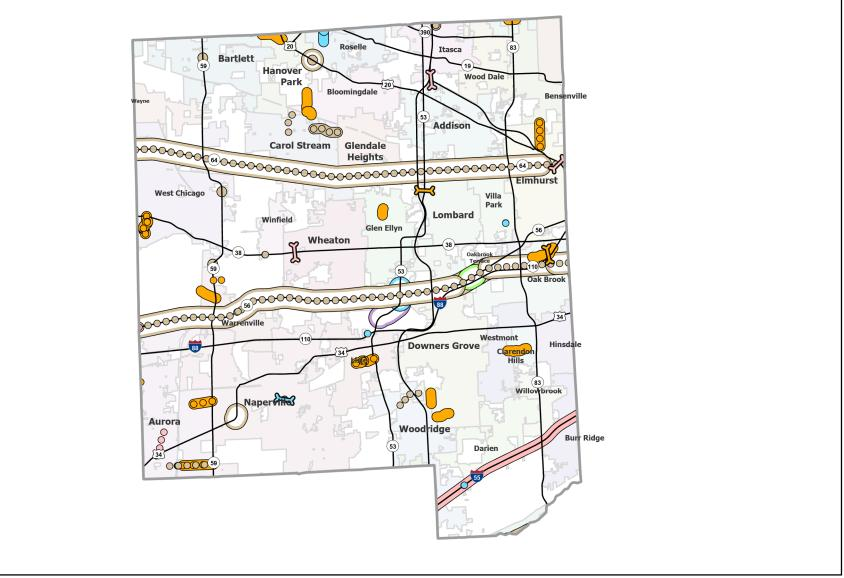


#### FOR THE RECORD FY 2023

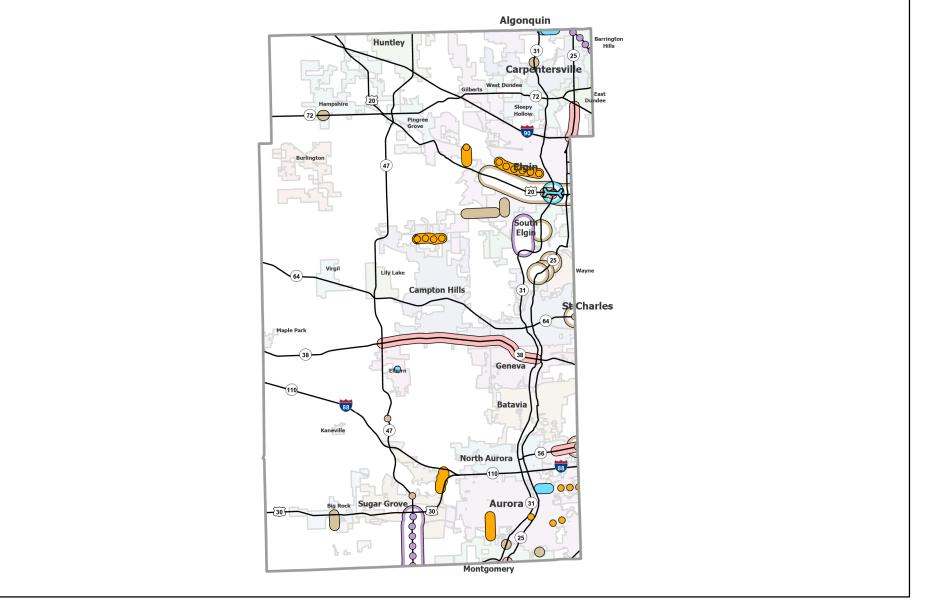
DISTRICT 1 COOK COUNTY - LOOP


Region 1 Engineer, Jose Rios 201 West Center Court Schaumburg, Illinois 60196-1096

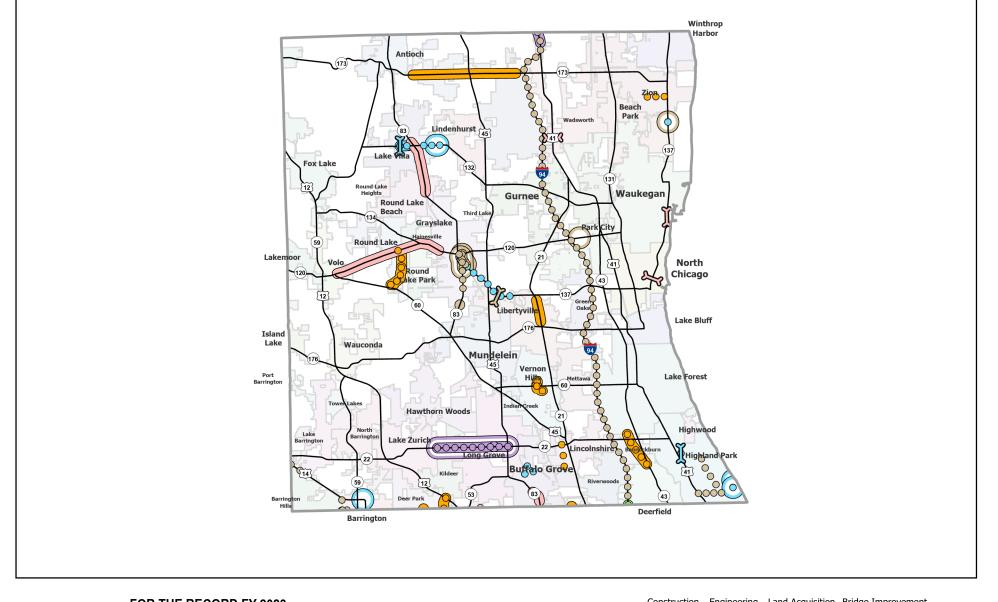





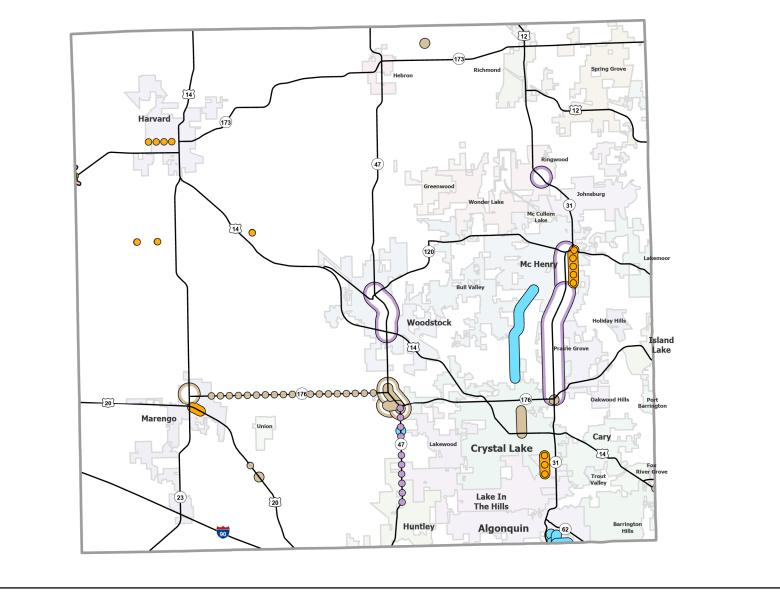










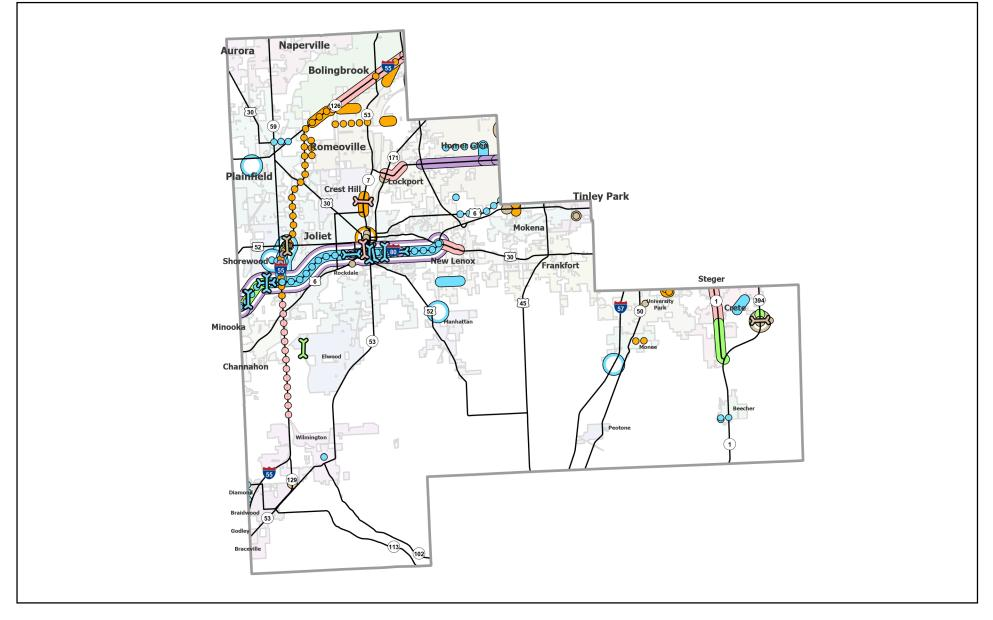






Construction Engineering Land Acquisition Bridge Improvement

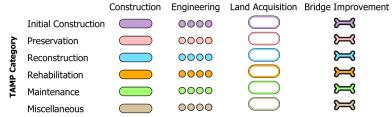




#### FOR THE RECORD FY 2023

DISTRICT 1 WILL COUNTY Region 1 Engineer, Jose Rios

Region 1 Engineer, Jose Rios 201 West Center Court Schaumburg, Illinois 60196-1096



# DISTRICT TWO PROJECTS

#### ILLINOIS HIGHWAY PROGRAM ACCOMPLISHMENTS FY 2023 REBUILD ILLINOIS PROGRAM - STATE PROJECTS

TAMP Award Award Description Route / City County Category Date Cost Interstates I 39 (ADD) LEE US 30 07-11-2023 335,994 US 51 LIGHTING 0-02085-2002 MISCELLANEOUS IMPROVEMENTS I 39 (C/O) OGLE ILL 38 INTCHG E OF ROCHELLE 09-27-2022 20,963 US 51 P.E. (PHASE I) ROCHELLE P.E. (CONSULTANT TSL) 2-20430-0111 **REHABILITATION - BRIDGES** I 39 (ADD) OGLE SOUTHBOUND WEIGH STATION 2.3 MI N OF 07-22-2022 1,134,110 US 51 ILL 38 0-02115-2000 HIGH SPD WEIGH IN MOTION MISCELLANEOUS MISCELLANEOUS IMPROVEMENTS (ADD) WINNEBAGO KISHWAUKEE RIVER 0.8 MI S OF BLACKHAWK 09-14-2022 35,536 1 39 US 51 RD 2-26071-0104 P.E. (BRIDGE INSPECTION) **REHABILITATION - BRIDGES** I 39 WINNEBAGO KISHWAUKEE RIVER 0.8 MI S OF BLACKHAWK 12-12-2022 28,750 2-26014-0300 RD **BRIDGE CLEANING** PRESERVATION - BRIDGES I 39 WINNEBAGO I-39: 0.8 MI N OF BLACKHAWK RD TO I-90 & US 11-30-2022 46,865 US 20 20: I-39 TO 0.3 MI E OF KISHWAUKEE RIVER & ROCKFORD BYP HARRISON AVE: BELL SCHOOL RD TO I-39 LAND ACQUISITION ROCKFORD CHERRY VALLEY 2-15970-0004 **RECONSTRUCTION - BRIDGES** I-39: 0.8 MI N OF BLACKHAWK RD TO 0.3 MI E **WINNEBAGO** 1 39 06-21-2023 750,000 US 20 OF MULFORD RD & US 20: 0.6 MI W OF ROCKFORD BYPASS MULFORD RD TO I-39 ROCKFORD CONSTRUCTION ENGINEERING CHERRY VALLEY 2-15970-0012

#### DISTRICT 2

**RECONSTRUCTION - BRIDGES** 

EXHIBIT A

Route / City		County	Description	TAMP Category	Award Date	Award Cost
I 39 US 20 ROCKFORD BYP ROCKFORD CHERRY VALLEY 2-15970-0020		WINNEBAGO	I-39: 0.8 MI N OF BLACKHAWK R 20: I-39 TO 0.3 MI E OF KISHWAI HARRISON AVE: BELL SCHOOL P.E. PROJECT MANAGERS	JKEE RIVER &	05-09-2023	750,000
				RECONSTRUC	CTION - BRIDO	BES
I 39 US 20 ROCKFORD BYP ROCKFORD CHERRY VALLEY 2-15970-0060		WINNEBAGO	I-39: 0.8 MI N OF BLACKHAWK R OF MULFORD RD & US 20: 0.6 M MULFORD RD TO I-39 TREE REMOVAL		10-12-2022	172,588
2 10070 0000				MAINTENANC	E - PAVEMEN	rs
I 39 US 20 ROCKFORD BYP 2-13590-0000		WINNEBAGO	UNDER PERRYVILLE RD SE OF BRIDGE REPLACEMENT STRUCTURES = 1	ROCKFORD	12-19-2022	7,982,288
				RECONSTRUC	CTION - BRIDO	BES
I 39 US 20 ROCKFORD BYP 2-13590-0005	(ADD)	WINNEBAGO	UNDER PERRYVILLE RD SE OF LAND ACQUISITION	ROCKFORD	07-31-2022	77,373
2-13390-0003				RECONSTRUC	CTION - BRIDO	SES
I 74 US 6 MOLINE	(ADD)	ROCK ISLAND	MISSISSIPPI RIVER BRIDGE CLEANING		06-13-2023	54,551
0-01292-2006				PRESERVATIO	N - BRIDGES	]
I 74 I 280 0-01376-2002	(ADD)	ROCK ISLAND	I-74/I-280: SHAEFFER CREEK 0.4 HENRY CO LINE BRIDGE PAINTING	8 MI W OF	05-19-2023	293,689
				PRESERVATIO	N - BRIDGES	]
I 74 US 6 MOLINE 2-10660-0111		ROCK ISLAND	MISSISSIPPI RIVER BRIDGE BRIDGE REPLACEMENT LIGHTING BRIDGE REMOVAL/DEMOLITION MISCELLANEOUS STRUCTURES - 2	l	05-03-2023	34,028,000
			STRUCTURES = 2	RECONSTRUC	CTION - BRIDO	BES

EXHIBIT A

Route / City		County	Description	TAMP Category	Award Date	Award Cost
I 74 US 6 MOLINE 2-10660-0113	(C/O)	ROCK ISLAND	MISSISSIPPI RIVER IN MOLINE BRIDGE REPLACEMENT CHANGE ORDERS MISCELLANEOUS		08-19-2022	21,180,000
				RECONSTRU	CTION - BRID	GES
I 74 US 6 MOLINE 2-10660-2111		ROCK ISLAND	MISSISSIPPI RIVER BRIDGE CONSTRUCTION ENGINEERING	6	05-03-2023	10,012,000
				RECONSTRU	CTION - BRID	GES
I 74 US 6 I 80 I 88 MOLINE	(ADD)	HENRY WHITESIDE ROCK ISLAND VARIOUS	ROCK RIVER BRIDGES BRIDGE CLEANING		12-19-2022	92,000
0-01292-2002				PRESERVATI	ON - BRIDGES	
I 74 US 6 MOLINE 2-30121-0110		ROCK ISLAND	UNDER ILL 5 IN MOLINE 02-08-2023 BRIDGE DECK OVERLAY BRIDGE REPAIR BRIDGE JOINT REPLACE/REPAIR		747,513	
2-30121-0110					ON - BRIDGES	
I 74 I 80 VARIOUS COLONA	(ADD)	HENRY	BRIDGE DECK SEALING-HENRY BRIDGE DECK SEALING	( COUNTY	02-08-2023	14,118
ATKINSON 2-93011-2000				PRESERVATION - BRIDGES		
l 80 0-01292-2000	(ADD)	ROCK ISLAND	MISSISSIPPI RIVER BRIDGES BRIDGE CLEANING		12-19-2022	169,200
0 0 1202 2000				PRESERVATI	ON - BRIDGES	
l 88 ILL 110 0-01376-2001	(ADD)	WHITESIDE	ROCK CREEK 4.5 MI NE OF ERI BRIDGE PAINTING	E	04-03-2023	367,125
0-01010-2001				PRESERVATI	ON - BRIDGES	
l 88 ILL 92 ILL 110	(ADD)	ROCK ISLAND	248 ST N 2.3 MI SW JCT IL 92 BRIDGE PAINTING		05-19-2023	259,711
0-01376-2003				PRESERVATI	ON - BRIDGES	

EXHIBIT A

Route / City		County	Description	TAMP Category	Award Date	Award Cost
I 88 ILL 92 ILL 110 0-02177-2009	(ADD)	ROCK ISLAND	248 ST N 2.3 MI SW JCT ILL 92 BRIDGE JOINT REPLACE/REPAI BRIDGE REPAIR	R	07-11-2023	42,950
0.02.111.2000				MAINTENAN	CE - BRIDGES	
I 88 ILL 92 ILL 110 0-02177-2011	(ADD)	ROCK ISLAND	UNDER IL 92 BRIDGE REPAIR BRIDGE JOINT REPLACE/REPAI	R	03-29-2023	533,147
0-02111-2011				MAINTENAN	CE - BRIDGES	
I 88 ILL 110 0-02177-2014	(ADD)	ROCK ISLAND	UNDER 286TH ST N 1.3 MI NE JO BRIDGE JOINT REPLACE/REPAI BRIDGE REPAIR		07-11-2023	125,695
				MAINTENAN	CE - BRIDGES	
I 88 ILL 110 0-02177-2015	(ADD)	ROCK ISLAND	UNDER 122ND AVE N 3 MI NE JO BRIDGE JOINT REPLACE/REPAI BRIDGE REPAIR	R		187,707
				MAINTENAN	CE - BRIDGES	
I 88 ILL 92 2-20295-0000		ROCK ISLAND	ZUMA CREEK 2.1 MI SW OF JCT CANOE CREEK 1.5 MI S OF HILL MEREDOSIA DITCH AT WHITESI BRIDGE DECK OVERLAY BRIDGE DECK REPAIRS BRIDGE REPAIR BRIDGE JOINT REPLACE/REPAI	SDALÉ & DE CO LINE	05-19-2023	3,922,476
				PRESERVAT	ION - BRIDGES	
I 88 ILL 110 PORT BYRON RD PORT BYRON 2-20611-0100	(ADD)	ROCK ISLAND	UNDER PORT BYRON RD 1.5 MI HILLSDALE BRIDGE DECK OVERLAY BRIDGE REPAIR BRIDGE DECK REPAIRS		03-29-2023	421,357
			BRIDGE JOINT REPLACE/REPAI		ION - BRIDGES	
l 88 ILL 110 0-02177-2012	(ADD)	WHITESIDE	ROCK ISLAND CO LINE TO 3.1 M PATCHING	/II NE	12-12-2022	638,966
0-021 <i>11-</i> 2012				MAINTENAN	CE - PAVEMENT	S
l 280 2-26760-0000		ROCK ISLAND	ILL 92 INTCHG IN MILAN LIGHTING		02-08-2023	288,884
				MISCELLANE	EOUS IMPROVEI	MENTS

EXHIBIT A

Route / City	Count	у	Description		TAMP Category	Award Date	Award Cost
I 280 MILAN ROCK ISLAND 2-17541-0000	ROCK	ISLAND	E OF ILL 92 INTCH MILAN BELTWAY DESIGNED OVER RESURFACING (IN PATCHING COLD MILLING MILES =	LAY	0 0.1 MI E OF	12-19-2022	15,997,534
					REHABILITAT	ION - PAVEMEI	NTS
U.S. Routes							
US 20 0-01292-2005	(ADD) JO DA\	/IESS	MISSISSIPPI RIVER BRIDGE CLEANING			05-17-2023	66,859
					PRESERVATI	ON - BRIDGES	
US 20 0-02177-2002	(ADD) WINNE	BAGO	0.4 MI W TO 0.5 MI E OF KEITH F SMART OVERLAY COLD MILLING		RD	08-25-2022	129,713
					MAINTENANO	CE - PAVEMEN	rs
US 20 2-24140-0201	(ADD) JO DA\	/IESS	IESS MISSISSIPPI RIVER IN EAST DU LIGHTING		BUQUE	05-23-2023	39,239
					MISCELLANE	OUS IMPROVE	MENTS
US 20 2-24140-0401	(C/O) JO DA\		MISSISSIPPI RIVE (FENCING) MISCELLANEOUS		BUQUE	05-17-2023	38,000
			MISCELLANEOUS		MISCELLANE	OUS IMPROVE	MENTS
US 20 2-20432-0104	(C/O) JO DA\	/IESS	US 20 (EB): 0.1 M RD & 0.2 MI W TO TERMINAL RD & U MI E OF BARGE T	0.6 MI E OF BA JS 20 (WB): 0.4	ARGE	01-31-2023	131
			LAND ACQUISITION		MISCELLANEOUS IMPROVEMENTS		
US 20 ILL 84 GALENA	(ADD) JO DA\	/IESS	GEAR ST TO MAIN LAND ACQUISITIC		A	08-31-2022	38,404
2-16970-0021					RECONSTRU	CTION - PAVE	MENTS

EXHIBIT A

Route / City		County	Description	TAMP Category	Award Date	Award Cost
US 20 2-20055-0000		JO DAVIESS	E OF GALENA OAKS DR TO 0.2 LOGEMANN RD STANDARD OVERLAY PATCHING COLD MILLING ADA IMPROVEMENTS MILES = 4.64	MI W OF	08-26-2022	4,639,685
				REHABILITA	FION - PAVEMEN	NTS
US 20 STOCKTON 2-97140-0313	(C/O)	JO DAVIESS	0.2 MI W OF LOGEMANN RD TO STOCKTON LAND ACQUISITION	RUSH ST IN	08-31-2022	605,980
				RECONSTRU	JCTION - PAVEN	<b>MENTS</b>
US 20 2-97140-0601	(C/O) STEPHENSON REES RD TO 0.4 MI W OF FLA -0601 P.E. (PHASE I)		SBURG RD	08-04-2022	677,442	
				RECONSTRU	JCTION - PAVEN	MENTS
US 20 ROCKFORD BYP ROCKFORD 2-17386-0000	D DESIGNED OVERLAY 00 PATCHING COLD MILLING LIGHTING		PINE RD IN	03-29-2023	9,575,729	
			MILES = 2.70	REHABILITA	TION - PAVEMEN	NTS
US 20 2-20501-0000	0000 BRIDGE DECK OVERLAY BRIDGE DECK REPAIRS BRIDGE REPAIR		BRIDGE DECK REPAIRS		08-25-2022	386,559
					ION - BRIDGES	]
US 20 BUS 0-01376-2006	(ADD)	STEPHENSON	OVER US 20 FREEPORT BYP 0.3 SPRINGFIELD RD BRIDGE PAINTING	3 MI E OF	05-19-2023	264,766
			BRIDGE FAINTING	PRESERVAT	ION - BRIDGES	]
US 20 BUS 2-97641-0300	(C/O)	WINNEBAGO	AT WELDON RD LIGHTING		07-14-2022	12,000
2-97041-0300			LIGHTING	MISCELLANE	EOUS IMPROVE	MENTS
US 20 BUS W STATE ST ROCKFORD	(C/O)	WINNEBAGO	DAY AVE TO INDEPENDENCE AV ROCKFORD LAND ACQUISITION	/E IN	08-31-2022	34,756
2-29861-0201				RECONSTRU	JCTION - PAVEN	<b>MENTS</b>

## ILLINOIS HIGHWAY PROGRAM ACCOMPLISHMENTS FY 2023 REBUILD ILLINOIS PROGRAM - STATE PROJECTS

Route / City		County	Description	TAMP Category	Award Date	Award Cost
US 20 BUS BELVIDERE 2-11540-0110	(C/O)	BOONE	SHAW RD E OF WINNEBAGO CO MI NE OF STATE ST IN BELVIDER P.E. (PHASE I)		12-08-2022	518,680
			, <i>,</i> ,	INITIAL CONS	STRUCTION - PA	VEMENTS
US 20 BUS ILL 173 ILL 78 ILL 40 ILL 73 ILL 64 US 52 ILL 84 VARIOUS BELVIDERE SAVANNA	(ADD)	BOONE CARROLL	BRIDGE DECK SEALING- BOON COUNTIES BRIDGE DECK SEALING	E & CARROLL	02-08-2023	14,531
2-93011-1000				PRESERVATI	ON - BRIDGES	
US 30 US 52 ILL 64 US 67 SAVANNA ROCK ISLAND	(ADD)	CARROLL WHITESIDE ROCK ISLAND VARIOUS	MISSISSIPPI RIVER BRIDGES BRIDGE CLEANING		12-19-2022	126,250
0-01292-2001				PRESERVATI	ON - BRIDGES	
US 30 2-20445-0000		WHITESIDE	EMERSON RD INTERSECTION IMPROVEMENT		07-22-2022	145,965
					OUS IMPROVEN	MENTS
US 30 2-22102-0000	(ADD)	WHITESIDE	ROCK RIVER 1.5 MI W OF ROCK GRINDING	FALLS	05-19-2023	93,368
				MAINTENANO	E - BRIDGES	
US 30 2-20505-0000		LEE	UP RR 0.9 MI E OF WHITESIDE ( BRIDGE DECK OVERLAY BRIDGE DECK REPAIRS BRIDGE REPAIR BRIDGE JOINT REPLACE/REPAI		02-08-2023	699,832
					ON - BRIDGES	
US 30 2-20505-1000	(C/O)	LEE	UP RR 0.9 MI E OF WHITESIDE ( RR ENGINEERING	COLINE	08-18-2022	25,000
				PRESERVATI	ON - BRIDGES	
US 30 2-20435-0103	(C/O)	LEE	0.1 MI W OF ATKINSON RD LAND ACQUISITION		07-31-2022	8,267
				MISCELLANE	OUS IMPROVEN	MENTS

## ILLINOIS HIGHWAY PROGRAM ACCOMPLISHMENTS FY 2023 REBUILD ILLINOIS PROGRAM - STATE PROJECTS

Route / City		County	Description	TAMP Category	Award Date	Award Cost
US 34 ILL 17 GALVA 2-97641-0200	(C/O)	HENRY	AT GALVA MAINTENANCE YARD LAND ACQUISITION		10-31-2022	23,700
2-97041-0200				MISCELLANE	Eous Improve	MENTS
US 52 2-30036-0100		OGLE	ELKHORN CREEK 0.5 MI S OF IL BRIDGE REPLACEMENT DESIGNED OVERLAY BRIDGE OFFICE P.E. MILES = 0.33 STRUCTURES = 1	LL 64	12-12-2022	3,263,935
				RECONSTRU	JCTION - BRIDG	ES
US 52 2-30036-0106	(C/O)	OGLE	ELKHORN CREEK 0.5 MI S OF IL LAND ACQUISITION		08-31-2022	49,100
				RECONSTRU	JCTION - BRIDG	iES
US 67 ROCK ISLAND 2-53514-0000		ROCK ISLAND	2ND AVE TO 5TH AVE IN ROCK I ADA IMPROVEMENTS TRAF SIGNAL MODERNIZATION		06-06-2023	1,016,771
				MISCELLANEOUS IMPROVEMENTS		
US 67 ROCK ISLAND 2-53514-0004	(C/O)	ROCK ISLAND	2ND AVE TO 5TH AVE IN ROCK I LAND ACQUISITION	SLAND	08-31-2022	49,259
2 00011 0001				MISCELLANE	EOUS IMPROVE	MENTS
US 67 MILAN 2-53501-0000		ROCK ISLAND	BIG ISLAND RD TO W 5TH AVE I ADA IMPROVEMENTS	N MILAN	07-25-2022	542,499
2 00001 0000				MISCELLANE	EOUS IMPROVE	MENTS
US 67 MILAN		ROCK ISLAND	1ST AVE AT 3RD ST W & 1ST ST 4TH AVE IN MILAN	,	07-25-2022	542,499
2-51003-0000			TRAF SIGNAL MODERNIZATION	MISCELLANEOUS IMPROVEMENTS		
US 150 MOLINE COAL VALLEY 2-30127-0100		ROCK ISLAND	US 6 TO E OF E 3RD ST IN COA SMART OVERLAY PATCHING COLD MILLING MILES = 2.61	L VALLEY	03-29-2023	1,458,298
				PRESERVAT	ION - PAVEMEN	TS

EXHIBIT A

Route / City		County	Description	TAMP Category	Award Date	Award Cost
US 150 2-98290-0209	(C/O)	HENRY	0.8 MI S OF ILL 81 (E) TO 1.5 MI RD & 0.3 MI S OF OPHIEM RD T 500 N LAND ACQ FINAL JUDGMENT	N OF OPHIEM O 0.5 MI N OF	11-30-2022	33
				REHABILITAT	ION - PAVEMEN	TS
Illinois Routes						
ILL 2 ROCKFORD 0-00850-2002	(ADD)	WINNEBAGO	ILLINOIS RAILWAY 0.1 MI S OF ( ROCKFORD RR CROSSING IMPROVEMENT	CEDAR ST IN	01-20-2023	735,643
				MISCELLANE	OUS IMPROVEI	MENTS
ILL 2 BYRON 0-02177-2005	(ADD)	OGLE	IL 72 (E) IN BYRON TO OGLE CO PATCHING	OUNTY LINE	05-19-2023	102,070
				MAINTENANC	E - PAVEMENT	S
ILL 2 0-02177-2007	(ADD)	WINNEBAGO	OGLE COUNTY LINE TO BELTLI ROCKFORD PATCHING	NE RD S OF	05-19-2023	641,069
				MAINTENANC	E - PAVEMENT	S
ILL 2 BYRON 0-02177-2008	(ADD)	OGLE	IL 72 (E) IN BYRON TO OGLE CO PATCHING	DUNTY LINE	05-19-2023	729,118
0-02111-2000				MAINTENANC	E - PAVEMENT	S
ILL 2 2-20503-0000		OGLE	DRAINAGE DITCH 2 MI N OF GF BRIDGE DECK OVERLAY BRIDGE DECK REPAIRS BRIDGE REPAIR		12-12-2022	410,622
			BRIDGE JOINT REPLACE/REPA		ON - BRIDGES	
ILL 2 BYRON 2-06140-0213	(C/O)	OGLE WINNEBAGO	ILL 72 (E) IN BYRON TO BELTLIN ROCKFORD P.E. (PHASE I)	NE RD S OF	11-17-2022	1,112,235
			P.E. (CONSULTANT TSL)	RECONSTRU	CTION - PAVEM	ENTS
ILL 2 BYRON 2-06140-0204		OGLE WINNEBAGO	ILL 72 (E) IN BYRON TO BELTLIN ROCKFORD LAND ACQUISITION	NE RD S OF	08-31-2022	1,088
2 00 TTO-020 <del>4</del>				RECONSTRU	CTION - PAVEM	ENTS

## ILLINOIS HIGHWAY PROGRAM ACCOMPLISHMENTS FY 2023 REBUILD ILLINOIS PROGRAM - STATE PROJECTS

Route / City		County	Description	TAMP Category	Award Date	Award Cost
ILL 2 ROCKTON 2-16270-0106	(C/O)	WINNEBAGO	ROCK RIVER IN ROCKTON P.E. (PHASE II)		11-30-2022	900,869
2-10270-0100				RECONSTRU	CTION - BRIDG	ES
ILL 5 JOHN DEERE RD MOLINE 2-30121-0100		ROCK ISLAND	E OF 16TH ST TO 0.3 MI E OF I- STANDARD OVERLAY PATCHING COLD MILLING MILES = 0.91	74 IN MOLINE	02-08-2023	5,032,381
				REHABILITATI	ION - PAVEMEN	NTS
ILL 5 MOLINE 2-30121-0200		ROCK ISLAND	E OF 16TH ST TO 0.3 MI E OF I- BRIDGE DECK OVERLAY BRIDGE JOINT REPLACE/REPA		02-08-2023	1,257,683
2-30121-0200			BRIDGE JOINT REI EKCERKEI A		ON - BRIDGES	]
ILL 5 ILL 84 ILL 92 CARBON CLIFF SILVIS		ROCK ISLAND	INTCHG ILL 5/84/92 IN SILVIS & LIGHTING	CARBON CLIFF	02-08-2023	229,250
2-20254-0000				MISCELLANE	OUS IMPROVE	MENTS
ILL 5 MOLINE	(ADD)	ROCK ISLAND	7TH ST TO 16TH ST IN MOLINE PATCHING		07-22-2022	1,143,160
0-02177-2001				MAINTENANC	E - PAVEMENT	S
ILL 26 2-97642-0002	(ADD)	STEPHENSON	CEDAR CREEK N OF CEDARVI MISCELLANEOUS PROJECTS		04-03-2023	50,000
				MISCELLANE	OUS IMPROVE	MENTS
ILL 26 FREEPORT 0-02177-2006	(ADD)	STEPHENSON	SOUTH STREET TO FAIRGROU FREEPORT PATCHING	INDS ROAD IN	12-12-2022	558,348
0-02177-2000			FATCHING	MAINTENANC	E - PAVEMENT	S
ILL 35 WALL ST EAST DUBUQUE	(ADD)	JO DAVIESS	SE OF 4TH ST IN EAST DUBUQ DEMOLITION	UE	07-11-2023	57,911
2-20230-0300				MISCELLANE	OUS IMPROVE	MENTS

TAMP Award Award Route / City County Description Category Date Cost ILL 38 (C/O) OGLE DEMENT RD E OF ROCHELLE TO 0.5 MI W OF 09-27-2022 226,331 ROCHELLE MULFORD RD 2-20430-0112 P.E. (PHASE I) **RECONSTRUCTION - PAVEMENTS** ILL 38 (ADD) LEE BRIDGE DECK SEALING 02-08-2023 28.999 US 52 OGLE BRIDGE DECK SEALING ILL 26 WINNEBAGO ILL 2 VARIOUS US 30 ILL 251 ILL 72 US 20 VARIOUS AMBOY ROCKFORD 2-93011-3000 **PRESERVATION - BRIDGES** ILL 40 WHITESIDE SCIENCE RIDGE RD N OF STERLING 06-06-2023 3,267,000 2-20446-0000 INTERSECTION RECONSTN SAFETY IMPROVEMENTS MISCELLANEOUS IMPROVEMENTS ILL 40 WHITESIDE SCIENCE RIDGE RD N OF STERLING 01-31-2023 42,141 2-20446-0003 LAND ACQUISITION MISCELLANEOUS IMPROVEMENTS STEPHENSON CEDAR CREEK 0.1 MI S OF CROSS ST IN 09-09-2022 ILL 73 392,203 WINSLOW WINSLOW 2-20504-0000 BRIDGE DECK OVERLAY **BRIDGE REPAIR** BRIDGE JOINT REPLACE/REPAIR **PRESERVATION - BRIDGES** ILL 76 BOONE BEAVER CREEK 2.5 MI S OF ILL 173 02-08-2023 586.034 TIMBERLANE BRIDGE DECK OVERLAY 2-20500-0000 **BRIDGE DECK REPAIRS BRIDGE REPAIR** BRIDGE JOINT REPLACE/REPAIR **PRESERVATION - BRIDGES** ILL 78 CARROLL EAST PLUM RIVER 3.4 MI S OF JO DAVIESS 02-08-2023 606,592 2-20507-0000 CO LINE BRIDGE DECK OVERLAY BRIDGE DECK REPAIRS **BRIDGE REPAIR** BRIDGE JOINT REPLACE/REPAIR

#### **DISTRICT 2**

PRESERVATION - BRIDGES

EXHIBIT A

#### ILLINOIS HIGHWAY PROGRAM ACCOMPLISHMENTS FY 2023 REBUILD ILLINOIS PROGRAM - STATE PROJECTS

#### TAMP Award Award Route / City County Description Category Date Cost CARROLL CREEK IN MT CARROLL TO US 52 / 04-30-2023 ILL 78 (C/O) CARROLL 9,000 MOUNT CARROLL ILL 64 2-11080-0103 LAND ACQUISITION **MAINTENANCE - PAVEMENTS** ILL 78 WHITESIDE CARROLL CO LINE TO US 30 W OF 12-12-2022 4,162,077 2-18800-0000 MORRISON STANDARD OVERLAY COLD IN-PLACE RECYCLING MILES = 7.49 **REHABILITATION - PAVEMENTS** ILL 78 WHITESIDE CARROLL CO LINE TO US 30 W OF 12-12-2022 3,136,645 2-29811-0100 MORRISON (VARIOUS CULVERTS) CULVERT RÈPLACEMENT CULVERT EXTENSION MISCELLANEOUS IMPROVEMENTS 0.1 MI S OF US 30 TO 0.1 MI S OF ACADEMIC ILL 78 (C/O) WHITESIDE 08-30-2022 15,570 MORRISON **DR IN MORRISON** 2-28940-0109 **RR CROSSING IMPROVEMENT RECONSTRUCTION - PAVEMENTS** ILL 78 (C/O) WHITESIDE 0.1 MI S OF US 30 TO 0.1 MI S OF ACADEMIC 07-31-2022 60,936 DR IN MORRISON MORRISON 2-28940-0112 LAND ACQUISITION **RECONSTRUCTION - PAVEMENTS** 1ST ST TO PLEASANT ST IN CAMBRIDGE ILL 81 HENRY 07-25-2022 722,422 CAMBRIDGE ADA IMPROVEMENTS 2-53501-0001 MISCELLANEOUS IMPROVEMENTS BRIDGE DECK SEALING- HENRY COUNTY ILL 82 (ADD) HENRY 02-08-2023 20,082 US 6 BRIDGE DECK SEALING ILL 78 ILL 92 US 150 VARIOUS 2-93011-2100

#### DISTRICT 2

**PRESERVATION - BRIDGES** 

## ILLINOIS HIGHWAY PROGRAM ACCOMPLISHMENTS FY 2023 REBUILD ILLINOIS PROGRAM - STATE PROJECTS

Route / City		County	Description	TAMP Category	Award Date	Award Cost
ILL 84 ILL 92 VARIOUS ANNAWAN BELVIDERE EAST MOLINE SILVIS MOLINE ROCK ISLAND 0-04003-2001	(ADD)	HENRY BOONE ROCK ISLAND VARIOUS	VARIOUS RAILROAD INTERCON RR INTERCONNECT		07-22-2022 OUS IMPROVE	258,944 MENTS
ILL 84 ILL 92 27TH ST MILAN BELTWAY MOLINE ROCK ISLAND MILAN 0-01292-2003	(ADD)	ROCK ISLAND HENRY	ROCK RIVER BRIDGES BRIDGE CLEANING		12-19-2022	68,000
				PRESERVATI	ON - BRIDGES	
ILL 84 2-20079-0100		JO DAVIESS	1 MI N OF BLACKJACK RD & 0.9 WHITTON RD CULVERT REPLACEMENT	MI NW OF	07-25-2022	2,281,460
				MISCELLANE	OUS IMPROVE	MENTS
ILL 84 HANOVER 2-30107-0102	(C/O)	JO DAVIESS	DUKE CREEK N OF HANOVER T GARFIELD ST IN HANOVER LAND ACQUISITION	O SE OF	08-31-2022	722
2-30107-0102				REHABILITAT	ION - PAVEMEN	ITS
ILL 84 2-20502-0000		CARROLL	RUSH CREEK 3.1 MI S OF JO DA LINE BRIDGE DECK OVERLAY BRIDGE DECK REPAIRS BRIDGE REPAIR BRIDGE JOINT REPLACE/REPAI	R	12-12-2022 ON - BRIDGES	694,355
ILL 84 SAVANNA 2-20506-0000		CARROLL	BNSF RR 0.3 MI S OF US 52/ILL ( & PLUM RIVER 1 MI S OF US 52/ BRIDGE DECK OVERLAY BRIDGE DECK REPAIRS BRIDGE REPAIR BRIDGE JOINT REPLACE/REPAI	'ILL 64 R	A 07-11-2023 ON - BRIDGES	1,495,293
ILL 84 SAVANNA 2-20506-0100	(ADD)	CARROLL	BNSF RR 0.3 MI S OF US 52/ILL ( & PLUM RIVER 1 MI S OF US 52/ RR ENGINEERING	/ILL 64	A 05-23-2023 ON - BRIDGES	16,000

## ILLINOIS HIGHWAY PROGRAM ACCOMPLISHMENTS FY 2023 REBUILD ILLINOIS PROGRAM - STATE PROJECTS

Route / City		County	Description	TAMP Category	Award Date	Award Cost
ILL 84 2-46100-0000		WHITESIDE	JOHNSON CREEK 2.5 MI N OF IL RR 2 MI S OF CARROLL CO LINE BRIDGE DECK OVERLAY BRIDGE DECK REPAIRS BRIDGE REPAIR BRIDGE JOINT REPLACE/REPAI	Ξ	07-11-2023	1,610,549
				PRESERVATIO	ON - BRIDGES	
ILL 84 2-46100-0005	(C/O)	WHITESIDE	JOHNSON CREEK 2.5 MI N OF IL RR 2 MI S OF CARROLL CO LINE RR ENGINEERING		05-19-2023	14,634
				PRESERVATIO	ON - BRIDGES	
ILL 84 ILL 92 SILVIS CARBON CLIFF EAST MOLINE	(C/O)	ROCK ISLAND	ILL 84 (N) TO ILL 5 IN SILVIS P.E. (PHASE I)		10-14-2022	1,594,432
2-30118-0110				RECONSTRU	CTION - PAVEN	ENTS
ILL 84 CLEVELAND RD COLONA 2-30062-0105	(C/O)	HENRY	ILL 84: ROCK RIVER AT ROCK IS TO 0.2 MI N OF US 6 & CLEVELA TO 0.2 MI E P.E. (PHASE I)		12-08-2022	709,683
2-30002-0103			r.e. (FNASE I)	RECONSTRU	CTION - PAVEN	ENTS
ILL 84 CLEVELAND RD COLONA		HENRY	ILL 84: ROCK RIVER AT ROCK IS TO 0.2 MI N OF US 6 & CLEVELA TO 0.2 MI E		04-30-2023	975
2-30062-0108			LAND ACQUISITION	RECONSTRU	CTION - PAVEN	ENTS
ILL 92 0-01292-2007	(ADD)	ROCK ISLAND	MISSISSIPPI RIVER BRIDGE CLEANING		03-24-2023	33,243
				PRESERVATIO	ON - BRIDGES	
ILL 92 ANDALUSIA 2-07692-0000	(ADD)	ROCK ISLAND	ILL 192 TO TURKEY HOLLOW RI PARTIAL WIDTH RESURFACING		06-06-2023	1,334,652
				MAINTENANC	E - PAVEMENT	S
ILL 92 EAST MOLINE MOLINE	(C/O)	ROCK ISLAND	ILL 84 (N) IN SILVIS TO 48TH ST P.E. (PHASE I)	IN MOLINE	05-09-2023	19,279
2-98500-0006				RECONSTRU	CTION - PAVEN	ENTS

Award

#### ILLINOIS HIGHWAY PROGRAM ACCOMPLISHMENTS FY 2023 REBUILD ILLINOIS PROGRAM - STATE PROJECTS

#### Route / City County Description Category Date Cost MADISON ST TO FRONT ST IN REYNOLDS 07-25-2022 ILL 94 ROCK ISLAND 243,692 REYNOLDS ADA IMPROVEMENTS 2-53501-0002 MISCELLANEOUS IMPROVEMENTS MISSISSIPPI RIVER IN FULTON ILL 136 (C/O) WHITESIDE 05-25-2023 65,000 FULTON **BRIDGE REPAIR** 2-20443-0000 MAINTENANCE - BRIDGES ILL 136 WHITESIDE 4TH ST TO 0.1 MI W OF ILL 84 IN FULTON 07-22-2022 976,105 **FULTON** ADA IMPROVEMENTS 2-53511-0000 MISCELLANEOUS IMPROVEMENTS ILL 136 (ADD) WHITESIDE 4TH ST TO 0.1 MI W OF ILL 84 IN FULTON 08-31-2022 11,851 FULTON LAND ACQUISITION 2-53511-0005 MISCELLANEOUS IMPROVEMENTS 0.4 MI E OF ILL 76 TO MCHENRY CO LINE ILL 173 (C/O) BOONE 10-28-2022 493,528 POPLAR GROVE P.E. (PHASE I) CAPRON 2-11030-0110 **REHABILITATION - PAVEMENTS** VARIOUS LOCATIONS ILL 251 (ADD) HENRY 81,900 12-12-2022 VARIOUS OGLE **BRIDGE CLEANING** STEPHENSON ROCHELLE OREGON WHITESIDE STERLING VARIOUS 0-01292-2004 **PRESERVATION - BRIDGES** DRY CREEK 0.3 MI N OF MCCURRY RD, N & S ILL 251 WINNEBAGO 05-19-2023 82.085 (C/O) ROSCOE KINNIKINNICK CREEK 0.1 MI & 0.8 MI S OF 2-99420-0110 HONONEGAH RD P.E. (PHASE I) P.E. (CONSULTANT TSL) **RECONSTRUCTION - BRIDGES** UP RR IN LOVES PARK ILL 251 (ADD) WINNEBAGO 11-18-2022 150,000 RR CROSSING IMPROVEMENT N 2ND ST LOVES PARK

#### **DISTRICT 2**

TAMP

Award

MISCELLANEOUS IMPROVEMENTS

0-01332-2001

## ILLINOIS HIGHWAY PROGRAM ACCOMPLISHMENTS FY 2023 REBUILD ILLINOIS PROGRAM - STATE PROJECTS

Route / City		County	Description	TAMP Category	Award Date	Award Cost
ILL 251 HARRISON AVE ROCKFORD 2-24300-0106	(C/O)	WINNEBAGO	KISHWAUKEE ST TO E OF 9TH S ROCKFORD P.E. (PHASE I)	ST IN	01-06-2023	23,557
				RECONSTRU	ICTION - PAVEM	ENTS
ILL 251 NEW MILLFORD 2-53510-0000		WINNEBAGO	NEW MILFORD SCHOOL RD TO NEW MILFORD ADA IMPROVEMENTS	Toms RD in	07-22-2022	292,528
				MISCELLANE	OUS IMPROVE	MENTS
ILL 251 NEW MILLFORD 2-53510-0005	(C/O)	WINNEBAGO	NEW MILFORD SCHOOL RD TO NEW MILFORD LAND ACQUISITION	Toms RD in	09-30-2022	9,607
2 000 10 0000				MISCELLANE	OUS IMPROVE	MENTS
Other Roads & S	Stroote					
		_		_		
ALPINE RD ROCKFORD 2-31023-0300	(ADD)	WINNEBAGO	CHARLES ST TO HARRISON AVE STANDARD OVERLAY MILES = 0.94	=	03-29-2023	1,034,11
				REHABILITAT	ION - PAVEMEN	TS
ANDALUSIA RD ROCK ISLAND MILAN		ROCK ISLAND	W 8 1/2 ST TO W 4TH ST IN MILA TRAF SIGNAL MODERNIZATION ADA IMPROVEMENTS	N	07-25-2022	723,332
2-53501-0003				MISCELLANE	OUS IMPROVE	MENTS
FREEPORT RD	(C/O)	WHITESIDE	JORDON CREEK 6 MI N OF STEI	RLING	07-31-2022	25,805
2-13820-0105			LAND ACQUISITION	RECONSTRU	ICTION - BRIDGI	ES
HARLEM CENTER R	(ADD)	STEPHENSON	OVER US 20 0.6 MI N OF US BUS	5 20	05-19-2023	178,170
0-01376-2007			BRIDGE PAINTING	PRESERVATI	ON - BRIDGES	
MOLINE RD	(ADD)	WHITESIDE	BNSF RR 0.8 MI SW OF ILL 78 RR CROSSING IMPROVEMENT		12-27-2022	153,121
0-00850-2003				MISCELLANE	OUS IMPROVE	MENTS
N. 100TH AVE	(ADD)	HENRY	IL 17 TO US 34/IL 17		04-24-2023	70,100
2-32200-0200			JURISDICTIONAL TRANSFER	MISCELLANE		MENTS

### ILLINOIS HIGHWAY PROGRAM ACCOMPLISHMENTS FY 2023 REBUILD ILLINOIS PROGRAM - STATE PROJECTS

Route / City		County	Description	TAMP Category	Award Date	Award Cost
NEKOMA RD CH 35 2-32200-0100	(ADD)	HENRY	136N TO ILL 17 JURISDICTIONAL TRANSFER		04-24-2023	136,500
2 02200 0100				MISCELLANE	OUS IMPROVE	MENTS
PUMP FACTORY RD 0-00167-2001	(ADD)	LEE	AT US 30 CULVERT REPAIR EMERGENCY RESERVE		06-02-2023	74,360
				MISCELLANE	OUS IMPROVE	MENTS
ROUND GROVE RD 0-01332-2000	(ADD)	WHITESIDE	UP RR 0.4 MI S OF US 30 RR CROSSING IMPROVEMENT		11-18-2022	150,000
				MISCELLANE	OUS IMPROVE	MENTS
SPRINGFIELD AVE ROCKFORD 2-20117-0102	(C/O)	WINNEBAGO	N FORK KENT CREEK 0.5 MI S C P.E. (PHASE II) P.E. (CONSULTANT TSL)	OF ILL 70	01-31-2023	266,419
				RECONSTRU	ICTION - BRIDG	iES
SPRINGFIELD AVE ROCKFORD 2-20117-0110	P.E. (PHASE I)	OF ILL 70	05-19-2023	26,940		
2-20117-0110			1.E. (001100E) (1111	RECONSTRU	ICTION - BRIDG	ES
SPRINGFIELD RD 0-01376-2005	(ADD)	STEPHENSON	OVER US 20 FREEPORT BYP 0.2 BUS 20 E OF FREEPORT BRIDGE PAINTING	2 MI N OF US	05-19-2023	365,032
				PRESERVATI	ON - BRIDGES	]
VARIOUS 0-02177-2003	(ADD)	DISTRICT-WIDE	VARIOUS ROUTES ON-CALL GU GUARDRAIL	ARDRAIL	02-08-2023	339,589
				MISCELLANE	OUS IMPROVE	MENTS
VARIOUS 0-02177-2004	(ADD)	DISTRICT-WIDE	VARIOUS ROUTES TURF REPAIL	R	02-08-2023	24,375
0 02111 2001				MISCELLANE	OUS IMPROVE	MENTS
VARIOUS 0-01476-2001	(ADD)	VARIOUS	D-2 HT PVMNT MRK RPR 24-02 PAVEMENT MARKING		03-29-2023	1,999,000
				MISCELLANE	OUS IMPROVE	MENTS
VARIOUS 0-01826-2001	(ADD)	VARIOUS	D 2 REFLECTOR REPL 23-21 RAISED PAVEMENT MARKERS		05-19-2023	1,215,175
				MISCELLANE	OUS IMPROVE	MENTS

EXHIBIT A

TAMP Award Award Route / City Description Category County Date Cost D-2 GRDRL DELIN MAINT INT 24-01 VARIOUS (ADD) VARIOUS 03-29-2023 144,456 GUARDRAIL 0-00643-2001 MISCELLANEOUS IMPROVEMENTS VARIOUS HENRY VARIOUS LOCATIONS DISTRICTWIDE 12-19-2022 133,000 **BRIDGE CLEANING** MOLINE LEE 2-26014-0000 ROCK ISLAND WHITESIDE VARIOUS **PRESERVATION - BRIDGES** VARIOUS LOCATIONS DISTRICTWIDE VARIOUS WINNEBAGO 12-12-2022 85,150 ROCKTON BOONE BRIDGE CLEANING ROCKFORD 2-26014-0100 **PRESERVATION - BRIDGES** CARROLL VARIOUS LOCATIONS DISTRICTWIDE VARIOUS 12-12-2022 130,950 MOUNT CARROLL OGLE BRIDGE CLEANING POLO **STEPHENSON** OREGON WHITESIDE FREEPORT VARIOUS ORANGEVILLE STERLING 2-26014-0200 **PRESERVATION - BRIDGES** DISTRICT-WIDE VARIOUS SURVEY & RIGHT-OF-WAY DOCUMENTS 10-06-2022 500,000 2-49992-0500 P.E. (ROW) P.E. SURVEYS (ROW) MISCELLANEOUS IMPROVEMENTS VARIOUS DISTRICT-WIDE SURVEY & RIGHT-OF-WAY DOCUMENTS 01-31-2023 500,000 2-49992-0600 P.E. (ROW) P.E. SURVEYS (ROW) MISCELLANEOUS IMPROVEMENTS VARIOUS DISTRICT-WIDE **ON-CALL ENGINEERING** 08-16-2022 500,000 P.E. (PHASE I) 2-20976-0001 P.E. (PHASE II) P.E. (CONSULTANT PLANS) MISCELLANEOUS IMPROVEMENTS VARIOUS DISTRICT-WIDE **ON-CALL ENGINEERING** 08-16-2022 500,000 2-20977-0001 P.E. (PHASE I) P.E. (PHASE II) P.E. (CONSULTANT PLANS) MISCELLANEOUS IMPROVEMENTS

EXHIBIT A

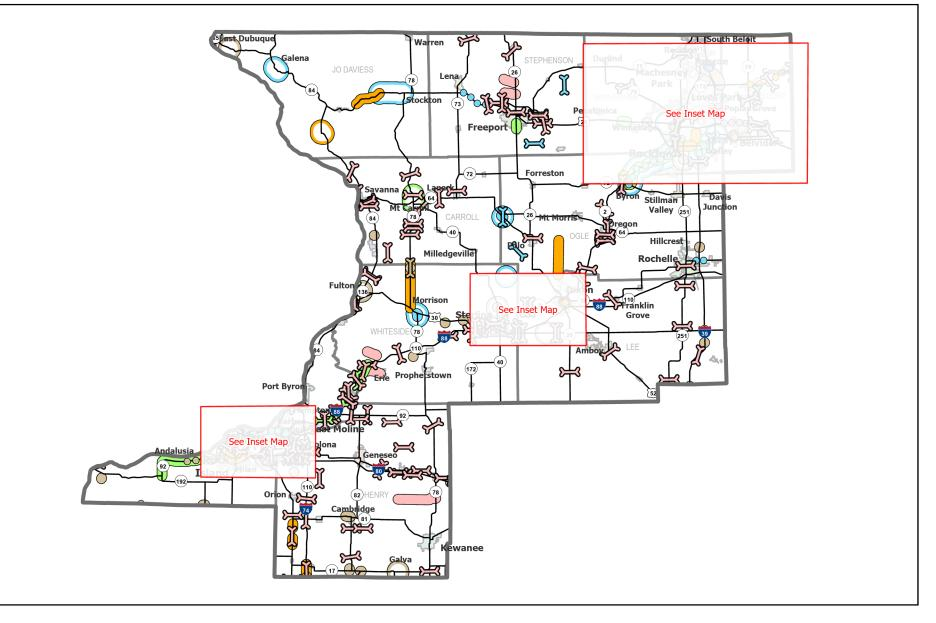
			DISTRICTZ			
Route / City		County	Description	TAMP Category	Award Date	Award Cost
VARIOUS 2-20978-0001		DISTRICT-WIDE	ON-CALL ENGINEERING P.E. (PHASE I) P.E. (PHASE II) P.E. (CONSULTANT PLANS)		08-16-2022	500,000
				MISCELLAN	EOUS IMPROVE	MENTS
VARIOUS 2-20979-0001		DISTRICT-WIDE	ON-CALL ENGINEERING P.E. (PHASE I) P.E. (PHASE II)		08-16-2022	500,000
			P.E. (CONSULTANT PLANS)	MISCELLAN	EOUS IMPROVE	MENTS
VARIOUS 2-20980-0001		DISTRICT-WIDE	ON-CALL ENGINEERING P.E. (PHASE I) P.E. (PHASE II)		08-16-2022	500,000
			P.E. (CONSULTANT PLANS)	MISCELLAN	EOUS IMPROVE	MENTS
VARIOUS 2-20981-0000	(C/O)	DISTRICT-WIDE	DE ON-CALL ENGINEERING P.E. (PHASE I) P.E. (PHASE II) P.E. (CONSULTANT PLANS)		07-29-2022	500,000
			P.E. (CONSULIANT PLANS)	MISCELLAN	EOUS IMPROVE	MENTS
VARIOUS 2-20982-0000	(C/O) DISTRICT-WIDE	ON-CALL ENGINEERING P.E. (PHASE I) P.E. (PHASE II) P.E. (CONSULTANT PLANS)		08-16-2022	500,000	
			P.E. (CONSULIANT FLANS)	MISCELLAN	Eous Improve	MENTS
VARIOUS 2-20983-0000		DISTRICT-WIDE	ON-CALL ENGINEERING P.E. (PHASE I) P.E. (PHASE II)		11-30-2022	1,000,000
			P.E. (CONSULTANT PLANS)	MISCELLAN	EOUS IMPROVE	MENTS
VARIOUS 2-20984-0000		DISTRICT-WIDE	ON-CALL ENGINEERING P.E. (PHASE I) P.E. (PHASE II)		09-30-2022	1,000,000
			P.E. (CONSULTANT PLANS)	MISCELLAN	EOUS IMPROVE	MENTS
VARIOUS 2-20985-0000		DISTRICT-WIDE	ON-CALL ENGINEERING P.E. (PHASE I) P.E. (PHASE II)		02-07-2023	1,000,000
			P.E. (CONSULTANT PLANS)	MISCELLAN	EOUS IMPROVE	MENTS

EXHIBIT A

Route / City	County	Description	TAMP Category	Award Date	Award Cost
VARIOUS 2-20986-0000	DISTRICT-WIDE	ON-CALL ENGINEERING P.E. (PHASE I) P.E. (PHASE II) P.E. (CONSULTANT PLANS)		01-18-2023	1,000,000
			MISCELLANE	OUS IMPROVE	MENTS
VARIOUS 2-20987-0000	DISTRICT-WIDE	ISTRICT-WIDE ON-CALL ENGINEERING P.E. (PHASE I) P.E. (PHASE II) P.E. (CONSULTANT PLANS)		05-05-2023	1,000,000
		P.E. (CONSULIANT FLANS)	MISCELLANE	OUS IMPROVE	MENTS
VARIOUS 2-20988-0000	DISTRICT-WIDE	ON-CALL ENGINEERING P.E. (PHASE I) P.E. (PHASE II) P.E. (CONSULTANT PLANS)		04-06-2023	1,000,000
			MISCELLANE	OUS IMPROVE	MENTS
VARIOUS 2-21006-0300		ON-CALL ENGINEERING STRUC	TURES	03-23-2023	500,000
2-21000-0300		(	MISCELLANE	OUS IMPROVE	MENTS
VARIOUS 2-96001-0800	DISTRICT-WIDE JO DAVIESS ROCK ISLAND	PRE-LAND ACQUISITION ACTIVI PRE-ACQUISITION ACTIVITY	TY	08-31-2022	31,543
	ROCKISLAND		MISCELLANEOUS IMPROVEMENTS		
VARIOUS 2-30123-0000	DISTRICT-WIDE	CONSTRUCTION ENGINEERING CONSTRUCTION ENGINEERING		12-15-2022	3,000,000
			MISCELLANE	OUS IMPROVE	MENTS
VARIOUS 2-60002-0200	DISTRICT-WIDE	CONSTRUCTION ENGINEERING CONSTRUCTION ENGINEERING		05-19-2023	3,000,000
			MISCELLANE	OUS IMPROVE	MENTS
VARIOUS 2-60002-0300	DISTRICT-WIDE	CONSTRUCTION ENGINEERING CONSTRUCTION ENGINEERING		03-17-2023	2,000,000
			MISCELLANE	OUS IMPROVE	MENTS
VARIOUS 2-60002-0000	DISTRICT-WIDE	CONSTRUCTION ENGINEERING TESTING CE QA/MATERIALS TESTING	- MATERIALS	08-22-2022	750,000
			MISCELLANE	OUS IMPROVE	MENTS

### ILLINOIS HIGHWAY PROGRAM ACCOMPLISHMENTS FY 2023 REBUILD ILLINOIS PROGRAM - STATE PROJECTS

Route / City	County	Description	TAMP Category	Award Date	Award Cost
FAI 39 4 8.340 0-01770-2001	(ADD) LEE	WILLOW CREEK REST AREA REST AREA IMPROVEMENT		01-04-2023	148,820
			MISCELLANE	EOUS IMPROVE	MENTS





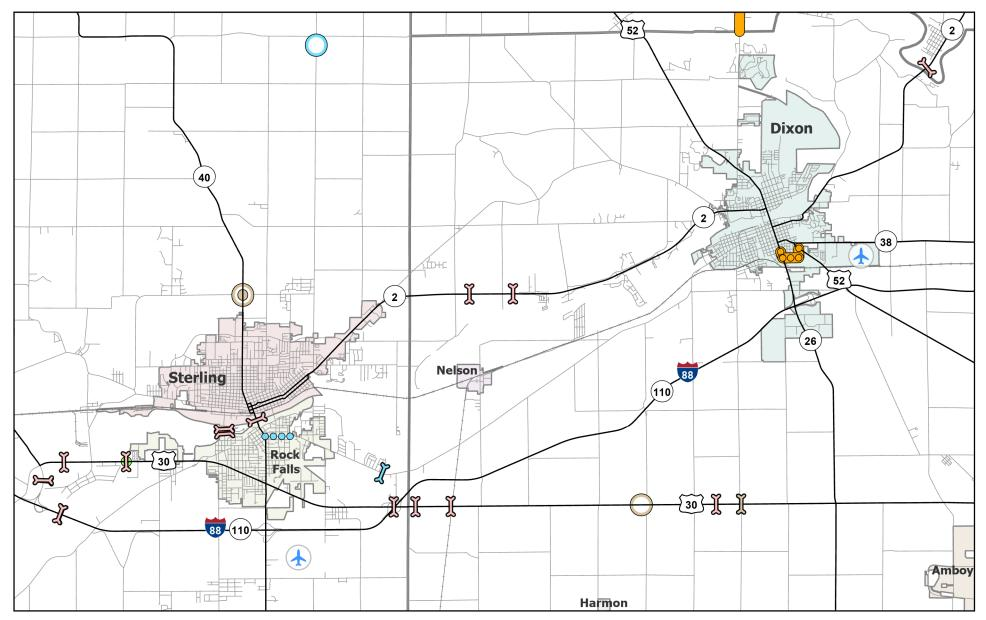
**DISTRICT 2** 

**Region 2 Engineer, Masood Ahmad** 819 Depot Avenue Dixon, Illinois 61021-3500

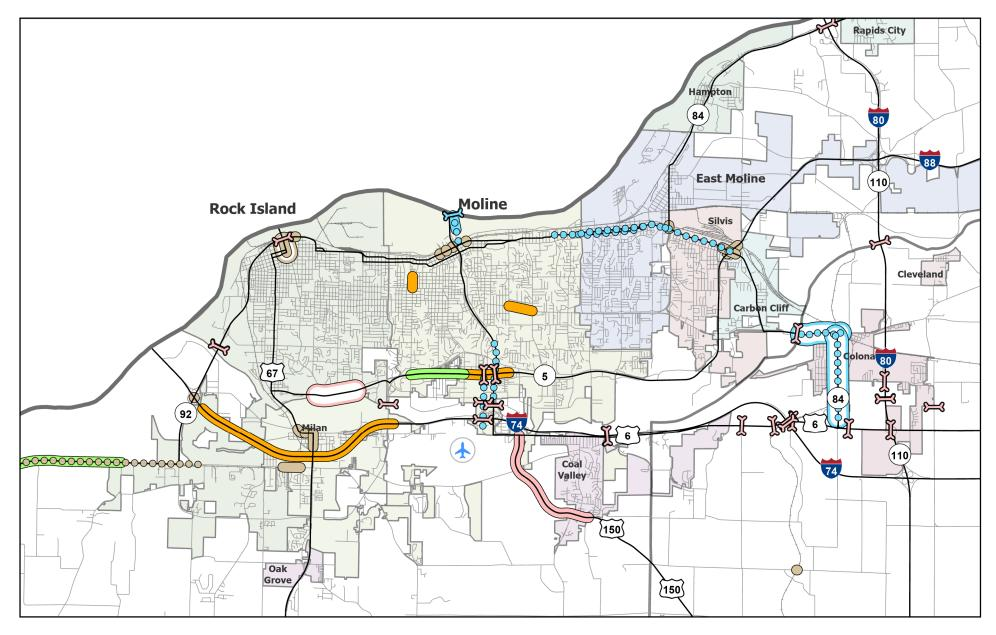
Construction Engineering Land Acquisition Bridge Improvement ĩ Initial Construction 0000 (¥ Category 0000 Preservation **ﷺ** 0000 Reconstruction **>>** 0000 Rehabilitation TAMP ۲ 0000 Maintenance

0000

Miscellaneous  $\overline{}$ 



FOR THE RECORD FY 2023	Airmout (1)		Initial Construction	Construction	Engineering	Land Acquisition	Bridge Improvement
DISTRICT 2	Airport 🔥 County 🛄	gory	Preservation Reconstruction		0000		ĨĨ
DIXON - STERLING AND VICINITY Region 2 Engineer, Masood Ahmad		MP Cat	Rehabilitation		0000		ĨĨ
819 Depot Avenue Dixon, Illinois 61021-3500		Υ.	Maintenance Miscellaneous		0000 0000		Ĩ



DISTRICT 2 ROCK ISLAND - MOLINE AND VICINITY

> Region 2 Engineer, Masood Ahmad 819 Depot Avenue Dixon, Illinois 61021-3500

Airport 🔥

Category

TAMP

 Initial Construction
 Initial Construction
 Initial Construction

 Preservation
 Initial Construction
 Initial Construction

 Reconstruction
 Initial Construction
 Initial Construction

 Rehabilitation
 Initial Construction
 Initial Construction

 Maintenance
 Initial Construction
 Initial Construction

 Miscellaneous
 Initial Construction
 Initial Construction

Construction Engineering Land Acquisition Bridge Improvement

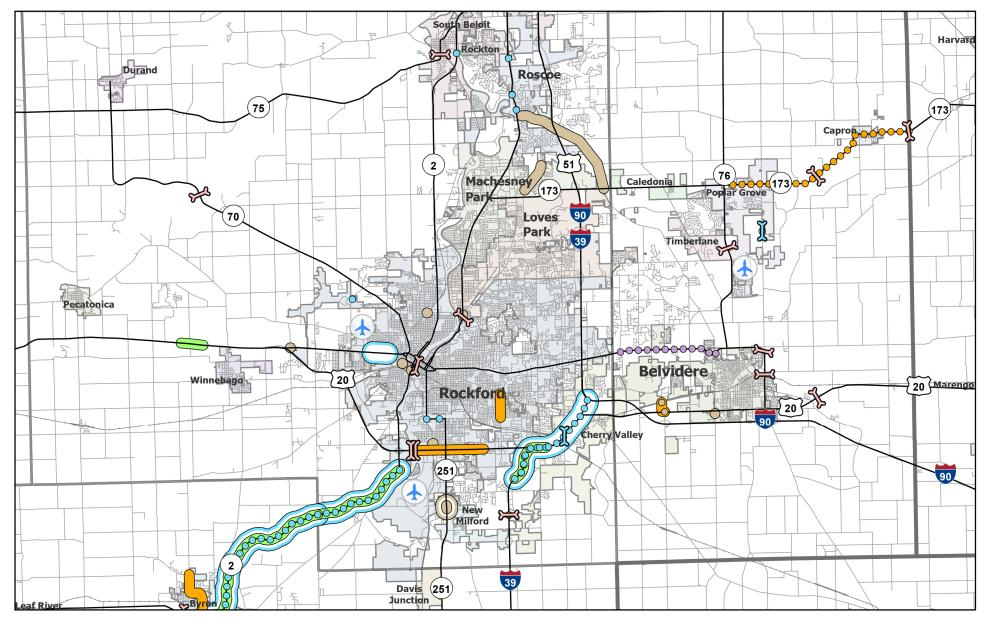
ĩ

¥

**ﷺ** 

⊨

۲



# DISTRICT 2

**ROCKFORD AND VICINITY** 

Region 2 Engineer, Masood Ahmad 819 Depot Avenue Dixon, Illinois 61021-3500



Miscellaneous

 $\overline{}$ 

onstruction Engineering Land Acquisition Bridge Improvement

0000

ĩ

¥

≍

**>>** 

≍

### DISTRICT THREE PROJECTS

#### ILLINOIS HIGHWAY PROGRAM ACCOMPLISHMENTS FY 2023 REBUILD ILLINOIS PROGRAM - STATE PROJECTS

TAMP Award Award Route / City Description County Category Date Cost Interstates LASALLE MARSHALL CO LINE TO 0.3 MI S OF LEE CO 07-27-2022 I 39 2,515,927 US 51 LINE; (INCLUDING I-80 INTCHG - INNER TONICA RAMPS ONLY) LASALLE SHOULDER RECONSTRUCTION MENDOTA PATCHING OGLESBY 3-03950-0110 MAINTENANCE - PAVEMENTS I 55 (ADD) GRUNDY UNION PACIFIC RR 3.2 MI S OF REED RD; 03-29-2023 1,046,975 BRACEVILLE MAZON RIVER 4.1 MI S OF REED RD 0-01376-3003 **BRIDGE PAINTING PRESERVATION - BRIDGES** I 55 LIVINGSTON UNDER ILL 17 1.6 MI W OF ILL 47 05-19-2023 9,100,026 3-53114-0000 BRIDGE REPLACEMENT STRUCTURES = 1 **RECONSTRUCTION - BRIDGES** CHAMPAIGN CO LINE TO IROQUOIS CO LINE I 57 (ADD) FORD 07-27-2022 231,790 PAXTON PATCHING 0-02177-3003 **MAINTENANCE - PAVEMENTS** (ADD) IROQUOIS UNDER CH 47 2.6 MI S OF ILL 54 02-08-2023 I 57 261.241 0-01376-3001 BRIDGE PAINTING **PRESERVATION - BRIDGES** I 57 (C/O) IROQUOIS FORD CO LINE TO 0.7 MI S OF BUCKLEY 10-24-2022 509,531 LODA INTCHG 3-05738-0170 PARTIAL WIDTH RESURFACING MAINTENANCE - PAVEMENTS I 57 (ADD) IROQUOIS AT BUCKLEY REST AREAS 07-27-2022 785,218 0-02085-3001 LIGHTING MISCELLANEOUS IMPROVEMENTS 0.2 MI S OF WALDRON RD TO 0.5 MI N OF ILL 1 57 KANKAKEE 08-23-2022 322.449 KANKAKEE **17 IN KANKAKEE** 3-05746-0013 P.E. (PHASE II) **RECONSTRUCTION - PAVEMENTS** 

### ILLINOIS HIGHWAY PROGRAM ACCOMPLISHMENTS FY 2023 REBUILD ILLINOIS PROGRAM - STATE PROJECTS

Route / City		County	Description	TAMP Category	Award Date	Award Cost
l 57 MANTENO 3-37250-0111	(ADD)	KANKAKEE	MANTENO INTCHG N OF KANKA P.E. (PHASE II)	AKEE	11-04-2022	134,709
0 01200 0111				RECONSTRU	JCTION - PAVEN	MENTS
I 80 MORRIS 0-02177-3002	(ADD)	GRUNDY	AT ILL 47 IN MORRIS LIGHTING		10-12-2022	184,785
				MISCELLAN	EOUS IMPROVE	MENTS
I 80 3-08006-0120		BUREAU	HENRY CO LINE TO 0.5 MI E OF DESIGNED OVERLAY RESURFACING (INT-4TH) BRIDGE DECK OVERLAY BRIDGE JOINT REPLACE/REPAI BRIDGE REPAIR MILES = 9.49		06-06-2023	36,870,619
				REHABILITA	TION - PAVEMEI	NTS
I 80 (WESTBOUND) 0-01770-3001	(ADD)	GRUNDY	THREE RIVERS REST AREA (WE SANITARY SEWER	3)	08-31-2022	31,781
0-01770-3001				MISCELLANE	Eous Improve	MENTS
l 80 0-01770-3002	(ADD)	GRUNDY	THREE RIVERS REST AREA (EB PRELIMINARY ENGINEERING	8 & WB)	08-29-2022	87,800
				MISCELLAN	Eous Improve	MENTS
I 80 LADD PERU DALZELL	(ADD)	LASALLE BUREAU	0.7 MI E OF I-180 TO 0.7 MI W OI PERU LONGITUDINAL JOINT REPAIR	F ILL 251 IN	10-24-2022	1,093,285
0-00818-3001				MISCELLAN	Eous Improve	MENTS
I 80 LASALLE 3-50093-0000		LASALLE	CH 13 0.5 MI W OF I-39 BRIDGE DECK OVERLAY BRIDGE JOINT REPLACE/REPAI	R	05-19-2023	830,693
				PRESERVAT	ION - BRIDGES	
I 80 LASALLE 3-50125-0000		LASALLE	E 6TH RD 0.6 MI E OF I-39 BRIDGE DECK OVERLAY BRIDGE JOINT REPLACE/REPAI	R	05-19-2023	609,232
					ION - BRIDGES	

EXHIBIT A

Route / City		County	Description	TAMP Category	Award Date	Award Cost
I 80 (WESTBOUND) 3-50231-0000		LASALLE	FOX RIVER 2.5 MI E OF ILL 23 BRIDGE DECK OVERLAY BRIDGE JOINT REPLACE/REPA BRIDGE DECK REPAIRS	IR	05-19-2023	1,540,938
				PRESERVAT	ION - BRIDGES	
l 80 (EASTBOUND) 3-50232-0000		LASALLE	FOX RIVER 2.5 MI E OF ILL 23 BRIDGE DECK OVERLAY BRIDGE JOINT REPLACE/REPA BRIDGE DECK REPAIRS	IR	05-19-2023	1,540,938
				PRESERVAT	ION - BRIDGES	
l 80 0-02085-3002	(ADD)	BUREAU	AT I-180 INTERCHANGE LIGHTING		03-29-2023	406,731
				MISCELLANE	EOUS IMPROVE	MENTS
l 80 MINOOKA 3-39030-0206	(C/O)	GRUNDY KENDALL	UNDER EJ&E RR 0.4 MI E OF MIN INTCHG LAND ACQUISITION	INOOKA	09-30-2022	2,986
3-33030-0200				RECONSTRU	JCTION - BRIDG	ES
US 6 NORTH UTICA 3-00650-0160		LASALLE	ILL 178 TO WCL OF OTTAWA CRACK & JOINT SEALING	PRESERVATI	02-08-2023 ION - PAVEMEN	24,847 TS
US 6 NORTH UTICA 3-00650-0146	(C/O)	LASALLE	AT ILL 178 IN UTICA UTILITY ADJUSTMENT		08-03-2022	215,628
3-00030-0140				MISCELLANE	EOUS IMPROVE	MENTS
US 24 CHATSWORTH 0-00850-3002	(ADD)	LIVINGSTON	0.3 MI W OF 4TH ST IN CHATSW RR CROSSING IMPROVEMENT		01-27-2023	345,507
0-00030-3002				MISCELLANE	EOUS IMPROVE	MENTS
US 24 0-01376-3002	(ADD)	IROQUOIS	DRAINAGE DITCH 2.1 & 3.1 MI E BRIDGE PAINTING		02-08-2023	248,590
				PRESERVATI	ION - BRIDGES	
US 34 3-03406-0120		BUREAU	0.1 MI N OF LAMOILLE TO LASA SMART OVERLAY MILES = 5.85	ALLE CO LINE	12-12-2022	1,765,431
				PRESERVAT	ION - PAVEMEN	TS

#### ILLINOIS HIGHWAY PROGRAM ACCOMPLISHMENTS FY 2023 REBUILD ILLINOIS PROGRAM - STATE PROJECTS

Route / City		County	Description	TAMP Category	Award Date	Award Cost
US 45 0-00850-3003	(ADD)	FORD	0.4 MI N OF CHESTNUT ST (E) N RR CROSSING IMPROVEMENT	I OF PAXTON	04-11-2023	16,868
				MISCELLANE	OUS IMPROVE	MENTS
Illinois Routes						
ILL 1 3-47470-2302	(ADD)	IROQUOIS	E 2500N RD TO 0.2 MI N OF E 19 NEW SHOULDERS MILLED RUMBLE STRIP	950N RD	12-19-2022	2,063,122
				MISCELLANE	OUS IMPROVE	MENTS
0-02177-3009 BRII BRII		DRAINAGE DITCH, 2.5 MI E OF I BRIDGE DECK REPAIRS BRIDGE JOINT REPLACE/REPAI	IR	05-19-2023	479,639	
			BRIDGE APPROACH ROADWAY	MAINTENANC	E - BRIDGES	
ILL 17 0-02177-3012	2177-3012 BRIDGE DECK REPAI BRIDGE JOINT REPL		DRAINAGE DITCH, 2.8 MI E OF I BRIDGE DECK REPAIRS BRIDGE JOINT REPLACE/REPAI BRIDGE APPROACH ROADWAY	IR	05-19-2023	479,639
				MAINTENANC	E - BRIDGES	
ILL 17 3-53029-0000		LIVINGSTON	VINGSTON DRAINAGE DITCH 0.6 MI W OF M BRIDGE REPLACEMENT STRUCTURES = 1		10-24-2022	1,025,425
				RECONSTRUCTION - BRIDGES		
ILL 17 3-47470-2301	(ADD)	LIVINGSTON	ILL 170 TO N 2100E RD NEW SHOULDERS MILLED RUMBLE STRIP		03-29-2023	1,244,052
				MISCELLANE	OUS IMPROVE	MENTS
ILL 18 STREATOR 3-01850-0080		LASALLE LIVINGSTON	OTTER CREEK RD IN STREATO DESIGNED OVERLAY MILES = 7.89	R TO ILL 17 (E)	07-11-2023	4,236,173
3-01830-0080			WILLS - 1.09	REHABILITATI	ION - PAVEMEN	NTS
ILL 23 ILL 71 OTTAWA 3-50180-0001		LASALLE	ILLINOIS RIVER & ACCESS RD 7 IN OTTAWA P.E. (PHASE I)	1 MI S OF US 6	02-07-2023	1,180,120
3-30 100-000 I				REHABILITATI	ION - BRIDGES	6

### ILLINOIS HIGHWAY PROGRAM ACCOMPLISHMENTS FY 2023 REBUILD ILLINOIS PROGRAM - STATE PROJECTS

Route / City		County	Description	TAMP Category	Award Date	Award Cost
ILL 23 OTTAWA GRAND RIDGE 3-02350-0150		LASALLE	0.2 MI S OF MCKINLEY RD IN OT MI N OF RICHARDS RD CRACK & JOINT SEALING	TAWA TO 0.4	02-08-2023	111,218
				PRESERVATIO	ON - PAVEMEN	TS
ILL 25 OSWEGO MONTGOMERY		KENDALL	KANE CO LINE TO CHICAGO RD CRACK & JOINT SEALING	IN OSWEGO	03-29-2023	18,573
3-02547-0000				PRESERVATIO	ON - PAVEMEN	TS
ILL 26 3-64720-2301	(ADD)	BUREAU	BIG BUREAU CREEK 1.7 MI N OF BRIDGE APPROACH ROADWAY	= 1-80	05-19-2023	653,949
				MISCELLANE	OUS IMPROVE	MENTS
ILL 26 HENNEPIN 3-02606-0120		PUTNAM	0.1 MI N OF I-180 (FACTORY ENT HWY 26 DESIGNED OVERLAY MILES = 0.32	T) TO OLD	10-24-2022	762,771
				REHABILITAT	ION - PAVEMEN	ITS
ILL 31 OSWEGO 3-03147-0040		KENDALL	0.9 MI S OF KANE CO LINE TO U OSWEGO CRACK & JOINT SEALING	S 34 IN	03-29-2023	28,795
				PRESERVATIO	ON - PAVEMEN	TS
ILL 47 YORKVILLE 3-37560-0125	(C/O)	KENDALL	0.4 S OF GALENA RD TO KENNE YORKVILLE P.E. (PHASE II)	DY RD IN	07-29-2022	390,646
0 01000 0120				INITIAL CONS	STRUCTION - PA	AVEMENTS
ILL 47 YORKVILLE	(C/O)	KENDALL	S OF GALENA RD TO KENNEDY YORKVILLE	RD IN	07-31-2022	1,427,439
3-37560-0126			LAND ACQUISITION	INITIAL CONS	TRUCTION - PA	AVEMENTS
ILL 47 YORKVILLE 3-37560-0104	(C/O)	KENDALL	BNSF-MENDOTA RR 1.8 MI N OF YORKVILLE RR ENGINEERING	US 34 IN	02-09-2023	70,000
01000-0104				RECONSTRU	CTION - BRIDG	ES
ILL 47 YORKVILLE	(C/O)	KENDALL	ILL 71 TO CATON FARM RD P.E. (PHASE II)		02-07-2023	504,059
3-04747-0024				INITIAL CONS	STRUCTION - P/	AVEMENTS
				-		

### ILLINOIS HIGHWAY PROGRAM ACCOMPLISHMENTS FY 2023 REBUILD ILLINOIS PROGRAM - STATE PROJECTS

			DISTRICTS			
Route / City		County	Description	TAMP Category	Award Date	Award Cost
ILL 47 YORKVILLE 3-04747-0015		KENDALL	ILL 71 TO CATON FARM RD LAND ACQUISITION		08-31-2022	260,381
				INITIAL CONS	STRUCTION - P	AVEMENTS
ILL 47 MAZON 0-01332-3001	(ADD)	GRUNDY	AT SOUTH ST IN MAZON RR CROSSING IMPROVEMENT		03-23-2023	150,000
0-01002-0001				MISCELLANE	OUS IMPROVE	MENTS
ILL 47 3-04732-0090		GRUNDY	0.1 MI S OF SOUTHMOR RD TO 113 CRACK & JOINT SEALING	0.2 MI S OF ILL	. 07-11-2023	69,016
				PRESERVATI	ON - PAVEMEN	TS
ILL 49 CISSNA PARK CRESCENT CITY	(ADD)	IROQUOIS	US 24 IN CRESCENT CITY TO VI LINE PATCHING	ERMILION CO	05-19-2023	324,616
0-02177-3013				MAINTENANO	CE - PAVEMENT	S
ILL 49 CRESCENT CITY 3-47470-2206	(ADD)	IROQUOIS	E 1200N RD TO E 2000N RD NEW SHOULDERS MILLED RUMBLE STRIP		05-19-2023	2,590,845
0 11 11 0 2200				MISCELLANE	OUS IMPROVE	MENTS
ILL 50 ARMOUR RD BRADLEY	(C/O)	KANKAKEE	AT ARMOUR RD LAND ACQUISITION		08-31-2022	45,707
3-43990-0013				MISCELLANE	OUS IMPROVE	MENTS
ILL 71 0-02177-3001	(ADD)	LASALLE	STREAM 2.5 MI N OF US 52 CULVERT REPAIR		12-12-2022	337,464
				MAINTENANO	CE - BRIDGES	
ILL 71 3-47071-2517		KENDALL	STREAM 0.4 MI N OF CHICAGO CULVERT REPLACEMENT	RD	12-19-2022	676,579
				MISCELLANE	OUS IMPROVE	MENTS
ILL 71 YORKVILLE OSWEGO 3-07147-0200	(C/O)	KENDALL	0.5 MI E OF ILL 126 TO W OF OF OF OSWEGO ADDITIONAL LANES MILES = 0.01	CHARD RD W	10-04-2022	18,147,320
5-01 141-0200			WILLS - 0.01	INITIAL CONS	STRUCTION - P	AVEMENTS

EXHIBIT A

Route / City		County	Description	TAMP Category	Award Date	Award Cost
ILL 71 YORKVILLE OSWEGO 3-07147-0210	(C/O)	KENDALL	0.5 MI E OF ILL 126 TO W OF O OF OSWEGO RECONSTRUCTION BRIDGE REPLACEMENT CULVERT REPLACEMENT MILES = 3.72 STRUCTURES = 1	RCHARD RD W	10-04-2022	14,846,018
				RECONSTRU	CTION - PAVE	MENTS
ILL 71 OSWEGO YORKVILLE 3-07147-0209	(C/O)	KENDALL KANKAKEE DISTRICT-WIDE	0.5 MI E OF ILL 126 TO W OF O OF OSWEGO LAND ACQUISITION	RCHARD RD W	07-31-2022	490,388
				INITIAL CONS	TRUCTION - P	PAVEMENTS
ILL 71 OSWEGO YORKVILLE 3-07147-0205	(C/O)	KENDALL	0.5 MI E OF ILL 126 TO W OF O OF OSWEGO UTILITY ADJUSTMENT	RCHARD RD W	09-08-2022	73,202
				INITIAL CONS	TRUCTION - P	PAVEMENTS
ILL 71 (C OSWEGO YORKVILLE		KENDALL	0.5 MI E OF ILL 126 TO W OF O OF OSWEGO CONSTRUCTION ENGINEERIN		08-25-2022	2,000,000
3-07147-0204				INITIAL CONS	TRUCTION - P	PAVEMENTS
ILL 71 OSWEGO YORKVILLE	(C/O)	KENDALL	W OF ILL 47 TO ORCHARD RD LAND ACQUISITION	W OF OSWEGO	08-31-2022	3,649
3-36720-0094				INITIAL CONS	TRUCTION - P	AVEMENTS
		ILLIN	IOIS JOBS NOW! PROGRAM			
ILL 71 OSWEGO YORKVILLE 3-07147-0208		KENDALL	0.5 MI E OF ILL 126 TO 0.1 MI W RD W OF OSWEGO CONSTRUCTION ENGINEERIN		08-25-2022	500,000
3-07 147-0200				INITIAL CONS	TRUCTION - P	PAVEMENTS
ILL 92 0-02177-3008	0-02177-3008 BRIDGE DE BRIDGE JOI		STREAM, 3.3 MI W OF US 34 BRIDGE DECK REPAIRS BRIDGE JOINT REPLACE/REPA BRIDGE APPROACH ROADWAY		12-12-2022	546,258
				MAINTENANC	E - BRIDGES	
ILL 115 0-02177-3014	(ADD)	FORD	ILL 54 IN ROBERTS TO ILL 9 PATCHING		05-19-2023	391,494
				MAINTENANC	E - PAVEMEN	TS

EXHIBIT A

Route / City		County	Description	TAMP Category	Award Date	Award Cost
ILL 115 KANKAKEE 3-11546-0400		KANKAKEE	0.4 MI N OF GAR CREEK TO S W AVE IN KANKAKEE DESIGNED OVERLAY ADA IMPROVEMENTS MILES = 1.99	VASHINGTON	12-12-2022	2,189,960
				REHABILITATI	ON - PAVEMEN	ITS
ILL 116 PONTIAC 0-02177-3006	(ADD)	LIVINGSTON	DEERFIELD RD TO WESTVIEW I PONTIAC CULVERT REPLACEMENT	DR IN	03-29-2023	384,412
0 02117 0000				MAINTENANC	E - BRIDGES	
ILL 170 0-02177-3010	(ADD)	LASALLE	STREAMS, 0.2 MI N & ADJACEN RD CULVERT REPAIR	T TO N 14TH	07-12-2023	627,241
				MAINTENANC	E - BRIDGES	
ILL 251 ILL 47 PERU MORRIS 0-01292-3003	(ADD)	GRUNDY LASALLE	SN 032-0099: ILL RIVER & I&M C OF US 6 IN MORRIS; SN 050-007 RIVER/WATER ST/RR 0.1 MI S O PERU BRIDGE JOINT REPLACE/REPAI BRIDGE CLEANING	R 0.1 MI S OF US 6 IN		349,800
				PRESERVATIO	ON - BRIDGES	
Other Roads &	& Streets	<u>5</u>				
ARMOUR RD BOURBONNAIS	(C/O)	KANKAKEE	OVER ICG RR 0.3 MI W OF ILL 5 LAND ACQUISITION	0	11-30-2022	142,287
3-46063-0005				RECONSTRU	CTION - BRIDG	ES
CREGO RD 3-15980-0000		DEKALB	DITCH IN US 30 ROW 1 MI E OF CULVERT REPLACEMENT STRUCTURES = 1	ILL 23	02-08-2023	431,778
				RECONSTRU	CTION - BRIDG	ES
VARIOUS 0-01213-3001	(ADD)	DISTRICT-WIDE	DISTRICTWIDE GUARDRAIL MEDIAN CABLE		07-27-2022	487,726
				MISCELLANE	OUS IMPROVE	MENTS

#### ILLINOIS HIGHWAY PROGRAM ACCOMPLISHMENTS FY 2023 REBUILD ILLINOIS PROGRAM - STATE PROJECTS

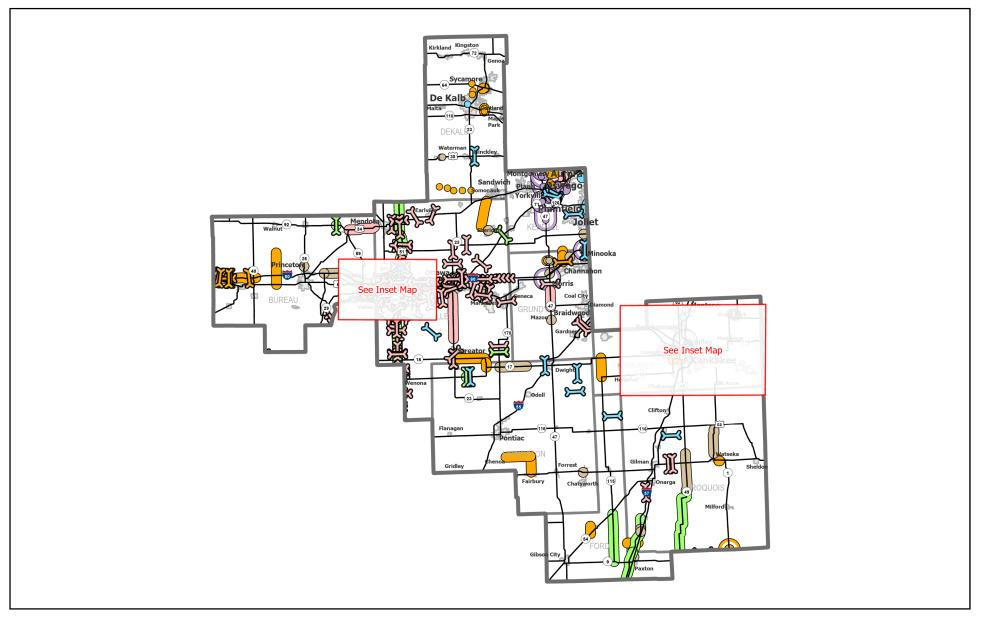
#### TAMP Award Award County Description Route / City Category Date Cost DISTRICTWIDE VARIOUS (ADD) BUREAU 03-29-2023 141,133 0-02068-3006 FORD WEED CONTROL GRUNDY IROQUOIS KANKAKEE LASALLE LIVINGSTON VARIOUS MISCELLANEOUS IMPROVEMENTS VARIOUS (ADD) DISTRICT-WIDE DISTRICTWIDE 07-27-2022 548.197 0-02177-3004 **GUARDRAIL** MISCELLANEOUS IMPROVEMENTS VARIOUS LASALLE BRIDGE DECK SEALING 02-08-2023 136,330 3-27357-2300 PUTNAM **BRIDGE DECK SEALING PRESERVATION - BRIDGES** VARIOUS (ADD) LASALLE BRIDGE DECK SEALING 02-08-2023 33,470 BRIDGE DECK SEALING 3-27357-2301 **PRESERVATION - BRIDGES** VARIOUS DISTRICT-WIDE **ON-CALL ENGINEERING** 08-22-2022 2,000,000 3-73000-2300 PRELIMINARY ENGINEERING MISCELLANEOUS IMPROVEMENTS VARIOUS DISTRICT-WIDE **ON-CALL ENGINEERING** 01-31-2023 1,500,000 3-73000-2301 PRELIMINARY ENGINEERING MISCELLANEOUS IMPROVEMENTS VARIOUS DISTRICT-WIDE **ON-CALL ENGINEERING** 03-17-2023 2,000,000 3-73000-2302 PRELIMINARY ENGINEERING MISCELLANEOUS IMPROVEMENTS VARIOUS DISTRICT-WIDE **ON-CALL ENGINEERING** 09-30-2022 1,000,000 3-73000-2303 PRELIMINARY ENGINEERING MISCELLANEOUS IMPROVEMENTS VARIOUS DISTRICT-WIDE **ON-CALL ENGINEERING** 10-21-2022 1,000,000 3-73000-2305 PRELIMINARY ENGINEERING MISCELLANEOUS IMPROVEMENTS VARIOUS DISTRICT-WIDE **ON-CALL ENGINEERING** 04-06-2023 655.159 3-73000-2310 PRELIMINARY ENGINEERING MISCELLANEOUS IMPROVEMENTS

### ILLINOIS HIGHWAY PROGRAM ACCOMPLISHMENTS FY 2023 REBUILD ILLINOIS PROGRAM - STATE PROJECTS

Route / City		County	Description	TAMP Category	Award Date	Award Cost
VARIOUS 3-73787-2300		DISTRICT-WIDE	ON-CALL ENGINEERING FOR BE PRELIMINARY ENGINEERING	RIDGES	09-08-2022	1,000,000
				MISCELLANE	OUS IMPROVE	MENTS
VARIOUS 3-52005-2300		DISTRICT-WIDE	ON-CALL ENGINEERING SURVE ACQUISITION P.E. SURVEYS (ROW)	YS FOR LAND	06-14-2023	300,000
				MISCELLANE	OUS IMPROVE	MENTS
VARIOUS 3-73057-2300	DISTRICT-WIDE LOCAL ROADS CONSULTANT		LOCAL ROADS CONSULTANT P.E. PROJECT MANAGERS		11-29-2022	750,000
				MISCELLANE	OUS IMPROVE	MENTS
VARIOUS 3-73677-2300			OPERATIONS CONSULTANT P.E. PROJECT MANAGERS		12-15-2022	500,000
				MISCELLANE	OUS IMPROVE	MENTS
VARIOUS 3-73003-2310		DISTRICT-WIDE	ON-CALL ENGINEERING CONSTRUCTION ENGINEERING		03-16-2023	1,998,818
0 10000 2010					OUS IMPROVE	MENTS
VARIOUS 3-73003-2410		DISTRICT-WIDE	ON-CALL ENGINEERING CONSTRUCTION ENGINEERING		02-17-2023	1,996,016
5-75005-2410					OUS IMPROVE	MENTS
VARIOUS 3-47470-2303		DEKALB GRUNDY KENDALL LASALLE	VARIOUS LOCATIONS IN DEKAL LASALLE, & KENDALL COUNTIE TRAF SIGNAL MODERNIZATION	S	10-12-2022	449,954
		VARIOUS		MISCELLANE	OUS IMPROVE	MENTS
VARIOUS	(ADD)	VARIOUS	D-3 HT PVMNT MRK RPR 23-17	05-19-2023		1,285,750
0-01476-3001			PAVEMENT MARKING	MISCELLANE	OUS IMPROVE	MENTS
VARIOUS	(ADD)	VARIOUS	D-3 REFLECTOR REPL 23-18		05-19-2023	648,137
0-01826-3001			RAISED PAVEMENT MARKERS	MISCELLANE	OUS IMPROVE	MENTS

#### ILLINOIS HIGHWAY PROGRAM ACCOMPLISHMENTS FY 2023 REBUILD ILLINOIS PROGRAM - STATE PROJECTS

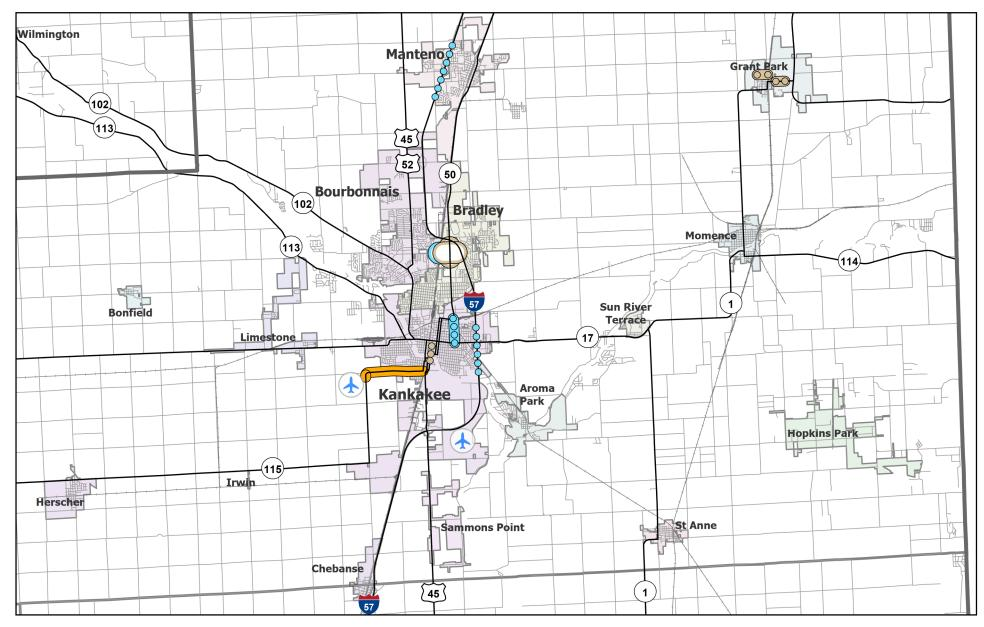
Route / City		County	Description	TAMP Category	Award Date	Award Cost
VARIOUS 0-01826-3002	(ADD)	LIVINGSTON GRUNDY KANKAKEE IROQUOIS FORD VARIOUS	D-3 REFLECTOR REPL 23-19 RAISED PAVEMENT MARKERS		05-19-2023	275,059
				MISCELLAN	EOUS IMPROVE	MENTS
VARIOUS 0-00643-3001	(ADD)	VARIOUS	D3 GRDRL DELIN MAINT INT 22- GUARDRAIL	-25	07-27-2022	484,247
				MISCELLAN	EOUS IMPROVEI	MENTS
VARIOUS	(ADD)	DISTRICT-WIDE			07-27-2022	396,348
0-02068-3001		TREE REMOVAL	MISCELLAN	EOUS IMPROVEI	MENTS	
VARIOUS 0-01873-3001	(ADD)	DISTRICT-WIDE	DISTRICTWIDE MEDIAN CABLE		07-27-2022	339,000
				MISCELLAN	EOUS IMPROVEI	MENTS
VARIOUS 3-52003-2300	(C/O)	DISTRICT-WIDE BUREAU KENDALL KANKAKEE	MISCELLANEOUS LAND ACQUIS	SITION	08-31-2022	7,600
		MANNANLL		MISCELLAN	EOUS IMPROVEI	MENTS
VARIOUS 3-88000-2000	(C/O)	DISTRICT-WIDE	MISCELLANEOUS UTILITY RELOUTILITY ADJUSTMENT		01-26-2023	6,870
				MISCELLAN	EOUS IMPROVE	MENTS



# DISTRICT 3

Region 2 Engineer, Masood Ahmad 700 East Norris Drive Ottawa, Illinois 61350-0697 Construction Engineering Land Acquisition Bridge Improvement





FOR THE RECORD FY 2023			Construction	Engineering	Land Acquisition	Bridge Improvement
	Airport 🔥	Initial Construction		0000	$\square$	¥
DISTRICT 3	IDOT District 🔲 🗟	Preservation		0000	$\bigcirc$	¥
	feg	Reconstruction		0000		$\bowtie$
KANKAKEE AND VICINITY	County 👸	Rehabilitation		0000	$\bigcirc$	$\bowtie$
Region 2 Engineer, Masood Ahmad 700 East Norris Drive	TAM	Maintenance		0000		¥
Ottawa, Illinois 61350-0697		Miscellaneous		0000	$\bigcirc$	¥



# **DISTRICT 3**

LA SALLE-PERU AND VICINITY

Region 2 Engineer, Masood Ahmad 700 East Norris Drive Ottawa, Illinois 61350-0697 Airport 🔶 IDOT District 🔲 County 💭 W 
 Initial Construction
 Initial Construction

 Preservation
 Image: Construction

 Reconstruction
 Image: Construction

 Rehabilitation
 Image: Construction

 Maintenance
 Image: Construction

 $\overline{}$ 

Miscellaneous

0000

Construction Engineering Land Acquisition Bridge Improvement

ĩ

¥

≍

**>>** 

≍

## DISTRICT FOUR PROJECTS

#### ILLINOIS HIGHWAY PROGRAM ACCOMPLISHMENTS FY 2023 REBUILD ILLINOIS PROGRAM - STATE PROJECTS

			DISTRICT 4				
Route / City		County	Description	TAMP Category	Award Date	Award Cost	
Interstates							
I 74 ILL 110 GOODFIELD GALESBURG	(ADD)	WOODFORD HENRY KNOX	BRIDGE PAINTING AT VARIOUS DIST. 4 BRIDGE PAINTING	LOCATIONS IN	07-11-2023	885,036	
0-01376-4001				PRESERVATIO	N - BRIDGES		
l 74 0-01770-4001	(ADD)	WOODFORD	EB MACKINAW REST AREA LIGHTING		02-21-2023	40,500	
0-01770-4001				MISCELLANEC	US IMPROVE	MENTS	
I 74 ILL 29 ILL 29 B PEORIA	(ADD)	PEORIA	ELLIS ST TO ILLINOIS RIVER LANDSCAPING		05-19-2023	309,583	
0-02177-4008				MISCELLANEOUS IMPROVEMEN		MENTS	
I 74 ILL 91 0-02177-4016	(ADD)	PEORIA	I-74 OVER KICKAPOO CREEK E RD; I-74 OVER SWAB CREEK JU KNOX CO LINE; AND ILL 91 OVE CREEK S OF SALEM SCHOOL R SCOUR MITIGATION	IST E OF THE R KICKAPOO	07-12-2023	448,580	
			BRIDGE REPAIR	MAINTENANCI	E - BRIDGES		
I 74 ILL 110 I 39 US 51 VARIOUS GALESBURG	(ADD)	DISTRICT-WIDE HENRY KNOX MARSHALL VARIOUS	VARIOUS LOCATIONS BRIDGE DECK SEALING		05-19-2023	48,775	
4-00201-2301				PRESERVATIO	N - BRIDGES		
l 74 ILL 110 (EASTBOUND) WOODHULL		HENRY KNOX	N OF WOODHULL TO N OF US 3 STANDARD OVERLAY RESURFACING (INT-3RD) MILES = 13.47	4	07-25-2023	28,792,542	
4-08085-0300				REHABILITATIO	ON - PAVEMEN	ITS	
l 74 4-00332-0211	(C/O)	KNOX	SPOON RIVER & OVER TR 238A P.E. (PHASE I)	A.	01-27-2023	569,389	
			P.E. (PHASE II)	REHABILITATIO	ON - BRIDGES		

#### ILLINOIS HIGHWAY PROGRAM ACCOMPLISHMENTS FY 2023 REBUILD ILLINOIS PROGRAM - STATE PROJECTS

Route / City	County	Description	TAMP Category	Award Date	Award Cost		
l 155 MORTON 0-02177-4013	(ADD) TAZEWELL	D) TAZEWELL STRUCTURES CARRYING I-15 RR AND IL 98 IN MORTON BRIDGE JOINT REPLACE/REP BRIDGE DECK REPAIRS BRIDGE REPAIR		07-11-2023	1,191,200		
			MAINTENAN	CE - BRIDGES			
l 155 MORTON 4-00001-2301	(ADD) TAZEWELL	STRUCTURES CARRYING I-1 RR AND IL 98 IN MORTON RR ENGINEERING	55 OVER BNSF	02-14-2023	71,170		
			MISCELLANE	MISCELLANEOUS IMPROVEMENT			
I 155 ILL 122 4-00133-0000	TAZEWELL	AT INDIAN CREEK BRIDGE REPLACEMENT BRIDGE APPROACH ROADW, STRUCTURES = 2	AY	02-08-2023	8,247,342		
			RECONSTRU	JCTION - BRIDO	SES		
I 474 I 74 ILL 29 US 24 PEORIA BARTONVILLE EAST PEORIA	(ADD) PEORIA TAZEWELL VARIOUS	VARIOUS STRUCTURES WITH BRIDGE CLEANING MISCELLANEOUS	HIN DIST 4	03-29-2023	439,525		
0-01292-4001			PRESERVAT	ION - BRIDGES			
I 474 I 74 PEORIA EAST PEORIA MORTON	PEORIA TAZEWELL	VARIOUS LOCATIONS CRACK & JOINT SEALING		03-29-2023	224,649		
4-02024-2009			PRESERVAT	ION - PAVEMEN	TS		
l 474 4-00181-0060	(ADD) PEORIA	KICKAPOO CREEK & BN RR E RR ENGINEERING		6 09-08-2022 FION - BRIDGES	11,025 S		
l 474 BELLEVUE 4-00181-0400	PEORIA	OVER ILL 116 (PLANK RD) IN BRIDGE REPLACEMENT BRIDGE APPROACH ROADW, STRUCTURES = 2		10-24-2022	11,025,102		
		RECONSTRUCTIO		JCTION - BRIDO	GES		

EXHIBIT A

#### TAMP Award Award Route / City County Description Category Date Cost U.S. Routes (ADD) WOODFORD BRIDGE PAINTING AT VARIOUS LOCATIONS US 24 07-11-2023 854.764 ILL 8 TAZEWELL WITHIN DIST. 4 US 24 BUS PEORIA BRIDGE PAINTING US 150 KNOX EAST PEORIA 0-01376-4002 **PRESERVATION - BRIDGES** US 24 (ADD) PEORIA 0.7 MI N OF ILL 9 06-02-2023 323,800 SHOULDER RECONSTRUCTION 0-02177-4017 SLOPE STABILIZATION MISCELLANEOUS IMPROVEMENTS KINGSTON MINES RD TO S OF IL 9 US 24 (ADD) PEORIA 07-11-2023 496,645 ILL 9 LONGITUDINAL JOINT REPAIR MAPLETON **KINGSTON MINES** 0-02177-4019 MAINTENANCE - PAVEMENTS US 24 (C/O) FULTON COPPERAS CREEK 04-30-2023 113 ILL 9 LAND ACQUISITION BANNER 4-04510-0340 **RECONSTRUCTION - BRIDGES** US 34 HENDERSON 1.3 MI E OF ILL 164 TO 0.4 MI W OF CH 2 05-19-2023 1,103,878 4-02024-2112 (BIGGSVILLE BYP) **MICROSURFACING 1 PASS** MILES = 5.63 **PRESERVATION - PAVEMENTS** US 34 (C/O) HENDERSON TR 190 E OF BIGGSVILLE TO WARREN CO 08-31-2022 39,526 4-50401-1140 WARREN LINE S OF KIRKWOOD LAND ACQUISITION **INITIAL CONSTRUCTION - PAVEMENTS** US 34 WARREN CEDAR CREEK 0.9 MI W OF KNOX CO LINE 12-12-2022 2,344,285 CULVERT REPLACEMENT ILL 110 4-09615-0100 STRUCTURES = 1 **RECONSTRUCTION - BRIDGES** ILL 135 / ALEXIS RD TO US 34 AT MONMOUTH 07-31-2022 US 67 (C/O) WARREN 304,486 ILL 135 MERCER LAND ACQUISITION MONMOUTH DISTRICT-WIDE 4-40720-0254

DISTRICT 4

**REHABILITATION - PAVEMENTS** 

#### ILLINOIS HIGHWAY PROGRAM ACCOMPLISHMENTS FY 2023 REBUILD ILLINOIS PROGRAM - STATE PROJECTS

Route / City		County	Description	TAMP Category	Award Date	Award Cost
US 67 4-40720-0253	(C/O)	WARREN	270TH AVE / CH 3 TO 210TH AVE UTILITY ADJUSTMENT		03-07-2023	1,960,084
4-40720-0233				REHABILITAT	TION - PAVEMEN	TS
US 67 ILL 110 4-09421-0300		WARREN	AT CREEK 0.1 MI S OF 40TH AVE BRIDGE DECK OVERLAY BRIDGE APPROACH ROADWAY BRIDGE REPAIR	<u>:</u>	07-25-2022	762,393
				PRESERVAT	ION - BRIDGES	
US 67 ILL 110 4-09421-0500		WARREN	AT SWAN CREEK BRIDGE DECK OVERLAY BRIDGE APPROACH ROADWAY		07-25-2022	650,790
				PRESERVAT	ION - BRIDGES	
US 67 ILL 110 4-05521-0100		MCDONOUGH	AT E FORK CROOKED CREEK BRIDGE DECK OVERLAY BRIDGE APPROACH ROADWAY BRIDGE REPAIR		07-25-2022	629,527
				PRESERVAT	ION - BRIDGES	
US 136 ILL 336 ILL 110 0-02177-4022	(ADD)	MCDONOUGH	HANCOCK CL TO US 67 N OF MA PATCHING MISCELLANEOUS	ACOMB	07-11-2023	359,699
				MAINTENAN	CE - PAVEMENT	S
US 150 0-02177-4026	(ADD)	KNOX	I-74 TO IL 180 PATCHING	MAINTENAN	07-11-2023 CE - PAVEMENT	252,522 S
US 150 GALESBURG 4-04819-0010	(C/O)	KNOX	MAIN ST: ALLENS RD TO GRAND GRAND AVE: MAIN ST TO CH 32 P.E. (PHASE I)		04-11-2023	486,269
				RECONSTRU	JCTION - PAVEM	ENTS
US 150 WAR MEMORIAL DR (EASTBOUND) PEORIA	(C/O)	PEORIA	ILLINOIS RIVER RR FLAGGER		02-10-2023	191,000
4-00174-0014				RECONSTRU	JCTION - BRIDG	ES
US 150 GALESBURG 4-04819-0015	(C/O)	KNOX	MAIN ST: ALLENS AVE TO GRAN GRAND AVE: MAIN ST TO CH 32 P.E. (PHASE I)		04-11-2023	729,403
				RECONSTRU	JCTION - PAVEM	ENTS

#### ILLINOIS HIGHWAY PROGRAM ACCOMPLISHMENTS FY 2023 REBUILD ILLINOIS PROGRAM - STATE PROJECTS

#### TAMP Award Award Route / City Description County Category Date Cost PEORIA ILLINOIS RIVER US 150 (C/O) 08-26-2022 1,591,690 WAR MEMORIAL DR CONSTRUCTION ENGINEERING TAZEWELL (EASTBOUND) PEORIA 4-00174-0022 **RECONSTRUCTION - BRIDGES** US 150 (C/O) PEORIA OVER ILL 29 06-20-2023 390,844 (WESTBOUND) P.E. (PHASE II) PEORIA 4-00174-0521 **REHABILITATION - BRIDGES** US 150 (C/O) TAZEWELL **ILLINOIS RIVER** 06-20-2023 1,709,340 (WESTBOUND) PEORIA P.E. (PHASE II) **PEORIA** 4-00174-0520 **PRESERVATION - BRIDGES** US 150 (ADD) PEORIA **BIG HOLLOW CREEK E OF ALLEN RD** 12-12-2022 329.174 PEORIA CULVERT REPAIR 0-02177-4015 **MAINTENANCE - BRIDGES** US 150 (C/O) PEORIA ILLINOIS RIVER 06-22-2023 141,725 WAR MEMORIAL DR P.E. (CONSULTANT PLANS) TAZEWELL (EASTBOUND) **PEORIA** 4-00174-0013 **RECONSTRUCTION - BRIDGES Illinois Routes** (ADD) PEORIA IL 29 SPUR OVER IL 6 0.4 MI W OF IL 29 ILL 6 07-11-2023 559,300 0-02177-4023 BRIDGE DECK REPAIRS **BRIDGE REPAIR** BRIDGE JOINT REPLACE/REPAIR **MAINTENANCE - BRIDGES** ILL 8 (ADD) PEORIA MOSS AVE TO MARTIN ST 07-28-2022 579.888 PEORIA PATCHING 0-02177-4004 **MAINTENANCE - PAVEMENTS**

### ILLINOIS HIGHWAY PROGRAM ACCOMPLISHMENTS FY 2023 REBUILD ILLINOIS PROGRAM - STATE PROJECTS

### **DISTRICT 4**

Route / City		County	Description	TAMP Category	Award Date	Award Cost
ILL 8 US 150 EAST PEORIA 0-02177-4011	(ADD)	TAZEWELL	E OF MAIN ST TO E OF ROSEDA LONGITUDINAL JOINT REPAIR	ALE ST	05-19-2023	355,408
0.02111 4011				MAINTENAN	CE - PAVEMENT	S
ILL 8 4-07221-0500		PEORIA	AT WALNUT CREEK 0.4 MI E OF BRIDGE DECK OVERLAY SCOUR MITIGATION	ILL 78	03-29-2023	523,800
				PRESERVATI	ON - BRIDGES	]
ILL 8 4-00145-0300		PEORIA	AT KICKAPOO CREEK 0.5 MI E C BRIDGE REPLACEMENT STRUCTURES = 1	of oak hill	07-11-2023	3,713,452
				RECONSTRU	JCTION - BRIDG	ES
ILL 8 4-00145-0340	(C/O)	PEORIA	KICKAPOO CREEK 0.5 MI E OF ( LAND ACQUISITION	OAK HILL	07-31-2022	2,141
				RECONSTRU	ICTION - BRIDG	ES
ILL 8 4-09300-0140	(C/O)	PEORIA	OVER BNSF RR AT EDWARDS LAND ACQUISITION		04-30-2023	3,109
				RECONSTRU	JCTION - BRIDG	ES
ILL 8 ILL 116 CEDAR ST EXT EAST PEORIA	(C/O)	TAZEWELL WARREN DISTRICT-WIDE	OVER TAZEWELL & PEORIA RR 29 IN EAST PEORIA LAND ACQUISITION	(TZPR) & ILL	07-31-2022	838,623
4-00052-0040				RECONSTRU	ICTION - BRIDG	ES
ILL 8 ILL 116 CEDAR ST EXT EAST PEORIA	L 116 29 IN EAST PEORIA EDAR ST EXT RR FLAGGER		(TZPR) & ILL	08-17-2022	564,630	
4-00052-0060				RECONSTRU	JCTION - BRIDG	ES
ILL 8 ILL 116 CEDAR ST EXT EAST PEORIA		TAZEWELL	OVER TAZEWELL & PEORIA RR 29 IN EAST PEORIA P.E. (PHASE II)	(TZPR) & ILL	08-16-2022	1,608,497
4-00052-0020				RECONSTRU	ICTION - BRIDG	ES

RECONSTRUCTION - BRIDGES

## ILLINOIS HIGHWAY PROGRAM ACCOMPLISHMENTS FY 2023 REBUILD ILLINOIS PROGRAM - STATE PROJECTS

Route / City		County	Description	TAMP Category	Award Date	Award Cost
ILL 9 ILL 29 ILL 29 A PEKIN 0-01332-4001	(ADD)	TAZEWELL	RR CROSSING ON ILL 29 BETW WASHINGTON ST AND MCLEAN RR CROSSING IMPROVEMENT		03-16-2023	130,000
				MISCELLANE	OUS IMPROVE	MENTS
ILL 9 0-02177-4014	(ADD)	TAZEWELL	IL 9 OVER MACKINAW RIVER 1. MACKINAW BRIDGE JOINT REPLACE/REPAI BRIDGE DECK REPAIRS		03-29-2023	371,800
				MAINTENANC	E - BRIDGES	
PEKIN INTERSECTION IMPROVE 4-02123-0001 TRAF SIGNAL INSTALLATI ADA IMPROVEMENTS		INT OF ILL 9 AND 14TH ST NEAF INTERSECTION IMPROVEMENT TRAF SIGNAL INSTALLATION ADA IMPROVEMENTS EROSION CONTROL		09-09-2022	649,720	
			EROSION CONTROL	MISCELLANE	OUS IMPROVE	MENTS
ILL 9 TREMONT 4-20670-0340	REMONT DISTRICT-WIDE LAND ACQUISITION		WCL OF TREMONT TO W OF I-1 LAND ACQUISITION	55 RAMPS	07-31-2022	66,891
				MISCELLANE	OUS IMPROVE	MENTS
ILL 9 A ILL 29 PEKIN 0-01332-4003	(ADD)	TAZEWELL	RR CROSSING ON ILL 9 BETWE 3RD ST; RR CROSSING ON ILL 2 COURT ST AND MARGARET ST RR CROSSING IMPROVEMENT		02-17-2023	125,000
				MISCELLANE	OUS IMPROVE	MENTS
ILL 17 0-02177-4006	(ADD)	MARSHALL	0.07 MI E OF 910E RD OR TR 23 CULVERT REPAIR SLOPE STABILIZATION	2	12-12-2022	567,199
				MAINTENANC	E - BRIDGES	
ILL 17 4-00143-0450	(C/O)	MARSHALL	ILLINOIS RIVER BRIDGE AT LAC BRIDGE PAINTING BRIDGE DECK OVERLAY BRIDGE REPAIR BRIDGE JOINT REPLACE/REPAI PIER REPAIR		12-12-2022	10,094,556
			NAVIGATION LIGHTNG REPAIRS BRIDGE APPROACH ROADWAY		ON - BRIDGES	1
				L		1
ILL 17 LACON 4-00143-0453	(C/O)	MARSHALL	ILLINOIS RIVER BRIDGE AT LAC P.E. (PHASE II)	CON	07-19-2022	969,055
				PRESERVATIO	ON - BRIDGES	]

## ILLINOIS HIGHWAY PROGRAM ACCOMPLISHMENTS FY 2023 REBUILD ILLINOIS PROGRAM - STATE PROJECTS

Route / City		County	Description	TAMP Category	Award Date	Award Cost
ILL 18 HENRY 4-00151-0307	(C/O)	MARSHALL	ILLINOIS RIVER BRIDGE AT HEN P.E. (PHASE I) P.E. (PHASE II)	IRY	02-09-2023	647,644
				RECONSTRU	CTION - BRIDG	ES
ILL 29 PEORIA HEIGHTS PEORIA 4-00001-2211	(C/O)	PEORIA	N OF GARDNER LN TO N OF LO PATCHING LONGITUDINAL JOINT REPAIR PARTIAL WIDTH RESURFACING		08-26-2022	1,141,394
				MISCELLANE	OUS IMPROVE	MENTS
ILL 29 CHILLICOTHE 4-07219-0400	(ADD)	PEORIA	N OF TRUITT AVE TO S OF CLO STANDARD OVERLAY ADA IMPROVEMENTS MILES = 1.30	VERDALE RD	05-19-2023	2,972,756
				REHABILITAT	ION - PAVEMEN	NTS
ILL 29 N GALENA RD PEORIA PEORIA HEIGHTS	(C/O)	PEORIA	N OF GARDNER LN TO MCCLUG IN PEORIA LAND ACQUISITION	GAGE BRIDGE	05-31-2023	906
4-80170-0202				RECONSTRU	CTION - PAVEN	IENTS
ILL 29 N GALENA RD PEORIA PEORIA HEIGHTS	(C/O)	PEORIA	N OF GARDNER LN TO MCCLUG IN PEORIA P.E. (PHASE I) P.E. (PHASE II)	GAGE BRIDGE	12-08-2022	1,180,620
4-80170-0211				RECONSTRU	CTION - PAVEN	<b>IENTS</b>
ILL 40 PEORIA	(ADD)	PEORIA	TIMBER LN TO GLEN AVE PATCHING		07-25-2023	411,540
0-02177-4020				MAINTENANC	CE - PAVEMENT	S
ILL 40 ADAMS ST JEFFERSON ST PEORIA	(ADD)	PEORIA	IL 40 (WILLIAM KUMPF BLVD) FF ST TO JEFFERSON ST; FAYETTE ADAMS ST TO JEFFERSON ST; J ST FROM FAYETTE ST TO HAMI MISCELLANEOUS	RSON ST; FAYETTE ST FROM JEFFERSON ST; AND ADAMS		47,679
4-00001-2320			MISCELLANEOUS	MISCELLANEOUS IMPROVEMENT		MENTS
ILL 40	(C/O)	PEORIA	BNSF RR S OF EDELSTEIN		08-19-2022	15,741
4-00026-0010			RR ENGINEERING	RECONSTRU	CTION - BRIDG	ES

## ILLINOIS HIGHWAY PROGRAM ACCOMPLISHMENTS FY 2023 REBUILD ILLINOIS PROGRAM - STATE PROJECTS

Route / City	County	Description	TAMP Category	Award Date	Award Cost
ILL 40 PEORIA EAST PEORIA 4-09017-3900	PEORIA TAZEWELL	BOB MICHEL BRIDGE AT ILLING BRIDGE DECK OVERLAY BRIDGE JOINT REPLACE/REPA BRIDGE REPAIR NAVIGATION LIGHTNG REPAIR MISCELLANEOUS BRIDGE APPROACH ROADWAY ADA IMPROVEMENTS	IR S	12-12-2022	24,657,000
			PRESERVATI	ON - BRIDGES	
ILL 40 PEORIA 4-09017-3920	(C/O) PEORIA TAZEWELL	BOB MICHEL BRIDGE AT ILLINC P.E. (PHASE II)	DIS RIVER	07-29-2022	816,667
4 00011 0020			PRESERVATI	ON - BRIDGES	
ILL 41 4-02919-0300	019-0300 RD CULVERT EXTENSION CULVERT REPAIR		/I N OF CAPP	06-06-2023	938,577
		SLOPE STABILIZATION	MISCELLANE	OUS IMPROVI	EMENTS
ILL 78 ILL 97 US 136 ILL 8 ILL 116 ILL 9 PEORIA PEKIN	(ADD) MASON FULTON TAZEWELL PEORIA VARIOUS	BRIDGE CLEANING VARIOUS S WITHIN DIST 4 BRIDGE CLEANING	TRUCTURES	03-29-2023	369,225
0-01292-4002			PRESERVATI	ON - BRIDGES	
ILL 78 ILL 100 0-01332-4002	(ADD) FULTON	RR CROSSING ON ILL 78 N OF RR CROSSING IMPROVEMENT		03-23-2023	40,000
			MISCELLANE	OUS IMPROVE	EMENTS
ILL 89 4-00150-0900	(ADD) PUTNAM	CLEAR CREEK TRIB 2.8 MI N O BRIDGE REPLACEMENT STRUCTURES = 1	F ILL 18	06-06-2023	1,324,192
			RECONSTRU	ICTION - BRID	GES
ILL 89 4-00150-0300	(ADD) PUTNAM	CLEAR CREEK 1.4 MI N OF ILL BRIDGE REPLACEMENT STRUCTURES = 1		06-06-2023	1,324,192
			RECONSTRU	ICTION - BRIDO	JES

EXHIBIT A

Route / City		County	Description	TAMP Category	Award Date	Award Cost
ILL 89 4-00150-0305	(C/O)	PUTNAM	CLEAR CREEK 1.4 MI N OF ILL 1 UTILITY ADJUSTMENT	8	02-15-2023	316,764
				RECONSTRU	ICTION - BRIDG	ES
ILL 91 WYOMING 0-00167-4001	(ADD)	STARK	WYOMING MAINTENANCE YARD MISCELLANEOUS	)	06-07-2023	75,000
0-00107-4001				MISCELLANE	OUS IMPROVE	MENTS
ILL 91 TOULON 4-02024-2110		STARK	ILL 93 TO ILL 17 MICROSURFACING 1 PASS MILES = 5.82		03-29-2023	559,696
				PRESERVATI	ON - PAVEMEN	TS
ILL 93 4-08821-0100		STARK	AT W FORK SPOON RIVER & E F RIVER BRIDGE DECK OVERLAY	ORK SPOON	06-06-2023	1,059,779
			BRIDGE BEOR OVEREAL	PRESERVATI	ON - BRIDGES	
ILL 96 4-03621-0100		HENDERSON	AT CAMP CREEK 0.2 MI E OF DA ECL & AT WEAVER CREEK 0.6 M LOMAX WCL BRIDGE DECK OVERLAY BRIDGE JOINT REPLACE/REPAIL BRIDGE REPAIR	II W OF	03-29-2023	1,365,000
			DRAINS (REPLACE/REPAIR)	PRESERVATI	ON - BRIDGES	

## ILLINOIS HIGHWAY PROGRAM ACCOMPLISHMENTS FY 2023 REBUILD ILLINOIS PROGRAM - STATE PROJECTS

Route / City		County	Description	TAMP Category	Award Date	Award Cost
ILL 110 ILL 336 US 136 ILL 96 ILL 94 US 34 ILL 164 ILL 164 ILL 178 US 150 ILL 17 ILL 170 ILL 17 ILL 180 ILL 97 ILL 41 US 67 ILL 61 ILL 9 ILL 95 ILL 89 ILL 89 ILL 26 ILL 29 ILL 26 ILL 29 ILL 26 ILL 21 ILL 71 ILL 91 ILL 93 ILL 135 VARIOUS LOMAX GULFPORT GALESBURG MACOMB HENRY SPARLAND LACON KEITHSBURG HENNEPIN 4-00201-2302	(ADD)	DISTRICT-WIDE HANCOCK HENDERSON HENRY KNOX MCDONOUGH MARSHALL STARK LASALLE MERCER PUTNAM WARREN VARIOUS	VARIOUS LOCATIONS BRIDGE DECK SEALING		05-19-2023	160,469
ILL 110 US 34 4-09422-0000	(C/O)	WARREN	CAMERON RD OVER US 34 BRIDGE DECK OVERLAY BRIDGE JOINT REPLACE/REPA BRIDGE REPAIR		08-26-2022 CE - BRIDGES	1,033,550
ILL 116 GERMANTOWN HILLS 0-02177-4002		TAZEWELL WOODFORD	TEN MILE CREEK RD IN EAST I MILE CREEK RD IN GERMANT( DRAINAGE MISCELLANEOUS	OWN HILLS	07-22-2022 CE - PAVEMENT	155,327 S
ILL 116 4-02123-0002	(ADD)	PEORIA	ILL 116 AT CAMERON LANE LEFT TURN LANES	MISCELLANE	07-12-2023 OUS IMPROVE	1,488,251 MENTS

## ILLINOIS HIGHWAY PROGRAM ACCOMPLISHMENTS FY 2023 REBUILD ILLINOIS PROGRAM - STATE PROJECTS

Route / City		County	Description	TAMP Category	Award Date	Award Cost
ILL 116 HARMON HWY BELLEVUE 4-08440-0120	LAND ACQUISITION				01-31-2023	4,500
4-00440-0120				RECONSTRU	CTION - BRIDG	ES
ILL 167 0-02177-4024	(ADD)	KNOX	CH 28 TO IL 180 PATCHING		07-11-2023	118,583
				MAINTENANC	CE - PAVEMENT	S
ILL 180 4-04822-0100		KNOX	AT SPOON RIVER, CADWELL CREEK 1.5 & 2 02-08-20 MI N OF WILLIAMSFIELD & BRANCH BRANDYWINE CREEK BRIDGE DECK OVERLAY BRIDGE JOINT REPLACE/REPAIR BRIDGE REPAIR		02-08-2023	1,898,891
			SCOUR MITIGATION	PRESERVATIO	ON - BRIDGES	
Other Roads &	Streets	<u>8</u>				
ADAMS ST PEORIA 4-00080-0060	(C/O)	PEORIA	OVER BNSF RR & UP RR AT WC RR ENGINEERING	L OF PEORIA	08-29-2022	18,900
4 00000 0000				RECONSTRU	CTION - BRIDG	ES
VARIOUS 0-01113-4001	(ADD)	DISTRICT-WIDE	MAINT AND REPAIR D4 TRAFFIC OVERHEAD LIGHTING & ITS FAC MISCELLANEOUS LIGHTING		04-24-2023	89,223
				MISCELLANE	EOUS IMPROVEMENTS	
VARIOUS 0-01113-4002	(ADD)	DISTRICT-WIDE	MAINT AND REPAIR D4 TRAFFIC OVERHEAD LIGHTING & ITS FAC MISCELLANEOUS		01-06-2023	43,852
			MISCELLANEOUS	MISCELLANEOUS IMPROVEMENTS		
VARIOUS 0-01213-4001	(ADD)	DISTRICT-WIDE	COVID RELIEF - ROADSIDE HAF REPAIRS GUARDRAIL	RDWARE	04-11-2023	90,495
			MEDIAN CABLE	MISCELLANE	OUS IMPROVE	MENTS
VARIOUS	(ADD)	DISTRICT-WIDE	WEED SPRAYING AT VARIOUS L	OCATIONS.	07-22-2022	138,418
0-02068-4001			WEED CONTROL		OUS IMPROVE	

## ILLINOIS HIGHWAY PROGRAM ACCOMPLISHMENTS FY 2023 REBUILD ILLINOIS PROGRAM - STATE PROJECTS

Route / City		County	Description	TAMP Category	Award Date	Award Cost
VARIOUS 0-02068-4002	(ADD)	DISTRICT-WIDE	WEED SPRAYING AT VARIOUS L' WEED CONTROL	OCATIONS.	07-11-2023	128,373
				MISCELLANE	OUS IMPROVE	MENTS
VARIOUS 0-02177-4010	(ADD)	VARIOUS	DISTRICT-WIDE PAVEMENT MAR PAVEMENT MARKING	RKINGS	03-29-2023	386,166
				MISCELLANE	OUS IMPROVE	MENTS
VARIOUS 0-02177-4018	(ADD)	DISTRICT-WIDE	MAINT AND REPAIR D4 TRAFFIC OVERHEAD LIGHTING & ITS FAC MISCELLANEOUS		01-06-2023	5,792
				MISCELLANE	OUS IMPROVE	MENTS
VARIOUS 0-02177-4021	(ADD)	VARIOUS	ELECTRICAL WORK AT VARIOUS LIGHTING MISCELLANEOUS	S LOCATIONS	07-11-2023	276,769
				MISCELLANE	OUS IMPROVE	MENTS
VARIOUS 4-00001-0023		DISTRICT-WIDE FULTON MCDONOUGH PEORIA TAZEWELL WOODFORD	MISCELLANEOUS LAND ACQUIS LAND ACQUISITION	SITION	07-31-2022	59,086
		PUTNAM		MISCELLANE	OUS IMPROVE	MENTS
VARIOUS 4-00003-1333		DISTRICT-WIDE	ON-CALL CONSTRUCTION INSPI		11-04-2022	1,000,000
4-00003-1333				1	OUS IMPROVE	MENTS
VARIOUS 4-00003-1336		DISTRICT-WIDE	ON-CALL CONSTRUCTION INSPI		02-23-2023	1,250,000
					OUS IMPROVE	MENTS
VARIOUS 4-00003-1338		DISTRICT-WIDE	ON-CALL CONSTRUCTION INSPI CONSTRUCTION ENGINEERING		03-29-2023	1,250,000
				MISCELLANE	OUS IMPROVE	MENTS
VARIOUS 4-03000-2300		DISTRICT-WIDE	ON-CALL CONSTRUCTION INSPI CONSTRUCTION ENGINEERING		11-04-2022	1,000,000
				MISCELLANE	OUS IMPROVE	MENTS
VARIOUS 0-01476-4001	(ADD)	VARIOUS	D4 HT PVMNT MRK RPR 23-10 PAVEMENT MARKING		07-22-2022	1,589,417
5 5 I FI 0 F				MISCELLANE	OUS IMPROVE	MENTS

## ILLINOIS HIGHWAY PROGRAM ACCOMPLISHMENTS FY 2023 REBUILD ILLINOIS PROGRAM - STATE PROJECTS

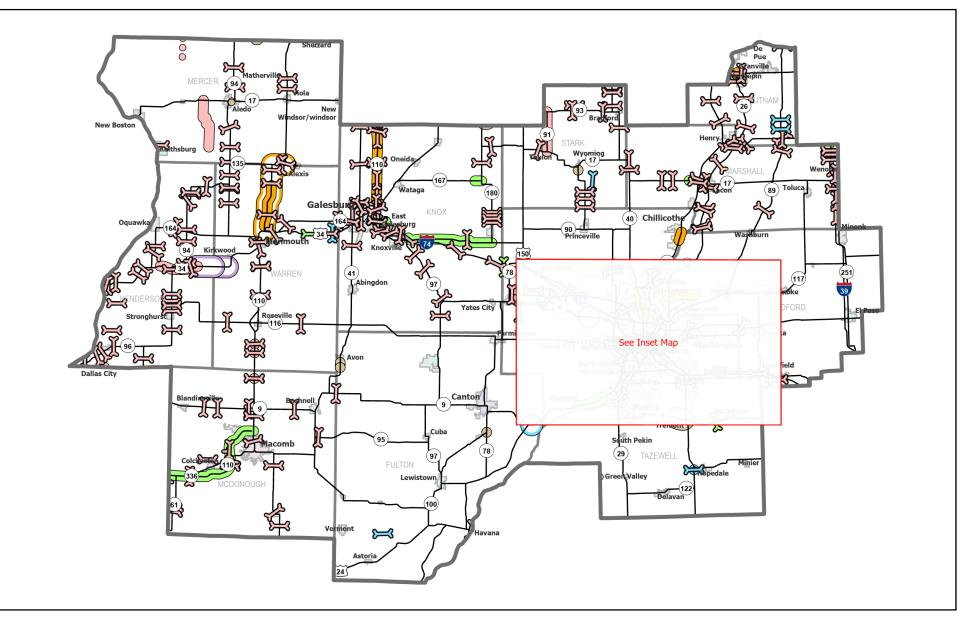
Route / City		County	Description	TAMP Category	Award Date	Award Cost
VARIOUS 4-00007-0420	(C/O)	DISTRICT-WIDE	SUBSURFACE UTILITY ENGINEE P.E. SUBSURFACE UTILITIES	ERING	07-29-2022	250,000
4 00001 0420				MISCELLANE	Eous Improve	MENTS
VARIOUS 4-00086-0950		DISTRICT-WIDE	ON-CALL ENGINEERING P.E. (PHASE I) P.E. (PHASE II)		10-06-2022	1,500,000
			P.E. SOILS (PHASE I)	MISCELLANE	EOUS IMPROVE	MENTS
VARIOUS 4-00086-0228		DISTRICT-WIDE	ON-CALL ENGINEERING P.E. (PHASE I) P.E. (PHASE II)		12-27-2022	1,500,000
			P.E. SOILS (PHASE I)	MISCELLANE	EOUS IMPROVE	MENTS
VARIOUS 4-00086-0251		DISTRICT-WIDE	ON-CALL ENGINEERING P.E. (PHASE I) P.E. (PHASE II)		08-16-2022	1,000,000
			P.E. SOILS (PHASE I)	MISCELLANE	EOUS IMPROVE	MENTS
VARIOUS 4-00086-0260		DISTRICT-WIDE	ON-CALL ENGINEERING P.E. (PHASE I) P.E. (PHASE II)		03-17-2023	1,500,000
			P.E. SOILS (PHASE I)	MISCELLANE	EOUS IMPROVE	MENTS
VARIOUS 4-00086-0261		DISTRICT-WIDE	ON-CALL ENGINEERING P.E. (PHASE I) P.E. (PHASE II)		10-13-2022	2,000,000
			P.E. SOILS (PHASE I)	MISCELLANE	EOUS IMPROVE	MENTS
VARIOUS 4-00086-0271		DISTRICT-WIDE	ON-CALL ENGINEERING P.E. (PHASE I) P.E. (PHASE II)		08-16-2022	1,500,000
			P.E. SOILS (PHASE I)	MISCELLANEOUS IMPROVEMEN		MENTS
VARIOUS 4-02300-2300	(ADD)	DISTRICT-WIDE	LOCAL ROADS CONSULTANT P.E. PROJECT MANAGERS		02-23-2023	250,000
. 02000 2000				MISCELLANE	EOUS IMPROVE	MENTS

EXHIBIT A

#### **DISTRICT 4**

Route / City	Co	ounty	Description	TAMP Category	Award Date	Award Cost
VARIOUS 4-00064-1741	DIS	STRICT-WIDE	MISCELLANEOUS SURVEY ENG PRELIMINARY ENGINEERING P.E. SURVEYS (PHASE I) P.E. SURVEYS (PHASE II) P.E. SURVEYS (ROW)	BINEERING	08-03-2022	500,000
				MISCELLANE	EOUS IMPROVEI	MENTS
VARIOUS 4-00064-1742	DIS	STRICT-WIDE	MISCELLANEOUS SURVEY ENG PRELIMINARY ENGINEERING P.E. SURVEYS (PHASE I) P.E. SURVEYS (PHASE II) P.E. SURVEYS (ROW)	BINEERING	02-17-2023	1,000,000
				MISCELLANE	EOUS IMPROVEI	MENTS
VARIOUS 4-01100-2300	DIS	STRICT-WIDE ON CALL SOIL BORINGS P.E. SOILS (PHASE I)			10-06-2022	1,000,000
			P.E. SOILS (PHASE II)	MISCELLANE	NEOUS IMPROVEMENTS	
VARIOUS 0-01873-4001	(ADD) ST/	ATE-WIDE	MAINTENANCE OF HIGH TENSI CABLE BARRIER MEDIAN CABLE	ON MEDIAN	04-11-2023	16,039
				MISCELLANE	EOUS IMPROVEI	MENTS
FAU 6800A EAST GALESBURG GALESBURG 0-02177-4025	(ADD) KN	IOX	MAIN ST FROM I-74 TO CH 9 IN GALESBURG PATCHING	EAST	07-11-2023	152,618
				MAINTENAN	CE - PAVEMENT	S

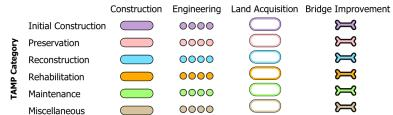
4 - 15

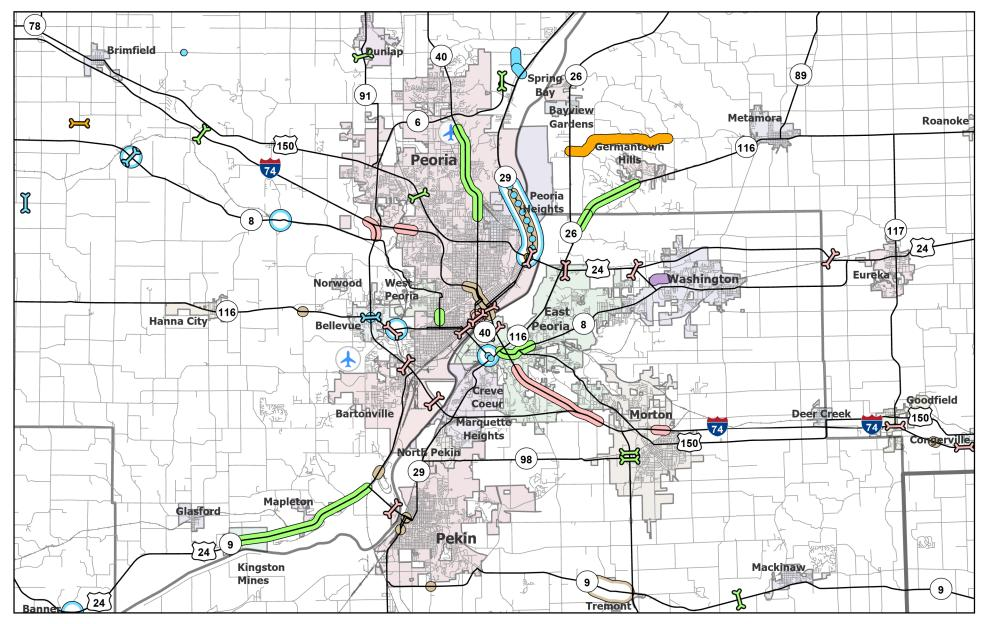




**DISTRICT 4** 

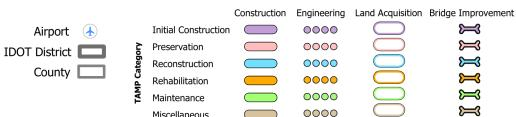
Region 3 Engineer, Kensil Garnett 401 Main Street Peoria, Illinois 61602-1111







**Region 3 Engineer, Kensil Garnett** 401 Main Street Peoria, Illinois 61602-1111



Miscellaneous

# DISTRICT FIVE PROJECTS

## ILLINOIS HIGHWAY PROGRAM ACCOMPLISHMENTS FY 2023 REBUILD ILLINOIS PROGRAM - STATE PROJECTS

Route / City		County	Description	TAMP Category	Award Date	Award Cost
Interstates						
I 55 0-00643-5001	(ADD)	MCLEAN	NW OF NORMAL NEAR I-55/I-74 GUARDRAIL	SPLIT	07-22-2022	140,128
0-00043-5001			GUARDRAIL	MISCELLANE	OUS IMPROVE	MENTS
I 55 I 74 US 51 VARIOUS BLOOMINGTON 0-01376-5001	(ADD)	CHAMPAIGN MCLEAN PIATT VARIOUS	VARIOUS LOCATIONS BRIDGE PAINTING		12-12-2022	2,159,568
0-01370-3001				PRESERVATI	ON - BRIDGES	]
I 55 VARIOUS NORMAL 5-53476-0000	(ADD)	MCLEAN	I-55 OVER WHITE OAK RD & NS OF US 51; I-55 BUS LOOP OVER CORP 0.5 MI E OF US 51 MISCELLANEOUS		05-11-2023	19,236
5-53476-0000			WIGGELLANEOUG	PRESERVATI	ON - BRIDGES	]
I 55 MC LEAN 5-53315-0000		MCLEAN	LOGAN CO LINE TO 1.8 MI S OF DESIGNED OVERLAY RESURFACING (INT-3RD) MILES = 10.67	SHIRLEY	06-02-2023	22,580,956
				REHABILITAT	ION - PAVEMEI	NTS
l 55 MC LEAN 5-53315-0101	(C/O)	MCLEAN	LOGAN CO LINE TO 1.8 MI S OF P.E. (PHASE I) P.E. (PHASE II)	SHIRLEY	01-31-2023	110,275
				REHABILITAT	ION - PAVEMEI	NTS
I 55 BUS VETERANS PKWY BLOOMINGTON NORMAL		MCLEAN	CLEARWATER AVE TO OLD ROU BLOOMINGTON/NORMAL STANDARD OVERLAY ADA IMPROVEMENTS	ITE 66 IN	05-19-2023	7,537,504
5-53043-0000			MILES = 2.23	REHABILITAT	ION - PAVEMEI	NTS
I 57 PESOTUM 5-53088-0000		CHAMPAIGN	OVER US 45 AT PESOTUM BRIDGE SUPERSTRUCTURE RE STRUCTURES = 2	PLACE	07-12-2023	7,370,308
				REHABILITAT	ION - BRIDGES	3
l 57 5-53780-0000		CHAMPAIGN	UNDER CH 17 1.8 MI E OF SADC BRIDGE REPLACEMENT STRUCTURES = 1	RUS	07-11-2023	3,830,423
				RECONSTRU	CTION - BRIDG	BES

#### ILLINOIS HIGHWAY PROGRAM ACCOMPLISHMENTS FY 2023 REBUILD ILLINOIS PROGRAM - STATE PROJECTS

#### TAMP Award Award Description Route / City County Category Date Cost I 57 (C/O) CHAMPAIGN UNDER CH 17 1.8 MI E OF SADORUS 10-28-2022 143,660 5-53780-0002 P.E. (PHASE I) P.E. (PHASE II) **REHABILITATION - BRIDGES** CHAMPAIGN UNDER KIRBY AVE W OF CHAMPAIGN 1 57 04-11-2023 293,418 CHAMPAIGN P.E. (PHASE I) 5-50050-0001 P.E. (PHASE II) **RECONSTRUCTION - BRIDGES** I 57 (C/O) CHAMPAIGN I-57: UNDER MATTIS AVE & UNDER US 150; 08-31-2022 9 I-74: UNDER MATTIS AVE 1 74 CHAMPAIGN LAND ACQUISITION 5-52954-1105 **RECONSTRUCTION - BRIDGES** I 57 (C/O) CHAMPAIGN AT I-74 INTCHG 10-13-2022 39,898 1 74 P.E. (PHASE II) CHAMPAIGN P.E. (CONSULTANT PLANS) 5-52954-0306 **RECONSTRUCTION - PAVEMENTS** I 57 (C/O) CHAMPAIGN AT I-74 INTCHG 08-31-2022 35 LAND ACQUISITION 74 1 CHAMPAIGN 5-52954-0505 **RECONSTRUCTION - PAVEMENTS** 1 72 UNDER BRIDGE ST 0.5 MI W OF MONTICELLO 09-14-2022 (C/O) PIATT 334,741 5-53234-0101 P.E. (PHASE I) P.E. (PHASE II) **REHABILITATION - BRIDGES** 1 72 PIATT UNDER BRIDGE ST 0.5 MI W OF MONTICELLO 07-12-2023 8,349,591 BRIDGE REPLACEMENT 5-53234-1000 BRIDGE APPROACH ROADWAY STRUCTURES = 1 **RECONSTRUCTION - BRIDGES** I 72 OVER I-57 W OF CHAMPAIGN 12-15-2022 32,017 (C/O) CHAMPAIGN **CHAMPAIGN** P.E. (PHASE I) P.E. (PHASE II) 5-50440-0002 **REHABILITATION - BRIDGES** 1 74 (ADD) VERMILION OAKWOOD ST TO 1.2 MI E AT OAKWOOD 07-11-2023 278,210 GUARDRAIL 0-01213-5001 MEDIAN CABLE MISCELLANEOUS IMPROVEMENTS

EXHIBIT A

Route / City		County	Description	TAMP Category	Award Date	Award Cost
l 74 I-39 ,I-55, I-74 FARMER CITY MANSFIELD 0-02177-5008	(ADD)	DEWITT PIATT	(DEWITT CO) MCLEAN CO LINE LINE; (PIATT CO) 3 MI E OF MCI TO MADDEN CREEK TRIB E OF PATCHING	LEAN CO LINE	05-19-2023	247,734
0.02111.0000				MAINTENANC	CE - PAVEMENT	S
I 74 VARIOUS DANVILLE	(ADD)	VERMILION VARIOUS	BRIDGE DECK SEALING BRIDGE DECK SEALING		03-29-2023	19,510
5-53255-3000				PRESERVATIO	ON - BRIDGES	]
l 74 0-01292-5001	(ADD)	DEWITT	OVER US 150 & NS RR & FAS 2 FARMER CITY BRIDGE JOINT REPLACE/REPA		06-02-2023	993,534
			MISCELLANEOUS	PRESERVATIO	ON - BRIDGES	]
						1
I 74 US 51 I 55 BUS		MCLEAN	I-74: 0.4 MI N OF I-55 BUS TO 0. 51 AT BLOOMINGTON; I-55 BUS N		05-19-2023	7,968,555
BLOOMINGTON 5-53448-0000			SMART OVERLAY MILES = 2.81			
				PRESERVATIO	ON - PAVEMEN	TS
l 74 VARIOUS CHAMPAIGN URBANA	(ADD)	STATE-WIDE CHAMPAIGN	PROSPECT AVE INTCHG TO LIN INTCHG LIGHTING	NCOLN AVE	07-22-2022	314,840
0-02085-5001				MISCELLANE	OUS IMPROVE	MENTS
l 74 5-53281-0000		CHAMPAIGN	RAMPS OVER I-74 AT ECL OF U BRIDGE DECK OVERLAY	JRBANA	07-12-2023	1,999,987
				PRESERVATIO	ON - BRIDGES	]
l 74 TILTON 5-53077-0103	(C/O)	VERMILION	US 150 W OF DANVILLE TO VEI IN DANVILLE P.E. (PHASE I) P.E. (PHASE II)	RMILION RIVER	10-27-2022	46,192
				RECONSTRU	CTION - PAVEN	IENTS
l 74 TILTON 5-53077-1201	(C/O)	VERMILION	0.3 MI W OF US 150 TO N&S RF US 150 TO VERMILION RIVER I RR ENGINEERING		03-17-2023	10,000
-			-	REHABILITAT	ION - PAVEMEN	NTS

EXHIBIT A

		County	Description	Category	Date	Cost
l 74 DANVILLE 5-53985-1001	(C/O)	VERMILION	OVER GRIFFIN ST & STONY CRE DANVILLE P.E. (PHASE I) P.E. (PHASE II)	EEK IN	09-21-2022	337,890
				RECONSTRUC	CTION - BRIDGE	S
U.S. Routes						
US 24 GRIDLEY CHENOA 5-53262-0000		MCLEAN	MCLEAN ST IN GRIDLEY TO 0.4 AT CHENOA MICROSURFACING 1 PASS CRACK & JOINT SEALING MILES = 7.30	MI W OF I-55	05-19-2023	644,599
				PRESERVATIO	ON - PAVEMENT	S
US 45 NEIL ST CHAMPAIGN SAVOY		CHAMPAIGN	SPRINGFIELD AVE IN CHAMPAIC RD IN SAVOY LAND ACQUISITION	GN TO CURTIS	10-31-2022	87
5-52999-0200				REHABILITATI	ON - PAVEMEN	ГЅ
US 51 QUEST DR 0-02177-5001	(ADD)	DEWITT MCLEAN	MEDIAN TURNAROUND AT MCLI CO LINE S OF HEYWORTH & AT FRONTAGE RD S OF BLOOMING STANDARD OVERLAY	QUEST DR	07-28-2022	242,701
				MAINTENANC	E - PAVEMENTS	5
US 51 WAPELLA 0-02177-5010	(ADD)	DEWITT	ILL 54 IN CLINTON TO MCLEAN ( PATCHING	COLINE	05-19-2023	165,277
0-02117-0010				MAINTENANC	E - PAVEMENTS	6
US 51 BUS NORMAL 5-52947-0000		MCLEAN	DITCH 0.1 MI N OF RAAB RD IN I CULVERT REPLACEMENT	NORMAL	03-29-2023	552,000
3-32347-0000				MISCELLANE	OUS IMPROVEM	IENTS
US 136 5-53179-0102	(C/O)	MCLEAN	AT ILL 54 SW OF BELLFLOWER LAND ACQUISITION		12-31-2022	940
				MISCELLANE	OUS IMPROVEM	IENTS
US 136 FISHER	(C/O)	CHAMPAIGN	MCLEAN CO LINE TO E OF FISH LAND ACQUISITION	ER	08-31-2022	1,422
5-53064-0202				REHABILITATI	ON - PAVEMEN	ГS

EXHIBIT A

Route / City		County	Description	TAMP Category	Award Date	Award Cost	
US 136 FISHER 5-53064-1000		CHAMPAIGN	MCLEAN CO LINE TO ECL OF FIS STANDARD OVERLAY ADA IMPROVEMENTS MILES = 6.24	SHER	07-12-2023	3,829,718	
				REHABILITAT	ION - PAVEMEN	ITS	
US 136 5-53064-0100		CHAMPAIGN	AT DITCH W OF FISHER 0.2 MI E CULVERT REPLACEMENT		07-12-2023	507,222	
				MISCELLANE	OUS IMPROVE	MENTS	
US 136 RANTOUL GIFFORD 5-52975-0000		CHAMPAIGN	MAPLEWOOD DR IN RANTOUL T ST IN GIFFORD STANDARD OVERLAY ADA IMPROVEMENTS MILES = 6.12	o e of Main	06-06-2023	4,792,214	
			WILLS - 0.12	REHABILITAT	ION - PAVEMEN	ITS	
US 136 5-52975-0200		CHAMPAIGN	AT E BRANCH SALT FORK RIVEF RANTOUL ECL BRIDGE DECK OVERLAY	R 3 MI E OF	06-06-2023	3,253	
			BRIDGE DEGR OVEREAT	PRESERVATIO	ON - BRIDGES	]	
US 136 5-53925-0100		CHAMPAIGN	0.6 & 2.2 MI E OF GIFFORD ECL LAND ACQUISITION		06-30-2023	8	
				MISCELLANE	OUS IMPROVE	MENTS	
US 150 CHAMPAIGN 0-02177-5011	(ADD)	CHAMPAIGN	PROSPECT AVE TO STATE ST IN PATCHING	I CHAMPAIGN	05-19-2023	324,673	
0-02177-5011				MAINTENANC	E - PAVEMENT	S	
US 150 ARCOLA FARMER CITY		DEWITT	MCLEAN CO LINE TO PIATT CO SMART OVERLAY MILES = 4.91	LINE	03-29-2023	1,961,614	
5-53318-0000				PRESERVATIO	ON - PAVEMEN	TS	
US 150 5-53005-0000		PIATT	DEWITT CO LINE TO WCL OF MA	ANSFIELD	05-19-2023	5,516,276	
			MILES = 5.03	REHABILITATION - PAVEMENTS			
US 150 5-53005-0200		PIATT DISTRICT-WIDE	DEWITT CO LINE TO WCL OF MA	ANSFIELD	09-30-2022	30,828	
				REHABILITAT	ION - PAVEMEN	ITS	

EXHIBIT A

Route / City		County	Description	TAMP Category	Award Date	Award Cost
US 150 US 45 CHAMPAIGN 5-53027-0100		CHAMPAIGN	PROSPECT AVE TO WRIGHT ST CHAMPAIGN P.E. (PHASE I) P.E. (PHASE II)	IN	06-02-2023	256,242
				REHABILITATI	ON - PAVEMEN	ITS
US 150 ILL 49 OGDEN 5-53172-0000	(C/O)	CHAMPAIGN	US 150: CR 2650 E TO MARKET 150 TO PRAIRIE AVE IN OGDEN DRAINAGE	ST; ILL 49: US	09-09-2022	1,718,544
0 00112 0000				MISCELLANEC	DUS IMPROVE	MENTS
US 150 ILL 49 OGDEN 5-53172-0102	(C/O)	CHAMPAIGN	W OF ILL 49 & S OF US 150 AT O LAND ACQUISITION	GDEN	07-31-2022	8,224
5-55172-0102				MISCELLANEC	OUS IMPROVE	MENTS
US 150 ST. JOSEPH 5-53138-0000		CHAMPAIGN	SALINE BRANCH 0.3 MI W OF EL ST JOSEPH BRIDGE DECK OVERLAY	.M ST W OF	02-08-2023	514,629
0-00-0000				PRESERVATIO	ON - BRIDGES	
US 150 0-01495-5001	(ADD)	EDGAR	AT MADISON ST IN PARIS TRAF SIGNAL MODERNIZATION		07-11-2023	56,318
				MISCELLANEC	OUS IMPROVE	MENTS
US 150 PARIS 5-53464-0300		EDGAR	LOWER TERRE HAUTE RD IN PA LAUREL LN E OF PARIS (INCLUE SULPHUR SPRINGS RD / COURT P.E. (PHASE I)	ING INT AT	04-14-2023	202,945
			P.E. (PHASE II)	REHABILITATI	ON - PAVEMEN	ITS
US 150 5-53163-0201		EDGAR	AT VERMILION RD INT 3.9 MI E C LAND ACQUISITION	OF PARIS ECL	06-30-2023	1,150
				MISCELLANEC	OUS IMPROVE	MENTS
Illinois Routes						
ILL 1 US 150 US 136 VARIOUS DANVILLE TILTON	(ADD)	VERMILION VARIOUS	BRIDGE DECK SEALING BRIDGE DECK SEALING		03-29-2023	41,775
5-53255-4000				PRESERVATIO	N - BRIDGES	

EXHIBIT A

Route / City	County	Description	TAMP Category	Award Date	Award Cost		
ILL 1 HOOPESTON ROSSVILLE 5-53968-0000	VERMILION	IROQUOIS CO LINE TO 0.2 MI ROSSVILLE SCL STANDARD OVERLAY COLD MILLING GUARDRAIL ADA IMPROVEMENTS MILES = 8.24	N OF	05-19-2023	6,021,867		
			REHABILITA	TION - PAVEME	NTS		
ILL 1 HOOPESTON ROSSVILLE 5-53968-0301	(C/O) VERMILION	IROQUOIS CO LINE TO 0.2 MI ROSSVILLE SCL LAND ACQUISITION	N OF	08-31-2022	26,621		
			REHABILITA	REHABILITATION - PAVEMENTS			
ILL 1 5-53968-0200	VERMILION	N FORK VERMILION RIVER 1. ROSSVILLE NCL CULVERT REPLACEMENT STRUCTURES = 1	9 MI N OF	05-19-2023	893,536		
			RECONSTRU	JCTION - BRIDO	SES		
ILL 9 BLOOMINGTON 0-02177-5007	(ADD) MCLEAN	W OF MT VERNON DR TO CA BLOOMINGTON LONGITUDINAL JOINT REPAII		07-11-2023	407,070		
			MAINTENAN	CE - PAVEMEN	ſS		
ILL 9 US 150 BLOOMINGTON 5-52974-0000	MCLEAN	ILL 122 TO WALTON DR IN BL STANDARD OVERLAY MILES = 7.07	OOMINGTON	10-24-2022	6,201,836		
5-52374-0000			REHABILITA	REHABILITATION - PAVEMENTS			
ILL 9 5-52974-0100	MCLEAN	STREAM 0.2 MI W OF JCT US BLOOMINGTON CULVERT REPAIR	150 W OF	10-24-2022	128,808		
			MAINTENAN	CE - BRIDGES			
ILL 9 US 150 BLOOMINGTON	MCLEAN	AT NS RR W OF WHITE OAK I RR CROSSING IMPROVEMEN		09-06-2022	36,317		
5-53913-0500			REHABILITA	NTS			
ILL 9 5-53374-0000	MCLEAN	0.4 MI E OF ILL 165 TO ARRO' STANDARD OVERLAY MILES = 10.01	WSMITH RD	05-19-2023	5,524,703		
			REHABILITA	TION - PAVEME	NTS		

## ILLINOIS HIGHWAY PROGRAM ACCOMPLISHMENTS FY 2023 REBUILD ILLINOIS PROGRAM - STATE PROJECTS

Route / City		County	Description	TAMP Category	Award Date	Award Cost	
ILL 9 US 150 VARIOUS BLOOMINGTON 0-00818-5001	(ADD)	MCLEAN	ILL 122 TO WALTON DR IN BLOO MILLED RUMBLE STRIP NEW SHOULDERS	DMINGTON	10-24-2022	857,883	
0-00018-3001				MISCELLANE	EOUS IMPROVE	MENTS	
ILL 10	(ADD)	PIATT	OVER MADDEN CREEK 0.5 MI E	OF LODGE	03-29-2023	243,528	
0-02177-5006			BRIDGE REPAIR	MAINTENANCE - BRIDGES			
ILL 10 0-01332-5001	(ADD)	CHAMPAIGN	AT IC RR CROSSING E OF DUNC RR CROSSING IMPROVEMENT	CAN RD	03-02-2023	150,000	
					MISCELLANEOUS IMPROVEMENTS		
ILL 10 CHAMPAIGN 5-52940-0000		CHAMPAIGN COPPER SLOUGH E OF DUNCAN BRIDGE REPLACEMENT STRUCTURES = 1		N RD	07-11-2023	1,337,000	
				RECONSTRU	JCTION - BRIDG	ES	
ILL 32 CISCO CERRO GORDO 5-53001-0000		PIATT	ILL 48 TO CERRO GORDO DESIGNED OVERLAY ADA IMPROVEMENTS MILES = 9.63		05-19-2023	7,472,926	
3-33001-0000			0.00	REHABILITAT	TION - PAVEMEN	NTS	
ILL 32 CISCO CERRO GORDO	(C/O)	PIATT	ILL 48 TO CERRO GORDO P.E. (PHASE I) P.E. (PHASE II)		01-31-2023	115,076	
5-53001-0101				REHABILITAT	TION - PAVEMEN	NTS	
ILL 49 0-02177-5002	(ADD)	VERMILION	OVER UP RR 1.8 MI N OF US 13 BRIDGE REPAIR	6	03-29-2023	731,970	
				MAINTENAN	CE - BRIDGES		
ILL 49 BROCTON	(ADD)	EDGAR	AT DRIE RR IN BROCTON RR CROSSING IMPROVEMENT		01-20-2023	281,324	
0-00850-5005				MISCELLANE	EOUS IMPROVE	MENTS	
ILL 54 DE WITT CLINTON	(C/O)	DEWITT	ILL 10 IN CLINTON TO ILL 48 P.E. (PHASE II)		08-16-2022	318,949	
5-53911-0100				REHABILITAT	TION - PAVEMEN	NTS	

EXHIBIT A

#### TAMP Award Award Route / City County Description Category Date Cost ILL 74 (ADD) VERMILION SALT FORK VERMILION RIVER W OF 02-07-2023 20,800 5-53089-0400 DANVILLE MISCELLANEOUS MAINTENANCE - PAVEMENTS ILL 130 (ADD) CHAMPAIGN ILL 130 (S) TO I-74 03-29-2023 1,609,681 UNIVERSITY AVE STANDARD OVERLAY URBANA MILES = 0.66 5-53467-1000 **REHABILITATION - PAVEMENTS Other Roads & Streets BISMARCK RD** VERMILION ILL 1 TO BOWMAN AVE 03-29-2023 2,348,964 BISMARK STANDARD OVERLAY 5-53073-0000 ADA IMPROVEMENTS MILES = 2.54 **REHABILITATION - PAVEMENTS** CATLIN / (C/O) VERMILION GEORGETOWN / INDIANOLA RD TO S OF 03-17-2023 113,693 INDIANOLA RD CATLIN 5-05860-0100 P.E. (PHASE I) P.E. (PHASE II) **REHABILITATION - PAVEMENTS** CH 12 CHAMPAIGN LONG POINT SLOUGH 0.1 MI N OF LONGVIEW 12-12-2022 434,660 **BLOCK RD** NCL BRIDGE SUPERSTRUCTURE REPLACE 5-53140-0000 STRUCTURES = 1 **REHABILITATION - BRIDGES** HOLLOWAY AVE (ADD) VERMILION AT CSX RR CROSSING IN BISMARK 02-14-2023 498,569 BISMARK **RR CROSSING IMPROVEMENT** 0-00850-5006 MISCELLANEOUS IMPROVEMENTS AT ILLINI PRAIRIE REST AREAS I-57 (ADD) CHAMPAIGN 05-22-2023 220,332 0-01770-5001 P.E. (PHASE I) P.E. (PHASE IÍ) MISCELLANEOUS IMPROVEMENTS ILL 9 MCLEAN E OF I-74 TO ROYAL POINTE DR IN 05-31-2023 55,795 (C/O) 5-53913-0103 BLOOMINGTON LAND ACQUISITION **REHABILITATION - PAVEMENTS**

EXHIBIT A

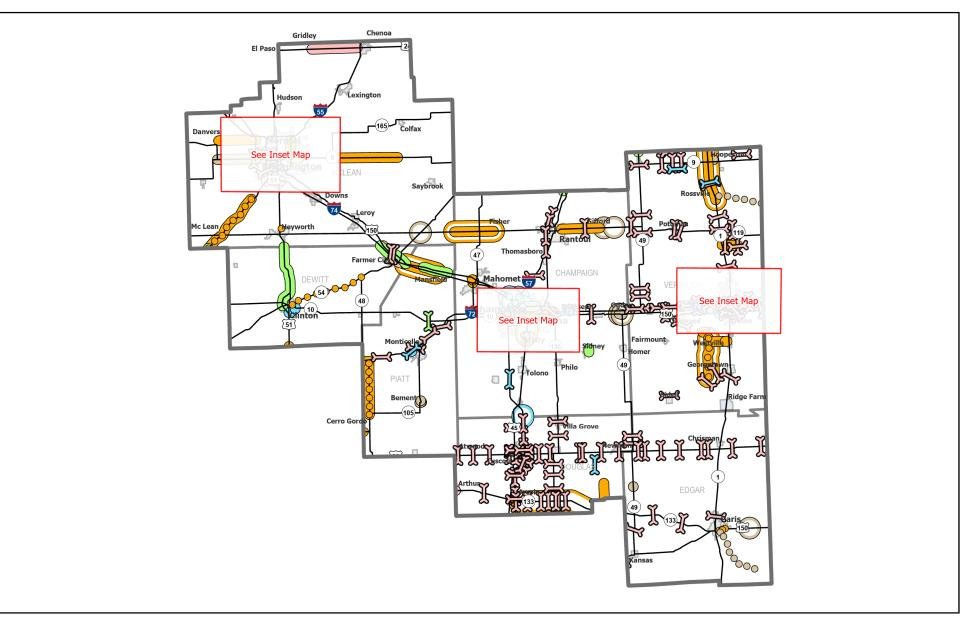
Route / City		County	Description	TAMP Category	Award Date	Award Cost
OLD US 51 5-52830-1000		MCLEAN	KICKAPOO CREEK 1 MI N OF US BRIDGE SUPERSTRUCTURE RE STRUCTURES = 1		03-29-2023	2,231,946
				REHABILITA	TION - BRIDGES	
OLD US 51 5-52830-0002	(C/O)	MCLEAN	KICKAPOO CREEK 1 MI N OF US P.E. (PHASE I) P.E. (PHASE II)	S 136	10-27-2022	147,522
			, , , , , , , , , , , , , , , , , , ,	REHABILITA	TION - BRIDGES	
ST JOSEPH RD SIDNEY 0-02177-5012	(ADD)	CHAMPAIGN	SALT FORK RIVER TO MAIN ST STANDARD OVERLAY	IN SIDNEY	05-19-2023	222,890
0-02177-3012				MAINTENAN	CE - PAVEMENT	S
VARIOUS 0-00818-5002			ONE	03-29-2023	419,500	
				MISCELLAN	EOUS IMPROVE	MENTS
VARIOUS 0-01113-5001	(ADD)	VARIOUS	WEST FIELD AREA LIGHTING REPAIRS		10-07-2022	38,552
				MISCELLAN	EOUS IMPROVE	MENTS
VARIOUS 0-01113-5002	(ADD)	VARIOUS	EAST FIELD AREA LIGHTING RE LIGHTING	PAIRS	09-14-2022	52,000
				MISCELLAN	EOUS IMPROVE	MENTS
VARIOUS 0-02068-5002	(ADD)	VARIOUS	DISTRICT-WIDE ON-CALL TREE TREE REMOVAL	REMOVAL	07-11-2023	305,750
				MISCELLAN	EOUS IMPROVE	MENTS
VARIOUS 0-02177-5003	(ADD)	DISTRICT-WIDE	DISTRICT-WIDE ON-CALL GUAF FENCE REPAIRS GUARDRAIL FENCING	RDRAIL &	07-28-2022	250,705
			MEDIAN CABLE	MISCELLAN	EOUS IMPROVE	MENTS
						1
VARIOUS 0-02177-5004	(ADD)	DEWITT MCLEAN PIATT	WEST FIELD AREA LIGHTING RI LIGHTING	EPAIRS	10-07-2022	222,643
				MISCELLAN	EOUS IMPROVE	MENTS

## ILLINOIS HIGHWAY PROGRAM ACCOMPLISHMENTS FY 2023 REBUILD ILLINOIS PROGRAM - STATE PROJECTS

Route / City		County	Description	TAMP Category	Award Date	Awarc Cos
VARIOUS 0-02177-5005	(ADD)	VARIOUS	EAST FIELD AREA LIGHTING RE LIGHTING	PAIRS	09-14-2022	197,425
0-02111-0000				MISCELLAN	Eous Improvei	MENTS
VARIOUS 5-53255-1000	(ADD)	DOUGLAS VERMILION VARIOUS	BRIDGE DECK SEALING BRIDGE DECK SEALING		03-29-2023	23,644
		VARIOUS		PRESERVAT	ION - BRIDGES	
VARIOUS (AD 5-53255-2000	(ADD)	DOUGLAS VERMILION EDGAR	BRIDGE DECK SEALING BRIDGE DECK SEALING		03-29-2023	78,40
		VARIOUS		PRESERVAT	ION - BRIDGES	
VARIOUS 5-50790-0623	(C/O)	DISTRICT-WIDE	ON-CALL ENGINEERING CONSTRUCTION ENGINEERING		09-14-2022	300,00
				MISCELLAN	Eous Improvei	MENTS
VARIOUS (C/O) 5-50790-1800	(C/O)	)) DISTRICT-WIDE	ON-CALL ENGINEERING P.E. (PHASE I) P.E. (PHASE II)		08-19-2022	500,00
				MISCELLAN	Eous Improvei	MENTS
VARIOUS 5-50790-0624		DISTRICT-WIDE	ON-CALL ENGINEERING CONSTRUCTION ENGINEERING		03-31-2023	1,000,00
				MISCELLAN	EOUS IMPROVEI	MENTS
VARIOUS 5-92060-2500		DISTRICT-WIDE CHAMPAIGN	MISCELLANEOUS LAND ACQUIS	SITION	10-31-2022	17,78
				MISCELLAN	Eous Improvei	MENTS
VARIOUS 0-01826-5001	(ADD)	VARIOUS	D-5 REFLECTOR REPL 23-20 RAISED PAVEMENT MARKERS		12-19-2022	954,53
				MISCELLAN	Eous Improvei	MENTS
VARIOUS 0-02068-5001	(ADD)	VARIOUS	DISTRICT WIDE WEED SPRAYIN WEED CONTROL	G	02-08-2023	133,42
				MISCELLAN	Eous Improvei	MENTS
D-01873-5001 CABLE BARRIER		MAINTENANCE OF HIGH TENSIC CABLE BARRIER MEDIAN CABLE	ON MEDIAN	07-28-2022	176,00	
				MISCELLAN	EOUS IMPROVEI	MENTS

EXHIBIT A

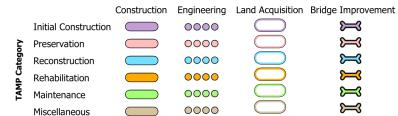
Route / City	County	Description	TAMP Category	Award Date	Award Cost
FAI 74 4 17.790 FAI 74 4 17.170 FAI 74 4 16.960 FAI 74 4 17.620 URBANA 5-53467-0000	CHAMPAIGN	ILL 130 (S) TO I-74 STANDARD OVERLAY MILES = 2.09		03-29-2023	682,802
			REHABILITA	TION - PAVEMEN	ITS

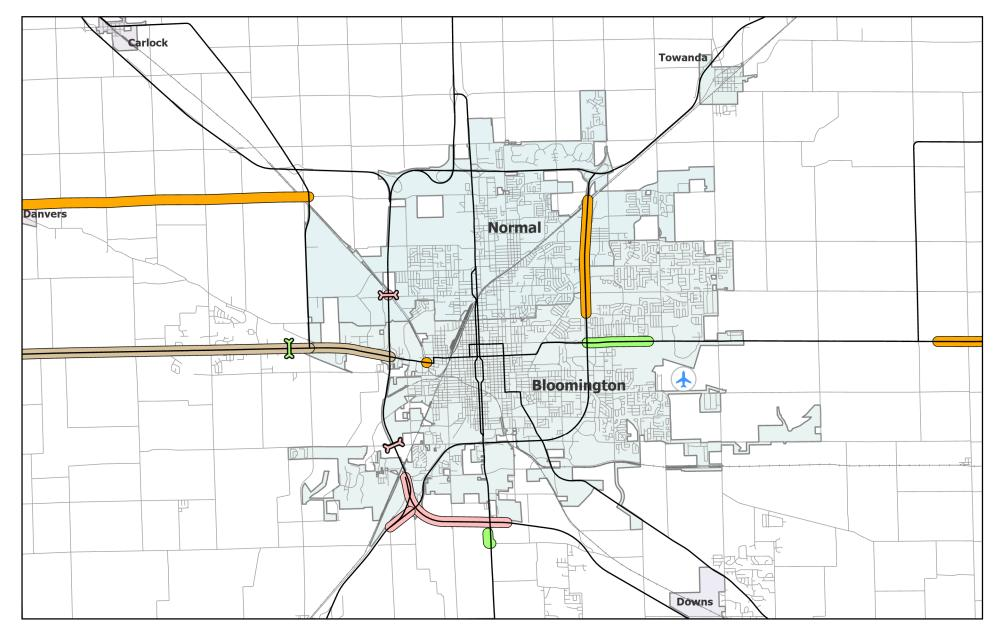




# **DISTRICT 5**

Region 3 Engineer, Kensil Garnett State Highway Building Route 133 West - PO Box 610 Paris, Illinois 61944-0610





#### Airport 🔥

Construction Engineering Land Acquisition Bridge Improvement

## **DISTRICT 5**

**BLOOMINGTON - NORMAL AND VICINITY** 

Region 3 Engineer, Kensil Garnett State Highway Building Route 133 West - PO Box 610 Paris, Illinois 61944-0610 Initial Construction
 Preservation

Reconstruction Rehabilitation Maintenance

Miscellaneous

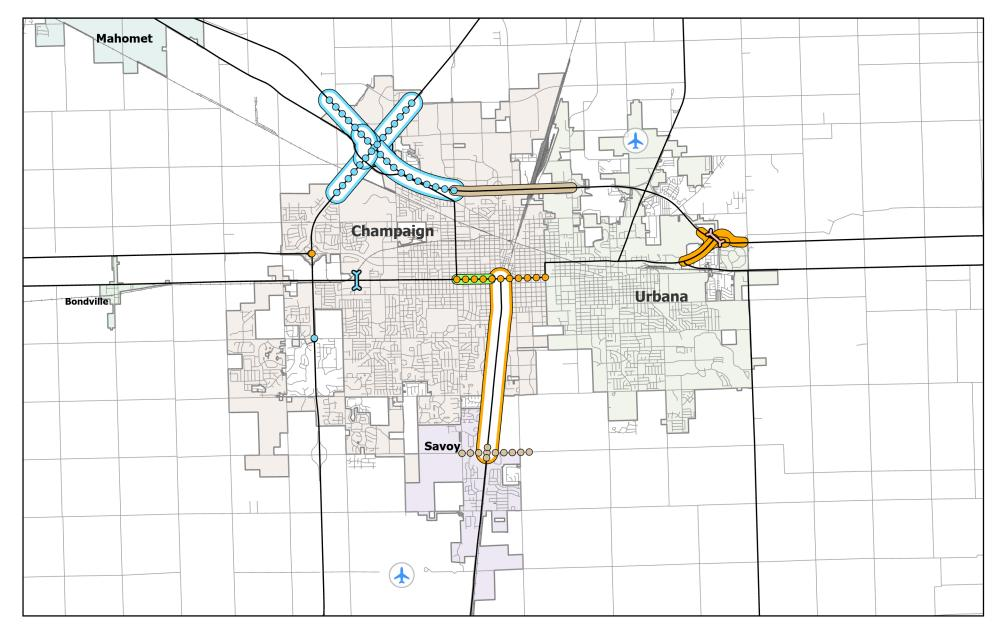
iction 
tion 
ince

 $\square$ 

 $\overline{}$ 

0000

IIIIII



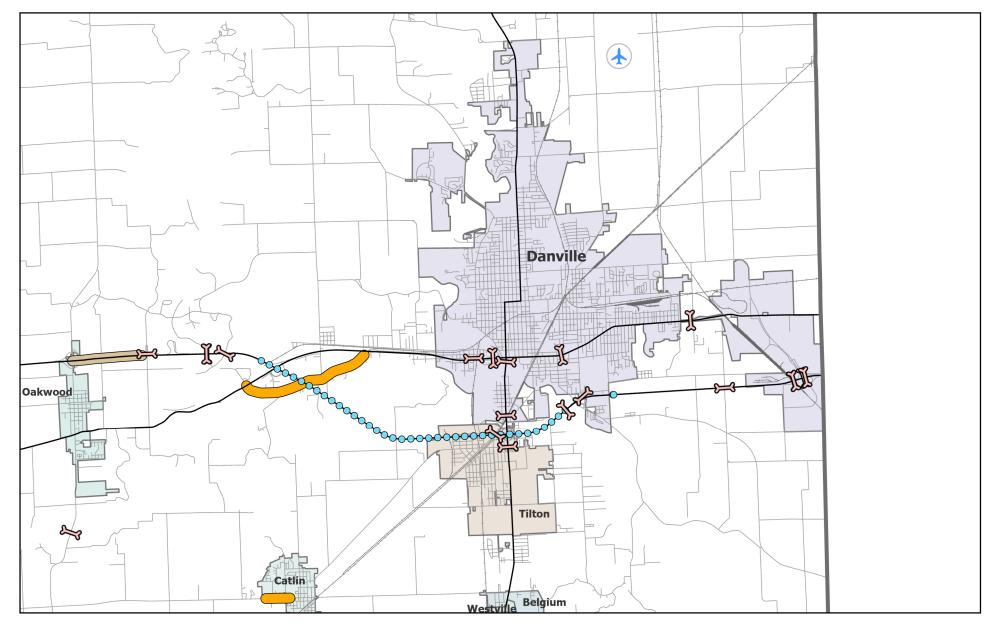
# **DISTRICT 5**

**CHAMPAIGN - URBANA AND VICINITY** 

Region 3 Engineer, Kensil Garnett State Highway Building Route 133 West - PO Box 610 Paris, Illinois 61944-0610

Construction Engineering Land Acquisition Bridge Improvement

Airport		Initial Construction	0000		¥
County	<u>۲</u>	Preservation	0000	$\bigcirc$	¥
	ateg	Reconstruction	$\bigcirc \bigcirc \bigcirc \bigcirc \bigcirc \bigcirc$	$\bigcirc$	⋛
	P Ca	Rehabilitation	$\bigcirc \bigcirc \bigcirc \bigcirc \bigcirc \bigcirc$	$\bigcirc$	≍
	TAM	Maintenance	0000	$\bigcirc$	¥
		Miscellaneous	0000	$\bigcirc$	¥





# DISTRICT SIX PROJECTS

## ILLINOIS HIGHWAY PROGRAM ACCOMPLISHMENTS FY 2023 REBUILD ILLINOIS PROGRAM - STATE PROJECTS

			DISTRICT			
Route / City		County	Description	TAMP Category	Award Date	Award Cost
Interstates						
I 55 WHITE CITY 0-01376-6001	(ADD)	MACOUPIN	UNDER STAUNTON RD, SBI 16 (1 66/WILLIAMSON RD), TR 457 (TII AND ILL 138 BRIDGE PAINTING	OLD US MBER RD),	12-19-2022	997,209
			BRIDGE FAINTING	PRESERVAT	ION - BRIDGES	
I 55 0-01770-6001	(ADD)	MONTGOMERY	COALFIELD REST AREA (NB & S WAGGONER MISCELLANEOUS	B) S OF	01-24-2023	47,393
			MISCELLANEOUS	MISCELLAN	EOUS IMPROVEI	MENTS
I 55 0-01770-6002	(ADD)	MONTGOMERY	COALFIELD REST AREA S OF W. (NB & SB) P.E. (PHASE I)	AGGONER	08-01-2022	1,655,200
			P.E. (PHASE II)	MISCELLAN	EOUS IMPROVEI	MENTS
I 55 0-01770-6003	(ADD)	SANGAMON	RAIL SPLITTER REST AREA N OI SPRINGFIELD REST AREA IMPROVEMENT	F	01-04-2023	183,000
				MISCELLAN	EOUS IMPROVEI	MENTS
I 55 SHERMAN 0-02068-6001	(ADD)	SANGAMON	RAILSPLITTER REST AREA (NB & TREE REMOVAL FENCING	& SB)	01-18-2023	328,255
			MISCELLANEOUS	MISCELLAN	Eous Improvei	MENTS
I 55 SHERMAN WILLIAMSVILLE	(ADD)	SANGAMON	SHERMAN INTCHG NB EXIT TO I LINE PATCHING	LOGAN CO	07-22-2022	704,932
0-02177-6004				MAINTENAN	CE - PAVEMENT	S
I 55 WHITE CITY	(ADD)	MACOUPIN MONTGOMERY	VARIOUS LOCATIONS IN MACOU MONTGOMERY COUNTIES	JPIN &	07-22-2022	732,944
0-02177-6009			DRAINAGE	MAINTENAN	CE - PAVEMENT	S
l 55 0-02177-6016	(ADD)	MACOUPIN	UNDER TR 457 (TIMBER RD) 3.1 MADISON CO LINE BRIDGE DECK REPAIRS	MI N OF	08-25-2022	163,426
				MAINTENAN	CE - BRIDGES	

## ILLINOIS HIGHWAY PROGRAM ACCOMPLISHMENTS FY 2023 REBUILD ILLINOIS PROGRAM - STATE PROJECTS

Route / City		County	Description	TAMP Category	Award Date	Award Cost
I 55 I 72 SPRINGFIELD DIVERNON SHERMAN WILLIAMSVILLE 0-02177-6022	(ADD)	SANGAMON	VARIOUS LOCATIONS ALONG I- SANGAMON COUNTY PATCHING	55 AND I-72 IN	02-08-2023	671,886
				MAINTENANC	E - PAVEMEN	ſS
l 55 0-02177-6027	(ADD)	LOGAN	OVER ILL 10 / UP RR W OF LINC DEPARTURE ROADWAY) PATCHING	COLN (SB	08-23-2023	146,565
				MAINTENANC	E - PAVEMEN	ſS
l 55 BROADWELL ELKHART ATLANTA 0-02177-6028	(ADD)	LOGAN	VARIOUS LOCATIONS ALONG I- COUNTY PATCHING	55 IN LOGAN	07-11-2023	520,000
0-02177-0028				MAINTENANC	E - PAVEMEN	ſS
I 55 6-00717-0000	(ADD)	MONTGOMERY	0.6 MI N OF ILL 108 TO 1.3 MI S O WAGGONER DESIGNED OVERLAY RESURFACING (INT-3RD) RAMP REPAIR COLD MILLING PATCHING	OF	12-12-2022	17,352,348
			MILES = 6.71	REHABILITAT	ION - PAVEMEI	NTS
l 55 0-01770-6004	(ADD)	MONTGOMERY	COALFIELD REST AREA S OF W SANITARY SEWER		01-13-2023	6,402
				MISCELLANE	OUS IMPROVE	MENTS
l 55 6-00251-0000		MONTGOMERY	1.3 MI S OF WAGGONER TO MA CREEK 0.4 MI S OF CH 17 (MINE FARMERSVILLE INTCHG STANDARD OVERLAY RESURFACING (INT-3RD) COLD MILLING PATCHING MILES = 5.45		02-08-2023	13,803,024
			MILLO - 5.45	REHABILITAT	ION - PAVEMEI	NTS
l 55 6-01044-0000		MONTGOMERY	UNDER CH 16 E OF WAGGONEF BRIDGE NEW DECK BRIDGE WIDENING BRIDGE REPAIR MISCELLANEOUS STRUCTURES = 1	R	02-08-2023	2,228,779
				REHABILITAT	ION - BRIDGES	6

EXHIBIT A

Route / City		County	Description	TAMP Category	Award Date	Award Cost
I 55 6-00251-0100		MONTGOMERY	UNDER TR 37 (MORRISONVILL FARMERSVILLE BRIDGE NEW DECK BRIDGE WIDENING BRIDGE REPAIR SLOPEWALL REPAIR MISCELLANEOUS STRUCTURES = 1		02-08-2023	2,439,020
				REHABILITAT	ION - BRIDGES	
I 55 6-01043-0000		MONTGOMERY	UNDER CH 17 (MINE AVE) AT F INTCHG BRIDGE NEW DECK BRIDGE PAINTING BRIDGE REPAIR	ARMERSVILLE	02-08-2023	6,313,288
			STRUCTURES = 1	REHABILITAT	ION - BRIDGES	]
I 55 I 72 US 36 SPRINGFIELD WILLIAMSVILLE SHERMAN 6-76600-0308	(C/O)	SANGAMON	I-55: 0.1 MI N OF TORONTO RD SPRINGFIELD TO 2.7 MI S OF I WILLIAMSVILLE; I-72/US 36: 0.2 (VETERANS PKWY) IN SPRING E OF OLD US 36 / MECHANICS SPRINGFIELD P.E. (PHASE I)	LL 123 IN 2 MI W OF ILL 4 FIELD TO 0.1 M	09-21-2022	1,924,198
0-70000-0000				RECONSTRU	CTION - PAVEN	IENTS
l 55 SPRINGFIELD 6-01464-0000		SANGAMON	0.5 MI N OF I-72 (CLEARLAKE A OF SANGAMON AVE IN SPRING SMART OVERLAY RESURFACING (INT-4TH) COLD MILLING PATCHING FOG SEAL MILES = 5.14	GFIÉLD		2,703,496
				PRESERVATIO	ON - PAVEMEN	IS
l 55 6-01473-0000		LOGAN	SANGAMON CO LINE TO 0.5 M (700 ST) AT ELKHART INTCHG SMART OVERLAY RESURFACING (INT-3RD) COLD MILLING FOG SEAL MILES = 3.05	I S OF CH 10	02-08-2023	3,806,737
				PRESERVATI	ON - PAVEMEN	TS
l 55 ELKHART 6-01474-0000		LOGAN	0.5 MI S TO 1.7 MI N OF CH 10 ELKHART INTCHG DESIGNED OVERLAY RESURFACING (INT-3RD) COLD MILLING RAMP REPAIR PATCHING MILES = 4.30	(700 ST) AT	02-08-2023	3,038,968
				REHABILITAT	ION - PAVEMEN	ITS

#### DISTRICT 6

Route / City		County	Description	TAMP Category	Award Date	Award Cost
I 55 ELKHART 6-00315-0100		LOGAN	UNDER CH 10 (700 ST) W OF EL BRIDGE NEW DECK BRIDGE REPAIR SLOPEWALL REPAIR STRUCTURES = 1	KHART	02-08-2023	10,729,847
				REHABILITATI	ION - BRIDGES	3
I 55 BUS LINCOLN 0-00850-6001	(ADD)	LOGAN	IC RR 0.2 MI N OF ILL 10 / 121 (K LINCOLN RR CROSSING IMPROVEMENT	EOKUK ST) IN	03-10-2023	48,635
				MISCELLANE	OUS IMPROVE	EMENTS
I 55 BUS 6TH ST STEVENSON DR SPRINGFIELD SOUTHERN VIEW 6-00240-0205	(C/O)	SANGAMON DISTRICT-WIDE	I-72 TO 0.1 MI N OF STEVENSO SPRINGFIELD LAND ACQUISITION	N DR IN	11-30-2022	228,285
				RECONSTRU	CTION - PAVE	MENTS
I 55 BUS I 55 BUSA 6TH ST 5TH ST SPRINGFIELD	(C/O)	SANGAMON	0.1 MI N OF STEVENSON DR TO STANFORD AVE IN SPRINGFIEL LAND ACQUISITION		10-31-2022	1,484
6-00291-0106				RECONSTRU	CTION - PAVE	MENTS
I 55 BUS ILL 29 PEORIA RD SPRINGFIELD 6-00553-0000		SANGAMON	I-55 BUS/ILL 29 (PEORIA RD): SA TO VETERANS PKWY; I-55 BUS VETERANS PKWY TO ARDMORI AVE/SANDHILL RD IN SPRINGFI SIDEWALKS LIGHTING	(PEORIA RD): E	01-17-2023	2,395,469
			ADA IMPROVEMENTS	MISCELLANEOUS IMPROVEMENTS		
I 55 BUS LINCOLN PKWY LINCOLN 6-01497-0000		LOGAN VARIOUS	I-55 BUS: W OF I-55 INTCHG SW TO 5TH ST IN LINCOLN; LINCOI BUS (5TH ST) TO 0.1 MI N OF ILI LINCOLN CRACK & JOINT SEALING	LN PKWY: I-55	02-08-2023	42,871
			UNDER JUINT SEALING	PRESERVATIO	ON - PAVEMEN	ITS
l 72 0-01292-6001	(ADD)	SANGAMON	SANGAMON RIVER E OF SPRIN BRIDGE PAINTING		12-12-2022 DN - BRIDGES	947,956
				I NEGERVAII		

EXHIBIT A

# ILLINOIS HIGHWAY PROGRAM ACCOMPLISHMENTS FY 2023 REBUILD ILLINOIS PROGRAM - STATE PROJECTS

Route / City	Co	ounty	Description	TAMP Category	Award Date	Award Cost
l 72 0-01292-6002	(ADD) PIK VA	KE ARIOUS	ILLINOIS RIVER BRIDGES IN VAL BRIDGE CLEANING		02-08-2023	24,000
				PRESERVATIO	ON - BRIDGES	
l 72 0-01376-6002	(ADD) SA	ANGAMON	UNDER CH 10 (WAVERLY RD) N BERLIN BRIDGE PAINTING		02-08-2023	336,500
				PRESERVATIO	ON - BRIDGES	
l 72 0-01376-6004	(ADD) SA	ANGAMON	UNDER CH 33 (DYE RD) S OF ILI BRIDGE PAINTING		03-29-2023 DN - BRIDGES	325,720
				PRESERVATIO	JN - BRIDGES	
l 72 0-01376-6005	(ADD) SA	ANGAMON	UNDER 13.5W (BERLIN/LINK RD) BERLIN BRIDGE PAINTING	) N OF NEW	05-19-2023	166,300
				PRESERVATIO	ON - BRIDGES	
l 72 0-02177-6006	(ADD) MC	ORGAN	MAUVAISE TERRE CREEK 0.6 M 104 SE OF JACKSONVILLE	I SW OF ILL	12-12-2022	156,205
			BRIDGE REPAIR	MAINTENANC	E - BRIDGES	
l 72 0-02177-6013	(ADD) MC	ORGAN	SCOTT CO LINE TO US 67 S OF JACKSONVILLE		08-25-2022	649,335
			PATCHING	MAINTENANC	E - PAVEMENTS	
I 72 I 172 ILL 110 0-02177-6014	(ADD) AD Pił		I-72: I-172 TO 1 MI E OF ILL 96; I- 1.5 MI N OF ADAMS / PIKE CO LI PATCHING		08-25-2022	349,600
0-02177-0014				MAINTENANC	E - PAVEMENTS	
l 72 0-02177-6017	(ADD) SA	ANGAMON	UNDER CH 10 (WAVERLY RD) & CREST RD) BRIDGE REPAIR	TR 171 (OAK	08-25-2022	235,723
				MAINTENANC	E - BRIDGES	
l 72 0-02177-6018	(ADD) MC	ORGAN	UNDER TR 232 (FOX LN / GINDE 284 (MATSON RD) E OF JACKSO BRIDGE REPAIR		12-12-2022	133,869
				MAINTENANC	E - BRIDGES	

# ILLINOIS HIGHWAY PROGRAM ACCOMPLISHMENTS FY 2023 REBUILD ILLINOIS PROGRAM - STATE PROJECTS

Route / City	County	Description	TAMP Category	Award Date	Award Cost
l 72 0-02177-6029	(ADD) MORGAN	OVER ICG RR 0.5 MI E OF ILL 26 JACKSONVILLE BRIDGE REPAIR	7 S OF	07-11-2023	161,000
			MAINTENANC	CE - BRIDGES	
I 72 6-01063-0000	PIKE	MARK TWAIN MEMORIAL BRIDG MISSISSIPPI RIVER IN HANNIBA BRIDGE REPAIR BRIDGE JOINT REPLACE/REPAII PIER REPAIR	L	05-02-2023	Cost 161,000 580,000 1,898,299 1,856,248 2,757,903 222,900
			PRESERVATI	ON - BRIDGES	
l 72 6-01507-0000				12-12-2022	1,898,299
		BRIDGE PAINTING	PRESERVATI	ON - BRIDGES	]
l 72 6-00837-0000	ΡΙΚΕ	WALNUT CREEK / SPRAGUE DIT OF ILL 96 BRIDGE DECK OVERLAY BRIDGE PAINTING BRIDGE JOINT REPLACE/REPAII BRIDGE REPAIR		12-12-2022	1,856,248
			PRESERVATI	ON - BRIDGES	]
l 72 6-00324-0100	SCOTT	OVER TR 55 (W PHILLIPS FERR) & DRAINAGE DITCH 1.2 MI E OF BRIDGE DECK OVERLAY BRIDGE PAINTING BRIDGE JOINT REPLACE/REPAIL BRIDGE REPAIR	PIKÉ CO LINE		2,757,903
		MISCELLANEOUS	PRESERVATI	ON - BRIDGES	]
l 155 0-01376-6003	(ADD) LOGAN	UNDER TR 79 (1950TH ST) 1.9 M BRIDGE PAINTING	II N OF I-55	02-08-2023	222,900
0-01370-0003			PRESERVATI	ON - BRIDGES	]
I 172 ILL 110	(ADD) ADAMS	AT ILL 96 INTCHG SE OF QUINC' DRAINAGE	Y	07-11-2023	77,640
0-02177-6025			MAINTENANO	CE - PAVEMENT	S

# ILLINOIS HIGHWAY PROGRAM ACCOMPLISHMENTS FY 2023 REBUILD ILLINOIS PROGRAM - STATE PROJECTS

#### TAMP Award Award Description Route / City County Category Date Cost U.S. Routes MISSISSIPPI RIVER BRIDGES IN KEOKUK AND 02-08-2023 US 24 (ADD) ADAMS 75.392 US 24 A HANCOCK QUINCY US 136 VARIOUS **BRIDGE CLEANING** QUINCY HAMILTON 0-01292-6003 **PRESERVATION - BRIDGES** QUINCY BAYVIEW BRIDGE AT MISSISSIPPI US 24 A ADAMS 05-19-2023 1,077,024 QUINCY RIVER 6-01030-0000 P.E. (BRIDGE INSPECTION) MISCELLANEOUS IMPROVEMENTS US 67 (ADD) CASS ILLINOIS RIVER BRIDGES IN BEARDSTOWN, 02-08-2023 58,608 ILL 100 MORGAN FLORENCE, AND MEREDOSIA BRIDGE CLEANING ILL 104 PIKE ILL 106 SCOTT 0-01292-6004 VARIOUS **PRESERVATION - BRIDGES** US 67 (C/O) SCHUYLER ILLINOIS RIVER BRIDGE AT BEARDSTOWN 09-30-2022 42,303 ILL 100 CASS LAND ACQUISITION BEARDSTOWN 6-00236-0302 **RECONSTRUCTION - BRIDGES Illinois Routes** OVER OLD IC RR 0.3 MI N OF I-72 IN 07-11-2023 ILL 4 (ADD) SANGAMON 175,000 SPRINGFIELD SPRINGFIELD **BRIDGE REPAIR** 0-02177-6030 MAINTENANCE - BRIDGES (ADD) MACOUPIN MACOUPIN CREEK SE OF CARLINVILLE 07-11-2023 ILL 4 172,172 0-02177-6032 **BRIDGE DECK REPAIRS MAINTENANCE - BRIDGES** SANGAMON SUGAR CREEK 3.4 MI S OF ILL 104 12-12-2022 441,013 11 4 6-01506-0000 BRIDGE DECK OVERLAY **PRESERVATION - BRIDGES**

EXHIBIT A

Route / City		County	Description	TAMP Category	Award Date	Award Cost
ILL 4 6-01059-0000		MACOUPIN	0.1 MI N OF ALLEN RD TO S OF CARLINVILLE DESIGNED OVERLAY COLD MILLING PATCHING DRAINAGE	F HAIG RD N OF	03-29-2023	4,690,453
			MILES = 5.69	REHABILITAT	ION - PAVEMEI	NTS
ILL 4 6-01059-0050		MACOUPIN	HURRICANE CREEK 0.9 MI N C BRIDGE DECK OVERLAY	F CARLINVILLE	03-29-2023	389,861
0-01003-0000			BRIDGE DEGROVERENT	PRESERVATIO	ON - BRIDGES	]
ILL 10(C/O)LOGANILL 29 IN MASON CITYCHESTNUT STMASONCO LINEMASON CITYLAND ACQUISITION6-00274-0004		11 E OF LOGAN	08-31-2022	2,626		
				REHABILITAT	ION - PAVEMEI	NTS
ILL 10 MASON CITY 6-01484-0000		MASON LOGAN VARIOUS	W OF PRICE AVE IN MASON CI OF LOGAN CO LINE CRACK & JOINT SEALING	TY TO 0.1 MI E	02-08-2023	30,151
0-01404-0000		VARIOUU	ON A CONTROLALING	PRESERVATIO	ON - PAVEMEN	TS
ILL 16 SHIPMAN 6-00286-0003	(C/O)	MACOUPIN	JERSEY CO LINE TO ROSE LN P.E. (PHASE II) P.E. (CONSULTANT PLANS)	IN SHIPMAN	05-05-2023	922,296
				REHABILITAT	ION - PAVEMEI	NTS
ILL 16 SHIPMAN 6-00286-0004	(C/O)	MACOUPIN	JERSEY CO LINE TO ROSE LN LAND ACQUISITION	IN SHIPMAN	08-31-2022	13,335
0-00200-0004				REHABILITAT	ION - PAVEMEI	NTS
ILL 16 6-00390-0000	(C/O)	MACOUPIN	PIASA CREEK 0.2 MI W OF PIA BRIDGE REPLACEMENT STRUCTURES = 1	SA	01-04-2023	2,176,025
			STRUCTURES - 1	RECONSTRU	CTION - BRIDG	ES
ILL 16 6-00391-0000	(C/O)	MACOUPIN	PIASA CREEK 3.1 MI W OF SHI BRIDGE REPLACEMENT DRAINAGE	PMAN	01-04-2023	1,764,732
			STRUCTURES = 1	RECONSTRU	CTION - BRIDG	ES

EXHIBIT A

Route / City		County	Description	TAMP Category	Award Date	Award Cost
ILL 16 6-00205-0000	(C/O)	MONTGOMERY	DITCH 2.1 MI E & S FORK SANG 2.4 MI E OF ELM ST IN NOKOMIS BRIDGE REPLACEMENT CULVERT REPAIR STRUCTURES = 1		07-25-2023	1,148,636
				RECONSTRU	CTION - BRIDG	ES
ILL 16 6-00207-0000	(C/O)	MONTGOMERY	SANGAMON CREEK AT WCL OF BRIDGE REPLACEMENT STRUCTURES = 1	OHLMAN	07-25-2023	2,463,324
				RECONSTRU	CTION - BRIDG	ES
ILL 16 6-00514-0000	(C/O)	CHRISTIAN	DITCH 0.3 MI NE OF MONTGOM CULVERT (NEW) STRUCTURES = 1	ERY CO LINE	07-25-2023	1,273,039
					TRUCTION - B	RIDGES
ILL 29 0-02177-6031	(ADD)	SANGAMON	S FORK SANGAMON RIVER SE SPRINGFIELD BRIDGE DECK REPAIRS	OF	07-11-2023	213,682
				MAINTENANC	E - BRIDGES	
ILL 29 ILL 111 6-01072-0000	(ADD)	SANGAMON MACOUPIN	ILL 29: 0.2 MI SE OF I-55 E OF SI ILL 111: AT CHESTERFIELD RD 2 OF CHESTERFIELD		08-25-2022	29,259
			GUARDRAIL	MISCELLANE	OUS IMPROVE	MENTS
ILL 29 DIRKSEN PKWY SPRINGFIELD		SANGAMON	RIDGE AVE TO LINDEN AVE IN S CRACK & JOINT SEALING	PRINGFIELD	03-29-2023	22,444
6-01503-0000				PRESERVATIO	ON - PAVEMEN	TS
ILL 29 6-00422-0300		CHRISTIAN	MAIN DRAINAGE DITCH 1.8 MI N BRIDGE REPLACEMENT STRUCTURES = 1	IW of Pana	06-06-2023	2,211,000
			STRUCTURES - T	RECONSTRU	CTION - BRIDG	ES
ILL 48 HARVEL PALMER MORRISONVILLE 6-00693-0000		CHRISTIAN	0.4 MI SW OF S FORK SANGAM OF TAYLORVILLE TO MONTGON DESIGNED OVERLAY COLD MILLING ADA IMPROVEMENTS DRAINAGE		07-11-2023	10,483,427
			MILES = 14.02	REHABILITAT	ION - PAVEMEN	NTS

EXHIBIT A

Route / City		County	Description	TAMP Category	Award Date	Award Cost
ILL 54 SPAULDING 0-02068-6002	(ADD)	SANGAMON	LOGAN CO LINE TO PRIMROSE SPAULDING (INTERMITTENT LC ALONG NW SIDE OF IL 54) TREE REMOVAL MISCELLANEOUS		07-11-2023	415,940
				MISCELLANE	OUS IMPROVE	MENTS
ILL 54 6-00900-0000		SANGAMON	LOGAN CO LINE TO 0.2 MI E OF SCHOOL RD DESIGNED OVERLAY COLD MILLING DRAINAGE MILES = 5.25	PRAIRIE	05-19-2023	2,478,247
				REHABILITAT	ION - PAVEMEI	NTS
ILL 54 SANGAMON AV SPRINGFIELD 6-01464-0100		SANGAMON	ILL 54: 0.2 MI S OF GATLIN DR T SANGAMON AVE: IC RR 0.3 MI V 0.1 MI E OF COLT RD IN SPRING STANDARD OVERLAY COLD MILLING PATCHING FOG SEAL MILES = 1.18	V OF I-55 TO	07-25-2023	1,893,537
				REHABILITAT	ION - PAVEMEI	NTS
ILL 57 6-73450-0103	(C/O)	ADAMS	MILL CREEK AT MARBLEHEAD P.E. (CONSULTANT PLANS) P.E. (PHASE I)		01-27-2023	303,307
				RECONSTRU	JCTION - BRIDG	<b>ES</b>
ILL 61 ILL 101 AUGUSTA BOWEN 6-00427-0000		HANCOCK	ILL 94 IN BOWEN TO SCHUYLEF STANDARD OVERLAY COLD MILLING ADA IMPROVEMENTS PARKING IMPROVEMENT DRAINAGE	R CO LINE	05-19-2023	4,996,176
			MILES = 8.14	REHABILITAT	ION - PAVEMEI	NTS
ILL 96 6-00634-0000		HANCOCK	TYSON CREEK 1.7 MI S OF ILL 9 BRIDGE JOINT REPLACE/REPAI BRIDGE REPAIR MISCELLANEOUS		02-08-2023	126,805
				PRESERVAT	ON - BRIDGES	
ILL 96 6-01504-0000		HANCOCK	ROCKY RUN CREEK 4.7 MI N OF LINE BRIDGE DECK OVERLAY		12-12-2022 ON - BRIDGES	351,477

EXHIBIT A

Route / City		County	Description	TAMP Category	Award Date	Award Cost	
ILL 97 KILBOURNE 6-00532-0000		MASON	0.3 MI N OF E CR 800 TO MENA STANDARD OVERLAY COLD MILLING MISCELLANEOUS MILES = 4.38	RD CO LINE	02-08-2023	2,851,916	
				REHABILITATI	ON - PAVEMEN	NTS	
ILL 97 6-00532-0100		MASON	AT PECAN RUN CREEK 0.8 MI N CO LINE BRIDGE DECK OVERLAY BRIDGE REPAIR	I OF MENARD	02-08-2023	304,477	
				PRESERVATIO	ON - BRIDGES		
ILL 97 OAKFORD 6-01487-0000		MENARD VARIOUS	MASON CO LINE TO 0.1 MI NW (WARING ST) S OF ATTERBERR CRACK & JOINT SEALING		02-08-2023	42,218	
				PRESERVATIO	ON - PAVEMEN	TS	
ILL 97 ILL 125 6-00779-0003			0.5 MI W OF ILL 97/125 JCT TO 0 BRIDGE LN ARCHAEOLOGICAL SURVEY	OLD COVERED	01-27-2023	100,000	
0 00110 0000				RECONSTRU	CTION - PAVEN	IENTS	
ILL 97 ILL 125 6-00779-0005	(C/O)	SANGAMON	0.5 MI W OF ILL 97/125 JCT TO 0 BRIDGE LN LAND ACQUISITION	OLD COVERED	08-31-2022	53,087	
0 00110 0000			Lind Rodolerien	RECONSTRU	JCTION - PAVEMENTS		
ILL 97 JEFFERSON ST SPRINGFIELD		SANGAMON	OLD COVERED BRIDGE LN TO 4 IN SPRINGFIELD ARCHAEOLOGICAL SURVEY	0.1 MI W OF ILL	01-27-2023	150,000	
6-00780-0005				RECONSTRU	CTION - PAVEN	IENTS	
ILL 97 JEFFERSON ST SPRINGFIELD	(C/O)	SANGAMON	OLD COVERED BRIDGE LN TO 4 IN SPRINGFIELD LAND ACQUISITION	0.1 MI W OF ILL	08-31-2022	19,853	
6-00780-0006				RECONSTRU	CTION - PAVEN	IENTS	
ILL 99 0-02177-6015	(ADD)	SCHUYLER	MISSOURI CREEK AND LITTLE CREEK 1 MI AND 0.3 MI N OF BI MISCELLANEOUS		08-25-2022	98,250	
			MOOLLEANEOUO	MISCELLANE	OUS IMPROVE	MENTS	

EXHIBIT A

Route / City	County	Description	TAMP Category	Award Date	Award Cost
ILL 99 6-60119-0000	BROWN	SCHUYLER CO LINE TO 0.3 M MOUNT STERLING STANDARD OVERLAY COLD MILLING SLOPE STABILIZATION MISCELLANEOUS MILES = 7.32	/I N OF NCL OF	07-11-2023	3,506,197
			REHABILITA	TION - PAVEMEI	NTS
ILL 99 6-01488-0000	BROWN	1.1 MI S OF ILL 107 S OF MOU TO S OF VERSAILLES NCL CRACK & JOINT SEALING	JNT STERLING	02-08-2023	25,519
				ION - PAVEMEN	ITS
ILL 100 0-02177-6002	(ADD) SCOTT	MAUVAISE TERRE CREEK 1.6 BRIDGE DECK REPAIRS	3 MI N OF I-72	07-22-2022	130,203
			MAINTENAN	CE - BRIDGES	
ILL 100 0-02177-6024	(ADD) SCHUYLE	FREDERICK DRAINAGE	/IS RD) IN	07-11-2023	120,600
			MAINTENAN	CE - PAVEMEN	rs
ILL 100 ILL 106 6-60403-0014	(C/O) SCOTT	ILLINOIS RIVER BRIDGE AT F P.E. (CONSULTANT PLANS)	LORENCE	07-29-2022	32,704
			RECONSTRU	JCTION - BRIDO	TS 32,704
ILL 104 DIVERNON 0-01332-6001	(ADD) SANGAMC	N IC RR 0.5 MI W OF I-55 (WES CROSSING) RR CROSSING IMPROVEMEN		04-12-2023	50,000
0-01332-0001				EOUS IMPROVE	MENTS
ILL 104 0-02177-6023	(ADD) ADAMS	0.8 MI W OF QUINCY REGION ENTRANCE (EB LANES) PATCHING	IAL AIRPORT	03-29-2023	164,819
		FATCHING	MAINTENAN	CE - PAVEMEN	rs
ILL 104 JACKSONVILLE 6-60127-0000	MORGAN	0.4 MI W OF ILL 78/104 JCT N JACKSONVILLE TO 0.1 MI N O IN JACKSONVILLE STANDARD OVERLAY COLD MILLING MILES = 2.40		02-27-2023	1,882,061
		-	REHABILITA	TION - PAVEME	NTS

# ILLINOIS HIGHWAY PROGRAM ACCOMPLISHMENTS FY 2023 REBUILD ILLINOIS PROGRAM - STATE PROJECTS

Route / City		County	Description	TAMP Category	Award Date	Award Cost
ILL 104 6-01108-0300	(ADD)	MORGAN	0.1 MI NW OF WAVERLY LAKE R HILL RD TO 0.2 MI E OF WOODS TREE REMOVAL		12-12-2022	419,610
				MISCELLANE	OUS IMPROVE	MENTS
ILL 104 6-01108-0006	(C/O)	MORGAN DISTRICT-WIDE	WAVERLY LAKE RD / GORDON H MI E OF WOODS CREEK LAND ACQUISITION	HILL RD TO 0.2	07-31-2022	20,047
				REHABILITATI	ON - PAVEMEN	ITS
ILL 106 6-01505-0000		PIKE	KISER CREEK 4.5 MI E OF CH 4 BRIDGE DECK OVERLAY	IN BARRY	12-12-2022	452,663
				PRESERVATIO	ON - BRIDGES	
ILL 106 6-60124-0000		PIKE	1.1 MI E OF E BRANCH KISER C MI N OF US 54 W OF PITTSFIELI STANDARD OVERLAY COLD MILLING PATCHING		02-08-2023	1,944,538
			MILES = 2.29	REHABILITATI	ON - PAVEMEN	ITS
ILL 106 6-01449-0000	(C/O)	SCOTT	0.2 MI E TO 0.3 MI E OF HILLVIE SLOPE STABILIZATION DRAINAGE PATCHING	W BLACKTOP	02-08-2023	2,476,190
				REHABILITATI	ON - PAVEMEN	ITS
ILL 107 0-02177-6010	(ADD)	BROWN PIKE	0.5 MI S OF ILL 99 TO 0.1 MI N O DRAINAGE	F ILL 104	07-22-2022	654,605
0-02111-0010			DIMINACE	MAINTENANC	E - PAVEMENT	S
ILL 107 6-01435-0000	BROWN ILL 99 TO PIKE CO LINE CAPE SEAL GRINDING		CAPE SEAL		12-12-2022	1,386,000
			MILES - 9.65	PRESERVATIO	DN - PAVEMEN	TS
ILL 108 CARLINVILLE 6-00665-0004	(C/O)	MACOUPIN	2 MI TO 2.3 MI E OF ILL 111 & 0.2 HURRICANE CREEK TO E OF TA CARLINVILLE LAND ACQUISITION		04-30-2023	71
				REHABILITATI	ON - PAVEMEN	ITS

# ILLINOIS HIGHWAY PROGRAM ACCOMPLISHMENTS FY 2023 REBUILD ILLINOIS PROGRAM - STATE PROJECTS

Route / City		County	Description	TAMP Category	Award Date	Award Cost
ILL 110 ILL 336 ILL 94 0-02177-6026	(ADD)	HANCOCK	AT FR 10.53 0.5 MI N. OF ILL 94 DRAINAGE		07-11-2023	212,810
0.02111.0020				MAINTENANC	E - PAVEMENTS	6
ILL 121 MT PULASKI 0-00167-6001	(ADD)	LOGAN	N OF IC RR W OF MT PULASKI PUMP REPAIR		03-28-2023	7,194
0-00167-6001				MISCELLANE	OUS IMPROVEN	IENTS
ILL 121 MT PULASKI 0-00167-6002	PULASKI PUMP REPAIR			05-16-2023	114,966	
				MISCELLANE	OUS IMPROVEN	IENTS
ILL 121 MT PULASKI 6-01492-0000		LOGAN VARIOUS	NW OF ILL 54 TO 0.2 MI W OF C W OF LATHAM CRACK & JOINT SEALING	H 6 (2200 AVE)	02-08-2023	44,683
				PRESERVATIO	S	
ILL 123 0-02177-6001	(ADD)	MENARD	SANGAMON RIVER E OF PETEF BRIDGE DECK REPAIRS		RG 07-22-2022 330,698	
				MAINTENANC	E - BRIDGES	
ILL 125 BEARDSTOWN 6-00684-0100		CASS	OVER BNSF RR IN BEARDSTOV BRIDGE DECK OVERLAY BRIDGE REPAIR BRIDGE JOINT REPLACE/REPAI		03-29-2023	1,071,686
					ON - BRIDGES	EMENTS 114,966 EMENTS 44,683 TS 330,698 1,071,686 365,892 NTS 1,215,973
ILL 159 BUNKER HILL 6-01417-0001	(C/O)	MACOUPIN	NORTH ST TO ALTON ST IN BUN P.E. (PHASE I) P.E. (PHASE II)	IKER HILL	09-08-2022	365,892
0 01417 0001				REHABILITAT	ION - PAVEMEN	TS
ILL 185 COFFEEN 6-01465-0000		MONTGOMERY	E OF CHAPMAN T TRAIL IN COF FAYETTE CO LINE CAPE SEAL GRINDING MILES = 8.69	FEEN TO	02-08-2023	1,215,973
			WILLO - 0.09	PRESERVATIO	ON - PAVEMENT	S

EXHIBIT A

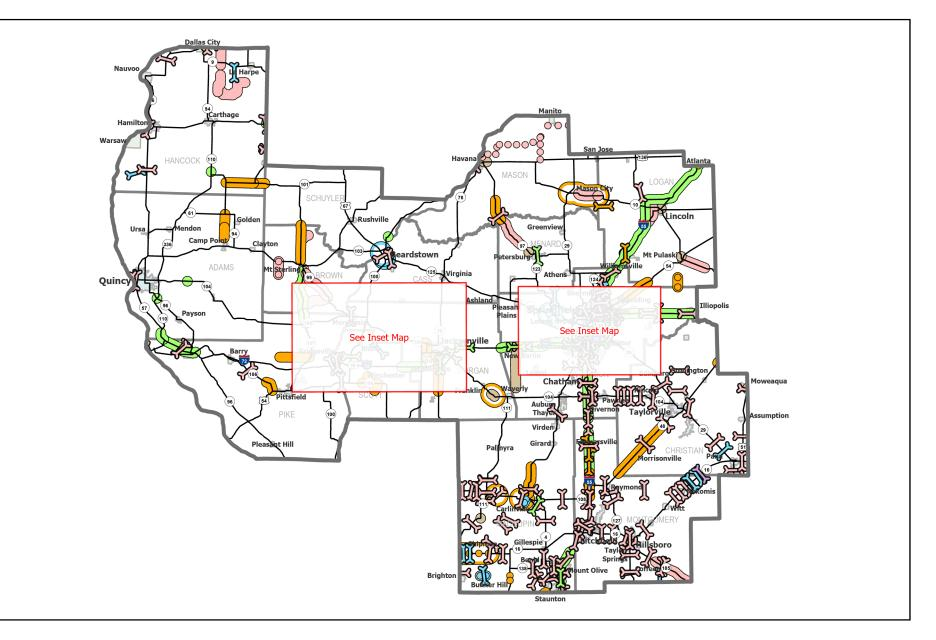
Route / City		County	Description	TAMP Category	Award Date	Award Cost	
ILL 267 WOODSON 6-60099-0000		MORGAN	0.3 MI S OF I-72 TO 1.1 MI S OF SCL STANDARD OVERLAY DRAINAGE COLD MILLING PATCHING MILES = 5.27	WOODSON	07-11-2023	3,863,258	
				REHABILITAT	TION - PAVEMEN	NTS	
Other Roads &	& Streets	5					
CH 10 ELKHART 6-01474-0100	(ADD)	LOGAN	0.3 MI W TO 0.3 MI E OF I-55 AT INTCHG SMART OVERLAY PATCHING MEDIAN REPAIR MILES = 0.58	ELKHART	02-08-2023	385,966	
			WILES - 0.36	PRESERVAT	Date         Cost           07-11-2023         3,863,258           ATION - PAVEMENTS         02-08-2023         385,966           O2-08-2023         385,966         385,966           ATION - PAVEMENTS         07-28-2022         1,107,528           07-11-2023         2,196,936         385,966           NEOUS IMPROVEMENTS         03-29-2023         627,090           03-29-2023         627,090         360,242           07-31-2022         236,242         360,242		
VARIOUS 0-01476-6001	(ADD)	VARIOUS	D6 HT PVMNT MRK RPR 23-06 PAVEMENT MARKING		07-28-2022	1,107,528	
				MISCELLANE	Eous Improve	MENTS	
VARIOUS 0-01476-6002	(ADD)	VARIOUS	D6 HT PVMNT MRK RPR 24-05 PAVEMENT MARKING				
				MISCELLANE	EOUS IMPROVE	MENTS	
VARIOUS 0-01826-6001	(ADD)	VARIOUS	D-6 REFLECTOR REPL 23-22 RAISED PAVEMENT MARKERS				
				MISCELLANE	EOUS IMPROVE	MENTS	
VARIOUS 6-01411-0030		DISTRICT-WIDE MACOUPIN SANGAMON CASS CHRISTIAN	MISCELLANEOUS LAND ACQUIS LAND ACQUISITION	SITION	07-31-2022	236,242	
		OHNOHAN		MISCELLANE	Eous Improve	MENTS	
VARIOUS 6-01061-0030		DISTRICT-WIDE	MISCELLANEOUS RAILROAD AG	GREEMENTS	05-30-2023	125,000	
			RR ENGINEERING	MISCELLANE	EOUS IMPROVE	MENTS	
VARIOUS 6-01409-0020	(C/O)	DISTRICT-WIDE	ON-CALL ENGINEERING PRELIMINARY ENGINEERING		07-29-2022	1,000,000	
			P.E. (CONSULTANT PLANS)	MISCELLANE	CELLANEOUS IMPROVEMENTS		

# ILLINOIS HIGHWAY PROGRAM ACCOMPLISHMENTS FY 2023 REBUILD ILLINOIS PROGRAM - STATE PROJECTS

Route / City		County	Description	TAMP Category	Award Date	Award Cost
VARIOUS 6-01409-0030		DISTRICT-WIDE	ON-CALL ENGINEERING PRELIMINARY ENGINEERING P.E. (CONSULTANT PLANS)		10-21-2022	1,475,000
			х, , , , , , , , , , , , , , , , , , ,	MISCELLANE	OUS IMPROVE	MENTS
VARIOUS 6-01409-0031		DISTRICT-WIDE	ON-CALL ENGINEERING PRELIMINARY ENGINEERING P.E. (CONSULTANT PLANS)		01-10-2023	400,000
			P.E. (CONSULIANT FLANS)	MISCELLANE	OUS IMPROVE	MENTS
VARIOUS 6-01412-0020		DISTRICT-WIDE	UTILITY ADJUSTMENTS UTILITY ADJUSTMENT		03-10-2023	98,770
				MISCELLANE	OUS IMPROVE	MENTS
VARIOUS 6-00652-0903		MACOUPIN MONTGOMERY SANGAMON VARIOUS	VARIOUS INTERSTATE LOCATIO MACOUPIN, MONTGOMERY, AN COUNTIES (OUTSIDE SPRINGFI BRIDGE DECK SEALING	D SANGAMON	03-29-2023	52,896
			PRESERVATIO	ON - BRIDGES		
VARIOUS 6-00652-0900		SANGAMON VARIOUS	VARIOUS INTERSTATE LOCATIO SPRINGFIELD MPO BRIDGE DECK SEALING	NS INSIDE	03-29-2023	92,567
				PRESERVATIO	ON - BRIDGES	
VARIOUS 0-01873-6001	(ADD)	SANGAMON	VARIOUS LOCATIONS ALONG I- SANGAMON COUNTY (CABLE M GUARDRAIL REPAIRS) MEDIAN CABLE		08-25-2022	52,070
				MISCELLANE	OUS IMPROVE	MENTS
VARIOUS 0-01213-6001	(ADD)	DISTRICT-WIDE	VARIOUS LOCATIONS THROUGH (GUARDRAIL REPAIRS) GUARDRAIL	HOUT DIST 6	02-08-2023	276,322
				MISCELLANE	OUS IMPROVE	MENTS
VARIOUS 0-02177-6008	(ADD)	DISTRICT-WIDE	VARIOUS LOCATIONS THROUGH (GUARDRAIL REPAIRS) GUARDRAIL	HOUT DIST 6	08-25-2022	571,988
				MISCELLANE	OUS IMPROVE	MENTS
VARIOUS 6-00652-0902		CHRISTIAN MACOUPIN MONTGOMERY SANGAMON VAPIOLIS	VARIOUS NON-INTERSTATE LOC CHRISTIAN, MACOUPIN, MONTO SANGAMON COUNTIES (OUTSIE SPRINGFIELD MPO) BRINGFIELD MPO)	SOMERY &	03-29-2023	83,760
		VARIOUS	BRIDGE DECK SEALING	PRESERVATIO	ON - BRIDGES	

# ILLINOIS HIGHWAY PROGRAM ACCOMPLISHMENTS FY 2023 REBUILD ILLINOIS PROGRAM - STATE PROJECTS

Route / City	County	Description	TAMP Category	Award Date	Award Cost
VARIOUS 6-00652-0901	SANGAMON VARIOUS	VARIOUS NON-INTERSTA WITHIN THE SPRINGFIEL BRIDGE DECK SEALING	LD MPO	03-29-2023	35,255
			PRESERVAT	ION - BRIDGES	



Category

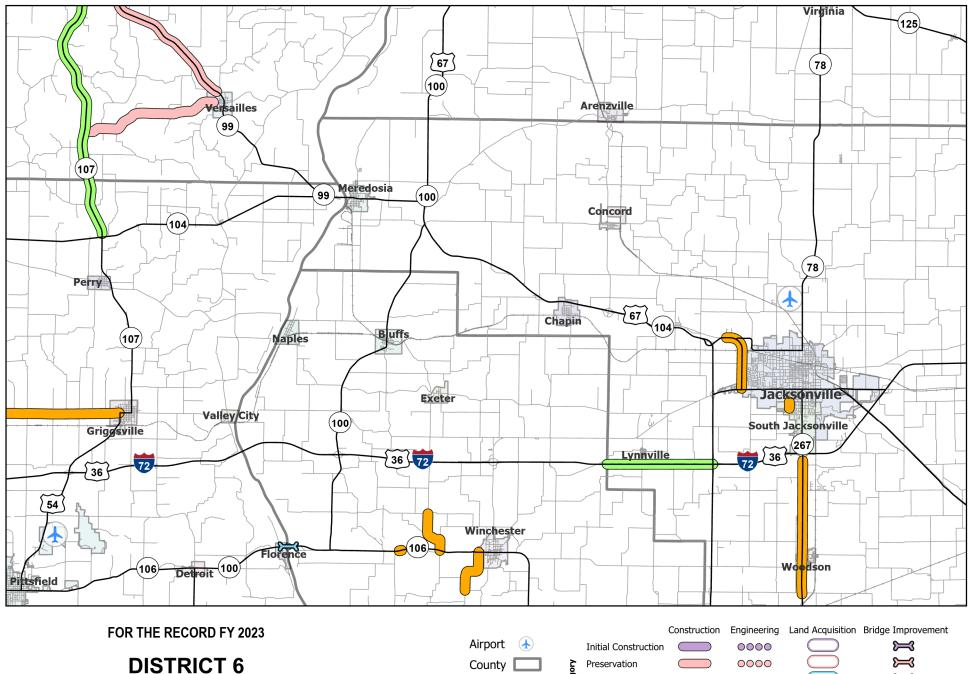
TAMP

## FOR THE RECORD FY 2023

# **DISTRICT 6**

Region 4 Engineer, Jeff Myers 126 East Ash Street Springfield, Illinois 62704-4792 ConstructionEngineeringLand AcquisitionBridge ImprovementInitial ConstructionImage: State St





# **JACKSONVILLE - PITTSFIELD AND VICINITY**

**Region 4 Engineer, Jeff Myers** 126 East Ash Street Springfield, Illinois 62704-4792 County

Preservation Category Reconstruction Rehabilitation TAMP

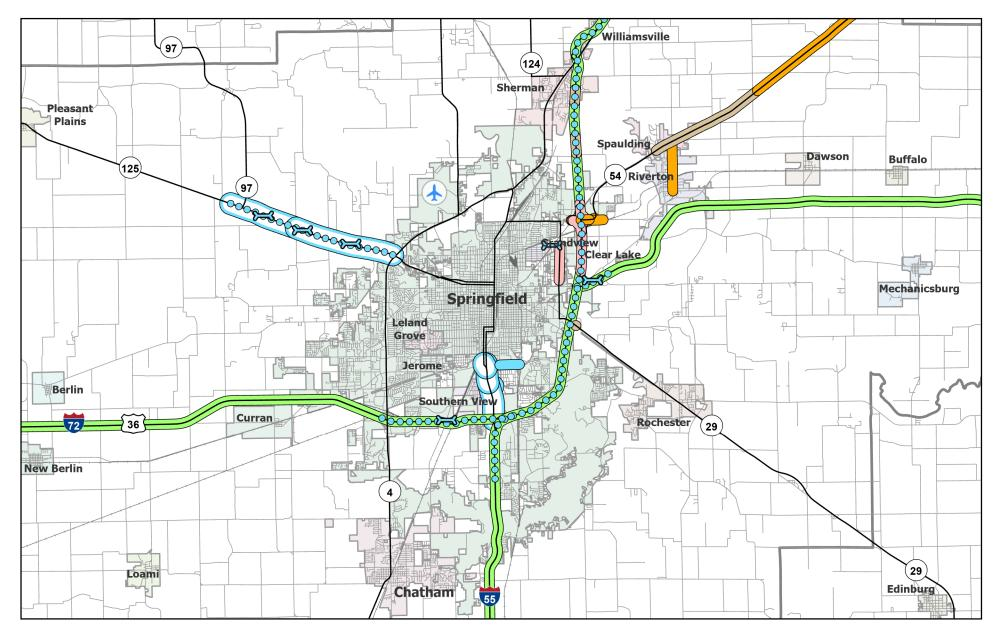
Maintenance Miscellaneous

 $\square$ 

0000

¥ ≍ **>>** ≍

¥



FOR THE RECORD FY 2023			Construction	Engineering	Land Acquisition	Bridge Improvement
	Airport 🔥	Initial Construction	ı 🦳	0000		¥
DISTRICT 6	County	Preservation		0000		¥
		Reconstruction		0000		¥
SPRINGFIELD AND VICINITY		បំ Rehabilitation		0000	$\bigcirc$	×
Region 4 Engineer, Jeff Myers 126 East Ash Street		Maintenance		0000	$\bigcirc$	¥
Springfield, Illinois 62704-4792		Miscellaneous		0000		¥

DISTRICT SEVEN PROJECTS

# ILLINOIS HIGHWAY PROGRAM ACCOMPLISHMENTS FY 2023 REBUILD ILLINOIS PROGRAM - STATE PROJECTS

Route / City		County	Description	TAMP Category	Award Date	Award Cost
		,		31		
<u>Interstates</u>						
I 57 US 40 W. FAYETTE AVE. HENRIETTA EFFINGHAM MASON EDGEWOOD 0-02177-7006	(ADD)	EFFINGHAM	I-57: CLAY CO LINE TO MM 153; AVE: OUTER BELT WEST TO 0. RANEY ST IN EFFINGHAM; US 4 ST: 0.1 MI S OF GROVE AVE TO IN EFFINGHAM PATCHING PARTIAL WIDTH RESURFACING	1 MI W OF 40/HENRIETTA 9 GROVE AVE	03-29-2023	566,009
				MAINTENANC	E - PAVEMENT	S
l 57 FARINA 7-52797-0000		FAYETTE CLAY	MARION CO LINE TO EFFINGHA CRACK & JOINT SEALING	M CO LINE	05-19-2023	403,894
1-52131-0000				PRESERVATIO	ON - PAVEMEN	TS
l 57 l 70 7-52791-0000		EFFINGHAM	TRI-LEVEL SW OF EFFINGHAM BRIDGE DECK OVERLAY BRIDGE DECK REPAIRS BRIDGE JOINT REPLACE/REPAI	P	12-19-2022	2,467,116
			BRIDGE JUINT REFLACE/REFAI		ON - BRIDGES	
l 57 7-52799-0000		SHELBY	EFFINGHAM CO LINE TO CUMB LINE CRACK & JOINT SEALING	ERLAND CO	05-19-2023	142,989
			CRACK & JUINT SEALING	PRESERVATIO	ON - PAVEMEN	TS
l 57 7-52800-0000		CUMBERLAND	SHELBY CO LINE TO US 45 AT N CRACK & JOINT SEALING	NEOGA	05-19-2023	169,684
1-52000-0000			ORACING SOUNT CEALING	PRESERVATIO	ON - PAVEMEN	TS
57		COLES	CUMBERLAND CO LINE TO 0.5 I	MI W OF US 45	05-19-2023	166,685
MATTOON 7-52827-0000			AT MATTOON CRACK & JOINT SEALING			
				PRESERVATIO	ON - PAVEMEN	IS
l 57 7-52788-0000		COLES	S FORK FLAT BRANCH 0.5 MI S HUMBOLDT BRIDGE DECK OVERLAY BRIDGE APPROACH ROADWAY	OF	12-19-2022	1,298,767
				PRESERVATIO	ON - BRIDGES	

EXHIBIT A

Route / City		County	Description	TAMP Category	Award Date	Award Cost
l 64 7-50865-0000			/ OF US 45	02-27-2023	19,311,593	
			WILLO TT.OT	REHABILITAT	ION - PAVEMEI	NTS
l 70 0-00751-7001	(ADD)	FAYETTE	BROWNSTOWN WEIGH STATIO PATCHING		07-22-2022	353,618
				MISCELLANE	OUS IMPROVE	MENTS
I 70 US 40 ILL 49 ILL 1	(ADD)	CLARK WABASH	VARIOUS LOCATIONS IN CLARK CO BRIDGE PAINTING	& WABASH	05-09-2023	577,241
0-01376-7001				PRESERVATIO	ON - BRIDGES	
I 70 OLD ILL 140 VANDALIA	(ADD)	FAYETTE EFFINGHAM	VARIOUS LOCATIONS IN FAYET EFFINGHAM CO BRIDGE PAINTING	TE &	05-09-2023	474,182
0-01370-7003	0-01376-7003			PRESERVATIO	ON - BRIDGES	]
I 70 I 57 MONTROSE ALTAMONT MASON EDGEWOOD FARINA EFFINGHAM	(ADD)	EFFINGHAM CLAY FAYETTE VARIOUS	I-70: FAYETTE CO LINE TO CUM LINE & I-57: MARION CO LINE T LINE WEED CONTROL		02-08-2023	86,756
0-02068-7003				MISCELLANE	OUS IMPROVE	MENTS
l 70 OLD ILL 250 0-02177-7012	(ADD)	FAYETTE RICHLAND VARIOUS	I-70: LICK CREEK 1.7 MI E OF B & OLD ILL 250: STREAM 0.6 MI V CLAREMONT RD		07-11-2023	156,083
			BRIDGE REPAIR	MAINTENANC	E - BRIDGES	
l 70 VANDALIA 7-79300-4000		FAYETTE	UNDER US 51 AT VANDALIA BRIDGE NEW DECK BRIDGE JOINT REPLACE/REPAI STRUCTURES = 1	R	12-19-2022	4,330,283
				REHABILITAT	ION - BRIDGES	5

EXHIBIT A

	County	Description	TAMP Category	Award Date	Award Cost
(C/O)	FAYETTE	BRIDGE DECK OVERLAY		09-09-2022	3,487,584
			PRESERVAT	ION - BRIDGES	
(C/O)	EFFINGHAM	0.8 MI E OF ALTAMONT INTCHG P.E. (PHASE I) P.E. (PHASE II) P.E. (CONSULTANT TSL)		01-10-2023	916,837
			RECONSTRU	JCTION - PAVEN	IENTS
	EFFINGHAM	P.E. (PHASE I) P.E. (PHASE II) P.E. (CONSULTANT TSL)	Λ	12-15-2022	380,755
			RECONSTRU	JCTION - BRIDG	ES
	CUMBERLAND	BRIDGE DECK OVERLAY BRIDGE DECK REPAIRS	R	12-19-2022	2,165,315
(ADD)	EFFINGHAM	NATIONAL TRAIL REST AREA IN REST AREA IMPROVEMENT			18,050 MENTS
	CLARK	MILL CREEK 5.5 MI W OF ILL 1 V MARSHALL BRIDGE NEW DECK STRUCTURES = 1	-	05-09-2023 TION - BRIDGES	2,065,929
	CLARK	UNDER CSX RR 0.8 MI E OF ILL MARSHALL P.E. (PHASE I) P.E. (PHASE II) P.E. (CONSULTANT TSL) P.E. (CONSULTANT PLANS)		01-31-2023	491,539
	(C/O)	(C/O)       FAYETTE         (C/O)       EFFINGHAM         (C/O)       EFFINGHAM         (ADD)       EFFINGHAM         (ADD)       EFFINGHAM         CLARK       CLARK	(C/O)       FAYETTE       CAMP CREEK 2 MI E OF VANDA BRIDGE DECK OVERLAY BRIDGE DECK OVERLAY BRIDGE DECK COVERLAY BRIDGE DECK REPAIRS         (C/O)       EFFINGHAM       ABANDONED RR BRIDGE AT AL 0.8 MI E OF ALTAMONT INTCHG P.E. (PHASE I) P.E. (CONSULTANT TSL) P.E. (CONSULTANT TSL) P.E. (CONSULTANT PLANS)         EFFINGHAM       UNDER ILL 32/33 IN EFFINGHAM P.E. (PHASE I) P.E. (CONSULTANT TSL) P.E. (CONSULTANT TSL) P.E. (CONSULTANT TSL) P.E. (CONSULTANT TSL) P.E. (CONSULTANT TSL) P.E. (CONSULTANT TSL) BRIDGE DECK OVERLAY BRIDGE DECK OVERLAY BRIDGE DECK REPAIRS BRIDGE DECK REPAIRS BRIDGE JOINT REPLACE/REPAI (ADD)         (ADD)       EFFINGHAM       NATIONAL TRAIL REST AREA IN REST AREA IMPROVEMENT         (ADD)       EFFINGHAM       NATIONAL TRAIL REST AREA IN REST AREA IMPROVEMENT         (ADD)       EFFINGHAM       NATIONAL TRAIL REST AREA IN REST AREA IMPROVEMENT         (ADD)       EFFINGHAM       NATIONAL TRAIL REST AREA IN REST AREA IMPROVEMENT         (ADD)       EFFINGHAM       NATIONAL TRAIL REST AREA IN REST AREA IMPROVEMENT         (ADD)       EFFINGHAM       NATIONAL TRAIL REST AREA IN REST AREA IMPROVEMENT         (ADD)       EFFINGHAM       NATIONAL TRAIL REST AREA IN REST AREA IMPROVEMENT	County         Description         Category           (C/O)         FAYETTE         CAMP CREEK 2 MI E OF VANDALIA BRIDGE DECK OVERLAY BRIDGE DECK OVERLAY BRIDGE DECK REPAIRS         PRESERVATI           (C/O)         EFFINGHAM         ABANDONED RR BRIDGE AT ALTAMONT TO 0.8 MI E OF ALTAMONT INTCHG P.E. (PHASE I) P.E. (PHASE I) P.E. (CONSULTANT TSL) P.E. (CONSULTANT TSL) P.E. (CONSULTANT TSL) P.E. (CONSULTANT TSL) P.E. (CONSULTANT PLANS)         RECONSTRU RECONSTRU           CUMBERLAND         RANGE CREEK 3.5 MI W OF CLARK CO LINE BRIDGE DECK REPAIRS BRIDGE DECK CVERLAY BRIDGE DECK CVERLAY BRIDGE DECK CVERLAY BRIDGE DECK CVERLAY BRIDGE DECK REPAIRS BRIDGE DECK REPAIRS BRIDGE DECK REPAIRS           (ADD)         EFFINGHAM         NATIONAL TRAIL REST AREA IMPROVEMENTS REST AREA IMPROVEMENT           (ADD)         EFFINGHAM         NATIONAL TRAIL REST AREA IMPROVEMENTS REST AREA IMPROVEMENT           (ADD)         EFFINGHAM         NATIONAL TRAIL REST AREA IMPROVEMENTS REST AREA IMPROVEMENT           (ADD)         EFFINGHAM         NATIONAL TRAIL REST AREA IMPROVEMENTS           (ADD)         EFFINGHAM         PE (PHASE I) P.E (CONSULT	County         Description         Category         Date           (C/O)         FAYETTE         CAMP CREEK 2 MI E OF VANDALIA BRIDGE DECK OVERLAY BRIDGE DECK OVERLAY BRIDGE DECK REPAIRS         09-09-2022           (C/O)         FAYETTE         CAMP CREEK 2 MI E OF VANDALIA BRIDGE DECK OVERLAY BRIDGE DECK REPAIRS         09-09-2022           (C/O)         EFFINGHAM         ABANDONED RR BRIDGE AT ALTAMONT TO 0.8 MI E OF ALTAMONT INTCHG P.E. (PHASE I) P.E. (PHASE I) P.E. (CONSULTANT TSL) P.E. (CONSULTANT PLANS)         12-15-2022 RECONSTRUCTION - BRIDGE           CUMBERLAND         RANGE CREEK 3.5 MI W OF CLARK CO LINE BRIDGE DECK OVERLAY BRIDGE DECK REPAIRS BRIDGE JOINT REPLACE/REPAIR PRESERVATION - BRIDGES           (ADD)         EFFINGHAM         NATIONAL TRAIL REST AREA IMPROVEMENTS MISCELLANEOUS IMPROVE           (ADD)         EFFINGHAM         NATIONAL TRAIL REST AREA IMPROVEMENTS MISCELLANEOUS IMPROVE           CLARK         MILL CREEK 5.5 MI W OF ILL 1 W OF MARSHALL BRIDGE NEW DECK STRUCTURES = 1 REHABILITATION - BRIDGES           CLARK         UNDER CSX RR 0.8 MI E OF ILL 1 NE OF MARSHALL P.E. (PHASE I) P.E. (CONSULTANT TSL)         01-31-2023 MARSHALL P.E. (PHASE I) P.E. (CONSULTANT TSL)

# ILLINOIS HIGHWAY PROGRAM ACCOMPLISHMENTS FY 2023 REBUILD ILLINOIS PROGRAM - STATE PROJECTS

Route / City		County	Description	TAMP Category	Award Date	Award Cost
l 70 7-52718-0301	(C/O)	CLARK	E LITTLE CREEK 2.5 MI E OF ILL P.E. (PHASE I) P.E. (PHASE II) P.E. (CONSULTANT TSL) P.E. (CONSULTANT PLANS)	1	12-27-2022	369,665
				REHABILITATI	ON - BRIDGES	
l 72 0-01292-7002	(ADD)	MACON	ARGENTA INTCHG BRIDGE PAINTING		06-12-2023	683,574
				PRESERVATIO	ON - BRIDGES	
I 72 US 51 HARRISTOWN 0-01376-7002	(ADD)	MACON	VARIOUS LOCATIONS IN MACON BRIDGE PAINTING	1 CO	05-09-2023	880,724
				PRESERVATIO	ON - BRIDGES	
l 72 7-52871-0000		MACON	OVER ILL 48 2.5 MI E OF FORSY BRIDGE REPAIR		03-29-2023	487,391
				PRESERVATIO	ON - BRIDGES	
<u>U.S. Routes</u> US 36 W ELDORADO ST	(C/O)	MACON	US 36: ILL 48 TO CHURCH ST IN W ELDORADO ST: ILL 48 TO US		07-31-2022	88,191
DECATUR 7-51350-2102			LAND ACQUISITION			
				REHABILITATI	ON - PAVEMEN	TS
US 40 7-52740-0000		FAYETTE	CSXT RR 0.1 MI S OF ILL 140 TO CREEK 2.3 MI E OF ILL 140 (VAR STRUCTURES) BRIDGE DECK OVERLAY BRIDGE JOINT REPLACE/REPAIL BRIDGE DECK REPAIRS	IOUS	12-19-2022	1,053,567
				PRESERVATIO	ON - BRIDGES	
US 40 7-52789-0000		EFFINGHAM	LITTLE WABASH RIVER 2 MI W ( EFFINGHAM BRIDGE DECK OVERLAY BRIDGE JOINT REPLACE/REPAIL		12-19-2022 DN - BRIDGES	498,498

EXHIBIT A

Route / City		County	Description	TAMP Category	Award Date	Award Cost
US 40 ILL 33 FAYETTE AVE EFFINGHAM 7-80450-0050	HAM ADA IMPROVEMENTS		ΓIN	03-29-2023	17,102,100	
				RECONSTRU	ICTION - PAVEI	MENTS
US 40 ILL 33 FAYETTE AVE EFFINGHAM 7-80450-0100		EFFINGHAM	W OF RANEY ST TO BANKER ST EFFINGHAM ADDITIONAL LANES CURB AND GUTTER STORM SEWER (NEW) MILES = 0.01	ΓIN	03-29-2023	4,697,900
			INITIAL CONS	STRUCTION - P	AVEMENTS	
US 40 ILL 33 FAYETTE AVE EFFINGHAM	B3 EFFINGHAM ETTE AVE UTILITY ADJUSTMENT NGHAM	ΓIN	12-13-2022	1,050,000		
7-80450-0102				RECONSTRU	ICTION - PAVE	MENTS
US 40 ILL 33 FAYETTE AVE EFFINGHAM	EFFINGHAM TE AVE LAND ACQUISITION GHAM	ΓIN	07-31-2022	6,071,499		
7-80450-0103				RECONSTRU	ICTION - PAVE	MENTS
US 40 US 45 ILL 33 FAYETTE AVE EFFINGHAM	(C/O)	EFFINGHAM	BANKER ST TO E OF WILLOW S EFFINGHAM P.E. (PHASE II)	T IN	08-17-2022	4,063
7-50239-0302				RECONSTRU	ICTION - PAVE	MENTS
US 45 7-50323-0000		COLES	FLAT BRANCH 0.1 MI S OF SOU" HUMBOLDT BRIDGE REPLACEMENT STRUCTURES = 1		12-19-2022	2,218,287 GES
US 45 7-52741-0000		EFFINGHAM	BIG SALT CREEK 3 MI S OF ILL 3 BRIDGE NEW DECK STRUCTURES = 1		07-11-2023 ION - BRIDGES	2,319,476

# ILLINOIS HIGHWAY PROGRAM ACCOMPLISHMENTS FY 2023 REBUILD ILLINOIS PROGRAM - STATE PROJECTS

Route / City		County	Description	TAMP Category	Award Date	Award Cost
US 45 7-74500-0108		EFFINGHAM CLAY	ILL 37 TO BIBLE GROVE RD LAND ACQUISITION		08-31-2022	41
				REHABILITATI	ON - PAVEMEN	NTS
US 45 ILL 15 FAIRFIELD 7-50228-0000	(C/O)	WAYNE	SE 9TH ST TO 0.1 MI W OF MARI & SW 7TH ST TO SE 9TH ST (EB) DESIGNED OVERLAY ADA IMPROVEMENTS MILES = 3.32	) IN FAIRFIELD	03-29-2023	6,973,340
				REHABILITATI	ON - PAVEMEN	NTS
US 45 (, ILL 15 FAIRFIELD 7-50228-1102	(ADD)	WAYNE	SE 9TH ST TO 0.1 MI W OF MARI & SW 7TH ST TO SE 9TH ST (EB) LAND ACQUISITION		07-31-2022	26,431
				REHABILITATI	ON - PAVEMEN	NTS
US 50 CLAY CITY 7-50932-0000		CLAY RICHLAND	2.5 MI E OF US 45 E OF FLORA T RICHLAND CO LINE STANDARD OVERLAY MILES = 7.58	O 1.6 MI E OF	07-11-2023	4,953,553
			WILLO 7.00	REHABILITATI	ON - PAVEMEN	NTS
US 50 OLNEY NOBLE 7-50395-0000	(C/O)	RICHLAND	1.6 MI E OF CLAY CO LINE TO 0.0 STE MARIE RD DESIGNED OVERLAY MILES = 11.73	6 MI W OF	02-08-2023	12,894,108
				REHABILITATI	ON - PAVEMEN	NTS
US 50 OLNEY NOBLE 7-52875-0000		RICHLAND	1.6 MI E OF CLAY CO LINE TO 0.0 STE MARIE RD PATCHING	6 MI W OF	10-12-2022	539,984
7-32073-0000				MAINTENANC	E - PAVEMENT	S
US 50 7-50235-0000		RICHLAND	0.6 MI W OF STE MARIE RD TO 4 LAWRENCE CO LINE DESIGNED OVERLAY MILES = 3.60	I MI W OF	03-29-2023	3,497,354
			WILES - 5.00	REHABILITATI	ON - PAVEMEN	NTS
US 51 I 72 HARRISTOWN DECATUR FORSYTH	(ADD)	MACON SHELBY	I-72: ELDORADO ST TO PIATT C 51: ELDORADO ST TO CHRISTIA WEED CONTROL		02-08-2023	72,932
0-02068-7001				MISCELLANEO		MENTS

# ILLINOIS HIGHWAY PROGRAM ACCOMPLISHMENTS FY 2023 REBUILD ILLINOIS PROGRAM - STATE PROJECTS

Route / City		County	Description	TAMP Category	Award Date	Award Cost
US 51 US 40 ILL 185 VANDALIA 0-02177-7004	(ADD)	FAYETTE	IMCO DR TO KASKASKIA RIVER PATCHING	IN VANDALIA	03-29-2023	487,187
0.02117.7004				MAINTENANC	E - PAVEMENT	S
US 51 MAROA 7-50927-0000		MACON	DEWITT CO LINE TO 0.1 MI N OF DESIGNED OVERLAY MILES = 8.14	DF FORSYTH RD 07-11-2023 24,477,4		
				REHABILITATI	ON - PAVEMEN	ITS
US 51 7-52787-0000		FAYETTE	OLD HICKORY CREEK 2.5 MI S ( BRIDGE DECK OVERLAY BRIDGE APPROACH ROADWAY BRIDGE JOINT REPLACE/REPAI BRIDGE DECK REPAIRS		02-08-2023	742,000
				PRESERVATIO	ON - BRIDGES	]
Illinois Routes						
ILL 1 7-76910-8727		CLARK	1350N TO 0.3 MI N OF CRAWFOF NEW SHOULDERS SAFETY IMPROVEMENTS		05-09-2023	2,649,553
				MISCELLANEC	OUS IMPROVE	MENTS
ILL 1 7-50938-0000		CLARK	0.1 MI S OF GRAND TURN RD TO CRAWFORD CO LINE DESIGNED OVERLAY MILES = 11.22	O 0.3 MI N OF	05-09-2023	6,668,762
				REHABILITATION - PAVEMENTS		
ILL 1 7-52695-0000		CRAWFORD CLARK	0.3 MI N OF CLARK CO LINE TO DESIGNED OVERLAY MILES = 11.76	ILL 33	07-11-2023	7,826,400
				REHABILITATION - PAVEMENTS		
ILL 1 7-50990-0000		CRAWFORD	STREAM 1.8 MI S OF ILL 33 CULVERT (NEW)		12-19-2022	1,238,552
			STRUCTURES = 1	INITIAL CONS	TRUCTION - B	RIDGES
ILL 15 7-00231-0000		WAYNE	MILLER CREEK 1 MI W OF CH 9 BRIDGE REPLACEMENT STRUCTURES = 1	(SIMS RD)	07-12-2023	1,840,237
				RECONSTRUC	CTION - BRIDG	ES

EXHIBIT A

Route / City		County	Description	TAMP Category	Award Date	Award Cost
ILL 15 SIMS 7-52816-0000		WAYNE	0.1 MI W OF 870E N OF SIMS TO US 45 W OF FAIRFIELD STANDARD OVERLAY MILES = 7.33	0.3 MI W OF	07-11-2023	4,525,156
				REHABILITAT	ION - PAVEMEN	NTS
ILL 16 MATTOON 7-50894-0101	(C/O)	COLES	US 45 (S) IN MATTOON TO 0.1 M SWORDS DR LAND ACQUISITION	I E OF	11-30-2022	1,600
				REHABILITAT	ION - PAVEMEN	NTS
ILL 32 (ADD) EFFINGHAM RETAINING WALL FROM MARGI ILL 33 0.1 MI NW OF WOODLAND DR EFFINGHAM WEED CONTROL 0-02068-7002 LANDSCAPING		JERITE LN TO	03-29-2023	209,914		
0 02000 1002				MISCELLANE	OUS IMPROVE	MENTS
ILL 33 0-02177-7011			F US 50	05-19-2023	448,125	
				MISCELLANE	OUS IMPROVE	MENTS
ILL 33 EFFINGHAM DIETERICH 7-52808-0000		EFFINGHAM	BIG SALT CREEK IN EFFINGHAM PINE ST IN DIETERICH SMART OVERLAY MILES = 9.05	1 TO W OF	07-25-2023	2,949,123
1 02000 0000				PRESERVATIO	ON - PAVEMEN	TS
ILL 48 BLUE MOUND 7-50912-0000	BLUE MOUND		BOWMAN RD TO CHRISTIAN CC DESIGNED OVERLAY ADA IMPROVEMENTS MILES = 9.86	LINE	02-08-2023	7,973,205
				REHABILITAT	ION - PAVEMEN	NTS
ILL 48 7-50912-0500		MACON	STREAM 0.9 MI NW OF CHRISTI CULVERT REPLACEMENT	AN CO LINE	02-08-2023	125,498
				MISCELLANE	OUS IMPROVE	MENTS
ILL 105 DECATUR 0-01495-7001	(ADD)	MACON	INT OF ILL 105 & COUNTRY CLU DECATUR TRAF SIGNAL MODERNIZATION	B RD IN	07-22-2022	437,840
0-01400-7001				MISCELLANE	OUS IMPROVE	MENTS
ILL 105 ILL 121 DECATUR 0-02177-7005	(ADD)	MACON	ILL 105: 0.1 MI E OF 26TH ST TO IN DECATUR; ILL 121: AT GARFI OVERPASS IN DECATUR PATCHING		06-02-2023	646,265
			PARTIAL WIDTH RESURFACING	MAINTENANC	E - PAVEMENT	S

# ILLINOIS HIGHWAY PROGRAM ACCOMPLISHMENTS FY 2023 REBUILD ILLINOIS PROGRAM - STATE PROJECTS

Route / City		County	Description	TAMP Category	Award Date	Award Cost
ILL 105 7-50942-0000		MACON	0.3 MI E OF BENDER DR TO PIA STANDARD OVERLAY MILES = 6.06	TT CO LINE	03-29-2023	4,183,455
				REHABILITAT	ION - PAVEMEI	NTS
ILL 121 ILL 105 DECATUR 0-00850-7001	(ADD)	MACON	DECATUR & EASTERN ILLINOIS CROSSING ON ILL 121 IN DECAT RR CROSSING IMPROVEMENT		05-16-2023	65,896
				MISCELLANE	OUS IMPROVE	MENTS
ILL 121 DECATUR 7-50369-0000		MACON	0.6 MI NW OF I-72 TO UNIVERSI DECATUR DESIGNED OVERLAY ADA IMPROVEMENTS MILES = 2.72	TY AVE IN	07-25-2023	11,583,263
				REHABILITAT	ION - PAVEMEI	NTS
ILL 121 MT ZION DECATUR LONG CREEK	(C/O)	MACON	US 36 TO MT ZION SCL TRAF SIGNAL MODERNIZATION TRAF SIGNAL REPLACEMENT SAFETY IMPROVEMENTS		03-29-2023	2,224,041
7-76910-8724				MISCELLANE	OUS IMPROVE	MENTS
ILL 121 DECATUR MT ZION LONG CREEK	(C/O)	MACON	US 36 TO SCL OF MT ZION STANDARD OVERLAY ADA IMPROVEMENTS MILES = 4.15		03-29-2023	9,688,164
7-50871-0000				REHABILITAT	ION - PAVEMEI	NTS
ILL 121 BETHANY 7-50911-0000		MOULTRIE	0.7 MI SE OF DALTON CITY TO 0 32 W OF SULLIVAN DESIGNED OVERLAY ADA IMPROVEMENTS MILES = 11.08	.2 MI W OF ILL	. 07-11-2023	10,801,690
				REHABILITATION - PAVEMENTS		NTS
ILL 128 7-50317-0000	(C/O)	EFFINGHAM	BIG MOCCASIN CREEK 4.3 MI S BRIDGE REPLACEMENT STRUCTURES = 1	OF ILL 33	12-19-2022	1,890,000
				RECONSTRU	CTION - BRIDO	SES
ILL 130 NEWTON	(ADD)	JASPER	AT INDIANA RR IN NEWTON RR CROSSING IMPROVEMENT		08-15-2022	65,626
0-01332-7001				MISCELLANE	OUS IMPROVE	MENTS

EXHIBIT A

Route / City		County	Description	TAMP Category	Award Date	Award Cost
ILL 130 I 70 RAMPS GREENUP 0-02177-7013	(ADD)	CUMBERLAND	I-70: EXIT RAMPS AT GREENUP 130: 0.1 MI N OF WAGON RD TC ILL 121 STANDARD OVERLAY PATCHING		07-11-2023	1,080,177
				MAINTENANC	E - PAVEMENT	S
ILL 130 CHARLESTON 7-52805-0000		COLES	FAIRGRANGE RD N OF CHARLE MI N OF MAPLE AVE IN CHARLE SMART OVERLAY MILES = 5.07		07-12-2023	1,477,664
				PRESERVATIO	on - Pavemen	TS
ILL 130 CHARLESTON 7-50900-0000		COLES	MADISON AVE TO 1.8 MI S OF IL CHARLESTON STANDARD OVERLAY ADA IMPROVEMENTS MILES = 2.73	L 16 IN	07-25-2023	2,757,361
				REHABILITATION - PAVEMENTS		ITS
ILL 130 NEWTON 7-50995-0000		JASPER	EDWARDS ST IN NEWTON TO R LINE DESIGNED OVERLAY	RICHLAND CO 07-25-2023 7,289		7,289,962
			MILES = 10.26	REHABILITATI	ON - PAVEMEN	ITS
ILL 133 ARTHUR LOVINGTON		MOULTRIE	ILL 32 AT LOVINGTON TO DOUG SMART OVERLAY MILES = 8.61	SLAS CO LINE	05-09-2023	3,461,273
7-52812-0000				PRESERVATIO	DN - PAVEMEN	TS
Other Roads &	Streets	<u>5</u>				
OLD US 51 BUS N MAIN ST FRANKLIN ST N WATER ST DECATUR	(ADD)	MACON	VARIOUS LOCATIONS FROM ILL IN DECATUR PARTIAL WIDTH RESURFACING		03-29-2023	549,728
7-52876-0000				MAINTENANCE - PAVEMENTS		
VARIOUS 0-00818-7001	(ADD)	DISTRICT-WIDE	DISTRICTWIDE TRAILER MOUN ATTENUATORS MISCELLANEOUS	TED	05-25-2023	181,552
				MISCELLANE	OUS IMPROVE	MENTS

# ILLINOIS HIGHWAY PROGRAM ACCOMPLISHMENTS FY 2023 REBUILD ILLINOIS PROGRAM - STATE PROJECTS

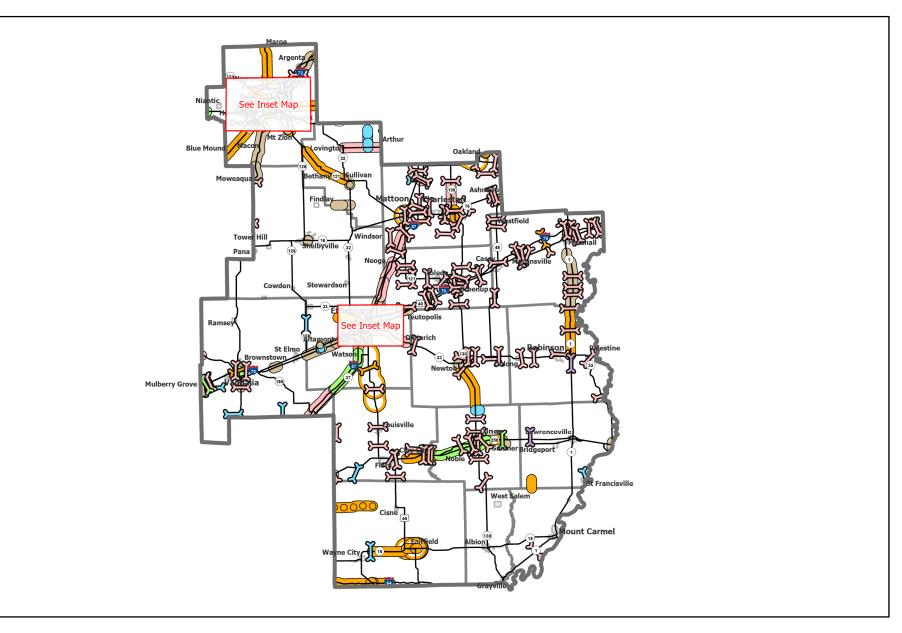
#### TAMP Award Award Route / City Category County Description Date Cost MAINTAIN & SERVICE ITS EQUIPMENT VARIOUS (ADD) DISTRICT-WIDE 01-27-2023 35,000 0-01113-7001 MISCELLANEOUS MISCELLANEOUS IMPROVEMENTS VARIOUS (ADD) DISTRICT-WIDE VARIOUS LOCATIONS 07-22-2022 259,260 0-02177-7003 **GUARDRAIL** MISCELLANEOUS IMPROVEMENTS VARIOUS (ADD) DISTRICT-WIDE VARIOUS LOCATIONS 05-09-2023 458,310 0-02177-7014 **GUARDRAIL** MISCELLANEOUS IMPROVEMENTS VARIOUS (ADD) COLES VARIOUS RR INTERCONNECTS 07-22-2022 258,916 MATTOON EFFINGHAM **RR INTERCONNECT EFFINGHAM** MACON DECATUR 0-04003-7001 MISCELLANEOUS IMPROVEMENTS VARIOUS (C/O) DISTRICT-WIDE **ON-CALL ENGINEERING** 08-03-2022 500,000 P.E. (PHASE I) 7-80621-0435 P.E. (PHASE II) PRELIMINARY ENGINEERING P.E. (CONSULTANT TSL) P.E. (CONSULTANT PLANS) MISCELLANEOUS IMPROVEMENTS VARIOUS **ON-CALL ENGINEERING** (C/O) DISTRICT-WIDE 08-16-2022 500,000 P.E. (PHASE I) 7-80621-0464 P.E. (PHASE IÍ) PRELIMINARY ENGINEERING P.E. (CONSULTANT TSL) P.E. (CONSULTANT PLANS) MISCELLANEOUS IMPROVEMENTS VARIOUS DISTRICT-WIDE **ON-CALL ENGINEERING** 09-08-2022 1,000,000 P.E. (PHASE I) 7-80621-0432 P.E. (PHASE IÍ) PRELIMINARY ENGINEERING P.E. (CONSULTANT TSL) P.E. (CONSULTANT PLANS) MISCELLANEOUS IMPROVEMENTS VARIOUS DISTRICT-WIDE **ON-CALL ENGINEERING** 04-06-2023 1,000,000 P.E. (PHASE I) 7-80621-0436 P.E. (PHASE II) PRELIMINARY ENGINEERING P.E. (CONSULTANT TSL) P.E. (CONSULTANT PLANS) MISCELLANEOUS IMPROVEMENTS

# ILLINOIS HIGHWAY PROGRAM ACCOMPLISHMENTS FY 2023 REBUILD ILLINOIS PROGRAM - STATE PROJECTS

Route / City		County	Description	TAMP Category	Award Date	Award Cost
VARIOUS 7-80621-0440		DISTRICT-WIDE	ON-CALL ENGINEERING CONSTRUCTION ENGINEERING		08-18-2022	500,000
				MISCELLANE	EOUS IMPROVE	MENTS
VARIOUS 7-80621-0465		DISTRICT-WIDE	ON-CALL ENGINEERING CONSTRUCTION ENGINEERING		12-15-2022	1,000,000
7-0002 1-0403					EOUS IMPROVE	MENTS
VARIOUS 7-80621-0466		DISTRICT-WIDE	ON-CALL ENGINEERING CONSTRUCTION ENGINEERING		02-07-2023	1,000,000
					EOUS IMPROVE	MENTS
VARIOUS 7-80621-0474		DISTRICT-WIDE	ON-CALL ENGINEERING CONSTRUCTION ENGINEERING		05-05-2023	1,000,000
				MISCELLANE	EOUS IMPROVE	MENTS
VARIOUS 7-80621-0477		DISTRICT-WIDE	ON-CALL ENGINEERING P.E. (PHASE I) P.E. (PHASE II) PRELIMINARY ENGINEERING P.E. (CONSULTANT TSL)		04-11-2023	750,000
			P.E. (CONSULTANT PLANS)	MISCELLANE	EOUS IMPROVE	MENTS
VARIOUS 0-01476-7001	(ADD)	VARIOUS	D-7 HT PVMNT MRK RPR 23-08 PAVEMENT MARKING		10-12-2022	718,175
				MISCELLANE	EOUS IMPROVE	MENTS
VARIOUS 7-50355-2023		CLARK COLES CUMBERLAND	BRIDGE DECK SEALING BRIDGE DECK SEALING		03-29-2023	91,753
		VARIOUS		PRESERVAT	ION - BRIDGES	]
VARIOUS 7-50355-2123					03-29-2023	56,236
		RICHLAND VARIOUS		PRESERVAT	ION - BRIDGES	
VARIOUS 7-84100-2023		DISTRICT-WIDE	MISCELLANEOUS UTILITY ADJU UTILITY ADJUSTMENT	STMENTS	01-13-2023	207,505
				MISCELLANE	EOUS IMPROVE	MENTS

# ILLINOIS HIGHWAY PROGRAM ACCOMPLISHMENTS FY 2023 REBUILD ILLINOIS PROGRAM - STATE PROJECTS

Route / City	County	Description	TAMP Category	Award Date	Award Cost
VARIOUS 7-88000-2023	DISTRICT-WIDE	MISCELLANEOUS RAILROAD F RR FLAGGER	ROAD FLAGGERS	09-08-2022	276,187
			MISCELLANE	EOUS IMPROVE	MENTS



#### FOR THE RECORD FY 2023

# DISTRICT 7

Region 4 Engineer, Jeff Myers State Highway Building 400 West Wabash Effingham, Illinois 62401-2699

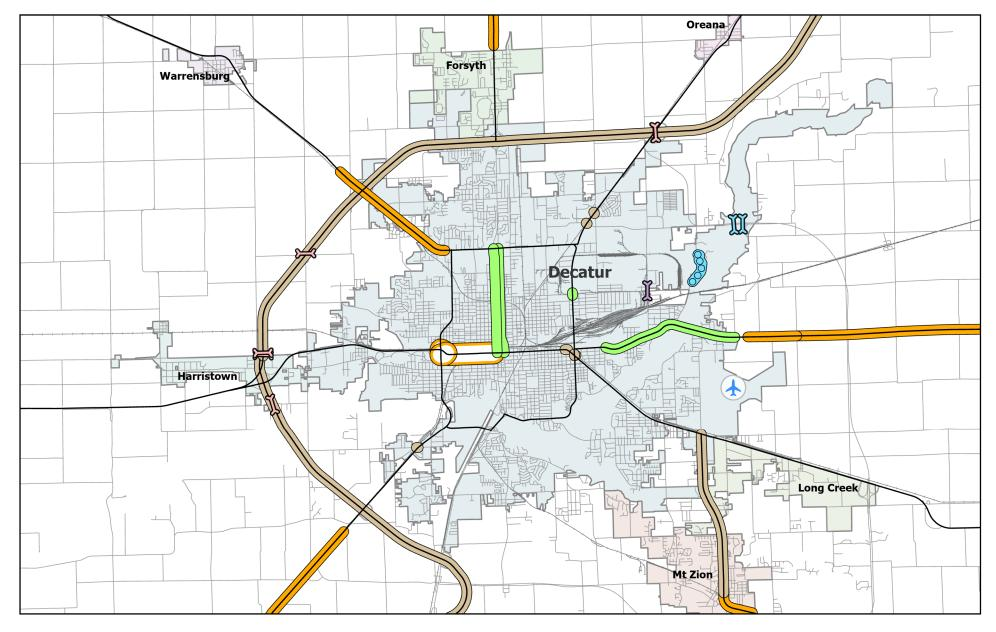
Construction Engineering Land Acquisition Bridge Improvement ĩ Initial Construction 0000  $\subset$ ¥ Category 0000 Preservation **ﷺ** 0000 Reconstruction ⊨ 0000 Rehabilitation TAMP ۲ 0000 Maintenance

0000

Miscellaneous

 $\square$ 

¥



#### FOR THE RECORD FY 2023

DISTRICT 7

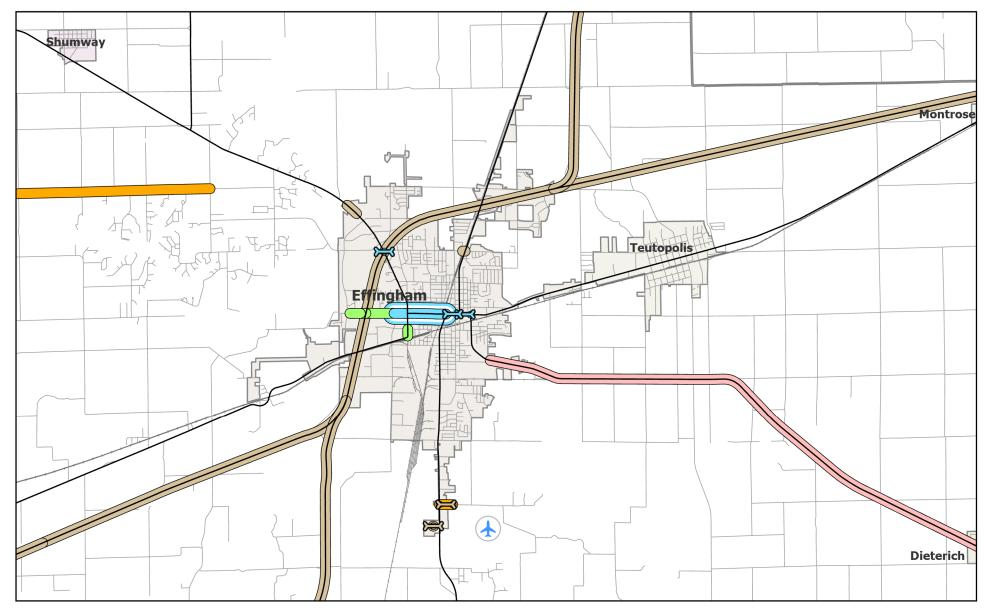
Airport 🔥

Construction Engineering Land Acquisition Bridge Improvement



DECATUR AND VICINITY

Region 4 Engineer, Jeff Myers State Highway Building 400 West Wabash Effingham, Illinois 62401-2699



FOR THE RECORD FY 2023			Construction	Engineering	Land Acquisition	Bridge Improvement
	Airport 🔥	Initial Construction		0000		¥
DISTRICT 7	County	Preservation		0000		¥
		Reconstruction		0000		¥
EFFINGHAM AND VICINITY		Rehabilitation		0000	$\bigcirc$	<b>&gt;&gt;</b>
Region 4 Engineer, Jeff Myers State Highway Building		Maintenance		0000	$\bigcirc$	¥
400 West Wabash Effingham, Illinois 62401-2699		Miscellaneous		0000	$\bigcirc$	ž

DISTRICT EIGHT PROJECTS

EXHIBIT A

TAMP Award Award Description Date Route / City County Category Cost Interstates I-55/70 & I-64 WEIGHT STATIONS 08-05-2022 I 55 (ADD) MADISON 17,348 70 ST. CLAIR MISCELLANEOUS 1 US 40 I 64 US 50 **O'FALLON** 0-00751-8001 MISCELLANEOUS IMPROVEMENTS 55 (ADD) ST. CLAIR B & O, CONRAIL & TRRA RR IN EAST ST LOUIS 07-11-2023 1,292,571 L 1 70 BRIDGE JOINT REPLACE/REPAIR US 40 EAST ST. LOUIS 0-01292-8002 **PRESERVATION - BRIDGES** (ADD) MADISON I 55 I-270 TO MACOUPIN CO LINE 05-19-2023 589.483 LIVINGSTON PATCHING EDWARDSVILLE HAMEL 0-02177-8024 MISCELLANEOUS IMPROVEMENTS POPLAR ST COLLECTOR - DISTRIBUTOR (WB) 12-31-2022 I 55 (C/O) ST. CLAIR 750 I 64 0.1 MI E OF POPLAR ST BRIDGE I 64 WB CD LAND ACQUISITION EAST ST. LOUIS 8-00137-0323 **REHABILITATION - BRIDGES** I 55 (ADD) ST. CLAIR RR. ILL 3 & 8TH ST 07-11-2023 432.000 BRIDGE PAINTING 1 64 (EASTBOUND) EAST ST. LOUIS 0-01376-8005 **PRESERVATION - BRIDGES** POPLAR ST COMPLEX - ILL 3 RAMPS I 55 (C/O) ST. CLAIR 10-17-2022 2,372,297 I 64 P.E. (PHASE I) P.E. (PHASE II) ILL 3 RAMP FROM EB I-55/64 TO SB ILL 3 EAST ST. LOUIS 8-00840-0100 **RECONSTRUCTION - BRIDGES** 

# ILLINOIS HIGHWAY PROGRAM ACCOMPLISHMENTS FY 2023 REBUILD ILLINOIS PROGRAM - STATE PROJECTS

Route / City		County	Description	TAMP Category	Award Date	Award Cost
I 55 I 64 ILL 3 RAMP FROM NB ILL 3 TO EB I-55/64 EAST ST. LOUIS 8-00841-0100	(C/O)	ST. CLAIR	POPLAR ST COMPLEX - ILL 3 R/ P.E. (PHASE I) P.E. (PHASE II)	AMPS	10-17-2022	2,372,297
				RECONSTRUC	CTION - BRIDG	ES
I 55 I 64 US 40 ILL 3 EAST ST. LOUIS		ST. CLAIR	MISSISSIPPI RIVER TO I-64 (TRI INTCHG P.E. (PHASE I) P.E. (PHASE II)	-LEVEL)	10-17-2022	2,372,297
8-00485-0200				RECONSTRUC	CTION - PAVEM	ENTS
I 55 I 70 US 40 EAST ST. LOUIS	(ADD)	ST. CLAIR	B & O, CONRAIL & TRRA RR IN E LAND ACQUISITION	EAST ST LOUIS	01-31-2023	2,147
8-00443-0323				PRESERVATIO	ON - BRIDGES	
I 55 US 40 EAST ST. LOUIS	(ADD)	ST. CLAIR	BOWMAN PUMP STATION PUMP REPLACEMENT		07-11-2023	346,610
8-82930-2400				MAINTENANC	E - PAVEMENT	S
I 55 I 70 US 40	(C/O)	MADISON	PLEASANT RIDGE RD LAND ACQUISITION		06-30-2023	906
8-00585-0300				RECONSTRUCTION - BRIDGES		ES
I 64 US 50 SHILOH	(ADD)	ST. CLAIR	WEIGH STATION IN O'FALLON ARCHITECTURAL ENGINEERING	G	07-18-2022	89,650
0-00751-8002				MISCELLANE	OUS IMPROVEI	MENTS
l 64 (EASTBOUND) 0-02177-8023	(ADD)	CLINTON	EB SUGAR CREEK OVERFLOW DAMIANSVILLE AND EB SUGAR E OF ST. CLAIR CO. LINE BRIDGE APPROACH ROADWAY	CREEK 3.9 MI	02-08-2023	101,479
					OUS IMPROVEI	MENTS

#### ILLINOIS HIGHWAY PROGRAM ACCOMPLISHMENTS FY 2023 REBUILD ILLINOIS PROGRAM - STATE PROJECTS

#### TAMP Award Award Route / City County Description Category Date Cost 0.9 MI W OF CH 11 TO JEFFERSON CO LINE I 64 (ADD) WASHINGTON 07-12-2023 2,704,152 RICHVIEW PATCHING 8-00971-0000 **MAINTENANCE - PAVEMENTS** ST. CLAIR 0.5 MI W OF ILL 159 TO 0.5 MI E OF I 64 03-29-2023 1,321,723 US 50 GREENMOUNT RD FAIRVIEW HEIGHTS PATCHING SHILOH **O'FALLON** 8-00958-0000 MAINTENANCE - PAVEMENTS 0.4 MI W OF GREENMOUNT RD TO 1.1 MI W 18 I 64 (ADD) ST. CLAIR 06-30-2023 US 50 **OF ILL 158** LAND ACQUISITION O'FALLON SHILOH 8-00567-0300 **INITIAL CONSTRUCTION - PAVEMENTS** 0.4 MI W OF GREENMOUNT RD TO 1.1 MI W I 64 ST. CLAIR 08-17-2022 236,298 US 50 **OF ILL 158 O'FALLON** P.E. (PHASE II) SHILOH 8-00567-1200 **INITIAL CONSTRUCTION - PAVEMENTS** BN RR TO FAYETTE CO LINE 07-11-2023 1 70 (ADD) BOND 116.268 8-00847-0000 **CRACK & JOINT SEALING PRESERVATION - PAVEMENTS** I 255 (ADD) MADISON RAMP 1 & RDWY B 09-09-2022 634,809 COLLINSVILLE BRIDGE PAINTING 0-01376-8001 **PRESERVATION - BRIDGES** I 255 KELLER PUMP STATION S OF COLLINSVILLE (ADD) ST. CLAIR 07-11-2023 182,000 8-82930-0019 RD PUMP REPLACEMENT MAINTENANCE - PAVEMENTS I 255 (C/O) MONROE JEFFERSON BARRACKS BRIDGE 09-14-2022 23,750,000 US 50 BRIDGE PAINTING BRIDGE JOINT REPLACE/REPAIR COLUMBIA BRIDGE DECK OVERLAY 8-00538-2200 **PRESERVATION - BRIDGES**

# ILLINOIS HIGHWAY PROGRAM ACCOMPLISHMENTS FY 2023 REBUILD ILLINOIS PROGRAM - STATE PROJECTS

Route / City		County	Description	TAMP Category	Award Date	Award Cost
I 255 ILL 3 US 50 DUPO CAHOKIA HEIGHTS 8-00513-0200	(C/O)	ST. CLAIR	ILL 3 AT DUPO TO ILL 15 P.E. (PHASE II)		09-01-2022	1,270,063
5-00313-0200				REHABILITAT	TION - PAVEMEI	NTS
I 270 GLEN CARBON 0-01376-8002	(ADD)	MADISON	MERIDIAN RD BRIDGE PAINTING		02-08-2023	490,150
				PRESERVATI	ION - BRIDGES	
I 270 ILL 255 MADISON EDWARDSVILLE 8-08800-2870	(ADD)	MADISON	SB IL 255 N OF I-270 & EB I-270 ROCKS CANAL BRIDGE SIGN BOARD SYSTEM	) AT CHAIN OF	09-09-2022	1,247,940
5-00000-2070				MISCELLANE	Eous Improve	MENTS
l 270 8-82222-0000		MADISON	MISSISSIPPI RIVER BRIDGE REPLACEMENT BRIDGE APPROACH ROADWA STRUCTURES = 1	Y	08-09-2022	476,751,570
				RECONSTRU	JCTION - BRIDO	SES
l 270 MADISON 8-82220-1000		MADISON	MISSISSIPPI RIVER TO CHAIN CANAL BRIDGE RECONSTRUCTION MILES = 1.35	OF ROCKS	08-09-2022	19,495,940
				RECONSTRU	JCTION - PAVE	MENTS
l 270 8-82222-0230		MADISON	MISSISSIPPI RIVER P.E. (PHASE II)		07-29-2022	243
				RECONSTRU	JCTION - BRIDO	SES
l 270 8-82222-0500		MADISON	MISSISSIPPI RIVER CONSTRUCTION ENGINEERIN	-	08-16-2022	3,500,000
				RECONSTRU	JCTION - BRIDO	ES
I 270 GRANITE CITY PONTOON BEACH MADISON		MADISON	MISSISSIPPI RIVER BRIDGE T P.E. (PHASE I)	0 E OF ILL 111	09-22-2022	313,955
8-82220-0163				INITIAL CONS	STRUCTION - P	AVEMENTS

EXHIBIT A

Route / City		County	Description	TAMP Category	Award Date	Award Cost
270   270 GLEN CARBON PONTOON BEACH 8-00343-2100	(C/O)	MADISON	0.2 MI E OF ILL 111 TO 0.5 MI E C P.E. (PHASE I) P.E. (PHASE II)	DF I-55/70	05-05-2023	1,500,000
0-00040-2100				REHABILITAT	TION - PAVEMEN	NTS
U.S. Routes						
US 40 0-02177-8006	(ADD)	MADISON	SILVER CREEK 1.6 MI W OF ILL BRIDGE JOINT REPLACE/REPAI BRIDGE REPAIR		05-19-2023	600,000
				MAINTENAN	CE - BRIDGES	
US 40 HIGHLAND 8-00695-1000	(ADD)	MADISON	W TRIB SUGAR CREEK CULVERT EXTENSION		12-19-2022	101,642
				MISCELLANE	EOUS IMPROVE	MENTS
US 40 8-00970-0000	(ADD)	MADISON	SILVER CREEK 1.6 MI W OF ILL BRIDGE JOINT REPLACE/REPAI BRIDGE REPAIR		05-19-2023	448,120
				MAINTENAN	CE - PAVEMENT	S
US 40 GREENVILLE SMITHBORO MULBERRY GROVE	(C/O)	BOND	0.3 MI W OF ILL 127 TO FAYETTE DESIGNED OVERLAY ADA IMPROVEMENTS MILES = 8.13	E CO LINE	02-08-2023	9,076,468
8-00354-0000				REHABILITAT	ION - PAVEMEN	NTS
US 40 SMITHBORO 8-00354-1000	(C/O)	BOND	B&N RR AT SMITHBORO BRIDGE DECK OVERLAY BRIDGE JOINT REPLACE/REPAI	R	02-08-2023	907,547
					ON - BRIDGES	]
US 50 IUKA 8-00845-0000	(ADD)	MARION	METCALF RD TO CLAY CO LINE CRACK & JOINT SEALING		03-29-2023	101,522
				PRESERVAT	ON - PAVEMEN	TS
US 67 ALTON 8-00297-0200		MADISON	MISSISSIPPI RIVER (CLARK BRI P.E. (BRIDGE INSPECTION)	DGE)	05-19-2023	1,077,024
				MISCELLANE	EOUS IMPROVE	MENTS

EXHIBIT A

Route / City		County	Description	TAMP Category	Award Date	Award Cost
US 67 8-00655-0220	(C/O)	GREENE	APPLE CREEK OVERFLOW 3.5 M HALL P.E. (PHASE I) P.E. (PHASE II) P.E. (CONSULTANT TSL)	/I S OF WHITE	08-22-2022	364,225
			, , , , , , , , , , , , , , , , , , ,	RECONSTRUC	CTION - BRIDG	ES
Illinois Routes						
ILL 3 EVANSVILLE	(ADD)	RANDOLPH	KASKASKIA RIVER IN EVANSVIL BRIDGE PAINTING	LE	07-11-2023	1,432,548
0-01292-8001				PRESERVATIO	ON - BRIDGES	
ILL 3 VENICE GRANITE CITY HARTFORD MADISON 0-02177-8015	(ADD)	MADISON	MCKINLEY BRIDGE TO NEW PO PATCHING	AG RD	02-27-2023	516,396
0.02111.0010				MAINTENANC	E - PAVEMENT	S
ILL 3 8-00846-0000	(ADD)	JERSEY	0.1 MI N OF GRAFTON HILLS DR TO ILL 109 CRACK & JOINT SEALING	IN GRAFTON	03-29-2023	145,017
			CRACK & JOINT SEALING	PRESERVATIO	)n - Pavemen'	TS
ILL 3 GODFREY 8-56067-0223	(C/O)	MADISON	AT W DELMAR AVE & PIERCE LN P.E. (PHASE II)	I	06-14-2023	124,798
0-30007-0223				MISCELLANEO	OUS IMPROVE	MENTS
ILL 3 GODFREY	(C/O)	MADISON DISTRICT-WIDE	AT W DELMAR AVE & PIERCE LN LAND ACQUISITION	I	10-31-2022	428,139
8-56067-0323				MISCELLANEO	OUS IMPROVE	MENTS
ILL 3 GRANITE CITY	(C/O)	MADISON	AT 20TH ST IN GRANITE CITY LAND ACQUISITION		10-31-2022	3,603
8-00703-0322				RECONSTRUC	CTION - PAVEN	IENTS
ILL 3 RELOCATION EAST ST. LOUIS SAUGET		ST. CLAIR	0.1 MI S OF RIVER PARK CONNE LOUIS TO MONSANTO AVE IN S/ P.E. (ROW)		03-16-2023	540,667
8-00766-0100				INITIAL CONS	TRUCTION - PA	VEMENTS

EXHIBIT A

Route / City		County	Description	TAMP Category	Award Date	Award Cost
ILL 3 COLUMBIA 8-00693-0000		MONROE	I-255 TO GILMORE LAKE RD STANDARD OVERLAY MILES = 5.72		07-25-2022	10,232,828
				REHABILITAT	TION - PAVEMEI	NTS
ILL 3 ILL 150 ILL 4 CHESTER RUMA RED BUD ELLIS GROVE EVANSVILLE ROCKWOOD PERCY STEELEVILLE		RANDOLPH	ILL 3: MONROE CO LINE TO JAO LINE; ILL 150: MISSISSIPPI RIVE CO LINE PATCHING		10-04-2022	1,023,182
8-00956-0000				MAINTENAN	CE - PAVEMEN	rs
ILL 3 8-00593-0000	(C/O)	RANDOLPH	NINE MILE CREEK 4 MI S OF E BRIDGE REPLACEMENT STRUCTURES = 1	/ANSVILLE	12-19-2022	7,890,086
			STRUCTURES - T	RECONSTRU	JCTION - BRIDO	GES
ILL 3 8-00593-0323	(C/O)	RANDOLPH	NINE MILE CREEK 4 MI S OF EV	/ANSVILLE	07-31-2022	77,919
				RECONSTRU	JCTION - BRIDO	GES
ILL 3 8-00593-0423		RANDOLPH	NINE MILE CREEK 4 MI S OF EV UTILITY ADJUSTMENT	/ANSVILLE	10-12-2022	328,609
				RECONSTRU	JCTION - BRIDO	SES
ILL 3 ILL 150 ILL 4 STATE ST CHESTER ROCKWOOD PERCY		RANDOLPH	ILL 3: ILL 150 TO JACKSON CO ILL 3 (OPDYKE ST) TO PERRY ( P.E. (PHASE I) P.E. (PHASE II)	LINE; ILL 150: CO LINE	08-16-2022	2,000,000
STEELEVILLE 8-00584-0250				RECONSTRU	JCTION - PAVE	MENTS
ILL 4 0-01376-8004	(ADD)	MADISON	US 40 1.5 MI W OF ST. JACOB BRIDGE PAINTING		03-29-2023	631,797
				PRESERVAT	ION - BRIDGES	

# ILLINOIS HIGHWAY PROGRAM ACCOMPLISHMENTS FY 2023 REBUILD ILLINOIS PROGRAM - STATE PROJECTS

Route / City		County	Description	TAMP Category	Award Date	Award Cost
ILL 13 ILL 158 BELLEVILLE 0-01332-8001	(ADD)	ST. CLAIR	AT ICRR IN BELLEVILLE RR CROSSING IMPROVEMENT		03-23-2023	150,000
				MISCELLANE	OUS IMPROVE	MENTS
ILL 13 VARIOUS BELLEVILLE CAHOKIA HEIGHTS 8-00688-0100	(C/O)	DISTRICT-WIDE ST. CLAIR	ILL 157 TO 23RD ST P.E. (PHASE I) P.E. (PHASE II)		11-23-2022	3,176,969
0-00000-0100				RECONSTRU	CTION - PAVEN	IENTS
ILL 16 JERSEYVILLE 0-02177-8016	(ADD)	JERSEY	MOUNDS ST IN JERSEYVILLE T PATCHING	O 1.3 MI E	05-19-2023	267,960
0.02117.0010				MAINTENANC	E - PAVEMENT	S
ILL 111 BETHALTO 0-00167-8002	(ADD)	MADISON	WOOD RIVER YARD DEMOLITION		06-12-2023	100,000
				MISCELLANE	OUS IMPROVE	MENTS
ILL 111 US 67 GODFREY 8-00490-0000		MADISON	0.1 MI N OF AIRPORT RD TO ILL GODFREY STANDARD OVERLAY ADA IMPROVEMENTS	. 3 IN	10-24-2022	5,485,505
			MILES = 3.09	REHABILITAT	ION - PAVEMEN	ITS
ILL 111 SOUTH ROXANA 8-00576-0323	(C/O)	MADISON	CAHOKIA DIVERSION CANAL 3 LAND ACQUISITION	MI N OF I-270	11-30-2022	70,314
0 00010 0020				PRESERVATIO	ON - BRIDGES	]
ILL 111 PONTOON BEACH 8-00747-0300		MADISON	AT CHAIN OF ROCKS RD LAND ACQUISITION		10-31-2022	8,224
0 00141 0000				MISCELLANE	OUS IMPROVE	MENTS
ILL 111 PONTOON BEACH 8-00519-0000		MADISON	0.1 MI S OF PONTOON RD TO 0. HORSESHOE LAKE RD DESIGNED OVERLAY ADA IMPROVEMENTS MILES = 1.73	1 MI S OF	05-19-2023	3,603,769
				REHABILITAT	ION - PAVEMEN	ITS

# ILLINOIS HIGHWAY PROGRAM ACCOMPLISHMENTS FY 2023 REBUILD ILLINOIS PROGRAM - STATE PROJECTS

Route / City		County	Description	TAMP Category	Award Date	Award Cost
ILL 111 PONTOON BEACH 8-00579-0300	(ADD)	MADISON	NW & CNW RR & BIKE TRAIL 0.2 162 LAND ACQUISITION	MINOFILL	01-31-2023	600
				PRESERVATI	ON - BRIDGES	]
ILL 111 FAIRMONT CITY 8-00857-0100	(C/O)	ST. CLAIR	CONRAIL & B&O RR N EDGE OF WASHINGTON PARK P.E. (PHASE I) P.E. (PHASE II)		02-03-2023	1,270,478
				RECONSTRU	ICTION - BRIDG	ES
ILL 127 0-02177-8002	(ADD)	CLINTON	FLAT BRANCH CREEK 8.1 MI N ( BRIDGE REPAIR BRIDGE JOINT REPLACE/REPAI		07-25-2022	545,545
					CE - BRIDGES	
ILL 140 ALTON 8-00467-2000	(C/O)	MADISON	MONUMENT AVE TO TERRA DR STANDARD OVERLAY MILES = 0.59	IN ALTON	03-29-2023	1,689,154
				REHABILITAT	ION - PAVEMEN	NTS
ILL 143 ILL 3 ILL 111 ILL 157 WOOD RIVER ALTON CAHOKIA HEIGHTS	(ADD)	MADISON ST. CLAIR	IL 3 AT IL 143; IL 3/111 AT BLOOM IL 140; IL 157 AT PARIS AVE. AND LAZERCHEFF DR. TRAF SIGNAL MODERNIZATION	0	07-25-2022	697,430
0-01495-8001				MISCELLANE	OUS IMPROVE	MENTS
ILL 143 ILL 140 ILL 100 WOOD RIVER ALTON EAST ALTON HIGHLAND GRAFTON	(ADD)	MADISON JERSEY	ILL 143 FROM US 67 TO ILL 3; IL ILL 143 TO BROADWAY; ILL 143 E OF PRAIRIE RD TO 0.1 MI W C PARK RD; ILL 100 FROM 0.2 MI E ST IN GRAFTON TO 0.3 MI W OF RD GUARDRAIL	FROM 0.2 MI F HIGHLAND E OF BROWN	10-24-2022	3,153,333
ELSAH 8-08800-3020				MISCELLANE	OUS IMPROVE	MENTS
ILL 143 US 40 HIGHLAND ST. JACOB		MADISON	0.2 MI E OF ILL 4 TO 0.1 MI E OF (WALNUT ST) STANDARD OVERLAY MILES = 6.87	ILL 143	12-19-2022	5,392,525
8-00695-0000				REHABILITAT	ION - PAVEMEN	NTS

EXHIBIT A

Route / City		County	Description	TAMP Category	Award Date	Award Cost
ILL 150 8-00580-2200	(C/O)	RANDOLPH	MISSISSIPPI RIVER AT CHESTEI BRIDGE REPAIR		09-27-2022	3,000,000
				MAINTENAN	CE - BRIDGES	
ILL 157 CAHOKIA HEIGHTS	(ADD)	ST. CLAIR	AT LAKE/FOLEY DR PATCHING		02-08-2023	592,843
0-02177-8009				MAINTENAN	CE - PAVEMEN	rs
ILL 157 EDWARDSVILLE GLEN CARBON 8-00696-0000		MADISON	ST. LOUIS ST TO S UNIVERSITY EDWARDSVILLE STANDARD OVERLAY ADA IMPROVEMENTS MILES = 4.61	DR IN	05-19-2023	8,186,958
				REHABILITA	TION - PAVEMEI	NTS
ILL 159 TROY RD MARYVILLE GLEN CARBON EDWARDSVILLE	(C/O)	MADISON	0.1 MI N OF CENTER GROVE RE EDWARDSVILLE TO COUNTY LN STANDARD OVERLAY ADA IMPROVEMENTS MILES = 5.72		02-08-2023	12,374,453
8-00698-0000				REHABILITA	TION - PAVEMEI	NTS
ILL 159 SWANSEA BELLEVILLE 8-00684-0000		ST. CLAIR	ALEXA DR TO 0.1 MI S OF DOUG BELLEVILLE DESIGNED OVERLAY ADA IMPROVEMENTS	GLAS AVE IN	03-29-2023	2,891,486
			MILES = 0.94	REHABILITA	TION - PAVEMEI	NTS
ILL 160 HIGHLAND GRANTFORK	(ADD)	MADISON	JOHN ST IN GRANTFORK TO US PATCHING	\$ 40	02-08-2023	544,881
0-02177-8014				MAINTENAN	CE - PAVEMEN	ſS
ILL 160 8-00788-0323	(C/O)	CLINTON	AT WESCLIN HIGH SCHOOL		06-30-2023	377
0.00100-0020				MISCELLAN	Eous Improve	MENTS
ILL 161 ILL 161 C CENTRALIA	(C/O)	CLINTON MARION	BROOKS AVE TO PLEASANT AVI CENTRALIA LAND ACQUISITION	E IN	07-31-2022	5,628
8-00480-2335				MISCELLAN	EOUS IMPROVE	MENTS

#### ILLINOIS HIGHWAY PROGRAM ACCOMPLISHMENTS FY 2023 REBUILD ILLINOIS PROGRAM - STATE PROJECTS

#### TAMP Award Award Route / City County Description Category Date Cost ILL 162 (C/O) MADISON ILL 157 (N JCT) RELOCATION TO ILL 157 (S 10-31-2022 73,513 ILL 157 JCT) **GLEN CARBON** LAND ACQUISITION 8-89397-0101 **INITIAL CONSTRUCTION - PAVEMENTS** ILL 163 (ADD) ST. CLAIR ILL 157 TO S PRAIRIE DUPONT CREEK 09-09-2022 2,337,628 8-08800-2701 NEW SHOULDERS MISCELLANEOUS IMPROVEMENTS ILL 177 (C/O) ST. CLAIR COUNTY RD TO MINE RD IN MASCOUTAH 10-31-2022 449 MASCOUTAH LAND ACQUISITION 8-00480-2323 MISCELLANEOUS IMPROVEMENTS ILL 203 (ADD) ST. CLAIR OHIO AVE TO 0.1 MI N OF I-55/70 IN MADISON 360,099 05-16-2023 MADISON STANDARD OVERLAY 0-00167-8001 MISCELLANEOUS IMPROVEMENTS ILL 255 (ADD) MADISON ILL 143 TO 0.1 MI N OF SEMINARY RD 07-05-2023 15,205,837 ROXANA SMART OVERLAY MILES = BETHALTO 18 43 WOOD RIVER ALTON 8-00806-0000 **PRESERVATION - PAVEMENTS** 0.4 MI S OF SHORT RD TO JERSEY CO LINE ILL 267 (ADD) GREENE 07-25-2023 3,649,851 GREENFIELD NEW SHOULDERS ROCKBRIDGE 0-00818-8001 MISCELLANEOUS IMPROVEMENTS 0.4 MI S OF SHORT RD TO JERSEY CO LINE ILL 267 GREENE 07-25-2023 7,907,943 GREENFIELD DESIGNED OVERLAY ROCKBRIDGE ADA IMPROVEMENTS 8-00409-0000 MILES = 10.07 **REHABILITATION - PAVEMENTS**

#### **DISTRICT 8**

#### Other Roads & Streets

1ST ST CONNECTOR MADISON 8-11117-0023	(C/O) ST. CL4	AIR 1ST ST TO COLLINSVILLE RD NEAR GATEWAY 03-29-2023 RACETRACK P.E. (PHASE I)	32,343
0 0020		INITIAL CONSTRUCTION - PA	AVEMENTS

# ILLINOIS HIGHWAY PROGRAM ACCOMPLISHMENTS FY 2023 REBUILD ILLINOIS PROGRAM - STATE PROJECTS

Route / City		County	Description	TAMP Category	Award Date	Award Cost
1ST ST CONNECTOR MADISON 8-11117-0123	(C/O)	ST. CLAIR	1ST ST TO COLLINSVILLE AVE N GATEWAY RACETRACK P.E. (PHASE I)	IEAR	03-29-2023	129,374
0-1117-0120				INITIAL CON	STRUCTION - PA	AVEMENTS
BROADWAY ST OLD US 50 8-00658-0000		CLINTON	0.5 MI W OF ILL 160 IN TRENTON CULVERT REPLACEMENT	N	03-29-2023	141,088
8-00038-0000				MISCELLANE	EOUS IMPROVE	MENTS
KING BRIDGE EAST ST. LOUIS 8-00296-2000		ST. CLAIR	MLK BRIDGE IN EAST ST. LOUIS BRIDGE DECK SEALING	3	06-09-2023	82,699
8-00296-2000				PRESERVAT	ION - BRIDGES	
N SIU ENT RD (NB & SB)	(C/O)	MADISON	N&W RR 1.3 MI S OF ILL 143 RR FLAGGER		08-18-2022	19,377
8-89347-0450				REHABILITAT	TION - BRIDGES	
RELOCATED IL 158 SHILOH 8-00479-0200	(C/O)	ST. CLAIR	ILL 177 TO ILL 161 P.E. (PHASE II) P.E. (CONSULTANT TSL) P.E. (CONSULTANT PLANS)		09-02-2022	1,370,440
			T.E. (CONSOLIANT LANS)	INITIAL CON	STRUCTION - PA	<b>AVEMENTS</b>
VARIOUS 0-01113-8001	(ADD)	DISTRICT-WIDE	MAINTAIN & SERVICE ITS EQUIF MISCELLANEOUS	PMENT	09-16-2022	142,609
				MISCELLANE	EOUS IMPROVE	MENTS
VARIOUS 0-02068-8001	(ADD)	DISTRICT-WIDE	VARIOUS LOCATIONS WEED CONTROL		12-19-2022	192,982
				MISCELLANE	EOUS IMPROVE	MENTS
VARIOUS 0-02095-8001	(ADD)	MADISON ST. CLAIR RANDOLPH SANGAMON VARIOUS	PUMPS STATION REPAIRS MISCELLANEOUS		07-11-2023	451,300
				MISCELLANE	EOUS IMPROVE	MENTS

Award

#### **ILLINOIS HIGHWAY PROGRAM ACCOMPLISHMENTS** FY 2023 REBUILD ILLINOIS PROGRAM - STATE PROJECTS

#### Route / City County Description Cost Category Date VARIOUS (ADD) MADISON **6" TRAILER MOUNTED DEWATERING PUMP** 04-28-2023 72,008 0-02095-8002 ST. CLAIR MISCELLANEOUS RANDOLPH BOND CALHOUN CLINTON GREENE MARION MONROE WASHINGTON JERSEY MISCELLANEOUS IMPROVEMENTS VARIOUS (ADD) DISTRICT-WIDE VARIOUS 04-27-2023 1,181,335 8-00966-0000 LIGHTING TRAF SIGNAL MODERNIZATION MISCELLANEOUS IMPROVEMENTS VARIOUS (C/O) DISTRICT-WIDE **ON-CALL ENGINEERING** 09-02-2022 1,000,000

#### **DISTRICT 8**

TAMP

Award

8-00651-0200	(C/O) DISTRICT-WIDE	P.E. SURVEYS (PHASE I) P.E. SURVEYS (PHASE II)	09-02-2022 1,000,000
			MISCELLANEOUS IMPROVEMENTS
VARIOUS 8-00693-0100	(C/O) DISTRICT-WIDE	ON-CALL ENGINEERING P.E. SURVEYS (PHASE I) P.E. SURVEYS (PHASE II)	09-21-2022 1,000,000
			MISCELLANEOUS IMPROVEMENTS
VARIOUS 8-00755-0000	(C/O) DISTRICT-WIDE	ON-CALL ENGINEERING P.E. SURVEYS (PHASE I) P.E. SURVEYS (PHASE II)	04-20-2023 1,000,000
			MISCELLANEOUS IMPROVEMENTS
VARIOUS 8-00362-0123	(ADD) DISTRICT-WIDE	ON-CALL ENGINEERING P.E. (ROW)	05-09-2023 750,000
			MISCELLANEOUS IMPROVEMENTS
VARIOUS 8-81084-0230	DISTRICT-WIDE	VARIOUS (TRAFFIC SIGNAL PE) PRELIMINARY ENGINEERING	04-27-2023 1,000,000
			MISCELLANEOUS IMPROVEMENTS
VARIOUS 8-00586-0223	DISTRICT-WIDE	ON-CALL ENGINEERING P.E. (PHASE I) P.E. (PHASE II)	11-04-2022 750,000
		. ,	MISCELLANEOUS IMPROVEMENTS

#### ILLINOIS HIGHWAY PROGRAM ACCOMPLISHMENTS FY 2023 REBUILD ILLINOIS PROGRAM - STATE PROJECTS

#### TAMP Award Award Route / City Description County Category Date Cost VARIOUS DISTRICT-WIDE **ON-CALL ENGINEERING** 08-16-2022 1,500,000 8-00691-0123 P.E. (PHASE I) P.E. (PHASE II) MISCELLANEOUS IMPROVEMENTS DISTRICT-WIDE VARIOUS **ON-CALL ENGINEERING** 08-17-2022 1,500,000 8-00691-0223 P.E. (PHASE I) P.E. (PHASE II) MISCELLANEOUS IMPROVEMENTS VARIOUS (ADD) DISTRICT-WIDE **ON-CALL ENGINEERING** 03-23-2023 1,000,000 P.E. (PHASE I) 8-81080-0023 P.E. (PHASE II) MISCELLANEOUS IMPROVEMENTS VARIOUS DISTRICT-WIDE **ON-CALL ENGINEERING** 250,000 05-24-2023 8-81080-0230 P.E. (PHASE I) P.E. (PHASE II) MISCELLANEOUS IMPROVEMENTS VARIOUS DISTRICT-WIDE **ON-CALL ENGINEERING** 01-18-2023 750,000 8-81080-0231 P.E. (PHASE I) P.E. (PHASE IÍ) MISCELLANEOUS IMPROVEMENTS VARIOUS **ON-CALL ENGINEERING** DISTRICT-WIDE 05-05-2023 1,000,000 8-81080-0233 P.E. (PHASE I) P.E. (PHASE II) MISCELLANEOUS IMPROVEMENTS VARIOUS DISTRICT-WIDE **ON-CALL ENGINEERING** 06-08-2023 500,000 P.E. (PHASE I) 8-81080-0239 P.E. (PHASE II) MISCELLANEOUS IMPROVEMENTS **ON-CALL ENGINEERING** VARIOUS (C/O) DISTRICT-WIDE 12-28-2022 500,000 8-00519-0100 CE QA/MATERIALS TESTING MISCELLANEOUS IMPROVEMENTS VARIOUS DISTRICT-WIDE **ON-CALL ENGINEERING** 750,000 (C/O) 11-04-2022 8-81081-0022 P.E. (PHASE I) P.E. (PHASE II) MISCELLANEOUS IMPROVEMENTS

# ILLINOIS HIGHWAY PROGRAM ACCOMPLISHMENTS FY 2023 REBUILD ILLINOIS PROGRAM - STATE PROJECTS

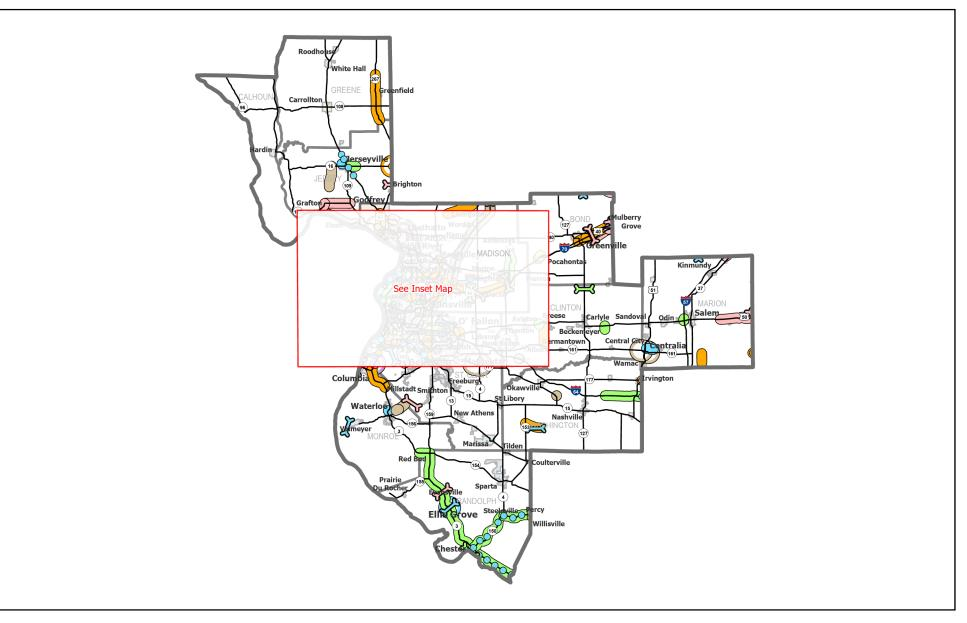
Route / City		County	Description	TAMP Category	Award Date	Award Cost
VARIOUS 8-88130-0230		DISTRICT-WIDE MADISON ST. CLAIR RANDOLPH MONROE	MISCELLANEOUS LAND ACQUIS LAND ACQUISITION	BITION	07-31-2022	633,687
		JERSEY		MISCELLANE	OUS IMPROVE	MENTS
VARIOUS 8-88140-0230		DISTRICT-WIDE ST. CLAIR MONROE	PRE-LAND ACQUISITION ACTIVI PRE-ACQUISITION ACTIVITY	TY	10-31-2022	144,529
		MADISON		MISCELLANE	OUS IMPROVE	MENTS
VARIOUS 8-88150-0230		DISTRICT-WIDE MADISON VERMILION ST. CLAIR JERSEY	POST-LAND ACQUISITION ACTIV POST-ACQUISITION ACTIVITY	/ITY	07-31-2022	350,061
		JERGET		MISCELLANE	OUS IMPROVE	MENTS
VARIOUS 0-01873-8001	(ADD)	STATE-WIDE	MAINTENANCE OF HIGH TENSIO CABLE BARRIER MEDIAN CABLE	ER		156,000
				MISCELLANE	OUS IMPROVE	MENTS
VARIOUS 8-88190-1023	(C/O)	DISTRICT-WIDE	MISCELLANEOUS UTILITIES UTILITY ADJUSTMENT		01-24-2023	107,476
				MISCELLANE	OUS IMPROVE	MENTS
VARIOUS 8-00767-0000	(C/O)	DISTRICT-WIDE	VARIOUS LOCATIONS (ISAS) ARCHAEOLOGICAL SURVEY		04-21-2023	1,000,000
				MISCELLANE	OUS IMPROVE	MENTS
VARIOUS 8-00778-0000	(C/O)	DISTRICT-WIDE	VARIOUS LOCATIONS (ISAS) ARCHAEOLOGICAL SURVEY		04-21-2023	1,000,000
				MISCELLANE	OUS IMPROVE	MENTS
VARIOUS 8-89313-2300		DISTRICT-WIDE	PAVEMENT PATCHING PATCHING		07-12-2023	1,706,661
				MISCELLANE	OUS IMPROVE	MENTS
VARIOUS 8-00039-0023		DISTRICT-WIDE	GUARDRAIL & MEDIAN CABLE II GUARDRAIL MEDIAN CABLE	NSTALLATION	07-22-2022	1,099,482
				MISCELLANE	OUS IMPROVE	MENTS

# ILLINOIS HIGHWAY PROGRAM ACCOMPLISHMENTS FY 2023 REBUILD ILLINOIS PROGRAM - STATE PROJECTS

			DISTRICT 0			
Route / City		County	Description	TAMP Category	Award Date	Award Cost
VARIOUS 8-00380-0123		DISTRICT-WIDE	UTILITY ENGINEERING COORD P.E. SUBSURFACE UTILITIES		02-17-2023 EOUS IMPROVEN	1,000,000
				MISCELLAN		AEN 15
VARIOUS 8-00765-0000	(C/O)	DISTRICT-WIDE	UTILITY ENGINEERING COORD P.E. SUBSURFACE UTILITIES	INATION	07-19-2022	1,000,000
				MISCELLAN	EOUS IMPROVE	<b>MENTS</b>
VARIOUS 8-00283-0023		DISTRICT-WIDE	RR FLAGGER AGREEMENT RR FLAGGER		08-18-2022	87,916
0 00200 0020				MISCELLAN	EOUS IMPROVE	MENTS
WEST HWY 50 O'FALLON 8-00826-0000	(C/O)	ST. CLAIR	0.1 MI W OF SCHANTZ RD TO AI O'FALLON SMART OVERLAY ADA IMPROVEMENTS MILES = 1.51	NNE AVE IN	07-25-2023	2,435,647
			MILES - 1.51	PRESERVAT	ION - PAVEMENT	S
WEST HWY 50 O'FALLON	(ADD)	ST. CLAIR	AT VENITA DR INTERSECTION IMPROVEMENT		07-25-2023	309,035
8-00826-1000				MISCELLAN	EOUS IMPROVE	<b>MENTS</b>
FAI 57 4 10.400 FAI 57 4 10.630 SALEM	(ADD)	MARION	I-57 SB RAMPS AT US 50 SMART OVERLAY PATCHING		03-29-2023	889,143
0-02177-8005				MAINTENAN	ICE - PAVEMENT	6
FAI 255 4 0.750 FAI 255 4 2.270 FAI 255 4 0.060 FAI 255S4 2.270 FAI 255 4 2.170 FAI 255 4 1.070 FAI 255 4 0.970 COLLINSVILLE	(ADD)	MADISON	RAMPS AT I-255 & I-55/70 PATCHING		02-08-2023	396,963
COLLINSVILLE 0-02177-8012				MAINTENAN	ICE - PAVEMENTS	3
				L		1
FAI 270 7 6.210 PONTOON BEACH 0-02177-8013	(ADD)	MADISON	EB I-270 CD AT I-255 PATCHING		07-11-2023	201,360
				MAINTENAN	ICE - PAVEMENTS	3

EXHIBIT A

Route / City		County	Description	TAMP Category	Award Date	Award Cost
FAP 327 4 8.240 0-02177-8018	(ADD)	CLINTON	US 50 TO ST ROSE RD SMART OVERLAY PATCHING		07-11-2023	263,913
				MAINTENAN	CE - PAVEMENT	S
FAS 766 FAI 70 5 29.260 0-02177-8019	(ADD)	BOND	POKEY RD TO 1.0 MI W HALF SMART RESURFACING PATCHING		05-19-2023	272,518
				MAINTENAN	CE - PAVEMENT	S
FAS 788 HUEY 0-02177-8020	(ADD)	CLINTON	US 50 TO 0.2 MI S OF SHERMAI SMART OVERLAY PATCHING	N ST	05-19-2023	413,967
				MAINTENAN	CE - PAVEMENT	S
FAU 9153 EAST ST. LOUIS 8-82930-0023		ST. CLAIR	BOWMAN PUMP STATION MISCELLANEOUS		03-29-2023	180,000
0-02000-0020				MISCELLAN	EOUS IMPROVE	MENTS
FAU 9228 EAST ST. LOUIS 8-82930-2200	(ADD)	ST. CLAIR	25TH ST PUMP STATION S OF I- PUMP REPLACEMENT	-64	07-12-2023	2,785,320
0-02330-2200				MISCELLAN	EOUS IMPROVE	MENTS
FAU 9228A EAST ST. LOUIS 8-00967-0000	(ADD)	ST. CLAIR	ILL 15 TO BOND AVENUE PATCHING		07-11-2023	154,903
				MAINTENAN	CE - PAVEMENT	S

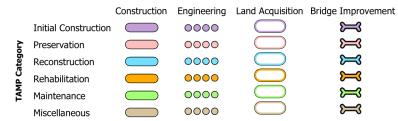


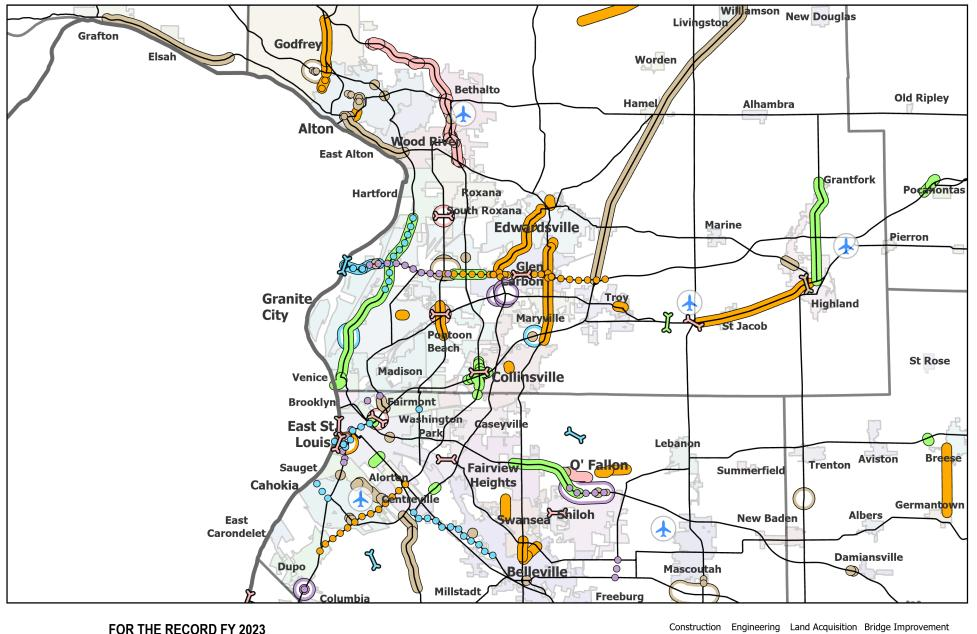


#### FOR THE RECORD FY 2023

# **DISTRICT 8**

Region 5 Engineer, Kirk Brown 1102 Eastport Plaza Collinsville, Illinois 62234-6198







# DISTRICT NINE PROJECTS

# ILLINOIS HIGHWAY PROGRAM ACCOMPLISHMENTS FY 2023 REBUILD ILLINOIS PROGRAM - STATE PROJECTS

Route / City		County	Description	TAMP Category	Award Date	Award Cost
Interstates						
l 24 0-02177-9009	(ADD)	JOHNSON	CENTRAL HILL RD 1.8 MI N OF M LINE BRIDGE JOINT REPLACE/REPAI SLOPEWALL REPAIR		05-19-2023	344,853
				MAINTENAN	CE - BRIDGES	
I 24 METROPOLIS 0-02177-9011	(ADD)	MASSAC	US 45 IN METROPOLIS BRIDGE SUBSTRUCTURE REHA	λB	05-19-2023	368,459
				MISCELLANE	EOUS IMPROVE	MENTS
I 57 US 51 JOHNSTON CITY CAIRO ULLIN MARION	(ADD)	ALEXANDER PULASKI UNION JOHNSON WILLIAMSON VARIOUS	MISSOURI STATE LINE TO THE FRANKLIN-WILLIAMSON CO LIN WEED CONTROL	E	02-08-2023	116,248
0-02068-9001			MISCELLANEOUS IMPROV		EOUS IMPROVE	MENTS
I 57 US 51 I 24 CAIRO ULLIN MARION JOHNSTON CITY VIENNA	(ADD)	ALEXANDER PULASKI UNION JOHNSON WILLIAMSON VARIOUS	I-24 - I-57 TO THE JOHNSON-MA LINE; I-57 MISSOURI STATE LINE FRANKLIN CO LINE WEED CONTROL		02-08-2023	159,610
0-02068-9002				MISCELLANE	EOUS IMPROVE	MENTS
I 57 I 64 VARIOUS CAIRO	(ADD)	ALEXANDER WILLIAMSON JEFFERSON VARIOUS	VARIOUS BRIDGE PAINTING BRIDGE PAINTING		07-11-2023	2,570,899
0-01376-9001				PRESERVATI	ION - BRIDGES	
l 57 0-01292-9001	(ADD)	STATE-WIDE PULASKI	1.2 MI N OF ALEXANDER CO LINE OVER OLD 07-11-2 US 51 BRIDGE REPAIR		07-11-2023	2,211,144
				PRESERVATI	ION - BRIDGES	
I 57 CAIRO 9-00409-2300		ALEXANDER	MISSISSIPPI RIVER BRIDGE AT CAIRO BRIDGE DECK SEALING	WCL OF	02-08-2023	39,400
0 00-00-2000			DRIDGE DEOR GEALING	PRESERVATI	ION - BRIDGES	

# ILLINOIS HIGHWAY PROGRAM ACCOMPLISHMENTS FY 2023 REBUILD ILLINOIS PROGRAM - STATE PROJECTS

Route / City		County	Description	TAMP Category	Award Date	Awarc Cost
I 57 CAIRO 9-00409-2310		ALEXANDER	MISSISSIPPI RIVER BRIDGE AT CAIRO BRIDGE APPROACH ROADWAY		07-11-2023	1,482,508
3-00403-2310				MAINTENANO	CE - PAVEMEN	rs
I 57 CAIRO	(ADD)	ALEXANDER	MISSISSIPPI RIVER BRIDGE AT	WCL OF	07-11-2023	58,160
9-00409-2311			MISCELLANEOUS	MAINTENANO	CE - PAVEMEN	rs
l 57 0-02177-9015	(ADD)	FRANKLIN	I-57 REND LAKE REST AREAS PATCHING		07-22-2022	361,884
				MAINTENANO	CE - PAVEMEN	rs
l 57 (NORTHBOUND) 9-00392-0100		UNION JOHNSON	0.5 MI N OF ILL 146 TO I-24 RECONSTRUCTION MILES = 12.66		07-12-2023	36,839,729
				RECONSTRU	CTION - PAVE	MENTS
I 57 0-02177-9002	(ADD)	UNION	N OF ILL 146 TO JOHNSON CO L PATCHING	INE	07-22-2022	587,508
				MAINTENANO	CE - PAVEMEN	rs
l 57 0-01770-9003	(ADD)	UNION	I-57 TRAIL OF TEARS REST ARE ILL 146 REST AREA IMPROVEMENT	A 1.4 MI N OF	04-12-2023	14,747,000
				MISCELLANE	OUS IMPROVE	MENTS
l 57 0-02177-9003	(ADD)	JOHNSON	UNION CO LINE TO I-24 PATCHING		07-22-2022	51,34°
				MAINTENANO	CE - PAVEMEN	rs
l 57 9-00201-0000	(C/O)	WILLIAMSON	GRASSY RD 1.9 MI N OF ILL 148 BRIDGE REPLACEMENT STRUCTURES = 1		07-12-2023	4,288,284
				RECONSTRU	ICTION - BRIDO	SES
I 57 WEST CITY		FRANKLIN	WEBSTER ST IN WEST CITY BRIDGE DECK OVERLAY		01-04-2023	453,453
9-00714-2340				PRESERVATI	ON - BRIDGES	]
I 57 WEST FRANKFORT		FRANKLIN	PUMP HOUSE AT INTCHG IN WE FRANKFORT	EST	02-08-2023	3,343,253
9-00627-0000			PUMP STATION	MAINTENANO	CE - PAVEMEN	rs

# ILLINOIS HIGHWAY PROGRAM ACCOMPLISHMENTS FY 2023 REBUILD ILLINOIS PROGRAM - STATE PROJECTS

Route / City		County	Description	TAMP Category	Award Date	Award Cost
I 57 BENTON WEST CITY INA BONNIE 9-00147-2205	(C/O)	FRANKLIN JEFFERSON	MIDDLE FORK BIG MUDDY RIVE FRANKFORT TO I-64 S TRI-LEVE MT VERNON CONSTRUCTION ENGINEERING	EL INTCHG IN	01-31-2023	4,996,676
9-00147-2203				INITIAL CONS	TRUCTION - P	AVEMENTS
l 57 0-01770-9001	(ADD)	FRANKLIN	I-57 REND LAKE REST AREAS REST AREA IMPROVEMENT		07-22-2022	340,438
				MISCELLANE	OUS IMPROVE	MENTS
l 57 0-01770-9002	(ADD)	FRANKLIN	I-57 REND LAKE REST AREAS REST AREA IMPROVEMENT		02-08-2023	434,024
				MISCELLANE	OUS IMPROVE	MENTS
l 57 INA 9-00147-2130		FRANKLIN JEFFERSON	2.5 MI S OF ILL 154 TO ATCHISC BONNIE LONGITUDINAL JOINT REPAIR PATCHING	ON CREEK S OF	08-25-2022	1,169,133
				MAINTENANC	E - PAVEMEN	rs
I 57 I 64 MOUNT VERNON 9-00686-0511	(C/O)	JEFFERSON	ILL 15 INTCHG IN MT VERNON P.E. (PHASE I) P.E. (PHASE II)		02-21-2023	1,857,043
				RECONSTRU	CTION - PAVE	MENTS
l 57 9-00552-0114	(C/O)	JEFFERSON	0.2 MI N OF DIX INTCHG UTILITY ADJUSTMENT		10-20-2022	171,711
				RECONSTRU	CTION - BRIDO	SES
l 64 9-00621-0200		JEFFERSON	WASHINGTON CO LINE TO I-57 RECONSTRUCTION MILES = 10.75		02-08-2023	89,320,935
			MILES - 10.75	RECONSTRU	CTION - PAVE	MENTS
l 64 9-00621-0210		JEFFERSON	WASHINGTON CO LINE TO I-57 BRIDGE DECK OVERLAY		02-08-2023	4,752,833
				PRESERVATIO	ON - BRIDGES	]
l 64 9-00621-0211	(C/O)	JEFFERSON	WASHINGTON CO LINE TO I-57 PRELIMINARY ENGINEERING		07-29-2022	1,290,301
				RECONSTRU	CTION - PAVE	MENTS

EXHIBIT A

Route / City		County	Description	TAMP Category	Award Date	Award Cost
l 64 9-00714-2013		JEFFERSON 0.5 MI E OF BELLE RIVE I BRIDGE JOINT REPLACE BRIDGE REPAIR			07-11-2023	1,602,470
				PRESERVATIO	ON - BRIDGES	
l 64 9-00714-2023	(ADD)	JEFFERSON	0.5 MI E OF BELLE RIVE INTCHO RR FLAGGER	3	03-31-2023	32,500
9-007 14-2023			NAT LAGGEN	MAINTENANC	E - PAVEMENT	S
U.S. Routes						
US 45 9-00235-0000		WHITE	2 MI S OF ILL 1 BRIDGE REPLACEMENT		02-27-2023	1,795,883
			STRUCTURES = 1	RECONSTRU	CTION - BRIDG	ES
US 45 9-00200-0000		WHITE	OVER TR 381 (400 N) 2.5 MI S O BRIDGE REPLACEMENT STRUCTURES = 1	F ILL 1	02-27-2023	897,807
				RECONSTRU	CTION - BRIDG	ES
US 45 9-98920-0000	(C/O)	SALINE	N FORK SALINE RIVER 1 MI N O BRIDGE REPLACEMENT STRUCTURES = 1	F TEXAS CITY	02-27-2023	4,873,112
				RECONSTRU	CTION - BRIDG	ES
US 45 9-98930-0000	(C/O)	SALINE	N FORK SALINE RIVER 0.5 MI N CITY BRIDGE REPLACEMENT STRUCTURES = 1	OF TEXAS	02-27-2023	4,873,112
			STRUCTURES - 1	RECONSTRU	CTION - BRIDG	ES
US 51 CAIRO 0-02177-9004	(ADD)	ALEXANDER	14TH ST IN CAIRO STORM SEWER REPAIR		05-19-2023	151,847
0-02177-9004				MISCELLANE	OUS IMPROVEI	MENTS
US 51 US 60 US 62 CAIRO	(C/O)	ALEXANDER	OHIO RIVER BRIDGE 1 MI S OF BRIDGE JOINT REPLACE/REPAI		02-10-2023	644,112
9-00600-2200				PRESERVATIO	ON - BRIDGES	

#### ILLINOIS HIGHWAY PROGRAM ACCOMPLISHMENTS FY 2023 REBUILD ILLINOIS PROGRAM - STATE PROJECTS

#### TAMP Award Award Route / City Description County Category Date Cost OHIO RIVER BRIDGE 1 MI S OF CAIRO US 51 (C/O) ALEXANDER 04-27-2023 3,250,000 P.E. (PHASE II) US 60 US 62 CAIRO 9-00600-1002 **RECONSTRUCTION - BRIDGES** US 51 ALEXANDER OHIO RIVER BRIDGE 1 MI S OF CAIRO 04-27-2023 3,250,000 US 60 P.E. (PHASE II) US 62 CAIRO 9-00600-1003 **RECONSTRUCTION - BRIDGES** US 60 ALEXANDER MISSISSIPPI RIVER AT CAIRO 07-11-2023 5,868,810 BRIDGE JOINT REPLACE/REPAIR US 62 CAIRO 9-00464-2320 **MAINTENANCE - BRIDGES Illinois Routes** (ADD) WHITE ILL 1 UNDER I-64 07-11-2023 ILL 1 538.851 GRAYVILLE PATCHING STANDARD OVERLAY 0-02177-9008 MAINTENANCE - PAVEMENTS ILL 1 NE OF 4TH ST IN CARMI 10-24-2022 (C/O) WHITE 567,891 CARMI CULVERT REPLACEMENT 9-00807-0000 MISCELLANEOUS IMPROVEMENTS (ADD) JACKSON EAST OF US 51 IN CARBONDALE 03-29-2023 75,000 ILL 13 CARBONDALE **RR CROSSING IMPROVEMENT** 0-01332-9002 MISCELLANEOUS IMPROVEMENTS JACKSON ILL 13: REED STATION RD TO I-57; I-57: ILL 13 07-22-2022 ILL 13 2.225.432 I 57 WILLIAMSON TO 3 MI N CRAINVILLE SIGNAL TIMING/PROGRESSION CARBONDALE HERRIN MARION CARTERVILLE 9-00716-2100

**DISTRICT 9** 

MISCELLANEOUS IMPROVEMENTS

# ILLINOIS HIGHWAY PROGRAM ACCOMPLISHMENTS FY 2023 REBUILD ILLINOIS PROGRAM - STATE PROJECTS

Route / City		County	Description	TAMP Category	Award Date	Award Cost
ILL 13 CARBONDALE 9-00475-0600	(ADD)	WILLIAMSON JACKSON	JACKSON CO LINE TO 0.4 MI E 0 RD INTERSECTION RECONSTN	of spillway	01-04-2023	6,023,216
				MISCELLANE	OUS IMPROVE	MENTS
ILL 13 MARION 9-00710-2340	(ADD)	WILLIAMSON	N WASHINGTON ST TO OTIS ST SIDEWALKS	IN MARION	12-19-2022	246,246
0 001 10 2040				MISCELLANE	OUS IMPROVE	MENTS
ILL 13 A ILL 13 ILL 148 ILL 146 VARIOUS CARBONDALE HERRIN ANNA	(ADD)	JACKSON WILLIAMSON UNION VARIOUS	VARIOUS RR INTERCONNECTS RR INTERCONNECT		02-08-2023	398,258
0-04003-9001				MISCELLANE	OUS IMPROVE	MENTS
ILL 13 A ILL 13 ILL 148 ILL 146 VARIOUS CARBONDALE HERRIN ANNA	(C/O)	JACKSON WILLIAMSON UNION VARIOUS	VARIOUS RR INTERCONNECTS RR INTERCONNECT		02-08-2023	49,000
9-00706-2220				MISCELLANE	OUS IMPROVE	MENTS
ILL 14 MC LEANSBORO 9-00564-0104	(C/O)	HAMILTON DISTRICT-WIDE	0.2 MI W OF ILL 142 IN MCLEANS LAND ACQUISITION	SBORO	08-31-2022	31,562
9-00304-0104				RECONSTRU	CTION - PAVEM	IENTS
ILL 15 0-01332-9001	(ADD)	JEFFERSON	0.1 MI W OF WOODLAWN RD RR CROSSING IMPROVEMENT		07-19-2022	68,000
				MISCELLANE	OUS IMPROVE	MENTS
ILL 34 BENTON		FRANKLIN	ILL 37 TO BROWN ST IN BENTON STANDARD OVERLAY	N	07-25-2022	1,048,828
9-00897-0000			MILES = 1.01	REHABILITAT	ION - PAVEMEN	ITS
ILL 34		FRANKLIN	1.3 MI E OF BENTON		12-19-2022	188,537

#### ILLINOIS HIGHWAY PROGRAM ACCOMPLISHMENTS FY 2023 REBUILD ILLINOIS PROGRAM - STATE PROJECTS

#### TAMP Award Award Route / City County Description Category Date Cost 4.3 MI E OF ILL 37 ILL 34 FRANKLIN 12-19-2022 226,356 9-00861-0000 CULVERT REPLACEMENT MISCELLANEOUS IMPROVEMENTS ILL 34 FRANKLIN NCL OF HANAFORD 12-19-2022 377,074 9-00416-0000 CULVERT REPLACEMENT MISCELLANEOUS IMPROVEMENTS ILL 34 FRANKLIN 2.3 MI NW OF THOMPSONVILLE 12-19-2022 226,356 9-00896-0000 CULVERT REPLACEMENT MISCELLANEOUS IMPROVEMENTS 0.1 MI W OF THOMPSONVILLE ILL 34 FRANKLIN 12-19-2022 377,214 9-00417-0000 CULVERT REPLACEMENT MISCELLANEOUS IMPROVEMENTS CAMPGROUND RD IN BONNIE TO I-64 ILL 37 (C/O) **JEFFERSON** 07-31-2022 1,708 BONNIE LAND ACQUISITION 9-02200-2909 MAINTENANCE - PAVEMENTS ILL 37 WILLIAMSON CRAB ORCHARD CREEK S OF WILDCAT DR IN 05-19-2023 338.907 MARION MARION 9-00926-0000 BRIDGE SUBSTRUCTURE REHAB STRUCTURES = 1 **REHABILITATION - BRIDGES** ILL 37 (C/O) WILLIAMSON 0.1 MI N OF WILDCAT DR TO ILL 148 08-31-2022 123,390 MARION LAND ACQUISITION DISTRICT-WIDE 9-00649-0133 **REHABILITATION - PAVEMENTS** ILL 37 JOHNSON 0.2 MIS OF CYPRESS 05-19-2023 543,190 9-00714-2343 **BRIDGE DECK OVERLAY PRESERVATION - BRIDGES** INT AT THE PINCKNEYVILLE SQUARE ILL 127 (ADD) PERRY 07-31-2022 127.366 LAND ACQUISITION ILL 13 ILL 154 PINCKNEYVILLE 9-00756-0204 MISCELLANEOUS IMPROVEMENTS

# ILLINOIS HIGHWAY PROGRAM ACCOMPLISHMENTS FY 2023 REBUILD ILLINOIS PROGRAM - STATE PROJECTS

Route / City		County	Description	TAMP Category	Award Date	Awarc Cost
ILL 127 ILL 13 9-97430-1814	(C/O)	JACKSON	AVA RD & GRANGE HALL RD LAND ACQUISITION		07-31-2022	595
3-37-30-1014				MISCELLANE	OUS IMPROVE	MENTS
ILL 127 ILL 13 ILL 149 MURPHYSBORO 9-00706-2201	(C/O)	JACKSON	ILL 127 - NORTH ST INTERSECT MURPHYSBORO INTERSECTION RECONSTN	ION IN	03-29-2023	255,68
				MISCELLANE	OUS IMPROVE	MENTS
ILL 127 ALTO PASS 9-00904-0000		UNION	0.4 MI S OF CHESTNUT ST IN AL SLOPE STABILIZATION	TO PASS	04-03-2023	25,672
3-00004-0000				MISCELLANE	OUS IMPROVE	MENTS
ILL 127 9-00714-2322		UNION	3 MI S OF ALTO PASS BRIDGE DECK OVERLAY		05-19-2023	174,513
				PRESERVATI	ON - BRIDGES	
ILL 142 9-00714-2311		HAMILTON	BEAR CREEK 1.8 MI S OF ILL 14 SCOUR MITIGATION		03-29-2023	134,656
				PRESERVATI	ON - BRIDGES	
ILL 145 9-98880-0000		POPE	BAY CREEK 2.3 MI S OF ILL 146 BRIDGE REPLACEMENT STRUCTURES = 1	LACEMENT		4,417,453
			STRUCTURES - T	RECONSTRU	ICTION - BRIDG	ES
ILL 145 9-00108-0000		POPE	BEAR CREEK DITCH 0.6 MI N OF LINE BRIDGE REPLACEMENT STRUCTURES = 1	- MASSAC CO	07-11-2023	2,433,895
				RECONSTRU	ICTION - BRIDG	ES
ILL 146 0-02177-9014	(ADD)	UNION	CLEAR CREEK 2 MI E OF ILL 3 BRIDGE DECK OVERLAY		02-27-2023	200,126
				MAINTENAN	CE - BRIDGES	
ILL 146 VIENNA 9-00623-0100		JOHNSON	W OF INDUSTRIAL DR TO I-24 R VIENNA DESIGNED OVERLAY WIDENING EXISTING PAVEMEN BI-DIRECT LEFT TURN LANE MILES = 0.55		07-25-2023	7,246,220
			WILES - 0.00	REHABILITAT	ION - PAVEMEN	ITS

# ILLINOIS HIGHWAY PROGRAM ACCOMPLISHMENTS FY 2023 REBUILD ILLINOIS PROGRAM - STATE PROJECTS

Route / City	County	Description	TAMP Category	Award Date	Award Cost
ILL 146 VIENNA 9-00623-0103	JOHNSON	W OF INDUSTRIAL DR TO I-24   VIENNA LAND ACQUISITION	RAMPS (SB) IN	09-30-2022	277,715
			REHABILITAT	ION - PAVEMEN	ITS
ILL 146 0-02177-9017	(ADD) JOHNSON	0.2 MI W OF POPE CO LINE NE 044-0056 OVER CN RR SLOPE STABILIZATION	AR STR	05-19-2023	713,457
			MISCELLANE	OUS IMPROVE	MENTS
ILL 148 9-00714-2342	JEFFERSON	1.5 MI W OF NASON RD AT BIG BRIDGE DECK OVERLAY	MUDDY RIVER	02-27-2023	830,574
			PRESERVATI	ON - BRIDGES	
ILL 148 9-00831-0000	FRANKLIN	N OF YELLOW BANKS RD TO S LAKE RD RECONSTRUCTION MILES = 1.25	OF RENFRO	02-08-2023	2,185,355
			RECONSTRU	CTION - PAVEN	IENTS
ILL 149 9-00714-2320	JACKSON	0.9 MI E OF ILL 3 BRIDGE DECK OVERLAY		08-25-2022	492,697
			PRESERVATI	ON - BRIDGES	]
ILL 149 9-00714-2321	JACKSON	LITTLE MUDDY RIVER 2 MI E C BRIDGE DECK OVERLAY	F DESOTO	05-19-2023	323,314
			PRESERVATI	ON - BRIDGES	
ILL 149 ROYALTON	FRANKLIN	E OF S SIMS ST IN ROYALTON CULVERT REPLACEMENT		07-11-2023	432,214
9-01003-0000			MISCELLANEOUS IMPROVEMENTS		
ILL 149 WEST FRANKFORT 9-00873-0100	(ADD) FRANKLIN	KEN GRAY BLVD W OF I-57 IN \ FRANKFORT MISCELLANEOUS	WEST	02-09-2023	46,534
			MISCELLANE	OUS IMPROVE	MENTS
ILL 149 9-00492-0000	FRANKLIN	0.4 MI W OF LOGAN RD E OF V FRANKFORT CLU VERT REPLACEMENT	VEST	07-11-2023	432,214
		CULVERT REPLACEMENT	MISCELLANE	OUS IMPROVE	MENTS

#### ILLINOIS HIGHWAY PROGRAM ACCOMPLISHMENTS FY 2023 REBUILD ILLINOIS PROGRAM - STATE PROJECTS

#### TAMP Award Award Description Route / City County Category Date Cost ILL 149 FRANKLIN TILLEY CREEK 3.4 MI W OF ILL 34 03-29-2023 41,519 9-00714-2310 SCOUR MITIGATION **PRESERVATION - BRIDGES** ILL 151 (C/O) JACKSON AUSTIN CREEK 0.6 MI N OF ILL 3 (OFF ILL 151) 09-19-2022 550,000 PRIVATE ENT JURISDICTIONAL TRANSFER 9-99910-0100 MISCELLANEOUS IMPROVEMENTS ILL 154 - WATER ST IN PINCKNEYVILLE ILL 154 (C/O) PERRY 03-29-2023 117,686 PINCKNEYVILLE INTERSECTION RECONSTN 9-00706-2202 MISCELLANEOUS IMPROVEMENTS ILL 242 (ADD) HAMILTON 3.3 MI N OF MCLEANSBORO; BLAIRSVILLE 05-19-2023 141,911 0-02177-9007 RD TO 1.0 MI N DITCH CLEANING **EROSION CONTROL** MISCELLANEOUS IMPROVEMENTS **Other Roads & Streets** ANNA MAINTENANCE Y (ADD) UNION HOMELAND SECURITY & TRANSPORTATION 11-21-2022 67,276 INFRASTRUCTURE PROTECTION ANNA 0-02095-9001 MISCELLANEOUS MISCELLANEOUS IMPROVEMENTS INT. OF POPLAR ST AND MAIN ST IN OLD ILL 13 (ADD) STATE-WIDE 412,836 02-08-2023 HARRISBURG SALINE HARRISBURG 0-01495-9001 TRAF SIGNAL MODERNIZATION MISCELLANEOUS IMPROVEMENTS OLD ILL 3 (C/O) ALEXANDER MILLER CREEK 1 MI N OF THEBES 03-29-2023 2,284,273 9-97300-0100 BRIDGE REPLACEMENT STRUCTURES = 1 **RECONSTRUCTION - BRIDGES** VARIOUS (ADD) STATE-WIDE MAINTENANCE OF HIGH TENSION MEDIAN 08-25-2022 34,470 CABLE BARRIER 0-01873-9001 MEDIAN CABLE MISCELLANEOUS IMPROVEMENTS HIGH MAST LIGHT TOWER REPLACEMENT VARIOUS (ADD) DISTRICT-WIDE 07-11-2023 618,611 0-02085-9001 LIGHTING MISCELLANEOUS IMPROVEMENTS

EXHIBIT A

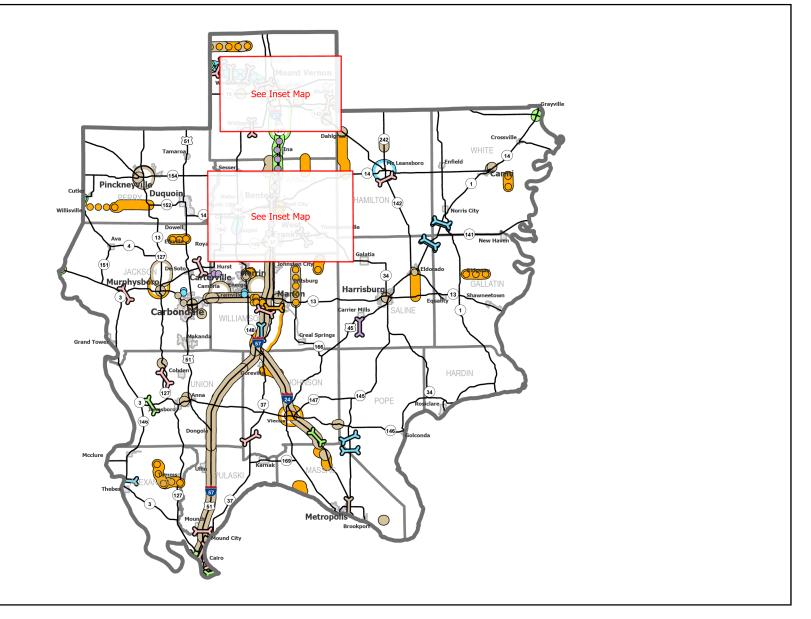
# ILLINOIS HIGHWAY PROGRAM ACCOMPLISHMENTS FY 2023 REBUILD ILLINOIS PROGRAM - STATE PROJECTS

Route / City		County	Description	TAMP Category	Award Date	Awarc Cost
VARIOUS 0-02177-9013	(ADD)	VARIOUS	VARIOUS LOCATIONS TRAF SIGNAL MODERNIZATION		05-19-2023	193,438
				MISCELLAN	EOUS IMPROVEI	MENTS
VARIOUS 0-02177-9016	(ADD)	VARIOUS	VARIOUS LOCATIONS TRAF SIGNAL MODERNIZATION		08-25-2022	75,240
5-02177-3010				MISCELLAN	Eous Improvei	MENTS
VARIOUS 9-00702-2301		DISTRICT-WIDE WHITE	MISCELLANEOUS LAND ACQUIS LAND ACQUISITION		08-31-2022	74,454
				MISCELLAN	EOUS IMPROVEI	MENTS
VARIOUS 9-00703-2200	(C/O)	DISTRICT-WIDE	RIGHT-OF-WAY SURVEYS P.E. SURVEYS (ROW)		12-15-2022	200,000
				MISCELLAN	EOUS IMPROVEI	MENTS
VARIOUS 9-00704-2300		DISTRICT-WIDE	ON-CALL ENGINEERING PRELIMINARY ENGINEERING		08-24-2022	3,000,00
				MISCELLAN	EOUS IMPROVEI	MENTS
VARIOUS 9-00707-2300		DISTRICT-WIDE	DISTRICTWIDE GUARDRAIL HIT GUARDRAIL	& RUN	08-25-2022	349,43
				MISCELLAN	EOUS IMPROVEI	MENTS
VARIOUS 9-00708-2300		DISTRICT-WIDE	MISCELLANEOUS UTILITY ADJU UTILITY ADJUSTMENT	STMENTS	08-15-2022	148,50
9-00708-2300			UTILITY ADJUSTMENT	MISCELLAN	EOUS IMPROVEI	MENTS
VARIOUS		DISTRICT-WIDE	BRIDGE DECK SEALING		05-19-2023	114,800
9-00711-2300			BRIDGE DECK SEALING	PRESERVAT	ION - BRIDGES	
VARIOUS		DISTRICT-WIDE	BRIDGE ENGINEERING		07-29-2022	2,500,000
9-00718-2300			PRELIMINARY ENGINEERING	MISCELLAN	EOUS IMPROVEI	MENTS
VARIOUS 9-00719-2301		DISTRICT-WIDE	VARIOUS CONSTRUCTION ENGI CONSTRUCTION ENGINEERING		08-03-2022	1,800,000
					Eous Improvei	MENTS
VARIOUS 9-00719-2302		DISTRICT-WIDE	VARIOUS CONSTRUCTION ENGI CONSTRUCTION ENGINEERING		01-18-2023	1,500,00
					EOUS IMPROVEI	MENTS

EXHIBIT A

# ILLINOIS HIGHWAY PROGRAM ACCOMPLISHMENTS FY 2023 REBUILD ILLINOIS PROGRAM - STATE PROJECTS

County			Award Date	Award Cost
(C/O) WILLIAMSON	BLUFF PRELIMINARY ENGINEERING		06-02-2023	697,775
•		County     Description     C       (C/O)     WILLIAMSON     HERRIN RD TO MERIDIAN RD AT V BLUFF PRELIMINARY ENGINEERING	(C/O) WILLIAMSON HERRIN RD TO MERIDIAN RD AT WALKERS BLUFF PRELIMINARY ENGINEERING	County     Description     Category     Date       (C/O)     WILLIAMSON     HERRIN RD TO MERIDIAN RD AT WALKERS BLUFF     06-02-2023

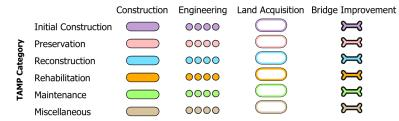


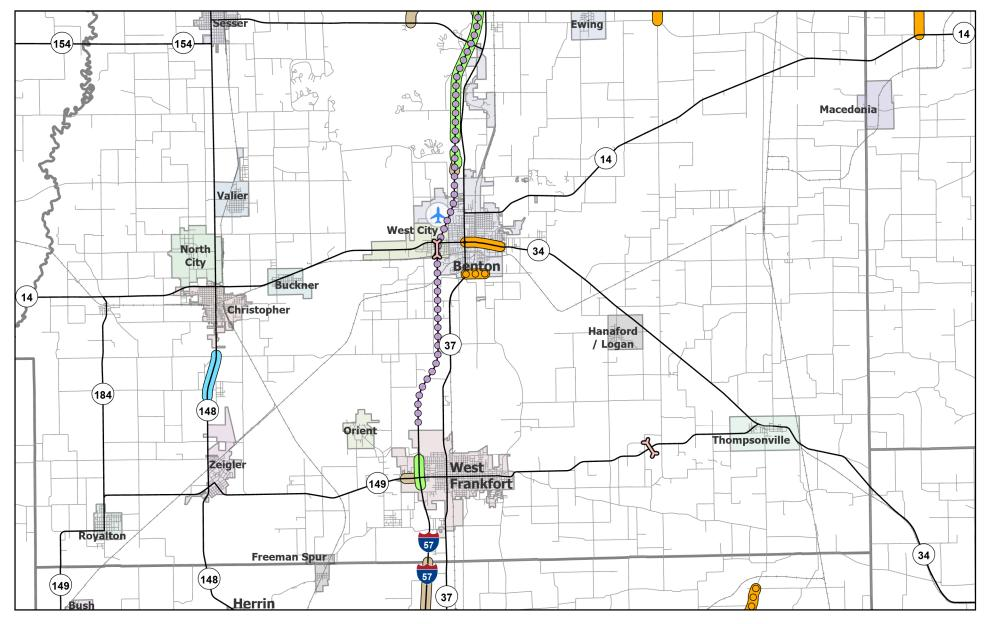


#### FOR THE RECORD FY 2023

# **DISTRICT 9**

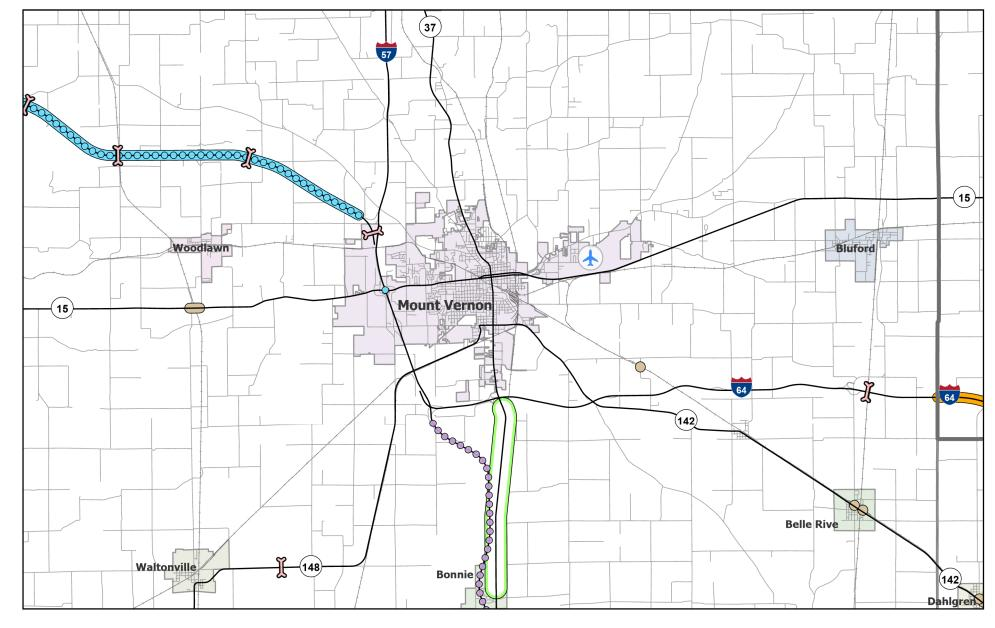
Region 5 Engineer, Kirk Brown State Transportation Building 2801 W Murphysboro PO Box 100 Carbondale, IL 62903-0100





FOR THE RECORD FY 2023			Construction	Engineering	Land Acquisition	Bridge Improvement
	Airport 🔥	Initial Construction		0000	$\bigcirc$	<b>)</b>
DISTRICT 9	County	Preservation		0000	$\bigcirc$	¥
		Reconstruction		0000	$\bigcirc$	¥
BENTON - WEST FRANKFORT AND VICINITY		Rehabilitation		0000	$\bigcirc$	<b>)</b>
Region 5 Engineer, Kirk Brown State Transportation Building		Maintenance		0000	$\bigcirc$	×
2801 W Murphysboro		Miscellaneous		0000	$\bigcirc$	Ĩ

PO Box 100 Carbondale, IL 62903-0100



Airport 🔥

IDOT District

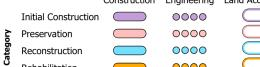
County

#### FOR THE RECORD FY 2023

# **DISTRICT 9**

**MT VERNON AND VICINITY** 

Region 5 Engineer, Kirk Brown State Transportation Building 2801 W Murphysboro PO Box 100 Carbondale, IL 62903-0100



 $\overline{}$ 

Reconstruction

Rehabilitation

Maintenance

Miscellaneous

TAMP

0000

0000

0000

0000

Construction Engineering Land Acquisition Bridge Improvement

Ĩ

¥

≍

**>>** 

≍

¥

# PART II:

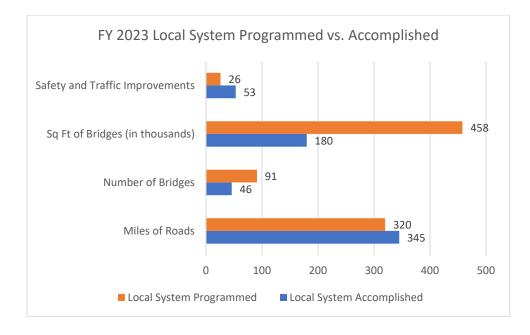
# FOR THE RECORD – 2023

# ILLINOIS HIGHWAY PROGRAM ACCOMPLISHMENTS

# ON THE LOCAL SYSTEM

#### LOCAL SYSTEM

The FY 2023 Annual Highway Improvement Program included all improvements on local streets and highways utilizing federal funds. The local program provided \$1.197 billion for improvements, which included 320 miles to be improved or added to the existing system, along with 458,041 square feet of deck area improvements (91 bridges) and 26 safety and traffic improvements. The actual accomplishments for FY 2023 were 345 miles of roadway improvements, 179,940 square feet of deck area improvements (46 bridges) and 53 safety and traffic improvements. These figures are illustrated in the chart below.



In addition to the FY 2023 Annual Highway Improvement Program, IDOT provided \$75.1 million of state funds specifically to assist local governments. This is discussed in more details in Part III. In FY 2023, \$940.3 million of state motor fuel tax funds were directly distributed to municipalities, counties and townships for administration and repair of local roads and bridges. This distribution is in addition to the state's \$3.962 billion FY 2023 Annual Highway Improvement Program.

The following tables display the FY 2023 Annual Highway Improvement Program and awards summary for the local program. The adjusted program total for FY 2023 is \$1.135 billion. The program is adjusted because projects are delayed or moved ahead, projects are added, and some projects are deferred or determined not to be needed throughout the year. Re-appropriations and other special appropriations were also used to fund the program. During FY 2023, awarded projects for the local system were \$742.4 million.

FY 2023 Local Program Awards Summary in Dollars (\$Millions)									
	Annual Program	Adjusted Program							
Total Program Dollars	\$1,197.0	\$1,135.1							
Total Awarded Dollars	\$401.0	\$742.4							
% of Program	33.5%	65.4%							

FY 2023 Local Program Awards Summary in Number of Projects								
	Annual Program	Adjusted Program						
Total # Programmed	525	663						
Total # of Awards	211	617						
% of Program	40.2%	93.1%						

The local program awards are shown in Exhibit B. Additions to the program are noted with an "ADD," carryovers are noted with a "C/O".

# EXHIBIT B – LOCAL SYSTEM

# ILLINOIS HIGHWAY PROGRAM ACCOMPLISHMENTS FY 2023

## ILLINOIS HIGHWAY PROGRAM ACCOMPLISHMENTS FY 2023 REBUILD ILLINOIS PROGRAM - LOCAL PROJECTS

### STATEWIDE PROJECTS

Route / City		County	Description	TAMP Category	Award Date	Award Cost
Other Roads	& Streets	<u>5</u>				
VARIOUS 0-00318-0001	(ADD)	STATE-WIDE	PARK ROAD DESIGN (IDNR) P.E. (PHASE I) P.E. (PHASE II)		05-23-2023	750,000
			× ,	MISCELLAN	EOUS IMPROVE	MENTS
VARIOUS 0-00318-0002	(ADD)	STATE-WIDE	STATE PARK PROJECTS P.E. (PHASE I) P.E. (PHASE II)		08-16-2022	600,000
				MISCELLAN	EOUS IMPROVE	MENTS
VARIOUS 0-01757-0000		STATE-WIDE	BLR&S MANUAL UPDATE & VAR ENGINEERING TASKS PRELIMINARY ENGINEERING	RIOUS	08-26-2022	500,000
				MISCELLAN	EOUS IMPROVE	MENTS
VARIOUS 0-00200-0000		STATE-WIDE	ENVIRONMENTAL SURVEYS FC AGENCIES P.E. SURVEYS (PHASE I)	OR LOCAL	11-04-2022	700,000
			( )	MISCELLAN	EOUS IMPROVE	MENTS
VARIOUS 0-01917-0000		STATE-WIDE	ARCHAEOLOGICAL SURVEYS F AGENCIES P.E. SURVEYS (PHASE I)	OR LOCAL	09-12-2022	1,900,000
				MISCELLAN	EOUS IMPROVE	MENTS

### ILLINOIS HIGHWAY PROGRAM ACCOMPLISHMENTS FY 2023 REBUILD ILLINOIS PROGRAM - LOCAL PROJECTS

DISTRICT 1

Route / City		County	Description	TAMP Category	Award Date	Award Cost
U.S. Routes						
US 12 CH 74W MOUNT PROSPECT DES PLAINES 1-11023-0026	(ADD)	(ADD) COOK RAND RD: E ISABELLA ST TO ALB/ CENTRAL RD: MOUNT PROSPECT WESTGATE RD: MOUNT PROSPEC RAND RD TO CENTRAL RD CONSTRUCTION ENGINEERING		ECT RD TO N PECT RD:	12-27-2022	560,000
				MISCELLAN	EOUS IMPROVE	MENTS
US 14 NORTHWEST HWY BARRINGTON 1-21985-0013	(C/O)	LAKE	LAKE COOK RD TO EASTERN A CONSTRUCTION ENGINEERIN		09-30-2022	63,401
1-21000-0010				MISCELLAN	EOUS IMPROVE	MENTS
US 14 NORTHWEST HWY BARRINGTON	(ADD)	LAKE	AT CN RR LAND ACQUISITION		08-31-2022	1,011,816
1-77892-0018				RECONSTR	UCTION - PAVEN	IENTS
US 14 NORTHWEST HWY BARRINGTON	(ADD)	LAKE	AT CN RR LAND ACQUISITION		08-31-2022	214,292
1-77892-0084				RECONSTR	UCTION - PAVEN	IENTS
US 41 SKOKIE BLVD WILMETTE	(ADD)	СООК	AT LAKE AVE INTERSECTION IMPROVEMEN	т	03-30-2023	1,184,856
1-22507-0000				MISCELLAN	EOUS IMPROVE	MENTS
US 41 SKOKIE BLVD WILMETTE	(ADD)	СООК	AT LAKE AVE CONSTRUCTION ENGINEERIN	G	06-08-2023	155,549
1-22507-0003				MISCELLAN	EOUS IMPROVE	MENTS
US 41 SKOKIE BLVD WILMETTE	(ADD)	СООК	AT LAKE AVE INTERSECTION IMPROVEMEN	т	03-30-2023	881,615
1-22507-0010					FOUS IMPROVE	

MISCELLANEOUS IMPROVEMENTS

# ILLINOIS HIGHWAY PROGRAM ACCOMPLISHMENTS FY 2023 REBUILD ILLINOIS PROGRAM - LOCAL PROJECTS

Route / City		County	Description	TAMP Category	Award Date	Award Cost
US 41 SKOKIE BLVD WILMETTE 1-22507-0013	(ADD)	СООК	AT LAKE AVE CONSTRUCTION ENGINEERING		06-08-2023	27,600
				MISCELLANE	EOUS IMPROVE	MENTS
Other Roads & S	treets	<u>6</u>				
13TH ST LOCKPORT STATION P LOCKPORT 0-01193-1001	(ADD)	WILL	AT ILL CENTRAL RR RR CROSSING IMPROVEMENT		11-14-2022	1,262,951
0-01193-1001				MISCELLANE	OUS IMPROVE	MENTS
21ST ST BROADVIEW 1-22508-0001	(ADD)	СООК	AT ADDISON CREEK P.E. (PHASE I)		05-24-2023	136,000
				RECONSTRU	JCTION - BRIDG	ES
27TH ST ZION 1-22430-0003	(C/O)	LAKE	GALILEE AVE TO EMMAUS AVE CONSTRUCTION ENGINEERING		10-07-2022	77,800
1 22 100 0000				REHABILITAT	TION - PAVEMEN	NTS
71ST ST DOWNERS GROVE 1-22442-0000		DUPAGE	WCL TO DUNHAM RD STANDARD OVERLAY MILES = 0.54		05-25-2023	493,000
1 22442 0000				REHABILITAT	TION - PAVEMEN	NTS
76TH AVE PALOS HEIGHTS 1-22020-0000		СООК	131ST ST TO 135TH ST STANDARD OVERLAY MILES = 0.47		04-18-2023	302,483
1 22020 0000				REHABILITAT	TION - PAVEMEN	NTS
91ST ST EVERGREEN PARK 1-21559-0002	(ADD)	СООК	0.1 MI E OF CALIFORNIA AVE TO AVE P.E. (PHASE II)	WESTERN	04-06-2023	30,000
1-21333-0002			F.E. (FHASE II)	MISCELLANE	OUS IMPROVE	MENTS
94TH AVE ORLAND PARK 1-22438-0000		СООК	151ST ST TO 159TH ST STANDARD OVERLAY MILES = 1.00		12-12-2022	1,283,760
				REHABILITAT	ION - PAVEMEN	NTS

### ILLINOIS HIGHWAY PROGRAM ACCOMPLISHMENTS FY 2023 REBUILD ILLINOIS PROGRAM - LOCAL PROJECTS

#### TAMP Award Award Route / City County Description Category Date Cost COOK 151ST ST TO 159TH ST 94TH AVE 01-12-2023 92,128 ORLAND PARK CONSTRUCTION ENGINEERING 1-22438-0003 **REHABILITATION - PAVEMENTS** 159TH ST TO 163RD PL 104TH AVE (ADD) COOK 02-21-2023 1,302,500 ORLAND PARK BIKEWAY 0-00913-1012 MISCELLANEOUS IMPROVEMENTS 104TH AVE (ADD) COOK 159TH ST TO 163RD PL 04-21-2023 180,000 ORLAND PARK CONSTRUCTION ENGINEERING 0-00913-1013 MISCELLANEOUS IMPROVEMENTS 104TH AVE (C/O) COOK 159TH ST TO 163RD PL 02-21-2023 869.456 **ORLAND PARK** BIKEWAY 1-22496-0000 MISCELLANEOUS IMPROVEMENTS 104TH ST AT CRL 03-09-2023 (ADD) COOK 67,120 CHICAGO **RR CROSSING IMPROVEMENT** 0-01193-1004 MISCELLANEOUS IMPROVEMENTS 135TH ST (ADD) WILL CHICAGO SHIP & SANITARY CANAL BRIDGE 07-11-2023 331,797 ROMEOVILLE TO NEW AVE 1-22586-0000 STANDARD OVERLAY MILES = 0 4 8 **REHABILITATION - PAVEMENTS** 135TH ST (ADD) WILL 0.1 MI E OF WEBER RD TO ILL 53 12-06-2022 152,000 P.E. (PHASE II) ROMEOVILLE 1-22455-0002 **REHABILITATION - PAVEMENTS** 143RD ST (C/O) WILL ILL 59 TO IL 126 10-13-2022 2,928,939 PLAINFIELD P.E. (PHASE II) 1-20871-0012 **RECONSTRUCTION - PAVEMENTS** 144TH ST INDIANA AVE TO CHICAGO RD (ADD) COOK 12-19-2022 480,977 DOLTON STANDARD OVERLAY 1-22509-0000 MILES = 0 50 **REHABILITATION - PAVEMENTS**

### ILLINOIS HIGHWAY PROGRAM ACCOMPLISHMENTS FY 2023 REBUILD ILLINOIS PROGRAM - LOCAL PROJECTS

#### TAMP Award Award County Description Route / City Category Date Cost INDIANA AVE TO CHICAGO RD 144TH ST (ADD) COOK 02-06-2023 38,000 CONSTRUCTION ENGINEERING DOLTON 1-22509-0003 **REHABILITATION - PAVEMENTS** (ADD) WILL CEDAR RD TO BELL RD 151ST ST 04-13-2023 387,242 HOMER GLEN P.E. (PHASE II) 1-22481-0012 **RECONSTRUCTION - PAVEMENTS** 187TH ST (C/O) COOK AT CHICAGO HEIGHTS-GLENWOOD RD 10-07-2022 240,000 GLENWOOD P.E. (PHASE II) 1-21261-0002 MISCELLANEOUS IMPROVEMENTS ACACIA DR (ADD) COOK WOLF RD TO WOLF RD 03-03-2023 72,662 INDIAN HEAD PARK CONSTRUCTION ENGINEERING 1-22223-0013 **RECONSTRUCTION - PAVEMENTS** ANDERSON RD KESLINGER RD TO FREEDOM RD 03-22-2023 (ADD) KANE 56,284 ELBURN CONSTRUCTION ENGINEERING 1-22216-0013 **RECONSTRUCTION - PAVEMENTS** ATC EAST PLATFORM (ADD) KANE N OF SPRING ST AND W OF LINCOLN AVE 08-09-2022 24,420 AURORA PARKING LOT 1-11023-0011 CONSTRUCTION ENGINEERING MISCELLANEOUS IMPROVEMENTS AT JACKSON CREEK 0.4 MI E OF US 52 BAKER RD (C/O) WILL 06-15-2023 104,000 1-21708-0004 LAND ACQUISITION **RECONSTRUCTION - BRIDGES** BARCLAY BLVD (C/O) LAKE APTAKISIC RD TO HALF DAY RD 02-06-2023 95.728 CONSTRUCTION ENGINEERING LINCOLNSHIRE 1-22493-0003 **REHABILITATION - PAVEMENTS BATAVIA RD** W OF CN RR TO ILL 59 DUPAGE 06-02-2023 706,756 WARRENVILLE STANDARD OVERLAY MILES = 0.66 1-22445-0000 **REHABILITATION - PAVEMENTS**

# ILLINOIS HIGHWAY PROGRAM ACCOMPLISHMENTS FY 2023 REBUILD ILLINOIS PROGRAM - LOCAL PROJECTS

Route / City		County	Description	TAMP Category	Award Date	Award Cost	
BELL RD HOMER GLEN 1-21900-0000	(C/O)	WILL	151ST ST TO 159TH ST RECONSTRUCTION MILES = 1.00		09-15-2022	9,988,295	
				RECONSTRU	CTION - PAVEN	MENTS	
BICYCLE COMMUTER FOREST PARK 0-00913-1033	A(ADD)	СООК	VAN BUREN ST PARKING LC AT HARLEM AVE MISCELLANEOUS	DT; HARRISON ST	07-17-2023	152,502	
				MISCELLANE	OUS IMPROVE	MENTS	
BIESTERFIELD RD ELK GROVE VILLAGE HANOVER PARK 1-22491-0003	(C/O)	СООК	W VILLAGE LIMITS TO MEAC CONSTRUCTION ENGINEER		09-30-2022	87,244	
				REHABILITATI	ION - PAVEMEN	NTS	
BLISS RD SUGAR GROVE 1-21715-0013	(ADD)	KANE	AT ILL 47 CONSTRUCTION ENGINEER	RING	11-14-2022	50,538	
1-21713-0013				MISCELLANE	MISCELLANEOUS IMPROVEMENT		
BODE RD HOFFMAN ESTATES SCHAUMBURG	(C/O)	СООК	BARRINGTON RD TO SPRIN CONSTRUCTION ENGINEER		09-30-2022	177,704	
1-22489-0003				REHABILITATI	ION - PAVEMEI	NTS	
BOWES RD RANDALL RD EAST RD ELGIN 1-11023-0035	(ADD)	KANE	BOWES RD: BOWES CREEK RANDALL RD; RANDALL RD: COLLEGE GREEN DR; EAST WAY TO ILL 31 BIKEWAY	BOWES RD TO	06-02-2023	2,426,000	
1-11023-0035			DIREWAT	MISCELLANE	OUS IMPROVE	MENTS	
BRANDYWYN LN THOMPSON BLVD BUFFALO GROVE 1-22281-0013	(C/O)	LAKE	BRANDYWYN LN: APTAKISIO THOMPSON BLVD; THOMPS BRANDYWYN LN TO BUFFAI CONSTRUCTION ENGINEER	ON BLVD: LO GROVE RD	01-27-2023	97,652	
- 22201-0010					CTION - PAVEN	<b>MENTS</b>	
BRIDGE STREET MULT CHANNAHON 0-00913-1005	- (ADD)	WILL	MCKINLEY WOODS RD TO V PARKSIDE DR TO BLACKBEI SIDEWALKS	,	10-26-2022	1,088,889	
				MISCELLANE	OUS IMPROVE	MENTS	

# ILLINOIS HIGHWAY PROGRAM ACCOMPLISHMENTS FY 2023 REBUILD ILLINOIS PROGRAM - LOCAL PROJECTS

Route / City		County	Description	TAMP Category	Award Date	Award Cost
BRIDGE STREET MULT (A CHANNAHON 0-00913-1006	ADD)	WILL	MCKINLEY WOODS RD TO W BR PARKSIDE DR TO BLACKBERRY CONSTRUCTION ENGINEERING	LN	12-27-2022	94,559
				MISCELLANE	OUS IMPROVE	MENTS
BRIDGE STREET MULT (C CHANNAHON 1-22421-0000	C/O)	WILL	MCKINLEY WOODS RD TO W BR PARKSIDE DR TO BLACKBERRY SIDEWALKS		10-26-2022	8,643
				MISCELLANE	OUS IMPROVE	MENTS
BROADWAY ST / 19TH AVE MELROSE PARK 1-22018-0000		СООК	AT SILVER CREEK S OF ILL 64 BRIDGE REPLACEMENT STRUCTURES = 1		06-02-2023	3,247,733
1-22010-0000				RECONSTRU	CTION - BRIDG	ES
BROOKWOOD DR (C FLOSSMOOR 1-21744-0000	C/O)	СООК	AT BUTTERFIELD CREEK E OF E RD BRIDGE REPLACEMENT STRUCTURES = 1	BUTTERFIELD	07-25-2023	203,643
				RECONSTRU	CTION - BRIDG	ES
BROOKWOOD DR (C FLOSSMOOR 1-21744-0010	C/O)	СООК	AT BUTTERFIELD CREEK E OF B RD BRIDGE REPLACEMENT	BUTTERFIELD	07-25-2023	814,571
				RECONSTRU	CTION - BRIDG	ES
BUDLER RD (0 ROMEOVILLE 1-22495-0003	C/O)	WILL	TAYLOR RD TO AIRPORT RD CONSTRUCTION ENGINEERING		09-30-2022	55,200
				REHABILITATI	ON - PAVEMEN	ITS
BUNKER HILL RD (0 1-22424-0001	C/O)	MCHENRY	AT DRAINAGE DITCH AND AT RU P.E. (PHASE I)	SH CREEK	12-06-2022	371,534
				REHABILITATI	ON - BRIDGES	
BURLINGTON AVE (A 1-11023-0019	ADD)	СООК	STONE AVE METRA STATION AT AVE CONSTRUCTION ENGINEERING		08-01-2022	28,000
					OUS IMPROVE	MENTS
BURLINGTON AVE (A CLARENDON HILLS 1-22528-0000	ADD)	DUPAGE	WCL TO PROSPECT AVE STANDARD OVERLAY MILES = 0.83		06-02-2023	793,000
22528-0000			MILLO - 0.00	REHABILITATI	ON - PAVEMEN	ITS

### ILLINOIS HIGHWAY PROGRAM ACCOMPLISHMENTS FY 2023 REBUILD ILLINOIS PROGRAM - LOCAL PROJECTS

#### TAMP Award Award County Route / City Description Category Date Cost CAL SAG TRAIL (C/O) COOK AT LAKE KATHERINE 09-30-2022 24,000 P.E. (PHASE I) PALOS HEIGHTS 1-22271-0011 MISCELLANEOUS IMPROVEMENTS CANAL ST VIADUCT (ADD) COOK MADISON ST TO ADAMS ST 05-12-2023 23,880,000 CHICAGO BRIDGE REPLACEMENT STRUCTURES = 1-21290-0000 1 **RECONSTRUCTION - BRIDGES** CANAL ST VIADUCT (ADD) COOK MADISON ST TO ADAMS ST 05-12-2023 5,970,000 CHICAGO BRIDGE REPLACEMENT 1-21290-0010 **RECONSTRUCTION - BRIDGES** CEDAR RD (C/O) WILL AT SPRING CREEK 1.1 MI N OF US 6 10-07-2022 165.110 HOMER GLEN CONSTRUCTION ENGINEERING 1-10354-1000 **RECONSTRUCTION - BRIDGES** CENTRAL AVE **BURLINGTON AVE TO 47TH ST** (C/O) COOK 10-07-2022 287,136 WESTERN SPRINGS CONSTRUCTION ENGINEERING 1-22021-0003 **RECONSTRUCTION - PAVEMENTS** CERMAK RD (C/O) COOK 47TH AVE TO KILBOURNE AVE AT KENTON 02-23-2023 1,940,000 CHICAGO AVE BELTLINE RR VIADUCT CICERO RECONSTRUCTION MILES = 1-22404-0000 0 25 **RECONSTRUCTION - PAVEMENTS** CERMAK RD (C/O) COOK 47TH AVE TO KILBOURNE AVE AT KENTON 02-23-2023 3,300,000 CHICAGO AVE BELTLINE RR VIADUCT CICERO RECONSTRUCTION MILES = 1-22404-0010 0.01 **RECONSTRUCTION - PAVEMENTS** CH 3 (C/O) DUPAGE AT E BRANCH DUPAGE RIVER 0.3 MI W OF ILL 04-06-2023 316,655 WARRENVILLE RD 53 LISLE P.E. (PHASE II) 1-21841-0002 **RECONSTRUCTION - BRIDGES** CHESTNUT AVE (ADD) COOK LEHIGH AVE TO WAUKEGAN RD 09-23-2022 52,820 GLENVIEW CONSTRUCTION ENGINEERING 0-00913-1014 MISCELLANEOUS IMPROVEMENTS

# ILLINOIS HIGHWAY PROGRAM ACCOMPLISHMENTS FY 2023 REBUILD ILLINOIS PROGRAM - LOCAL PROJECTS

Route / City		County	Description	TAMP Category	Award Date	Award Cost	
CHESTNUT AVE GLENVIEW 1-22433-0003	(C/O)	СООК	LEHIGH AVE TO WAUKEGAN RE CONSTRUCTION ENGINEERING		09-23-2022	254,783	
1 22 100 0000				RECONSTRU	JCTION - PAVE	MENTS	
CLAVEY RD HIGHLAND PARK 1-22338-0013	(ADD)	LAKE	US 41 TO GREEN BAY RD CONSTRUCTION ENGINEERING	3	03-03-2023	128,531	
1-22330-0013				MISCELLANE	EOUS IMPROVE	MENTS	
CLEARMONT PEDES ELK GROVE VILLAGE 0-00913-1021		СООК	AT SALT CREEK PEDESTRIAN OVERPASS		02-08-2023	1,684,050	
0-00913-1021				MISCELLANE	EOUS IMPROVE	MENTS	
CLEARMONT PEDES ELK GROVE VILLAGE 0-00913-1022		СООК	AT SALT CREEK CONSTRUCTION ENGINEERING	3	03-31-2023	151,560	
0-00313-1022				MISCELLANEOUS IMPROVEMENT			
CLEARMONT PEDES ELK GROVE VILLAGE 1-22515-0000		СООК	AT SALT CREEK PEDESTRIAN OVERPASS		02-08-2023		
				MISCELLANE	EOUS IMPROVE	MENTS	
COLUMBUS AVE CHICAGO 1-20875-0004	(C/O)	СООК	AT MAPLEWOOD AVE LAND ACQUISITION		03-02-2023	2,400,000	
1-2007 5-0004				RECONSTRU	JCTION - PAVE	MENTS	
COLUMBUS AVE CHICAGO 1-20875-0014	(C/O)	СООК	AT MAPLEWOOD AVE LAND ACQUISITION		03-02-2023	600,000	
1-2007 5-00 14				RECONSTRU	JCTION - PAVE	MENTS	
CONCORD DRIVE MONTGOMERY 1-22531-0000	(ADD)	KENDALL	GORDON RD TO GALENA RD STANDARD OVERLAY MILES = 1.43		05-31-2023	1,005,000	
1-22331-0000			WILLO - 1.45	REHABILITAT	FION - PAVEME	NTS	
COOMBS RD HIGHLAND AVE MCDONALD RD ELGIN CAMPTON HILLS	(ADD)	KANE	COOMBS: HIGHLAND AVE TO 0 HIGHLAND AVE; HIGHLAND AVE TO MCLEAN BLVD; MCDONALD CORRON RD STANDARD OVERLAY	E: RANDALL RE	08-24-2023 D	1,652,700	
1-22533-0000			MILES = 3.61	REHABILITAT	TION - PAVEMEI	NTS	

### ILLINOIS HIGHWAY PROGRAM ACCOMPLISHMENTS FY 2023 REBUILD ILLINOIS PROGRAM - LOCAL PROJECTS

#### TAMP Award Award Route / City Category County Description Date Cost OVER DM&E RR 0.1 MI N OF HIGHLAND RD COOMBS RD (C/O) KANE 10-12-2022 80,000 CONSTRUCTION ENGINEERING 1-21967-0003 **REHABILITATION - BRIDGES** COURT ST (C/O) WILL EASTGATE AVE TO WILL CENTER RD 09-30-2022 35,200 CONSTRUCTION ENGINEERING MONEE 1-22494-0003 **REHABILITATION - PAVEMENTS** COVINGTON DR COVINGTON DR: SCHICK RD TO BRIGHTON (ADD) DUPAGE 05-19-2023 945,090 **BRIGHTON DR** DR; BRIGHTON DR: COVINGTON DR TO ARMY BLOOMINGDALE TRAIL RD 1-22529-0000 STANDARD OVERLAY MILES = 1.08 **REHABILITATION - PAVEMENTS** CRETE RD (ADD) WILL RICHTON RD TO EXCHANGE ST 02-08-2023 2,196,658 CRETE RECONSTRUCTION 1-21801-0000 MILES = 0.86 **RECONSTRUCTION - PAVEMENTS** MITCHELL RD TO CHURCH RD CRYSTAL LAKE RD (ADD) MCHENRY 06-15-2023 552.381 TRAF SIGNAL REPLACEMENT WALKUP RD 0-00107-1007 **RECONSTRUCTION - PAVEMENTS** CRYSTAL LAKE RD (ADD) MCHENRY MITCHELL RD TO CHURCH RD 06-15-2023 1,022,252 WALKUP RD TRAF SIGNAL REPLACEMENT 1-22530-0000 **RECONSTRUCTION - PAVEMENTS** DAUBERMAN RD KANE US 30 TO GRANART RD 02-08-2023 10,117,667 NEW CONSTRUCTION FXT **BIG ROCK** MILES = 0.62 1-22247-0000 **INITIAL CONSTRUCTION - PAVEMENTS** DAUBERMAN RD (ADD) KANE US 30 TO GRANART RD 02-08-2023 1,609,299 NEW CONSTRUCTION FXT **BIG ROCK** 0-05150-1003 MISCELLANEOUS IMPROVEMENTS DAUBERMAN RD KANE US 30 TO GRANART RD 02-08-2023 3,354,943 EXT NEW CONSTRUCTION **BIG ROCK** MILES = 0.01 1-22247-0020 **INITIAL CONSTRUCTION - PAVEMENTS**

### ILLINOIS HIGHWAY PROGRAM ACCOMPLISHMENTS FY 2023 REBUILD ILLINOIS PROGRAM - LOCAL PROJECTS

#### TAMP Award Award County Route / City Description Category Date Cost US 30 TO GRANART RD DAUBERMAN RD KANE 02-08-2023 1,499,995 NEW CONSTRUCTION EXT **BIG ROCK** MILES = 0.01 1-22247-0030 **INITIAL CONSTRUCTION - PAVEMENTS** DEER PARK BLVD (ADD) LAKE LAKE COOK RD TO RAND RD 04-03-2023 576,911 DEER PARK STANDARD OVERLAY 1-22525-0000 MILES = 0.53 **REHABILITATION - PAVEMENTS** DEER PARK BLVD (ADD) LAKE LAKE COOK RD TO RAND RD 05-24-2023 61,400 DEER PARK CONSTRUCTION ENGINEERING 1-22525-0003 **REHABILITATION - PAVEMENTS** TOUHY AVE TO DEVON AVE DES PLAINES RIVER (ADD) COOK 10-28-2022 165,000 PARK RIDGE P.E. (PHASE II) ROSEMONT 0-00913-1010 MISCELLANEOUS IMPROVEMENTS TOUHY AVE TO DEVON AVE DES PLAINES RIVER (ADD) COOK 02-08-2023 1,154,616 PARK RIDGE BIKEWAY ROSEMONT 0-00913-1028 MISCELLANEOUS IMPROVEMENTS DES PLAINES RIVER TOUHY AVE TO DEVON AVE (ADD) COOK 03-10-2023 165,000 PARK RIDGE CONSTRUCTION ENGINEERING ROSEMONT 0-00913-1029 MISCELLANEOUS IMPROVEMENTS DES PLAINES RIVER DEVON AVE TO BRYN MAWR AVE (ADD) COOK 03-29-2023 1,795,974 ROSEMONT BIKEWAY 0-00913-1031 MISCELLANEOUS IMPROVEMENTS BRYN MAWR AVENUE TO LAWRENCE DES PLAINES RIVER (ADD) COOK 09-22-2022 7,213,329 ROSEMONT AVENUE 0-05150-1001 BIKEWAY MISCELLANEOUS IMPROVEMENTS (ADD) COOK DES PLAINES RIVER BRYN MAWR AVENUE TO LAWRENCE 12-27-2022 550,834 ROSEMONT AVENUE CONSTRUCTION ENGINEERING 0-05150-1002 MISCELLANEOUS IMPROVEMENTS

## ILLINOIS HIGHWAY PROGRAM ACCOMPLISHMENTS FY 2023 REBUILD ILLINOIS PROGRAM - LOCAL PROJECTS

EXHIBIT B

Route / City		County	Description	TAMP Category	Award Date	Award Cost
DEVON AVE ONTARIOVILLE RD HANOVER PARK 1-22500-0000	(ADD)	DUPAGE COOK	0.4 MI W OF CHURCH RD TO LA DESIGNED OVERLAY MILES = 0.78	AKE ST	09-23-2022	222,259
				REHABILITATI	ION - PAVEMEN	NTS
DEVON AVE ONTARIOVILLE RD HANOVER PARK 1-22500-0010	(ADD)	DUPAGE COOK	0.4 MI W OF CHURCH RD TO LA DESIGNED OVERLAY MILES = 0.01	AKE ST	09-23-2022	305,241
1-22300-0010				REHABILITATI	ION - PAVEMEN	NTS
DEVON AVE ELK GROVE VILLAGE 1-22456-0000	(ADD)	COOK DUPAGE	W OF SPRUCE AVE TO 0.2 MI E STANDARD OVERLAY MILES = 0.29	OF BUSSE RD	06-07-2023	1,255,789
1 22400 0000				REHABILITATI	ION - PAVEMEN	NTS
DIGGINS ST HARVARD 1-22397-0002	(ADD)	MCHENRY	LAWRENCE RD TO FRONT ST P.E. (PHASE II)		05-17-2023	38,556
1-22007-0002				REHABILITATI	ION - PAVEMEN	NTS
E NEW YORK ST AURORA 1-22407-0013	(ADD)	KANE	OHIO ST TO FARNSWORTH AVE CONSTRUCTION ENGINEERING		11-30-2022	134,552
				REHABILITATI	ION - PAVEMEN	NTS
EASTERN AVE BELLWOOD 1-22478-0000		СООК	MADISON ST TO HARRISON ST STANDARD OVERLAY MILES = 0.48		10-24-2022	352,315
1-22-110-0000				REHABILITATI	ION - PAVEMEN	NTS
EASTERN AVE BELLWOOD 1-22478-0010		СООК	MADISON ST TO HARRISON ST STANDARD OVERLAY MILES = 0.01		10-24-2022	315,915
1-22-110-0010				REHABILITATI	ION - PAVEMEN	NTS
EASTERN AVE BELLWOOD 1-22478-0003		СООК	MADISON ST TO HARRISON ST CONSTRUCTION ENGINEERING		11-30-2022	28,000
				REHABILITATI	ION - PAVEMEN	NTS
EASTERN AVE BELLWOOD 1-22478-0013		СООК	MADISON ST TO HARRISON ST CONSTRUCTION ENGINEERING		11-30-2022	39,449
				REHABILITATI	ION - PAVEMEN	NTS

ILLINOIS HIGHWAY PROGRAM ACCOMPLISHMENTS FY 2023 REBUILD ILLINOIS PROGRAM - LOCAL PROJECTS

#### TAMP Award Award Description Category Route / City County Date Cost EDGELAWN DR GARFIELD AVE TO JERICHO RD (ADD) KANE 05-31-2023 676,158 STANDARD OVERLAY AURORA 1-22535-0000 MILES = 1.10 **REHABILITATION - PAVEMENTS OAKHURST DR TO US 34** EOLA RD (ADD) DUPAGE 03-21-2023 19,818 AURORA CONSTRUCTION ENGINEERING 1-22351-0013 **PRESERVATION - PAVEMENTS** EOLA RD (ADD) WILL AT US 30 05-15-2023 151,139 HEGGS RD P.E. (PHASE II) AURORA 1-22344-0002 MISCELLANEOUS IMPROVEMENTS EOLA RD (ADD) WILL AT US 30 05-15-2023 1,250,000 HEGGS RD CHANNELIZATION AURORA 1-22344-0000 MISCELLANEOUS IMPROVEMENTS AT US 30 EOLA RD (ADD) WILL 05-15-2023 30,000 P.E. (PHASE I) HEGGS RD AURORA 1-22344-0001 MISCELLANEOUS IMPROVEMENTS EOLA RD (ADD) WILL AT US 30 05-15-2023 8,861 HEGGS RD CONSTRUCTION ENGINEERING AURORA 1-22344-0003 MISCELLANEOUS IMPROVEMENTS AT BURVILLE RD (ROUNDABOUT) EXCHANGE ST 06-08-2023 680,058 (ADD) WILL 0-00107-1004 P.E. (PHASE I) P.E. (PHASE II) MISCELLANEOUS IMPROVEMENTS FRANKLIN AVE FRANKLIN AVE: RUNGE ST TO MANNHEIM RD; 10-12-2022 (C/O) COOK 140,840 WILLIAMS DR WILLIAMS DR: FRANKLIN AVE TO BELMONT **BELMONT AVE** AVE; BELMONT AVE: WILLIAMS DR TO FRANKLIN PARK MANNHEIM DR P.E. (PHASE II) BENSENVILLE 1-22088-0012

#### **DISTRICT 1**

**INITIAL CONSTRUCTION - PAVEMENTS** 

# ILLINOIS HIGHWAY PROGRAM ACCOMPLISHMENTS FY 2023 REBUILD ILLINOIS PROGRAM - LOCAL PROJECTS

Route / City		County	Description	TAMP Category	Award Date	Award Cost
GOLF RD AND MEACHA(ADD) SCHAUMBURG 1-11023-0021		СООК	GOLF RD: MEACHAM RD TO RC BLVD; MEACHAM RD: AMERICA HIGGINS RD LAND ACQUISITION		10-12-2022	276,000
				RECONSTRUCTION - PAVEMENTS		
GREEN BAY RD (ADD) HIGHLAND PARK 0-00913-1016	) LAKE	CENTRAL AVE TO CLAVEY RD P.E. (PHASE II)		05-05-2023	288,000	
				MISCELLANEOUS IMPROVEMENTS		
GREEN BAY RD (C/C HIGHLAND PARK 1-22026-0002	(C/O)	LAKE	CENTRAL AVE TO CLAVEY RD P.E. (PHASE II)		05-05-2023	560,000
				RECONSTRU	JCTION - PAVEN	MENTS
GREEN ST MC HENRY 1-22454-0000		MCHENRY	ILL 120 TO N OF MUNICIPAL DR STANDARD OVERLAY MILES = 1.50		12-12-2022	1,163,337
				REHABILITAT	TION - PAVEMEN	NTS
GREEN ST MC HENRY 1-22454-0003		MCHENRY	ILL 120 TO N OF MUNICIPAL DR CONSTRUCTION ENGINEERING	ì	01-12-2023	70,706
1-22-404-0003				REHABILITAT	TION - PAVEMEN	NTS
GROSS POINT RD (ADD) SKOKIE 1-11023-0017	СООК	OLD ORCHARD RD TO GOLF RI BIKEWAY	)	04-24-2023	673,645	
				RECONSTRU	JCTION - PAVEN	MENTS
GROSS POINT RD (C/ SKOKIE 1-20780-0000	(C/O)	СООК	OLD ORCHARD RD TO GOLF RE RECONSTRUCTION MILES = 0.69	)	04-24-2023	5,667,490
				RECONSTRU	JCTION - PAVEN	MENTS
GROSS POINT RD (C. SKOKIE 1-20780-0010	(C/O)	СООК	OLD ORCHARD RD TO GOLF RE RECONSTRUCTION MILES = 0.01	)	04-24-2023	276,866
				RECONSTRU	JCTION - PAVEN	IENTS
HARGER RD OAK BROOK 1-22532-0000	(ADD)	DUPAGE	SPRING RD TO I 88 RAMP STANDARD OVERLAY BRIDGE REPAIR MILES = 1.03		07-26-2023	865,726
				REHABILITAT	TION - PAVEMEN	NTS

#### ILLINOIS HIGHWAY PROGRAM ACCOMPLISHMENTS FY 2023 REBUILD ILLINOIS PROGRAM - LOCAL PROJECTS

EXHIBIT B

#### TAMP Award Award County Description Route / City Category Date Cost HARRISON ST BELLWOOD AVE TO 25TH AVE (ADD) COOK 02-21-2023 648,000 STANDARD OVERLAY BELLWOOD 1-22516-0000 MILES = 0.78 **REHABILITATION - PAVEMENTS** HARRISON ST (ADD) COOK BELLWOOD AVE TO 25TH AVE 04-06-2023 80,800 BELLWOOD CONSTRUCTION ENGINEERING 1-22516-0003 **REHABILITATION - PAVEMENTS** HARRISON ST (ADD) COOK BELLWOOD AVE TO 25TH AVE 02-21-2023 208,000 STANDARD OVERLAY BELLWOOD 1-22516-0010 MILES = 0.01 **REHABILITATION - PAVEMENTS** HASSELL RD (ADD) COOK HASSELL RD: BARRINGTON RD TO 05-30-2023 67,250 PEMBROKE AVE HUNTINGTON BLVD; PEMBROKE AVE: STONINGTON AVE HASSELL RD TO 0.1 MI E OF STONINGTON HOFFMAN ESTATES AVE; STONINGTON AVE: PEMBROKE AVE TO 0-00913-1007 HASSELL RD P.E. (PHASE I) MISCELLANEOUS IMPROVEMENTS HICKS RD: EUCLID AVE TO .1 MI N OF HICKS RD (ADD) COOK 10-07-2022 129.600 EUCLID AVE KIRCHOFFF RD; EUCLID AVE: .1 MI W OF VERMONT ST TO HICKS RD **ROLLING MEADOWS** P.E. (PHASE II) 0-00913-1017 MISCELLANEOUS IMPROVEMENTS HOBSON RD WOODRIDGE DR TO JANES AVE (C/O) DUPAGE 10-07-2022 168,750 WOODRIDGE CONSTRUCTION ENGINEERING 1-22289-0003 MISCELLANEOUS IMPROVEMENTS ILLINOIS PRAIRIE ROCKWELL ST TO BATAVIA RD (C/O) DUPAGE 10-07-2022 64,915 PATH CONSTRUCTION ENGINEERING WARRENVILLE 1-22292-0003 MISCELLANEOUS IMPROVEMENTS **ILLINOIS PRAIRIE P** (ADD) KANE INDIAN TRAIL RD TO DUPAGE COUNTY LINE 08-04-2022 30,373 AURORA CONSTRUCTION ENGINEERING 0-00913-1001 MISCELLANEOUS IMPROVEMENTS

## ILLINOIS HIGHWAY PROGRAM ACCOMPLISHMENTS FY 2023 REBUILD ILLINOIS PROGRAM - LOCAL PROJECTS

Route / City		County	Description	TAMP Category	Award Date	Awarc Cost
INDIAN BOUNDARY R PLAINFIELD 1-22065-0004	D (C/O)	WILL	AT SPRING HOLE CREEK 1.6 MI LAND ACQUISITION	W OF ILL 59	11-14-2022	182,400
				RECONSTRU	JCTION - BRIDG	ES
INDIAN TRAIL RD AURORA 1-22410-0013	(ADD)	KANE	FARNSWORTH AVE TO DUPAGE CONSTRUCTION ENGINEERING		03-03-2023	21,345
				REHABILITAT	rion - Pavemen	NTS
INDIAN TRAIL RD AURORA 0-00107-1005	(ADD)	RECONSTRUCTION	MITCHELL RD TO CHURCH RD RECONSTRUCTION MILES = 0.54		07-25-2023	547,310
			WILLO 0.04	RECONSTRUCTION - PAVEMENTS		
INDIAN TRAIL RD AURORA 1-22482-0000		KANE MITCHELL RD TO CHURCH RI RECONSTRUCTION MILES = 0.54		07-25-2023	4,018,762	
				RECONSTRU	JCTION - PAVEN	<b>MENTS</b>
INDIAN TRAIL RD AURORA 1-22482-0010		KANE	MITCHELL RD TO CHURCH RD RECONSTRUCTION MILES = 0.01		07-25-2023	3,618,64
				RECONSTRU	JCTION - PAVEN	<b>MENTS</b>
IRVING PARK RD STREAMWOOD 1-22403-0012	(ADD)	СООК	SCHAUMBURG RD TO ILL 59 P.E. (PHASE II)		03-02-2023	118,000
				RECONSTRU	JCTION - PAVEN	<b>MENTS</b>
JACKSON BLVD FOREST PARK 1-22355-0003	(C/O)	СООК	MADISON ST TO DES PLAINES CONSTRUCTION ENGINEERING		10-07-2022	38,000
				REHABILITATION - PAVEMENTS		
KANKAKEE ST WILMINGTON 1-21171-0011	(C/O)	WILL	AT FORKED CREEK 0.3 MI N OF P.E. (PHASE I)	ILL 53	10-04-2022	70,802
				RECONSTRUCTION - BRIDGES		ES
KENILWORTH AVE KENILWORTH	(ADD)	СООК	GREEN BAY RD TO SHERIDAN I CONSTRUCTION ENGINEERING		03-03-2023	38,223
1-22224-0013				REHABILITAT	FION - PAVEMEN	NTS

## ILLINOIS HIGHWAY PROGRAM ACCOMPLISHMENTS FY 2023 REBUILD ILLINOIS PROGRAM - LOCAL PROJECTS

	County	Description	TAMP Category	Award Date	Award Cost
(ADD)	DUPAGE			09-21-2022	55,620
			MISCELLANE	OUS IMPROVE	MENTS
(ADD)	COOK LAKE	RD & W LAKE-COOK RD:HART F SCHOOL ENTRANCE	RD TO HIGH	11-01-2022	64,000
			MISCELLANE	OUS IMPROVE	MENTS
(ADD)	LAKE		т	03-29-2023	6,074,312
			REHABILITAT	ION - PAVEMEN	NTS
(ADD)	LAKE	CENTER DR TO FAIRWAY DR CONSTRUCTION ENGINEERING	i	05-17-2023	495,623
	REHABILITATIO		ION - PAVEMEN	NTS	
(ADD)	WILL	JACKSON BRANCH CREEK TO ( RECONSTRUCTION MILES = 1.36	CEDAR RD	12-28-2022	16,865,231
			RECONSTRU	CTION - PAVEN	IENTS
(C/O)	СООК	PARK AVE; CENTRAL PARK AVE AVE TO NORTHEAST PKWY; NO PKWY: CENTRAL PARK AVE TO BLVD	: LAWNDALE RTHEAST MCCORMICK	10-07-2022	54,400
		CONSTRUCTION ENGINEERING	[	ION - PAVEMEI	NTS
(C/O)	СООК	AT LAKE COSMAN P.E. (PHASE II)		10-07-2022	208,000
			RECONSTRU	CTION - BRIDG	ES
(ADD)	СООК	AT LAKE COSMAN LAND ACQUISITION		06-15-2023	320,000
			RECONSTRU	CTION - BRIDG	ES
	(ADD) (ADD) (ADD) (C/O)	(ADD) DUPAGE (ADD) COOK	(ADD)       DUPAGE       ARMY TRAIL RD TO 0.1 MI S OF CONSTRUCTION ENGINEERING         (ADD)       COOK       HART RD:FIELD OF DREAMS TO RD & W LAKE-COOK RD:HART F SCHOOL ENTRANCE CONSTRUCTION ENGINEERING         (ADD)       LAKE       CENTER DR TO FAIRWAY DR STANDARD OVERLAY WIDENING EXISTING PAVEMEN MILES = 0.70         (ADD)       LAKE       CENTER DR TO FAIRWAY DR STANDARD OVERLAY         (ADD)       LAKE       CENTER DR TO FAIRWAY DR CONSTRUCTION ENGINEERING         (ADD)       LAKE       CENTER DR TO FAIRWAY DR CONSTRUCTION ENGINEERING         (ADD)       LAKE       CENTER DR TO FAIRWAY DR CONSTRUCTION ENGINEERING         (ADD)       WILL       JACKSON BRANCH CREEK TO OR RECONSTRUCTION ENGINEERING         (ADD)       WILL       JACKSON BRANCH CREEK TO OR RECONSTRUCTION MILES = 1.36         (C/O)       COOK       LAWNDALE AVE: TOUHY AVE TO PARK AVE; CENTRAL PARK AVE TO BLVD CONSTRUCTION ENGINEERING         (C/O)       COOK       AT LAKE COSMAN P.E. (PHASE II)         (ADD)       COOK       AT LAKE COSMAN	County     Description     Category       (ADD)     DUPAGE     ARMY TRAIL RD TO 0.1 MIS OF LIES RD CONSTRUCTION ENGINEERING     MISCELLANE       (ADD)     COOK     HART RD:FIELD OF DREAMS TO LAKE-COOK RD & W LAKE-COOK RD:HART RD TO HIGH SCHOOL ENTRANCE CONSTRUCTION ENGINEERING     MISCELLANE       (ADD)     COOK     HART RD:FIELD OF DREAMS TO LAKE-COOK RD & W LAKE-COOK RD:HART RD TO HIGH SCHOOL ENTRANCE CONSTRUCTION ENGINEERING     MISCELLANE       (ADD)     LAKE     CENTER DR TO FAIRWAY DR SCHOOL ENTRANCE     MISCELLANE       (ADD)     LAKE     CENTER DR TO FAIRWAY DR CONSTRUCTION ENGINEERING     REHABILITAT       (ADD)     LAKE     CENTER DR TO FAIRWAY DR CONSTRUCTION ENGINEERING     REHABILITAT       (ADD)     LAKE     CENTER DR TO FAIRWAY DR CONSTRUCTION ENGINEERING     REHABILITAT       (ADD)     WILL     JACKSON BRANCH CREEK TO CEDAR RD RECONSTRUCTION MILES = 1.36     RECONSTRU       (C/O)     COOK     LAWNDALE AVE: TOUHY AVE TO CENTRAL PARK AVE; CENTRAL PARK AVE: LAWNDALE AVE TO NORTHEAST PKWY; NORTHEAST PKWY: CENTRAL PARK AVE TO MCCORMICK BLVD CONSTRUCTION ENGINEERING REHABILITAT     REHABILITAT       (ADD)     COOK     AT LAKE COSMAN P.E. (PHASE II)     RECONSTRU       (ADD)     COOK     AT LAKE COSMAN LAND ACQUISITION     RECONSTRU	County         Description         Category         Date           (ADD)         DUPAGE         ARMY TRAIL RD TO 0.1 MIS OF LIES RD CONSTRUCTION ENGINEERING         09-21-2022           (ADD)         COOK         HART RD:FIELD OF DREAMS TO LAKE-COOK RD & W LAKE-COOK RD:HART RD TO HIGH SCHOOL ENTRANCE CONSTRUCTION ENGINEERING         11-01-2022           (ADD)         COOK         HART RD:FIELD OF DREAMS TO LAKE-COOK RD & W LAKE-COOK RD:HART RD TO HIGH SCHOOL ENTRANCE CONSTRUCTION ENGINEERING         03-29-2023           (ADD)         LAKE         CENTER DR TO FAIRWAY DR STANDARD OVERLAY WIDENING EXISTING PAVEMENT MILES = 0.70         03-29-2023           (ADD)         LAKE         CENTER DR TO FAIRWAY DR ORSTRUCTION ENGINEERING         05-17-2023           (ADD)         LAKE         CENTER DR TO FAIRWAY DR ORSTRUCTION ENGINEERING         05-17-2023           (ADD)         LAKE         CENTER DR TO FAIRWAY DR CONSTRUCTION MILES = 1.36         05-17-2023           (C/O)         COOK         LAWNDALE AVE: TOUHY AVE TO CEDAR RD HIES = 1.36         12-28-2022           (C/O)         COOK         LAWNDALE AVE: TOUHY AVE TO CENTRAL PARK AVE; CENTRAL PARK AVE TO MCCORMICK BLVD CONSTRUCTION ENGINEERING         10-07-2022           (C/O)         COOK         AT LAKE COSMAN         10-07-2022           (C/O)         COOK         AT LAKE COSMAN         06-15-2023

#### ILLINOIS HIGHWAY PROGRAM ACCOMPLISHMENTS FY 2023 REBUILD ILLINOIS PROGRAM - LOCAL PROJECTS

EXHIBIT B

#### TAMP Award Award Description Route / City County Category Date Cost LIBERTY ST COMMONS DR TO ILL 59 KANE 02-08-2023 977,658 STANDARD OVERLAY AURORA DUPAGE 1-22448-0000 MILES = 0.76 **REHABILITATION - PAVEMENTS** LIBERTY ST COMMONS DR TO ILL 59 KANE 03-10-2023 75,000 AURORA DUPAGE CONSTRUCTION ENGINEERING 1-22448-0003 **REHABILITATION - PAVEMENTS** LIES RD (ADD) DUPAGE GARY AVE TO SCHMALE RD 12-22-2022 65,600 CAROL STREAM BIKEWAY 0-00913-1003 MISCELLANEOUS IMPROVEMENTS LIES RD (ADD) DUPAGE GARY AVE TO SCHMALE RD 02-06-2023 99,900 CAROL STREAM CONSTRUCTION ENGINEERING 0-00913-1004 MISCELLANEOUS IMPROVEMENTS LIES RD DUPAGE GARY AVE TO SCHMALE RD 12-22-2022 509,190 CAROL STREAM BIKEWAY 1-21943-0000 MISCELLANEOUS IMPROVEMENTS LIES RD DUPAGE GARY AVE TO SCHMALE RD 12-22-2022 262,296 CAROL STREAM BIKEWAY 1-21943-0010 MISCELLANEOUS IMPROVEMENTS GARY AVE TO SCHMALE RD LIES RD (ADD) DUPAGE 09-22-2022 12,772 CAROL STREAM P.E. (PHASE II) 0-00913-1002 MISCELLANEOUS IMPROVEMENTS LONGMEADOW PKWY (ADD) KANE AT ILL 25, ILL 31, & ILL 62 08-31-2022 1,918 1-79217-1408 LAND ACQUISITION **RECONSTRUCTION - PAVEMENTS** DUPAGE ILL 59 TO MCKEE MARSH PARKING LOT IN MACK RD 01-27-2023 31,335 WARRENVILLE BLACKWELL FOREST PRESERVE P.E. (PHASE I) 1-22127-0021 **REHABILITATION - BRIDGES**

### ILLINOIS HIGHWAY PROGRAM ACCOMPLISHMENTS FY 2023 REBUILD ILLINOIS PROGRAM - LOCAL PROJECTS

#### TAMP Award Award Route / City Description Category County Date Cost MAIN ST (ADD) COOK MAPLE AVE TO HINMAN AVE 06-06-2023 1,738,983 SIDEWALKS SKOKIE **EVANSTON** STREETSCAPING/BEAUT 0-00913-1025 MISCELLANEOUS IMPROVEMENTS MAIN ST (ADD) COOK MAPLE AVE TO HINMAN AVE 06-06-2023 524,980 SKOKIE LIGHTING **EVANSTON** 0-00913-1026 MISCELLANEOUS IMPROVEMENTS MAIN ST (ADD) COOK MAPLE AVE TO HINMAN AVE 06-06-2023 4,358,137 STANDARD OVERLAY SKOKIE **EVANSTON** 1-22520-0000 MISCELLANEOUS IMPROVEMENTS MEACHAM RD (C/O) COOK GOLF RD TO HIGGINS RD 10-07-2022 239,687 SCHAUMBURG CONSTRUCTION ENGINEERING 1-22427-0003 **REHABILITATION - PAVEMENTS** METRA-UNIVERSITY P (C/O) WILL AT GOVERNOR'S HIGHWAY 02-02-2023 2,500,000 UNIVERSITY PARK P.E. (PHASE I) 1-22499-0001 **RECONSTRUCTION - PAVEMENTS** MIDLOTHIAN (ADD) COOK CENTRAL AVE TO PULASKI RD 12-30-2022 3,045,567 TURNPIKE BIKEWAY CRESTWOOD MIDLOTHIAN 1-21962-0000 MISCELLANEOUS IMPROVEMENTS MONTGOMERY RD (ADD) DUPAGE MIDDLEBURY DR TO ILL 59 IN AURORA. 03-31-2023 123,728 AURORA P.E. (PHASE I) 0-00913-1020 MISCELLANEOUS IMPROVEMENTS MONTGOMERY RD (ADD) KANE AT CN RR 04-06-2023 35,239 AURORA P.E. (PHASE I) 0-01193-1006 MISCELLANEOUS IMPROVEMENTS

#### ILLINOIS HIGHWAY PROGRAM ACCOMPLISHMENTS FY 2023 REBUILD ILLINOIS PROGRAM - LOCAL PROJECTS

EXHIBIT B

#### TAMP Award Award Description Route / City County Category Date Cost FRONTENAC DR TO ILL 59 MONTGOMERY RD KANE 02-08-2023 831,305 STANDARD OVERLAY AURORA DUPAGE 1-22447-0000 MILES = 1.25 **REHABILITATION - PAVEMENTS** MONTGOMERY RD FRONTENAC DR TO ILL 59 KANE 03-31-2023 59,688 AURORA DUPAGE CONSTRUCTION ENGINEERING 1-22447-0003 **REHABILITATION - PAVEMENTS** MONTGOMERY RD (ADD) KANE AT VIRGIN GILMAN TRAIL 10-26-2022 187,124 SAFETY IMPROVEMENTS MONTGOMERY 0-00107-1001 MISCELLANEOUS IMPROVEMENTS N BALDWIN RD (C/O) COOK AT BUFFALO CREEK 0.4 MI N OF DUNDEE 09-30-2022 126.880 PALATINE P.E. (PHASE II) 1-22267-0002 **RECONSTRUCTION - BRIDGES** N YORK RD DUPAGE GRAND AVE TO CRESTVIEW AVE 02-21-2023 3,125,808 ELMHURST STANDARD OVERLAY BENSENVILLE MILES = 0.97 1-22443-0000 **REHABILITATION - PAVEMENTS** N YORK RD DUPAGE GRAND AVE TO CRESTVIEW AVE 03-31-2023 256,000 ELMHURST CONSTRUCTION ENGINEERING BENSENVILLE 1-22443-0003 **REHABILITATION - PAVEMENTS** NATIONAL PKWY WOODFIELD RD TO HIGGINS RD (C/O) COOK 03-29-2023 789,949 SCHAUMBURG STANDARD OVERLAY 1-22492-0000 MILES = 0.25 **REHABILITATION - PAVEMENTS** NATIONAL PKWY (C/O) COOK WOODFIELD RD TO HIGGINS RD 05-17-2023 82,796 SCHAUMBURG CONSTRUCTION ENGINEERING 1-22492-0003 **REHABILITATION - PAVEMENTS** NATIONAL PKWY GOLF RD (ILL 58) TO 0.1 MI S OF AMERICAN COOK 02-08-2023 8.749.122 SCHAUMBURG LN 1-22439-0000 RECONSTRUCTION MILES = 0.26 **RECONSTRUCTION - PAVEMENTS**

### ILLINOIS HIGHWAY PROGRAM ACCOMPLISHMENTS FY 2023 REBUILD ILLINOIS PROGRAM - LOCAL PROJECTS

**DISTRICT 1** 

TAMP Award Award Description Route / City County Category Date Cost NEW YORK ST (ADD) KANE AT FOX RIVER 03-10-2023 480,000 AURORA P.E. (PHASE I) 1-22512-0001 **REHABILITATION - BRIDGES** NORMANTOWN RD (ADD) WILL CROSSROADS PKWY TO MONTROSE DR 07-12-2023 777,617 ROMEOVILLE STANDARD OVERLAY MILES = 1-22585-0000 1 15 **REHABILITATION - PAVEMENTS** NORMANTOWN RD (ADD) WILL N OF 135TH ST TO W OF WEBER RD 07-11-2023 1,182,978 ROMEOVILLE STANDARD OVERLAY 1-22587-0000 MILES = 1.47 **REHABILITATION - PAVEMENTS** NORRIS RD (ADD) KANE NCL TO SCL 05-31-2023 542,800 SUGAR GROVE STANDARD OVERLAY 1-22534-0000 MILES = 1.05 **REHABILITATION - PAVEMENTS** NORTH BRANCH TRAIL (ADD) COOK NORTH BRANCH TRAIL TO TOUHY AVENUE 10-24-2022 539,769 CHICAGO BIKEWAY 0-05150-1004 MISCELLANEOUS IMPROVEMENTS NORTH BRANCH TRAIL (ADD) COOK NORTH BRANCH TRAIL TO TOUHY AVENUE 11-30-2022 15,000 CHICAGO CONSTRUCTION ENGINEERING 0-05150-1005 MISCELLANEOUS IMPROVEMENTS LAKE COOK RD TO DUNDEE RD NORTHGATE PKWY (ADD) COOK 07-11-2023 782,668 WHEELING STANDARD OVERLAY 1-22588-0000 MILES = 1 00 **REHABILITATION - PAVEMENTS** OAK PARK AVE (ADD) COOK SOUTHWEST HWY TO 107TH ST 02-08-2023 497,710 CHICAGO RIDGE STANDARD OVERLAY WORTH MILES = 0.39 1-22518-0000 **REHABILITATION - PAVEMENTS** OAK PARK AVE SOUTHWEST HWY TO 107TH ST (ADD) COOK 03-31-2023 50,400 CHICAGO RIDGE CONSTRUCTION ENGINEERING WORTH 1-22518-0003 **REHABILITATION - PAVEMENTS** 

#### 1 - 20

### ILLINOIS HIGHWAY PROGRAM ACCOMPLISHMENTS FY 2023 REBUILD ILLINOIS PROGRAM - LOCAL PROJECTS

#### TAMP Award Award Route / City County Description Category Date Cost RIVER RD TO DES PLAINES RIVER TRAIL OAKTON ST (ADD) COOK 02-22-2023 1,586,288 DES PLAINES BIKEWAY 0-00913-1023 MISCELLANEOUS IMPROVEMENTS RIVER RD TO DES PLAINES RIVER TRAIL OAKTON ST (ADD) COOK 03-31-2023 158,625 DES PLAINES CONSTRUCTION ENGINEERING 0-00913-1024 MISCELLANEOUS IMPROVEMENTS OAKTON ST (ADD) COOK RIVER RD TO DES PLAINES RIVER TRAIL 02-22-2023 550,935 DES PLAINES BIKEWAY 1-22519-0000 MISCELLANEOUS IMPROVEMENTS OHIO ST (ADD) DUPAGE OHIO ST: YACKLEY AVE TO OHIO CT; OHIO 03-29-2023 527,615 OHIO CT CT: OHIO ST TO SHORT ST; SHORT ST: OHIO SHORT ST CT TO LINCOLN AVE LISLE STANDARD OVERLAY 1-22523-0000 MILES = 0.82 **REHABILITATION - PAVEMENTS** OHIO ST (ADD) DUPAGE OHIO ST: YACKLEY AVE TO OHIO CT; OHIO 06-02-2023 47,966 CT: OHIO ST TO SHORT ST; SHORT ST: OHIO OHIO CT SHORT ST CT TO LINCOLN AVE CONSTRUCTION ENGINEERING LISLE 1-22523-0003 **REHABILITATION - PAVEMENTS** OHIO ST OHIO ST: YACKLEY AVE TO OHIO CT; OHIO (ADD) DUPAGE 03-29-2023 167,772 CT: OHIO ST TO SHORT ST; SHORT ST: OHIO OHIO CT SHORT ST CT TO LINCOLN AVE STANDARD OVERLAY LISLE MILES = 0.01 1-22523-0010 **REHABILITATION - PAVEMENTS** QUENTIN RD TO SMITH ST PALATINE RD (C/O) COOK 03-10-2023 479,000 PALATINE P.E. (PHASE I) 1-22145-0002 P.E. (PHASE II) **RECONSTRUCTION - PAVEMENTS** PARK AVE W LAKE AT SKOKIE DITCH 0.1 MI E OF US 41 12-19-2022 5,067,778 HIGHLAND PARK BRIDGE REPLACEMENT 1-21532-0000 STRUCTURES = 1 **RECONSTRUCTION - BRIDGES**

### ILLINOIS HIGHWAY PROGRAM ACCOMPLISHMENTS FY 2023 REBUILD ILLINOIS PROGRAM - LOCAL PROJECTS

#### TAMP Award Award County Description Route / City Category Date Cost AT SKOKIE DITCH 0.1 MI E OF US 41 PARK AVE W LAKE 02-06-2023 428,959 HIGHLAND PARK CONSTRUCTION ENGINEERING 1-21532-0003 **RECONSTRUCTION - BRIDGES** AT DEVON AVE & AT PIERCE RD PARK BLVD DUPAGE 02-09-2023 1,996,347 ITASCA INTERSECTION IMPROVEMENT 1-22483-0000 MISCELLANEOUS IMPROVEMENTS PARK BLVD DUPAGE AT DEVON AVE & AT PIERCE RD 04-06-2023 240,000 ITASCA CONSTRUCTION ENGINEERING 1-22483-0003 MISCELLANEOUS IMPROVEMENTS PAULSEN RD (C/O)MCHENRY AT N BRANCH KISHWAUKEE RIVER 10-28-2022 230.251 1-22425-0001 P.E. (PHASE I) **REHABILITATION - BRIDGES** PENFIELD ST: GOULD ST TO ILL 1; GOULD ST: 01-26-2023 PENFIELD ST (C/O) WILL 384,325 PENFIELD ST TO INDIANA AVE GOULD ST CONSTRUCTION ENGINEERING BEECHER 1-22036-0003 **RECONSTRUCTION - PAVEMENTS** PINGREE RD (ADD) MCHENRY JAMES R RAKOW RD TO VIRGINIA RD 04-20-2023 283,920 STANDARD OVERLAY LAKE IN THE HILLS 1-22524-0000 MILES = 0.85 **REHABILITATION - PAVEMENTS** JAMES R RAKOW RD TO VIRGINIA RD PINGREE RD (ADD) MCHENRY 06-02-2023 16,297 LAKE IN THE HILLS CONSTRUCTION ENGINEERING 1-22524-0003 **REHABILITATION - PAVEMENTS** QUENTIN RD (ADD) COOK QUENTIN RD: EUCLID AVE TO HARTUNG RD; 12-22-2022 698,282 HARTUNG RD HARTUNG RD: QUENTIN RD TO PLUM GROVE **ROLLING MEADOWS** RD SCHAUMBURG BIKEWAY 1-11023-0005 MISCELLANEOUS IMPROVEMENTS **RIDGE AVE** (ADD) COOK CHURCH ST TO OAKTON ST 10-24-2022 506.667 SAFETY IMPROVEMENTS **EVANSTON** 0-00107-1002 MISCELLANEOUS IMPROVEMENTS

### ILLINOIS HIGHWAY PROGRAM ACCOMPLISHMENTS FY 2023 REBUILD ILLINOIS PROGRAM - LOCAL PROJECTS

#### TAMP Award Award Route / City Description County Category Date Cost CHURCH ST TO OAKTON ST 11-30-2022 **RIDGE AVE** (ADD) COOK 96,000 **EVANSTON** CONSTRUCTION ENGINEERING 0-00107-1003 MISCELLANEOUS IMPROVEMENTS COOK CHURCH ST TO OAKTON ST **RIDGE AVE** 10-24-2022 630,983 **EVANSTON** SAFETY IMPROVEMENTS 1-22505-0000 MISCELLANEOUS IMPROVEMENTS RODENBURG RD COOK **IRVING PARK RD TO CENTRAL AVE** 07-25-2023 5,220,905 SCHAUMBURG DUPAGE RECONSTRUCTION ROSELLE MILES = 0.82 1-22440-0000 **RECONSTRUCTION - PAVEMENTS** WILLOW RD TO WINNETKA RD S HAPP RD (C/O) COOK 01-12-2023 455,000 NORTHFIELD P.E. (PHASE II) 1-22418-0002 MISCELLANEOUS IMPROVEMENTS S VILLA AVE AT SUGAR CREEK 03-10-2023 64.000 (C/O) DUPAGE **VILLA PARK** P.E. (PHASE I) 1-22444-0001 **RECONSTRUCTION - BRIDGES** AT WISCONSIN AND SOUTHERN RR SEAMAN RD (ADD) MCHENRY 06-09-2023 359,822 0-01193-1007 **RR PROTECTION IMPROVEMENT** MISCELLANEOUS IMPROVEMENTS RAVEN RD TO I-55 FRONTAGE RD SEIL RD (C/O) WILL 10-11-2022 480,000 SHOREWOOD P.E. (PHASE II) 1-22432-0002 **RECONSTRUCTION - PAVEMENTS** SEIL RD (C/O) WILL AT DUPAGE RIVER 10-11-2022 251,682 SHOREWOOD P.E. (PHASE II) 1-22432-0012 **RECONSTRUCTION - BRIDGES** RAVEN RD TO I-55 FRONTAGE RD 03-21-2023 80.000 SEIL RD (ADD) WILL SHOREWOOD LAND ACQUISITION 1-22432-0004 **RECONSTRUCTION - PAVEMENTS**

#### ILLINOIS HIGHWAY PROGRAM ACCOMPLISHMENTS FY 2023 REBUILD ILLINOIS PROGRAM - LOCAL PROJECTS

#### TAMP Award Award Route / City County Category Description Date Cost SAUK TRAIL TO INDIANWOOD BLVD SHABBONA DR COOK 03-01-2023 2,392,849 PARK FOREST STANDARD OVERLAY WILL 1-22227-0000 MILES = 0.87 **REHABILITATION - PAVEMENTS** SAUK TRAIL TO INDIANWOOD BLVD SHABBONA DR COOK 06-02-2023 182,450 PARK FOREST WILL CONSTRUCTION ENGINEERING 1-22227-0003 **REHABILITATION - PAVEMENTS** SHIELDS AVE (C/O) COOK MAPLE AVE TO CUSTER AVE 10-07-2022 73.200 BROOKFIELD CONSTRUCTION ENGINEERING 1-22429-0003 **REHABILITATION - PAVEMENTS** SKOKIE VALLEY TRAI (ADD) COOK VOLTZ RD TO OLD ORCHARD RD 09-12-2022 619,707 NORTHFIELD P.E. (PHASE II) 0-05150-1008 MISCELLANEOUS IMPROVEMENTS SOUWANAS TRL SOUWANAS TRL: OCEOLA DR TO (C/O) KANE 05-08-2023 7,367,020 OCEOLA DR SANDBLOOM RD: OCEOLA DR: 0.1 MI N OF **MCHENRY** SOUWANAS TRL TO SOUWANAS TRL; SCHUETT ST SCHUETT ST: HUBBARD ST TO SCOTT ST: SCOTT ST ALGONQUIN SCOTT ST: WEBSTER ST TO SOUWANAS TRL RECONSTRUCTION 1-22487-0000 MILES = 1.46 **RECONSTRUCTION - PAVEMENTS** SOUWANAS TRL SOUWANAS TRL: OCEOLA DR TO (C/O) KANE 05-08-2023 1,080,980 SANDBLOOM RD; OCEOLA DR: 0.1 MI N OF OCEOLA DR MCHENRY SCHUETT ST SOUWANAS TRL TO SOUWANAS TRL; SCHUETT ST: HUBBARD ST TO SCOTT ST; SCOTT ST ALGONQUIN SCOTT ST: WEBSTER ST TO SOUWANAS TRL RECONSTRUCTION 1-22487-0010 MILES = 0.01 **RECONSTRUCTION - PAVEMENTS** SPRINGINSGUTH RD (C/O) COOK BODE RD TO SCHAUMBURG RD 09-30-2022 89.803 SCHAUMBURG CONSTRUCTION ENGINEERING 1-22490-0003 **REHABILITATION - PAVEMENTS** STATE ST (ADD) COOK SIBLEY BLVD TO 162ND ST 02-08-2023 1,866,271 SOUTH HOLLAND STANDARD OVERLAY 1-22521-0000 MILES = 1.51 **REHABILITATION - PAVEMENTS**

### ILLINOIS HIGHWAY PROGRAM ACCOMPLISHMENTS FY 2023 REBUILD ILLINOIS PROGRAM - LOCAL PROJECTS

Route / City		County	Description	TAMP Category	Award Date	Award Cost
STATE ST SOUTH HOLLAND 1-22521-0003	(ADD)	СООК	SIBLEY BLVD TO 162ND ST CONSTRUCTION ENGINEERING	i	03-10-2023	115,200
1-22321-0003				REHABILITA	TION - PAVEMEN	NTS
TECHNOLOGY BLVD WEST CHICAGO 1-22446-0000		DUPAGE	ROOSEVELT RD (ILL 38) TO FAB STANDARD OVERLAY MILES = 0.99	YAN PKWY	03-29-2023	758,000
				REHABILITA	TION - PAVEMEN	NTS
TECHNOLOGY BLVD WEST CHICAGO 1-22446-0003		DUPAGE	ROOSEVELT RD (ILL 38) TO FAB CONSTRUCTION ENGINEERING		05-05-2023	80,676
1 22440 0000				REHABILITA	TION - PAVEMEN	NTS
TELEGRAPH RD BANNOCKBURN LAKE FOREST 1-22484-0000		LAKE	NCL OF BANNOCKBURN TO NO STANDARD OVERLAY MILES = 1.80	RTH AVE	03-29-2023	1,542,000
1-22404-0000				REHABILITA	TION - PAVEMEN	NTS
TELEGRAPH RD BANNOCKBURN LAKE FOREST	(ADD)	LAKE	NCL OF BANNOCKBURN TO NO CONSTRUCTION ENGINEERING		05-15-2023	96,189
1-22484-0003				REHABILITA	TION - PAVEMEN	NTS
TOUHY AVE NILES 1-22356-0000	(C/O)	СООК	AT HARTS RD / GROSS POINT R INTERSECTION RECONSTN	D	04-13-2023	1,528,879
				RECONSTRU	UCTION - PAVEN	IENTS
TOUHY AVE NILES 1-22356-0010	(C/O)	СООК	AT HARTS RD / GROSS POINT R INTERSECTION RECONSTN	D	04-13-2023	2,395,019
1-22330-0010				RECONSTRU	UCTION - PAVEN	<b>MENTS</b>
TOUHY AVE NILES 1-22356-0003	(C/O)	СООК	AT HARTS RD / GROSS POINT R CONSTRUCTION ENGINEERING		06-08-2023	52,015
- 22000 0000				INITIAL CON	ISTRUCTION - PA	AVEMENTS
TOUHY AVE NILES 1-22356-0013	(C/O)	СООК	AT HARTS RD / GROSS POINT R CONSTRUCTION ENGINEERING		06-08-2023	230,400
1-22330-0013				INITIAL CON	STRUCTION - P	AVEMENTS

# ILLINOIS HIGHWAY PROGRAM ACCOMPLISHMENTS FY 2023 REBUILD ILLINOIS PROGRAM - LOCAL PROJECTS

Route / City		County	Description	TAMP Category	Award Date	Award Cost
VARIOUS CHICAGO 1-10289-0010	(C/O)	СООК	VARIOUS BRIDGES IN MONTR BRIDGE REPLACEMENT	OSE HARBOR	02-02-2023	5,724,830
1 10200 0010				MISCELLANE	OUS IMPROVE	MENTS
VARIOUS NORTHBROOK 1-11023-0012	(ADD)	СООК	VARIOUS LOCATIONS IN THE V NORTHBROOK P.E. (PHASE II)	VILLAGE OF	03-10-2023	28,902
			х, , , , , , , , , , , , , , , , , , ,	MISCELLANE	OUS IMPROVE	MENTS
VARIOUS 1-11023-0015	(ADD)	DUPAGE	CENTRAL SIGNAL SYSTEM EX PROJECT #4 SIGNAL TIMING/PROGRESSIO		01-09-2023	6,843,940
				MISCELLANE	OUS IMPROVE	MENTS
VARIOUS NORTHBROOK 1-11023-0032	(ADD)	СООК	VARIOUS IN THE VILLAGE OF BIKEWAY	NORTHBROOK	04-03-2023	196,357
1 11020 0002				MISCELLANE	OUS IMPROVE	MENTS
VARIOUS ROSEMONT 1-22163-0011	(ADD)	СООК	DES PLAINES RIVER TRAIL: TO NORTH AVE P.E. (PHASE I)	OUHY AVE TO	01-12-2023	210,000
				MISCELLANE	OUS IMPROVE	MENTS
VARIOUS 1-22504-0000		DUPAGE	CENTRAL SIGNAL SYSTEM EX PROJECT #4 SIGNAL TIMING/PROGRESSIO		01-09-2023	912,407
					OUS IMPROVE	MENTS
VARIOUS CHICAGO 1-22506-0000		СООК	22ND LEGISLATIVE DISTRICT MISCELLANEOUS PROJECTS	- PROJECT #3	08-23-2022	8,329,500
1-22300-0000				MISCELLANE	OUS IMPROVE	MENTS
VARIOUS CHICAGO	(ADD)	СООК	22ND LEGISLATIVE DISTRICT · P.E. (PHASE II)	- PROJECT #3	08-23-2022	599,500
1-22506-0002				MISCELLANE	OUS IMPROVE	MENTS
VARIOUS CHICAGO		СООК	22ND LEGISLATIVE DISTRICT		08-23-2022	1,071,000
1-22506-0003				MISCELLANE	OUS IMPROVE	MENTS

#### ILLINOIS HIGHWAY PROGRAM ACCOMPLISHMENTS FY 2023 REBUILD ILLINOIS PROGRAM - LOCAL PROJECTS

#### TAMP Award Award Route / City County Description Category Date Cost VARIOUS BRIDGES IN MONTROSE HARBOR VARIOUS (C/O) COOK 02-02-2023 25,140,000 BRIDGE REPLACEMENT CHICAGO 1-10289-0000 MISCELLANEOUS IMPROVEMENTS WASHINGTON AVE (C/O) COOK KEMMAN AVE TO PRAIRIE AVE 09-30-2022 106,237 BROOKFIELD CONSTRUCTION ENGINEERING 1-22488-0003 **REHABILITATION - PAVEMENTS** WASHINGTON BLVD COOK 21ST AVE TO 9TH AVE 12-21-2022 5,765,759 MAYWOOD STANDARD OVERLAY 1-22256-0000 MILES = 0.77 **REHABILITATION - PAVEMENTS** WASHINGTON ST DUPAGE AT W BRANCH DUPAGE RIVER 1 MI S OF US 12-12-2022 9,822,305 NAPERVILLE 34 1-21931-0000 BRIDGE REPLACEMENT STRUCTURES = 1 **RECONSTRUCTION - BRIDGES** DUPAGE AT W BRANCH DUPAGE RIVER 1 MI S OF US WASHINGTON ST 01-12-2023 842.400 NAPERVILLE 34 1-21931-0003 CONSTRUCTION ENGINEERING **RECONSTRUCTION - BRIDGES** WILDSPRING RD IL 120 TO CEDAR LAKE RD LAKE 11-14-2022 1,058,135 AMARIAS DR STANDARD OVERLAY ROUND LAKE MILES = 2 08 1-22503-0000 **REHABILITATION - PAVEMENTS** WILDSPRING RD LAKE IL 120 TO CEDAR LAKE RD 01-12-2023 105,815 AMARIAS DR CONSTRUCTION ENGINEERING ROUND LAKE 1-22503-0003 **REHABILITATION - PAVEMENTS** WII DSPRING RD I AKF II 120 TO CEDAR LAKE RD 11-14-2022 418 865 AMARIAS DR STANDARD OVERLAY ROUND LAKE MILES = 0.01 1-22503-0010 **REHABILITATION - PAVEMENTS** 1,139,610 WILMETTE AVE (ADD) COOK RIDGE RD TO GREEN BAY RD 02-08-2023 WILMETTE STANDARD OVERLAY 1-22517-0000 MILES = 0.83 **REHABILITATION - PAVEMENTS**

#### ILLINOIS HIGHWAY PROGRAM ACCOMPLISHMENTS FY 2023 REBUILD ILLINOIS PROGRAM - LOCAL PROJECTS

#### TAMP Award Award Route / City Description County Category Date Cost WILMETTE AVE (ADD) COOK RIDGE RD TO GREEN BAY RD 03-10-2023 105,108 WILMETTE CONSTRUCTION ENGINEERING 1-22517-0003 **REHABILITATION - PAVEMENTS** 63RD ST TO SCL WOODWARD AVE DUPAGE 05-19-2023 509,199 DOWNERS GROVE STANDARD OVERLAY MILES = 1-22441-0000 0.47 **REHABILITATION - PAVEMENTS** MS 3000 (ADD) COOK AT ADDISON CREEK 05-31-2023 1,624,110 MS 4070 BRIDGE SUPERSTRUCTURE NORTHLAKE STRUCTURES = 2 1-22420-0000 **REHABILITATION - BRIDGES** MS 4001 ROSEMONT BICYCLE/PEDESTRIAN BRIDGE (ADD) COOK 08-02-2022 35,213 ROSEMONT CONSTRUCTION ENGINEERING 1-11023-0010 MISCELLANEOUS IMPROVEMENTS FAU 2405 (ADD) COOK 0.2 MI N OF E DEVON AVE 03-10-2023 48.833 BARTLETT **RR CROSSING IMPROVEMENT** 0-01193-1005 MISCELLANEOUS IMPROVEMENTS

EXHIBIT B

Route / City		County	Description	TAMP Category	Award Date	Award Cost
Illinois Routes						
ILL 26 GALENA AVE DIVISION ST FARGO AVE DIXON 0-01756-2001	(ADD)	LEE	GALENA AVE (ILL 26): DIVISION ST; DIVISION ST: GALENA AVE ( FARGO AVE; FARGO AVE: DIVIS 52 SIDEWALKS	(ILL 26) TO	02-08-2023	200,000
				REHABILITAT	ION - PAVEMEN	ITS
ILL 26 GALENA AVE DIVISION ST FARGO AVE DIXON 2-10593-0000		LEE	GALENA AVE (ILL 26): DIVISION ST; DIVISION ST: GALENA AVE ( FARGO AVE; FARGO AVE: DIVIS 52 STANDARD OVERLAY MILES = 0.64	(ILL 26) TO	02-08-2023	1,754,213
2 10000 0000				REHABILITAT	ION - PAVEMEN	ITS
ILL 26 GALENA AVE DIVISION ST FARGO AVE DIXON		LEE	GALENA AVE (ILL 26): DIVISION ST; DIVISION ST: GALENA AVE ( FARGO AVE; FARGO AVE: DIVIS 52 STANDARD OVERLAY	(ILL 26) TO	02-08-2023	56,108
2-10593-0010			MILES = 0.01	REHABILITAT	ION - PAVEMEN	ITS
ILL 26 GALENA AVE DIVISION ST FARGO AVE DIXON		LEE	GALENA AVE (ILL 26): DIVISION ST; DIVISION ST: GALENA AVE ( FARGO AVE; FARGO AVE: DIVIS 52 CONSTRUCTION ENGINEERING	(ILL 26) TO SION ST TO US	04-07-2023	96,000
2-10593-0003				REHABILITAT	ION - PAVEMEN	ITS
Other Roads 8	Streets					
3 MILE RD 0-01193-2006		CARROLL	AT BNSF RAILWAY RR PROTECTION IMPROVEMEN		06-09-2023 OUS IMPROVE	388,063 MENTS
7TH ST MOLINE		ROCK ISLAND	12TH AVE TO 16TH AVE STANDARD OVERLAY		05-19-2023	225,034
2-10580-0000			MILES = 0.24	REHABILITAT	ION - PAVEMEN	ITS

EXHIBIT B

#### TAMP Award Award Route / City Description County Category Date Cost 12TH AVE TO 16TH AVE 7TH ST ROCK ISLAND 05-19-2023 119,031 STANDARD OVERLAY MOLINE 2-10580-0010 MILES = 0.01 **REHABILITATION - PAVEMENTS** ALBANY RD WHITESIDE ALBANY RD: SAND RD TO BURNS RD; 03-30-2023 1,297,131 CORDOVA RD CORDOVA RD: I-88 OVERPASS TO 6TH ST ERIE COLD IN-PLACE RECYCLING 2-10620-0000 PRESERVATION - PAVEMENTS AVENUE OF THE ROCK ISLAND 34TH ST TO 41ST ST 03-29-2023 403,007 CITIES STANDARD OVERLAY MOLINE MILES = 0 4 9 2-10581-0000 **REHABILITATION - PAVEMENTS** AVENUE OF THE **ROCK ISLAND** 34TH ST TO 41ST ST 03-29-2023 118.994 CITIES STANDARD OVERLAY MOLINE MILES = 0.01 2-10581-0010 **REHABILITATION - PAVEMENTS** (ADD) WINNEBAGO **BELVIDERE RD** MAIN ST TO ILL 173 06-06-2023 1,331,756 ROSCOE SAFETY IMPROVEMENTS 0-00107-2001 STANDARD OVERLAY SHOULDER RECONSTRUCTION **GUARDRAIL** LIGHTING SIGNING (NEW) MILES = 4.75 MISCELLANEOUS IMPROVEMENTS **BELVIDERE RD WINNEBAGO** MAIN ST TO ILL 173 06-06-2023 194,990 ROSCOE SAFETY IMPROVEMENTS 2-10622-0000 MISCELLANEOUS IMPROVEMENTS **BELVIDERE RD WINNEBAGO** MAIN ST TO ILL 173 06-06-2023 416,505 SAFETY IMPROVEMENTS ROSCOE 2-10622-0010 MISCELLANEOUS IMPROVEMENTS S PEORIA AVE TO DEPOT AVE BIKE PATH EXTENSIO (ADD) LEE 02-08-2023 3,493,275 DIXON BIKEWAY 0-00913-2001 MISCELLANEOUS IMPROVEMENTS

# ILLINOIS HIGHWAY PROGRAM ACCOMPLISHMENTS FY 2023 REBUILD ILLINOIS PROGRAM - LOCAL PROJECTS

Route / City		County	Description	TAMP Category	Award Date	Award Cost
BIKE PATH EXTENSIO DIXON 0-00913-2002	(ADD)	LEE	S PEORIA AVE TO DEPOT AVE LIGHTING		02-08-2023	273,438
0-00313-2002				MISCELLANEO	OUS IMPROVE	MENTS
BIKE PATH EXTENSIO DIXON 0-00913-2003	(ADD)	LEE	S PEORIA AVE TO DEPOT AVE UTILITY ADJUSTMENT		04-21-2023	78,790
				MISCELLANE	OUS IMPROVE	MENTS
BIKE PATH EXTENSIO DIXON 0-00913-2004	(ADD)	LEE	S PEORIA AVE TO DEPOT AVE CONSTRUCTION ENGINEERING	i	04-21-2023	148,000
				MISCELLANE	OUS IMPROVE	MENTS
BIKE PATH EXTENSIO DIXON 2-10634-0000	(ADD)	LEE	S PEORIA AVE TO DEPOT AVE BIKEWAY		02-08-2023	546,391
2 10001 0000				MISCELLANEO	OUS IMPROVE	MENTS
CH 3 CH 34 RED OAK RD SCIOTO MILLS RD 2-10617-0000		STEPHENSON	RED OAK RD (CH 3): ECL RED C WCL CEDARVILLE; SCIOTO MILI 0.1 MI W OF IRIS HILL RD TO ILL COLD IN-PLACE RECYCLING	_S RD (CH 34):	03-30-2023	684,583
2-10017-0000				PRESERVATIO	DN - PAVEMEN	TS
CH 5 CEDARVILLE RD 2-10619-0000		STEPHENSON	AT BRANCH BROWN CREEK 3 M DAKOTA CULVERT REPLACEMENT STRUCTURES = 1	1I SE OF	05-19-2023	554,922
				RECONSTRUC	CTION - BRIDG	ES
CH 7 MILLEDGEVILLE RD 2-10601-0000		OGLE	AT BUFFALO CREEK 2.5 MI SW ( BRIDGE REPLACEMENT STRUCTURES = 1	OF POLO	02-08-2023	2,993,599
2 10001 0000				RECONSTRUC	CTION - BRIDG	ES
CH 11 322ND ST W 0-99923-2001	(ADD)	ROCK ISLAND	0.8 MI S OF ILL 92 TO 0.9 MI S O FLOOD REPAIR	F ILL 92	12-19-2022	988,253
v-3992J-2UU I				MISCELLANEO	OUS IMPROVE	MENTS
CH 14 2-10569-0000		HENRY	CH 5 TO ILL 78 COLD IN-PLACE RECYCLING		03-30-2023	873,764
				PRESERVATIO	DN - PAVEMEN	TS

#### ILLINOIS HIGHWAY PROGRAM ACCOMPLISHMENTS FY 2023 REBUILD ILLINOIS PROGRAM - LOCAL PROJECTS

#### TAMP Award Award Route / City County Description Category Date Cost CH 14 HENRY CH 5 TO ILL 78 03-30-2023 199,087 COLD IN-PLACE RECYCLING 2-10569-0010 **PRESERVATION - PAVEMENTS** CH 35 OGLE PINES RD TO LEE CO LINE (PILGRIM RD) 03-29-2023 940,932 LOWELL PARK RD STANDARD OVERLAY 2-10602-0000 MILES = 5.96 **REHABILITATION - PAVEMENTS** DIXON AVE ILL 40 TO I&M FEEDER CANAL (C/O) WHITESIDE 10-13-2022 258,400 ROCK FALLS CONSTRUCTION ENGINEERING 2-10562-0003 **RECONSTRUCTION - PAVEMENTS** WHITESIDE AT HOWLAND CREEK 2.6 MI E OF ROCK DIXON AVE 06-06-2023 2,072,031 2-10576-0000 FALLS BRIDGE REPLACEMENT STRUCTURES = 1 **RECONSTRUCTION - BRIDGES** DIXON AVE (ADD) WHITESIDE MATERIAL LETTING FOR FURNISHING BEAMS 01-27-2023 656,000 2-10576-0010 BRIDGE REPLACEMENT **RECONSTRUCTION - BRIDGES** (ADD) WINNEBAGO FORD AV AT DME RR 09-16-2022 570,146 CEDAR ST **RR CROSSING IMPROVEMENT** ROCKFORD 0-01193-2008 MISCELLANEOUS IMPROVEMENTS HOLLYWOOD RD STEPHENSON AT CRANE GROVE CREEK 4.5 MI W OF 07-11-2023 309,936 2-10616-0000 GERMAN VALLEY CULVERT REPLACEMENT STRUCTURES = 1 **RECONSTRUCTION - BRIDGES IRENE RD** (ADD) BOONE UNION PACIFIC RAILROAD TO US 20 05-15-2023 50.560 BELVIDERE PRELIMINARY ENGINEERING 0-00303-2001 MISCELLANEOUS IMPROVEMENTS UNION PACIFIC RAILROAD TO US 20 IRENE RD (ADD) BOONE 05-15-2023 1,102,170 BELVIDERE RELOCATION 0-00303-2002 MILES = 0 47 MISCELLANEOUS IMPROVEMENTS

# ILLINOIS HIGHWAY PROGRAM ACCOMPLISHMENTS FY 2023 REBUILD ILLINOIS PROGRAM - LOCAL PROJECTS

Route / City		County	Description	TAMP Category	Award Date	Award Cost
IRENE RD BELVIDERE 0-00303-2003	(ADD)	BOONE	UNION PACIFIC RAILROAD TO U CONSTRUCTION ENGINEERING		05-15-2023	52,600
0-00303-2003				MISCELLANE	OUS IMPROVE	MENTS
IRENE RD BELVIDERE 0-01745-2002	(ADD)	BOONE	UNION PACIFIC RAILROAD TO U RELOCATION MILES = 0.47	IS 20	05-15-2023	76,900
				REHABILITAT	ION - PAVEMEN	ITS
N 1800TH AVE 0-01193-2005	(ADD)	HENRY	AT BNSF RAILWAY RR PROTECTION IMPROVEMEN		06-09-2023	554,956
				MISCELLANE	OUS IMPROVE	MENTS
PERRYVILLE RD MACHESNEY PARK 0-00913-2005	(ADD)	WINNEBAGO	ANJALI WAY TO WILLOWBROOK BIKEWAY	LANE	07-11-2023	920,853
				MISCELLANE	OUS IMPROVE	MENTS
POPLAR GROVE RD 2-10589-0000		BOONE	AT BEAVER CREEK 1 MI S OF PO BRIDGE REPLACEMENT STRUCTURES = 1	OPLAR GROVE	02-08-2023	1,640,467
				RECONSTRU	CTION - BRIDG	ES
POPLAR GROVE RD 2-10589-0010	(ADD)	BOONE	MATERIAL LETTING FOR REINF BARS AND BEAMS BRIDGE REPLACEMENT	ORCEMENT	01-27-2023	596,000
				RECONSTRU	CTION - BRIDG	ES
POPLAR GROVE RD 2-10589-0003		BOONE	AT BEAVER CREEK 1 MI S OF PO CONSTRUCTION ENGINEERING		03-24-2023	341,000
				RECONSTRU	CTION - BRIDG	ES
ROCK CUT STATE PAR LOVES PARK 0-00842-2001	(ADD)	WINNEBAGO	ROCK CUT STATE PARK RECONSTRUCTION STANDARD OVERLAY CULVERT REPLACEMENT MISCELLANEOUS		12-19-2022	4,447,038
			MILES = 2.10	MISCELLANE	OUS IMPROVE	MENTS
SANDY HOLLOW RD ROCKFORD	(ADD)	WINNEBAGO	AT IR RR RR PROTECTION IMPROVEMEN	Т	11-28-2022	479,938
0-01193-2001					OUS IMPROVE	MENTS

EXHIBIT B

Route / City	County	Description	TAMP Category	Award Date	Award Cost
TOWER RD COLFAX ST BYRON 0-01745-2001	(ADD) OGLE	E WATER RD TO ILL 2 STANDARD OVERLAY MILES = 2.01		04-27-2023	339,756
			REHABILITA	TION - PAVEMEN	ITS
VARIOUS DIXON 2-10635-0002	(ADD) LEE	PROJECT ROCK - VARIOUS THE CITY OF DIXON P.E. (PHASE I) P.E. (PHASE II)	LOCATIONS IN	04-28-2023	1,419,500
			MISCELLAN	EOUS IMPROVE	MENTS

EXHIBIT B

Award

Cost

			TAMP
	County	Description	Category
(ADD)	DEKALB	S SHABBONA RD TO S ILLINI ST	

P.E. (PHASE II)

**DISTRICT 3** 

09-26-2022 104,140

MISCELLANEOUS IMPROVEMENTS

Award

Date

#### **Illinois Routes**

Route / City

U.S. Routes

SHABBONA 0-00913-3009

US 30 W COMANCHE AVE

ILL 23 E STEVENSON RD BAKER RD MBL DR OTTAWA 0-00303-3001	(ADD) LASALLE	ILL 23 AT E STEVENSON RD; E STEVENSON 07-13-2022 1,750,000 RD: ILL 23 TO.0.5 MI E OF BURMAC RD; BAKER RD: E STEVENSON RD TO .1 MI S OF E STEVENSON RD; MBL DR: E DAYTON RD TO E STEVENSON RD TRAF SIGNAL INSTALLATION WIDENING EXISTING PAVEMENT DESIGNED OVERLAY MILES = 1.18 MISCELLANEOUS IMPROVEMENTS
ILL 23 E STEVENSON RD BAKER RD MBL DR OTTAWA 0-00303-3002	(ADD) LASALLE	ILL 23 AT E STEVENSON RD; E STEVENSON 07-13-2022 100,000 RD: ILL 23 TO.0.5 MI E OF BURMAC RD; BAKER RD: E STEVENSON RD TO .1 MI S OF E STEVENSON RD; MBL DR: E DAYTON RD TO E STEVENSON RD CONSTRUCTION ENGINEERING MISCELLANEOUS IMPROVEMENTS
ILL 23 E STEVENSON RD BAKER RD MBL DR OTTAWA 0-00303-3003	(ADD) LASALLE	ILL 23 AT E STEVENSON RD; E STEVENSON 07-13-2022 150,000 RD: ILL 23 TO.0.5 MI E OF BURMAC RD; BAKER RD: E STEVENSON RD TO .1 MI S OF E STEVENSON RD; MBL DR: E DAYTON RD TO E STEVENSON RD P.E. (PHASE I) P.E. (PHASE II)

MISCELLANEOUS IMPROVEMENTS

#### Other Roads & Streets

8TH ST	IROQUOIS	8TH ST: US 24 TO LOCUST ST; L	OCUST ST:	07-25-2023	519,104
LOCUST ST		8TH ST TO 9TH ST; 9TH ST: LOC	UST ST TO		
9TH ST		MULBERRY ST; MULBERRY ST:	S 9TH ST TO		
E MULBERRY ST		S 10TH ST			
WATSEKA		DESIGNED OVERLAY			
3-10732-0000		MILES = 0.45			
			REHABILITATI	ON - PAVEMENT	S

EXHIBIT B

Route / City		County	Description	TAMP Category	Award Date	Award Cost
8TH ST LOCUST ST 9TH ST E MULBERRY ST WATSEKA 3-10732-0010		IROQUOIS	8TH ST: US 24 TO LOCUST ST; 8TH ST TO 9TH ST; 9TH ST: LOC MULBERRY ST; MULBERRY ST: S 10TH ST DESIGNED OVERLAY MILES = 0.01	CUST ST TO	07-25-2023	18,720
				REHABILITAT	ION - PAVEMEN	TS
3000 N RD 3-10672-0000		LIVINGSTON	AT BROUGHTON CREEK 0.3 MI RD E BRIDGE REPLACEMENT STRUCTURES = 1	W OF N 3300	03-29-2023	472,941
				RECONSTRU	CTION - BRIDGI	ES
3200 E RD 3-10671-0000		LIVINGSTON	AT GOOSEBERRY CREEK 0.9 M RD N BRIDGE REPLACEMENT STRUCTURES = 1	I S OF E 2700	03-29-2023	336,879
				RECONSTRU	CTION - BRIDGI	ES
AIRPORT RD 0-00303-3004	(ADD)	GRUNDY	AT ILL 47 INTERSECTION RECONSTN		01-06-2023	806,966
				MISCELLANE	OUS IMPROVE	MENTS
AIRPORT RD 0-00303-3005	(ADD)	GRUNDY	AT ILL 47 CONSTRUCTION ENGINEERING	3	01-06-2023	96,850
				MISCELLANE	OUS IMPROVE	MENTS
AIRPORT RD 0-00303-3006	(ADD)	GRUNDY	AT ILL 47 P.E. (PHASE II)		01-06-2023	24,200
				MISCELLANE	OUS IMPROVE	MENTS
AIRPORT RD 0-01745-3003	(ADD)	GRUNDY	0.5 MI W OF ILL 47 TO ILL 47 RECONSTRUCTION MILES = 0.51		01-06-2023	67,900
				REHABILITAT	ION - PAVEMEN	TS
BRATTON AVE RUTLAND ST MARSEILLES	(ADD)	LASALLE	BRATTON AVE: 10TH ST TO RUT RUTLAND ST: 11TH ST TO FILLE P.E. (PHASE II)		11-30-2022	57,713
0-00913-3006				MISCELLANE	OUS IMPROVE	MENTS
					40.40.0000	000 000
BRISBIN RD 3-10680-0000	(C/O)	GRUNDY	AT COLLINS RUN 1.4 MI S OF MI BRIDGE SUPERSTRUCTURE STRUCTURES = 1	INUUKA RD	12-19-2022	682,299
				REHABILITAT	ION - BRIDGES	]

# ILLINOIS HIGHWAY PROGRAM ACCOMPLISHMENTS

EXHIBIT B

#### TAMP Award Award Description Route / City County Category Date Cost AT COLLINS RUN 1.4 MI S OF MINOOKA RD **BRISBIN RD** (C/O) GRUNDY 12-19-2022 104,931 BRIDGE SUPERSTRUCTURE 3-10680-0010 **REHABILITATION - BRIDGES BRISBIN RD** (ADD) GRUNDY SHERRILL RD TO COLLINS RUN 12-15-2022 247,000 0-01745-3002 DESIGNED OVERLAY MILES = 2.43 **REHABILITATION - PAVEMENTS** BRISTOL RIDGE RD KENNEDY RD TO US 34 (C/O) KENDALL 10-13-2022 50,925 YORKVILLE CONSTRUCTION ENGINEERING 3-10759-0003 **REHABILITATION - PAVEMENTS** 0.2 MI S OF SCL OF SOMONAUK TO N 42ND CH 2 (ADD) LASALLE 11-23-2022 518,400 E 2351ST RD RD (CH 22) DESIGNED OVERLAY 0-01745-3001 MILES = 576 **REHABILITATION - PAVEMENTS** CH 4 1200 N RD TO ILL 54 02-24-2023 FORD 270,145 ELLIOTT RD STANDARD OVERLAY 1000 E RD MILES = 170 3-10663-0000 **REHABILITATION - PAVEMENTS** CH 4 FORD 1200 N RD TO ILL 54 02-24-2023 127,782 ELLIOTT RD STANDARD OVERLAY 1000 E RD MILES = 0.01 3-10663-0010 **REHABILITATION - PAVEMENTS** LIVINGSTON CH 8 / OCOYA RD: CH 10 TO CH 6: CH 8 / CH 8 03-29-2023 2,004,192 OCOYA RD FAIRBURY RD: CH 6 TO CHERRY ST FAIRBURY RD STANDARD OVERLAY FAIRBURY MILES = 9.02 3-10685-0000 **REHABILITATION - PAVEMENTS** CH 10 FORD CO LINE TO US 45 (ADD) IROQUOIS 06-06-2023 1,002,116 200 N RD STANDARD OVERLAY LODA MILES = 2.45 3-10693-0000

#### **DISTRICT 3**

**REHABILITATION - PAVEMENTS** 

EXHIBIT B

#### TAMP Award Award Route / City County Category Description Date Cost CH 18 KANKAKEE ILL 17 TO ILL 115 03-02-2023 842,065 18000 W RD STANDARD OVERLAY 3-10733-0000 MILES = 4.22 **REHABILITATION - PAVEMENTS** CH 18 KANKAKEE ILL 17 TO ILL 115 03-02-2023 202,224 18000 W RD STANDARD OVERLAY 3-10733-0010 MILES = 0.01 **REHABILITATION - PAVEMENTS** CH 18 FORD AT UNNAMED STREAM 3.3 MI N OF ILL 116 07-24-2023 613.170 BRIDGE REPLACEMENT **BUCKINGHAM RD** 3-10731-0000 STRUCTURES = 1 **RECONSTRUCTION - BRIDGES** CH 18 (ADD) LASALLE AT ILLINOIS RAILNET RR CROSSING 11-28-2022 212,008 N. 31ST RD (DAYTON **RR CROSSING IMPROVEMENT** EARLVILLE 0-01193-3002 MISCELLANEOUS IMPROVEMENTS W MONDAMIN ST TO MCEVILLY RD CH 37V (ADD) GRUNDY 11-14-2022 420.600 **RIDGE RD** CONSTRUCTION ENGINEERING MINOOKA 3-10466-0013 **RECONSTRUCTION - PAVEMENTS** CH 42 IROQUOIS AT BRANCH PRAIRIE CREEK 2.9 MI SE OF 06-06-2023 197.532 1100 E RD ASHKUM 3-10665-0000 BRIDGE REPLACEMENT STRUCTURES = 1 **RECONSTRUCTION - BRIDGES** CH 42 IROQUOIS AT BRANCH PRAIRIE CREEK 2.9 MI SE OF 257,562 06-06-2023 1100 E RD ASHKUM 3-10665-0010 BRIDGE REPLACEMENT **RECONSTRUCTION - BRIDGES** CH 57 LASALLE AT VERMILION RIVER 1.2 MI N OF 18TH RD 4,257,888 02-21-2023 E 1251ST RD BRIDGE REPLACEMENT 3-10525-0000 STRUCTURES = 1 **RECONSTRUCTION - BRIDGES** CH 57 LASALLE AT VERMILION RIVER 1.2 MI N OF 18TH RD 02-21-2023 280,024 E 1251ST RD BRIDGE REPLACEMENT 3-10525-0010 **RECONSTRUCTION - BRIDGES**

# ILLINOIS HIGHWAY PROGRAM ACCOMPLISHMENTS FY 2023 REBUILD ILLINOIS PROGRAM - LOCAL PROJECTS

Route / City	Co	ounty	Description	TAMP Category	Award Date	Award Cost
CHARTRES ST AIRPORT RD LASALLE PERU 3-10734-0000	LA	ASALLE	RACCUGLIA DR TO PERSHING F STANDARD OVERLAY MILES = 1.45	RD	07-12-2023	356,207
3-10/34-0000				REHABILITAT	ION - PAVEMEN	TS
CHARTRES ST AIRPORT RD LASALLE 3-10780-0000	(ADD) LA	ASALLE	RACCUGLIA DR TO WENZEL RD STANDARD OVERLAY MILES = 0.77	)	07-25-2023	353,063
3-10/00-0000				REHABILITAT	ION - PAVEMEN	TS
CHARTRES ST AIRPORT RD LASALLE PERU	LA	ASALLE	RACCUGLIA DR TO PERSHING F STANDARD OVERLAY MILES = 0.01	RD	07-12-2023	43,920
3-10734-0010				REHABILITAT	ION - PAVEMEN	TS
COUNTY LINE RD DIAMOND 3-10760-0002		RUNDY 'ILL	IL 113 TO SPRING RD P.E. (PHASE II)		01-06-2023	340,000
				RECONSTRU	CTION - PAVEM	ENTS
DEKALB AVE W ELM ST SYCAMORE	DE	EKALB	DEKALB AVE: CENTER CROSS S ST; W ELM ST: DEKALB AVE TO STADARD OVERLAY		04-12-2023	356,964
3-10714-0000			MILES = 0.61	REHABILITAT	ION - PAVEMEN	TS
E TAYLOR ST GRANT PARK	(ADD) KA	ANKAKEE	N HAMILTON DR TO VCL SIDEWALKS		02-27-2023	416,337
0-00913-3001				MISCELLANE	OUS IMPROVEN	MENTS
E TAYLOR ST GRANT PARK 0-00913-3002	(ADD) KA	ANKAKEE	N HAMILTON DR TO VCL CONSTRUCTION ENGINEERING	3	03-24-2023	53,460
0-00313-3002				MISCELLANE	OUS IMPROVEN	MENTS
ESSON FARM RD GRANT PARK	(ADD) KA	ANKAKEE	N GRIFFIN ST TO MAIN ST BIKEWAY		03-29-2023	269,969
0-01756-3002				MISCELLANE	OUS IMPROVEN	MENTS

# ILLINOIS HIGHWAY PROGRAM ACCOMPLISHMENTS FY 2023 REBUILD ILLINOIS PROGRAM - LOCAL PROJECTS

Route / City	County	Description	TAMP Category	Award Date	Award Cost
ESSON FARM RD (AD GRANT PARK 0-01756-3003	D) KANKAKEE	N GRIFFIN ST TO MAIN ST CONSTRUCTION ENGINEERIN	G	04-24-2023	32,000
			MISCELLANEO	OUS IMPROVE	MENTS
GREAT WESTERN TRAI (AC 0-00913-3003	DD) DEKALB	GREAT WESTERN TRAIL TO PL SYCAMORE CONSTRUCTION ENGINEERIN		09-23-2022	42,248
			MISCELLANE	OUS IMPROVE	MENTS
HOBBIE AVE (C/ KANKAKEE 3-10554-0000	O) KANKAKEE	ILL 50 TO ILL 17 RECONSTRUCTION MILES = 0.83		10-24-2022	6,435,047
			RECONSTRUC	CTION - PAVEN	MENTS
HOBBIE AVE (C/ KANKAKEE 3-10554-0010	O) KANKAKEE	ILL 50 TO ILL 17 RECONSTRUCTION MILES = 0.01		10-24-2022	263,435
0-1000-0010			RECONSTRUC	CTION - PAVEN	MENTS
HOBBIE AVE (C/ KANKAKEE 3-10554-0003	O) KANKAKEE	ILL 50 TO ILL 17 CONSTRUCTION ENGINEERIN	G	04-24-2023	480,000
			RECONSTRUC	CTION - PAVEN	MENTS
KANKAKEE RIVERFRONAE KANKAKEE 0-00913-3008	D) KANKAKEE	N OF NS RR TO STATION ST P.E. (PHASE I)		01-27-2023	220,000
			MISCELLANEO	ous improve	MENTS
LUCINDA AVE (C/0 N 1ST ST DEKALB 3-10606-0003	O) DEKALB	LUCINDA AVE AT S BRANCH KI RIVER 0.7 MI E OF ANNIE GLID ST AT S BRANCH KISHWAUKEE N OF ILL 38 CONSTRUCTION ENGINEERIM	DEN RD; N 1ST E RIVER 0.6 MI	10-13-2022	237,000
			RECONSTRUC	CTION - BRIDG	BES
MAPLE AVE (C/ MANLIUS 3-10607-0003	O) BUREAU	AT HICKORY CREEK IN MANLIL CONSTRUCTION ENGINEERIN		10-13-2022	120,000
5-10007-0005			RECONSTRUC	CTION - BRIDG	BES
MINKLER RD COLLINS RD OSWEGO	KENDALL	MINKLER RD: ILL 71 TO COLLIN RD: MINKLER RD TO GROVE R NEW CONSTRUCTION		03-29-2023	11,972,419
3-10675-0000		MILES = 2.67	INITIAL CONS	TRUCTION - P	AVEMENTS

### ILLINOIS HIGHWAY PROGRAM ACCOMPLISHMENTS FY 2023 REBUILD ILLINOIS PROGRAM - LOCAL PROJECTS

Route / City	(	County	Description	TAMP Category	Award Date	Award Cost	
MINKLER RD COLLINS RD OSWEGO 3-10675-0010	ł	KENDALL	MINKLER RD: ILL 71 TO COLLIN RD: MINKLER RD TO GROVE RI NEW CONSTRUCTION MILES = 0.01		03-29-2023	144,804	
				INITIAL CONS	TRUCTION - P/	AVEMENTS	
N 1ST ST DEKALB 3-10691-0003	(C/O) [	DEKALB	OLD STATE RD TO BETHANY R CONSTRUCTION ENGINEERING	_	10-03-2022	36,000	
				REHABILITATI	ON - PAVEMEN	ITS	
N 2550TH RD 0-99923-3001				12-12-2022	1,662,869		
				MISCELLANEO	OUS IMPROVE	MENTS	
PLANK RD DONLAR AVE PERU	(ADD) L	LASALLE AT THE IL RAILWAY RR CROSSING IMPROVEMENT			07-15-2022	424,470	
0-01193-3001				MISCELLANE	OUS IMPROVE	MENTS	
RIDGE RD 3-10698-0002	(C/O) ł	KENDALL	P.E. (PHASE I)		05-01-2023	38,320	
0 10000 0002			P.E. (PHASE II)	MISCELLANE	OUS IMPROVE	MENTS	
RIDGE RD 3-10698-0000	(C/O) ł	KENDALL	AT US 52 TRAF SIGNAL INSTALLATION TURNING LANES		05-01-2023	766,400	
			INTERSECTION IMPROVEMENT		ANEOUS IMPROVEMENTS		
RIDGE RD 3-10698-0003	(C/O) ł	KENDALL	AT US 52 CONSTRUCTION ENGINEERING	3	05-01-2023	76,640	
				MISCELLANE	OUS IMPROVE	MENTS	
ROBINSON ST BUSHNELL SHERIDAN	(ADD) L	LASALLE	AT THE ILLINOIS RAILWAY TRA BURLINGTON ST IN SHERIDAN RR CROSSING IMPROVEMENT	CKS N OF W	03-31-2023	236,198	
0-01193-3003				MISCELLANEO	OUS IMPROVE	MENTS	
SCHLAPP RD 3-10708-0000	ł	KENDALL	AT EAST AUX SABLE CREEK 2   BRIDGE REPLACEMENT STRUCTURES = 1	VII S OF ILL 126	03-29-2023	1,047,965	
				RECONSTRUC	CTION - BRIDG	ES	

# ILLINOIS HIGHWAY PROGRAM ACCOMPLISHMENTS FY 2023 REBUILD ILLINOIS PROGRAM - LOCAL PROJECTS

Route / City		County	Description	TAMP Category	Award Date	Award Cost	
SCHUYLER AVE KANKAKEE 0-00913-3011	(ADD)	KANKAKEE	STATION ST TO N OF CHARLES CONSTRUCTION ENGINEERING		12-09-2022	13,020	
				MISCELLAN	EOUS IMPROVE	MENTS	
SHOOTING PARK RD PERU 0-01756-3004	(ADD)	LASALLE	SYCAMORE ST TO PARKSIDE S ENTRANCE SIDEWALKS	CHOOL	07-11-2023	119,776	
0 01100 0004				MISCELLAN	EOUS IMPROVE	MENTS	
SOMONAUK RD CORTLAND	(ADD)	DEKALB	NORTH AVE TO ILL 38 STANDARD OVERLAY		03-29-2023	422,826	
3-10703-0000	03-0000 MILES = 0.59		REHABILITA	TION - PAVEMEN	TS		
SOMONAUK RD CORTLAND 3-10703-0003	(ADD)	DEKALB	NORTH AVE TO ILL 38 CONSTRUCTION ENGINEERING	i	05-12-2023	36,000	
				REHABILITATION - PAVEMENTS			
SUYDAM RD 3-10540-0003	(C/O)	DEKALB	ROLLO RD TO ILL 23 CONSTRUCTION ENGINEERING			68,000	
				REHABILITA	ABILITATION - PAVEMENTS		
VARIOUS PONTIAC 0-00913-3012	(ADD)	LIVINGSTON	VARIOUS LOCATIONS IN THE CI PONTIAC P.E. (PHASE I)	TY OF	03-24-2023	51,200	
0-00310-3012				MISCELLAN	EOUS IMPROVE	MENTS	
VARIOUS STREATOR 0-01756-3001	(ADD) LASALLE		VARIOUS LOCATIONS IN THE CI STREATOR SIDEWALKS	TY OF	04-13-2023	300,000	
0-01730-3001			SIDEWALKS	MISCELLAN	EOUS IMPROVE	MENTS	
VARIOUS STREATOR 3-10761-0000	(ADD)	LASALLE	VARIOUS LOCATIONS IN THE CI STREATOR SIDEWALKS	TY OF	04-13-2023	117,120	
				MISCELLAN	EOUS IMPROVE	MENTS	
W 4TH ST SPRING VALLEY 3-10730-0000		BUREAU	N STRONG AVE TO N GREENWO DESIGNED OVERLAY MILES = 0.51	DOD ST	07-25-2023	355,921	
				REHABILITA	TION - PAVEMEN	TS	

EXHIBIT B

		Diotraiorio			
Route / City	County	Description	TAMP Category	Award Date	
W 4TH ST SPRING VALLEY 3-10730-0010	BUREAU	N STRONG AVE TO N GREENWO DESIGNED OVERLAY MILES = 0.01	DOD ST	07-25-2023	25,410
			REHABILITA	TION - PAVEMEN	NTS
WOLFS CROSSING RD (ADD) OSWEGO 0-00913-3004	KENDALL	AT HARVEY RD INTERSECTION RECONSTN		02-08-2023	153,548
			MISCELLAN	EOUS IMPROVE	MENTS
WOLFS CROSSING RD OSWEGO 3-10724-0000	KENDALL	AT HARVEY RD INTERSECTION RECONSTN		02-08-2023	7,594,810
0 10124 0000			RECONSTRU	JCTION - PAVEN	<b>MENTS</b>
WOLFS CROSSING RD OSWEGO 3-10724-0010	KENDALL	AT HARVEY RD INTERSECTION RECONSTN		02-08-2023	2,509,062
0-10124-0010			RECONSTRU	JCTION - PAVEN	IENTS
WOLFS CROSSING RD OSWEGO 3-10724-0013	KENDALL	AT HARVEY RD CONSTRUCTION ENGINEERING	ì	03-24-2023	240,000
0-10124-0013			RECONSTRU	JCTION - PAVEN	<b>MENTS</b>
WYANET RD WYANET 3-10682-0000	BUREAU	CH 12 / 2200 N RD TO US 6 STANDARD OVERLAY MILES = 7.02		06-02-2023	1,959,424
3-10002-0000			REHABILITA	TION - PAVEMEN	153,548 MENTS 7,594,810 AENTS 2,509,062 AENTS 240,000 AENTS 1,959,424 NTS 193,739
WYANET RD WYANET 3-10682-0010	BUREAU	CH 12 / 2200 N RD TO US 6 STANDARD OVERLAY MILES = 0.01		06-02-2023	193,739
			REHABILITA	TION - PAVEMEN	NTS

## ILLINOIS HIGHWAY PROGRAM ACCOMPLISHMENTS FY 2023 REBUILD ILLINOIS PROGRAM - LOCAL PROJECTS

Route / City		County	Description	TAMP Category	Award Date	Award Cost
Other Roads &	Street	s				
CAMP GROVE RD 4-10668-0003	(C/O)	MARSHALL	AT SENACHWINE CREEK 1.2 M LN	II W OF YANKEE	10-12-2022	60,000
			CONSTRUCTION ENGINEERIN		CTION - BRIDO	ES
CH 2 4-10674-0000		FULTON	AT OTTER CREEK 4 MI N OF AS BRIDGE REPLACEMENT STRUCTURES = 1	STORIA	12-12-2022	2,199,397
				RECONSTRU	CTION - BRIDO	<b>BES</b>
CH 2 4-10674-0003		FULTON	AT OTTER CREEK 4 MI N OF AS CONSTRUCTION ENGINEERIN	G	01-09-2023	160,000
				RECONSTRU	ICTION - BRIDO	SES
CH 4 155TH ST 4-10618-0003	(C/O)	WARREN	AT HENDERSON CREEK 4.5 MI CONSTRUCTION ENGINEERIN		10-13-2022	157,000
4-10618-0003				RECONSTRU	CTION - BRIDO	ES
CH 9 JOY RD 4-10667-0003	(C/O)	MERCER	ROCK ISLAND CO LINE TO 0.4 AVE CONSTRUCTION ENGINEERIN		10-03-2022	100,000
4-10007-0003					ON - PAVEMEN	TS
CH 13 SEATON 4-10676-0000	(C/O)	MERCER	ILL 17 TO CH 16 CHIP SEAL-A2 MILES = 7.63		09-23-2022	200,000
4-10070-0000				PRESERVATI	ON - PAVEMEN	TS
CH 13 NORTH VALLEY RD 4-10627-0000		STARK	AT CAMP RUN CREEK 3 MI SE BRIDGE REPLACEMENT STRUCTURES = 1	of wyoming	04-24-2023	1,864,559
4-10027-0000				RECONSTRU	CTION - BRIDO	ES
CH 13 NORTH VALLEY RD		STARK	AT CAMP RUN CREEK 3 MI SE BRIDGE REPLACEMENT	of wyoming	04-24-2023	73,504
4-10627-0010				RECONSTRU	CTION - BRIDO	ES
CH 23R PULSIFER RD		PEORIA	AT TIBER CREEK 0.7 MI N OF IL BRIDGE NEW DECK	_L 8	02-22-2023	727,272
4-10677-0000			STRUCTURES = 1	REHABILITAT	ION - BRIDGES	6

EXHIBIT B

#### TAMP Award Award Route / City County Description Category Date Cost WOODFORD CH 25 ILL 26 / SPRING BAY RD TO CH 19 / LOURDES 02-08-2023 667,677 SANTA FE TRAIL RD 4-10710-0000 STANDARD OVERLAY MILES = 4.32 **REHABILITATION - PAVEMENTS** CH 25 WOODFORD ILL 26 / SPRING BAY RD TO CH 19 / LOURDES 02-08-2023 285,120 SANTA FE TRAIL RD 4-10710-0010 STANDARD OVERLAY MILES = 0.01 **REHABILITATION - PAVEMENTS** CH 29D (C/O) PEORIA AT JUBILEE CREEK 2.7 MI E OF BRIMFIELD 10-12-2022 71,452 **BRIMFIELD JUBILEE** CONSTRUCTION ENGINEERING RD 4-10544-0013 **RECONSTRUCTION - BRIDGES** CH 41D PEORIA AT TRIB W FORK OF KICKAPOO CREEK 0.6 MI 02-08-2023 1,333,481 **GRAHAM CHAPEL RD** W OF STONE SCHOOL RD 4-10650-0000 BRIDGE REPLACEMENT STRUCTURES = 1 **RECONSTRUCTION - BRIDGES** CH 60R PEORIA NEAL LN TO DICKINSON LN; STATE ST TO ILL 02-22-2023 4,982,316 OLD GALENA RD 29 4-10649-0000 RECONSTRUCTION MILES = 0.83 **RECONSTRUCTION - PAVEMENTS** FREEDOM PKWY (ADD) TAZEWELL 0.3 MI E OF ILL 8 TO 0.2 MI W OF CUMMINGS 06-06-2023 6,595,005 WASHINGTON LN 4-10689-0000 NEW CONSTRUCTION MILES = 0.51 **INITIAL CONSTRUCTION - PAVEMENTS** S LAKE STORY SHARE (ADD) KNOX W LAKE STORY RD TO W OF HENDERSON ST 05-11-2023 205,025 GALESBURG P.E. (PHASE I) 0-00913-4003 P.E. (PHASE II) MISCELLANEOUS IMPROVEMENTS SE 6TH ST (ADD) MERCER SE 6TH ST: SE 6TH AVE TO SE 8TH AVE; SE 02-02-2023 51,930 8TH AVE: SE 3RD ST TO SE 6TH ST SE 8TH AVE ALEDO P.E. (PHASE II) 0-00913-4001

#### **DISTRICT 4**

MISCELLANEOUS IMPROVEMENTS

# DISTRICT 4

Route / City	County	Description	TAMP Category	Award Date	Award Cost
VARIOUS 0-00107-4001	(ADD) WOODFORD	VARIOUS LOCATIONS IN W COUNTY CONSTRUCTION ENGINEE		07-29-2022	20,178
			MISCELLAN	Eous Improvei	MENTS
VARIOUS 4-10622-0000	(C/O) MCDONOUGH	VARIOUS LOCATIONS IN M CHIP SEAL-A1 CHIP SEAL-A2	CDONOUGH CO	10-14-2022	280,000
		MILES = 5.00	PRESERVAT	ION - PAVEMENT	S

EXHIBIT B

### ILLINOIS HIGHWAY PROGRAM ACCOMPLISHMENTS FY 2023 REBUILD ILLINOIS PROGRAM - LOCAL PROJECTS

Route / City		County	Description	TAMP Category	Award Date	Award Cost
Other Roads & S	Streets	5				
3850 N RD	(ADD)	VERMILION	OVER THE UPRR		05-11-2023	7,500
0-01193-5004			MISCELLANEOUS	MISCELLANE	OUS IMPROVE	MENTS
880 E RD 5-10477-0000		VERMILION	AT FOUNTAIN CREEK 2 MI SE O BRIDGE REPLACEMENT STRUCTURES = 1	F EAST LYNN	07-25-2023	447,972
				RECONSTRU	CTION - BRIDG	ES
BROADWAY AVE MULT URBANA 0-00913-5001	TI (ADD)	CHAMPAIGN	W PARK ST TO E STEBBINS DR BIKEWAY		02-08-2023	430,250
0-00913-3001				MISCELLANE	OUS IMPROVE	MENTS
BROADWAY AVE MULTI (ADD URBANA		CHAMPAIGN	W PARK ST TO E STEBBINS DR CONSTRUCTION ENGINEERING	ì	04-28-2023	87,000
0-00913-5002				MISCELLANE	OUS IMPROVE	MENTS
CH 4 LOWER TERRE HAUTE RD PARIS	(ADD)	EDGAR	0.3 MI S OF US 150 TO 0.1 MI E 0 CONSTRUCTION ENGINEERING		07-13-2022	112,222
0-00107-5001				MISCELLANE	OUS IMPROVE	MENTS
CH 14 ATTICA RD	(ADD)	VERMILION	ECL OF ROSSVILLE TO INDIANA CONSTRUCTION ENGINEERING		07-19-2022	81,953
0-00107-5002				MISCELLANE	OUS IMPROVE	MENTS
CH 18 DANVERS-YUTON RD DANVERS	(ADD)	MCLEAN	STATE ST IN DANVERS TO US 1 STANDARD OVERLAY MILES = 5.96	50	06-02-2023	1,000,000
0-00107-5003				MISCELLANE	OUS IMPROVE	MENTS
CH 18 DANVERS-YUTON RD DANVERS	(ADD)	MCLEAN	STATE ST IN DANVERS TO US 1 STANDARD OVERLAY	50	06-02-2023	531,900
0-01745-5002				REHABILITATI	ON - PAVEMEN	ITS

EXHIBIT B

Route / City		County	Description	TAMP Category	Award Date	Award Cost
CH 18 DANVERS-YUTON RD DANVERS 5-10498-0000		MCLEAN	STATE ST IN DANVERS TO US STANDARD OVERLAY MILES = 5.96	150	06-02-2023	2,493,382
				REHABILITAT	ION - PAVEMEN	NTS
CH 18 DANVERS-YUTON RD DANVERS 5-10498-0010		MCLEAN	STATE ST IN DANVERS TO US STANDARD OVERLAY MILES = 0.01	150	06-02-2023	275,756
				REHABILITAT	ION - PAVEMEN	NTS
CH 36 CH 8 BATESTOWN RD VERMILION ST CATLIN 5-10506-0000		VERMILION	CH 36 / BATESTOWN RD: US 1 TO 0.1 MI S OF US 150 AT E EN VERMILION ST: 0.4 MI W OF J/ JACKSON ST STANDARD OVERLAY MILES = 2.68	ID; CH 8 /	07-25-2023	1,129,470
				REHABILITAT	ION - PAVEMEN	NTS
CH 36 CH 8 BATESTOWN RD VERMILION ST CATLIN		VERMILION	CH 36 / BATESTOWN RD: US 1 TO 0.1 MI S OF US 150 AT E EN VERMILION ST: 0.4 MI W OF JA JACKSON ST STANDARD OVERLAY	ID; CH 8 /	07-25-2023	216,315
5-10506-0010			MILES = 0.01	REHABILITAT	ION - PAVEMEN	NTS
CURTIS RD DUNLAP AVE SAVOY 5-10510-0002	(C/O)	CHAMPAIGN	CURTIS RD: PROSPECT AVE T FIRST ST; DUNLAP AVE: N OF S OF CURTIS RD P.E. (PHASE II)		11-09-2022	2,250,000
5-10010-0002				MISCELLANE	OUS IMPROVE	MENTS
CURTIS RD DUNLAP AVE SAVOY	(C/O)	CHAMPAIGN	CURTIS RD: PROSPECT AVE T FIRST ST; DUNLAP AVE: N OF S OF CURTIS RD		11-09-2022	238,013
5-10510-0012			P.E. (PHASE II)	MISCELLANE	OUS IMPROVE	MENTS
E 760 N RD 5-10484-0000		DOUGLAS	AT BRUSHY FORK 2.7 MI SE O BRIDGE REPLACEMENT STRUCTURES = 1	F MURDOCK	10-24-2022	1,158,188
				RECONSTRU	ICTION - BRIDO	ES

EXHIBIT B

Route / City	Cou	inty	Description	TAMP Category	Award Date	Award Cost
FRONT ST JACQUES ST E JEFFERSON ST SHELDON ST ARCOLA 0-00303-5001	(ADD) DOU	IGLAS	FRONT ST: E OF ELM ST TO 0.1 ST; JACQUES ST: DOGWOOD D JEFFERSON ST; JEFFERSON ST ST TO JACQUES ST; SHELDON ST TO JEFFERSON ST RECONSTRUCTION MILES = 0.44	R TO F: SHELDON	05-01-2023	693,138
				REHABILITATI	ON - PAVEMEN	ITS
FRONT ST JACQUES ST E JEFFERSON ST SHELDON ST ARCOLA 0-00303-5002	(ADD) DOU	JGLAS	FRONT ST: E OF ELM ST TO 0.1 ST; JACQUES ST: DOGWOOD D JEFFERSON ST; JEFFERSON ST ST TO JACQUES ST; SHELDON ST TO JEFFERSON ST CONSTRUCTION ENGINEERING	R TO I': SHELDON ST: FRONT ST	05-01-2023	64,981
				REHABILITATI	ON - PAVEMEN	ITS
FRONT ST JACQUES ST E JEFFERSON ST SHELDON ST ARCOLA 0-00303-5003	(ADD) DOU	IGLAS	FRONT ST: E OF ELM ST TO 0.1 ST; JACQUES ST: DOGWOOD D JEFFERSON ST; JEFFERSON ST ST TO JACQUES ST; SHELDON S TO JEFFERSON ST P.E. (PHASE I) P.E. (PHASE II)	R TO F: SHELDON	05-01-2023	72,202
				REHABILITATI	ON - PAVEMEN	ITS
FRONT ST JACQUES ST E JEFFERSON ST SHELDON ST ARCOLA 0-01745-5001	(ADD) DOU	IGLAS	FRONT ST: E OF ELM ST TO 0.1 ST; JACQUES ST: DOGWOOD D JEFFERSON ST; JEFFERSON ST ST TO JACQUES ST; SHELDON ST TO JEFFERSON ST RECONSTRUCTION	R TO F: SHELDON	05-01-2023	109,200
				REHABILITATI	ON - PAVEMEN	ITS
LINCOLN ST HOOPESTON 0-01193-5003	(ADD) VER	MILION	AT CSX CROSSING MISCELLANEOUS		02-02-2023	7,500
0-01193-3003				MISCELLANE	OUS IMPROVEI	MENTS
MACON ST MOULTRIE ST BEMENT 0-01756-5001	(ADD) PIAT	т	MACON ST AT WING ST; MOULT WASHINGTON ST TO S PIATT ST SIDEWALKS		05-19-2023	154,862
0-01730-3001				MISCELLANE	OUS IMPROVEI	MENTS
N DIVISION ST STATE ST MAIN ST MAHOMET 5-10476-0000	CHA	MPAIGN	N DIVISION ST: N OF STATE ST 150; STATE ST: 0.1 MI W OF DIV 0.1 MI E OF DIVISION ST; MAIN S OF DIVISION ST TO E OF LINCO STANDARD OVERLAY MILES = 0.86	ISION ST TO ST: 0.1 MI W	02-21-2023	849,692
			MILES = 0.86	REHABILITATI	ON - PAVEMEN	ITS

EXHIBIT B

Route / City	County	Description	TAMP Category	Award Date	Award Cost		
N DIVISION ST STATE ST MAIN ST MAHOMET 5-10476-0010	CHAMPAIGN	N DIVISION ST: N OF STATE ST 150; STATE ST: 0.1 MI W OF DI 0.1 MI E OF DIVISION ST; MAIN OF DIVISION ST TO E OF LINCO STANDARD OVERLAY MILES = 0.01	VISION ST TO ST: 0.1 MI W	02-21-2023	29,900		
			REHABILITAT	ION - PAVEMEI	NTS		
OAKLAND RD 5-10504-0000	DOUGLAS	5 MI S OF US 36 TO 2100 N RD STANDARD OVERLAY MILES = 2.66		02-08-2023	1,026,974		
			REHABILITAT	ION - PAVEMENTS 02-08-2023 1,026,974 ION - PAVEMENTS 02-08-2023 130,721 ION - PAVEMENTS 03-30-2023 2,069,993 CTION - PAVEMENTS 03-30-2023 98,102			
OAKLAND RD 5-10504-0010	DOUGLAS COLES	5 MI S OF US 36 TO 2100 N RD STANDARD OVERLAY		02-08-2023	2023 130,721		
		MILES = 0.01	REHABILITAT	ABILITATION - PAVEMENTS			
REVERE RD CLINTON 5-10486-0000	DEWITT	US 51 BUS TO 0.3 MI E AND ILL RECONSTRUCTION MILES = 0.50	10 TO 0.2 MI S	03-30-2023	2,069,993		
			RECONSTRU	ICTION - PAVEN	MENTS		
REVERE RD CLINTON 5-10486-0010	DEWITT	US 51 BUS TO 0.3 MI E AND ILL RECONSTRUCTION MILES = 0.01	10 TO 0.2 MI S	03-30-2023	98,102		
			RECONSTRU	RECONSTRUCTION - PAVEMENTS			
VARIOUS NORMAL 0-01193-5002	(ADD) MCLEAN	NORMAL UPTOWN CONNECTO STATION: AT UP RR ADJACENT CIRCLE IN DOWNTOWN NORM P.E. (PHASE I) P.E. (PHASE II)	TO THE	10-13-2022	4,888,000		
			MISCELLANE	OUS IMPROVE	MENTS		

EXHIBIT B

Route / City		County	Description	TAMP Category	Award Date	Award Cost	
Other Roads &	Streets	2					
7TH ST CH 31 RIVERTON SPAULDING 6-10932-0000	(ADD)	SANGAMON	OLD STATE ROUTE 36 (LINCOLI RIVERTON TO IL 54 STANDARD OVERLAY MILES = 1.53	N ST) IN	07-20-2023	783,494	
0-10932-0000				REHABILITA	TION - PAVEMEN	NTS	
8TH ST SPRINGFIELD 6-10740-0000		SANGAMON	AT SPRING CREEK 0.3 MI N OF PKWY IN SPRINGFIELD BRIDGE REPLACEMENT	VETERANS	04-24-2023	2,332,215	
			STRUCTURES = 1	RECONSTRU	RECONSTRUCTION - BRIDGES		
CH 1 ILLIOPOLIS BLKTP 1600TH AVE		LOGAN	200TH ST TO SANGAMON CO L STANDARD OVERLAY MILES = 2.00	INE	04-11-2023	721,568	
6-10840-0000				REHABILITA	TION - PAVEMEN	NTS	
CH 1 ILLIOPOLIS BLKTP 1600TH AVE		LOGAN	200TH ST TO SANGAMON CO L CONSTRUCTION ENGINEERING			54,000	
6-10840-0003				REHABILITA	TION - PAVEMEN	NTS	
CH 8 CH 7 VERSAILLES 6-10911-0000	(C/O)	BROWN	CH 8: ILL 99 TO 900 E ST; CH 7: RAILROAD ST IN VERSAILLES CHIP SEAL-A1 MILES = 7.45	ILL 107 TO	10-03-2022	118,001	
0-10011-0000				PRESERVAT	ION - PAVEMEN	TS	
CH 9 BUCKHORN RD 6-10882-0000	(C/O)	BROWN	US 24 TO 0.2 MI S OF 800 N RD CHIP SEAL-A3 MILES = 2.70		09-30-2022	638,585	
0-10082-0000				PRESERVAT	ION - PAVEMEN	TS	
CH 9 BUCKHORN RD 6-10882-0003	(C/O)	BROWN	US 24 TO 0.2 MI S OF 800 N RD CONSTRUCTION ENGINEERING	3	09-30-2022	33,500	
0-10002-0003				PRESERVAT	ION - PAVEMEN	TS	
CH 9 RED BALL TRAIL 6-10739-0000	(C/O)	MONTGOMERY	AT E FORK SHOAL CREEK 3 MI COFFEEN BRIDGE REPLACEMENT	S OF	03-29-2023	1,922,984	
			STRUCTURES = 1	RECONSTRU	UCTION - BRIDG	ES	

# ILLINOIS HIGHWAY PROGRAM ACCOMPLISHMENTS FY 2023 REBUILD ILLINOIS PROGRAM - LOCAL PROJECTS

Route / City		County	Description	TAMP Category	Award Date	Award Cost		
CH 9 RED BALL TRAIL 6-10739-0010	(C/O)	MONTGOMERY	AT E FORK SHOAL CREEK 3 MI COFFEEN BRIDGE REPLACEMENT	SOF	03-29-2023	161,500		
				RECONSTRU	CTION - BRIDG	ES		
CH 10 WAVERLY RD NEW BERLIN	(ADD)	SANGAMON	ILLINOIS ST (OLD ROUTE 54) TO SAFETY IMPROVEMENTS	) GIBSON RD	09-09-2022	1,003,200		
0-00107-6001				MISCELLANE	OUS IMPROVE	MENTS		
WAVERLY RD NEW BERLIN	(ADD)	SANGAMON	ILLINOIS ST (OLD ROUTE 54) TO SAFETY IMPROVEMENTS	) GIBSON RD	09-09-2022	844,017		
6-10910-0000				MISCELLANE	Date         Cost           03-29-2023         161,500           CTION - BRIDGES         09-09-2022           09-09-2022         1,003,200           DUS IMPROVEMENTS         09-09-2022           09-09-2022         844,017           OUS IMPROVEMENTS         07-25-2022           07-25-2022         946,324           ON - PAVEMENTS         07-25-2022           07-25-2022         203,188           ON - PAVEMENTS         06-02-2023           06-02-2023         959,001           CTION - BRIDGES         12-12-2022           2,196,562         12-12-2022			
CH 11 E 2300TH ST		ADAMS	ILL 61/94 TO 0.2 MI S OF N 2400TH AVE		07-25-2022	946,324		
6-10858-0000			MILES = 2.23	REHABILITAT	TION - PAVEMENTS			
CH 11 E 2300TH ST 6-10858-0010		ADAMS	ILL 61/94 TO 0.2 MI S OF N 2400 STANDARD OVERLAY MILES = 0.01	RLAY		203,188		
				REHABILITAT	DUS IMPROVEMENTS         09-09-2022       844,017         DUS IMPROVEMENTS         07-25-2022       946,324         ON - PAVEMENTS         07-25-2022       203,188         ON - PAVEMENTS         06-02-2023       959,001         CTION - BRIDGES         12-12-2022       2,196,562         CTION - BRIDGES			
CH 12 BLUFF RD 6-10884-0000		HANCOCK	AT MALLARD CREEK 5 MI S OF V BRIDGE REPLACEMENT STRUCTURES = 1	WARSAW	06-02-2023	959,001		
				RECONSTRU	ON - PAVEMENTS 07-25-2022 203,188 ON - PAVEMENTS 06-02-2023 959,001 CTION - BRIDGES 12-12-2022 2,196,562			
CH 12 CHAPIN RD 6-10821-0000		SCOTT	AT MAUVAISE TERRE CREEK 1.4 EXETER BRIDGE REPLACEMENT STRUCTURES = 1	5 MI E OF	12-12-2022	2,196,562		
				RECONSTRU	CTION - BRIDG	JS IMPROVEMENTS 07-25-2022 946,324 N - PAVEMENTS 07-25-2022 203,188 N - PAVEMENTS 06-02-2023 959,001 FION - BRIDGES 12-12-2022 2,196,562		
CH 14 BRIGHTON- BUNKER HILL RD 6-10059-0010	(C/O)	MACOUPIN	FOSTERBURG RD TO SHIPMAN RECONSTRUCTION BRIDGE REPLACEMENT MILES = 0.01 STRUCTURES = 1	CUTOFF RD	02-21-2023	2,530,878		
				RECONSTRU	CTION - PAVEN	IENTS		

# ILLINOIS HIGHWAY PROGRAM ACCOMPLISHMENTS FY 2023 REBUILD ILLINOIS PROGRAM - LOCAL PROJECTS

Route / City		County	Description	TAMP Category	Award Date	Award Cost		
CH 14 BRIGHTON- BUNKER HILL RD 0-00107-6003	(ADD)	MACOUPIN	AT FOSTERBURG RD INTERSECTION RECONSTN		02-21-2023	1,398,044		
				MISCELLANE	OUS IMPROVE	MENTS		
CH 14 BRIGHTON- BUNKER HILL RD 0-01745-6003	(ADD)	MACOUPIN	FOSTERBURG RD TO SHIPMAN RECONSTRUCTION	I CUTOFF RD	02-21-2023	135,000		
0-01745-6003				REHABILITAT	ION - PAVEMEN	ITS		
CH 14 ( BRIGHTON- BUNKER HILL RD 6-10059-0000	(C/O)	MACOUPIN	FOSTERBURG RD TO SHIPMAN RECONSTRUCTION MILES = 1.23	I CUTOFF RD	02-21-2023	1,174,651		
0-10000-0000				RECONSTRU	CTION - PAVEN	Cost         D23       1,398,044         ROVEMENTS         D23       135,000         EMENTS         D23       1,174,651         AVEMENTS         D23       512,000         AVEMENTS         D23       1,048,500         DGES       70,000         DGES       223         D23       147,200		
BRIGHTON- CONSTRUCTION BUNKER HILL RD		FOSTERBURG RD TO SHIPMAN CONSTRUCTION ENGINEERING		03-31-2023	512,000			
6-10059-0003				RECONSTRU	CTION - PAVEN	IENTS		
CH 15 MIDDLETOWN RD 6-10752-0000		LOGAN	AT SUGAR CREEK OVERFLOW NEW HOLLAND BRIDGE WIDENING BRIDGE SUPERSTRUCTURE RI STRUCTURES = 1		02-08-2023	1,048,500		
				REHABILITAT	ION - BRIDGES	i		
CH 15 MIDDLETOWN RD 6-10752-0003		LOGAN	AT SUGAR CREEK OVERFLOW NEW HOLLAND CONSTRUCTION ENGINEERING		04-21-2023	70,000		
				1	ION - BRIDGES	ŕ		
CH 20 MANITO RD CH 4 2800 E RD CH 14 BLUE SPRUCE RD FOREST CITY	(C/O)	MASON	CH 20/MANITO RD: NCL HAVAN AND 1950 E RD TO BROADWAY E RD: WILLOW ST TO US 136; C SPRUCE RD: E MANITO RD TO LINE. CONSTRUCTION ENGINEERING	ST; CH 4/2800 CH 14/BLUE TAZEWELL CO	0 10-03-2022	147,200		
6-10856-0003				PRESERVATIO	ON - PAVEMEN	TS		
CH 28 WAYNESVILLE RD	(C/O)	LOGAN	AT KICKAPOO CREEK P.E. (PHASE I) P.E. (PHASE II)		10-03-2022	136,000		
6-10880-0001			F.E. (FNASE II)	REHABILITAT	ION - BRIDGES			

EXHIBIT B

Route / City		County	Description	TAMP Category	Award Date	Award Cost
DURHAM RD 2150 E RD BURNSIDE-LACROSSI RD 6-10854-0000	(C/O) E	HANCOCK	DURHAM RD / 2150 E RD: HENI LINE TO 0.5 MI S OF ILL 9/94 & 0 2400 N RD TO BURNSIDE-LA CR (2100 N RD); BURNSIDE-LA CRC E RD TO 2650 E RD MICROSURFACING 1 PASS MILES = 15.92	.5 MI N OF ROSSE RD	09-30-2022	288,000
				PRESERVATIO	DN - PAVEMEN	TS
E 2300TH ST 6-10865-0000	(ADD)	ADAMS	S OF S FORK BEAR CREEK TO AVE STANDARD OVERLAY MILES = 2.22	N OF N 2100TH	06-02-2023	757,418
				REHABILITATI	ON - PAVEMEN	ITS
NEW SALEM GRIGGSVILLE	(ADD)	ΡΙΚΕ	E OF CH 3 IN NEW SALEM TO W GRIGGSVILLE DESIGNED OVERLAY	/ OF ILL 107 IN	02-27-2023	555,300
0-01745-6001				REHABILITATI	ON - PAVEMEN	ITS
GRIGGSVILLE RD NEW SALEM GRIGGSVILLE 6-10810-0000		PIKE	E OF CH 3 IN NEW SALEM TO V GRIGGSVILLE DESIGNED OVERLAY MILES = 6.17	V OF ILL 107 IN	02-27-2023	2,754,048
				REHABILITATI	ON - PAVEMEN	ITS
GRIGGSVILLE RD NEW SALEM GRIGGSVILLE 6-10810-0010		PIKE	E OF CH3 IN NEW SALEM TO W GRIGGSVILLE DESIGNED OVERLAY MILES = 0.01	OF ILL 107 IN	02-27-2023	180,340
				REHABILITATI	ON - PAVEMEN	ITS
HOOTS RD 6-10902-0000		SCOTT	BLOOMFIELD RD TO ILL 106 STANDARD OVERLAY MILES = 1.76		07-25-2022	685,113
				REHABILITATI	ON - PAVEMEN	ITS
IRWIN BRIDGE RD 6-10833-0000	(ADD)	SANGAMON	AT RICHLAND CREEK 1.5 MI E C BRIDGE REPLACEMENT STRUCTURES = 1	OF SALISBURY	02-08-2023	1,349,897
				RECONSTRUC	CTION - BRIDG	ES
KELLY ST TR 66 0-01193-6001	(ADD)	MENARD	AT THE ILLINOIS & MIDLAND RF RR PROTECTION IMPROVEMEN		10-19-2022	35,545
0.01100-0001				MISCELLANE	OUS IMPROVE	MENTS

# ILLINOIS HIGHWAY PROGRAM ACCOMPLISHMENTS FY 2023 REBUILD ILLINOIS PROGRAM - LOCAL PROJECTS

Route / City		County	Description	TAMP Category	Award Date	Award Cost
LAUREL AV HAVANA 0-00913-6001	(ADD)	MASON	CHARLOTTE ST TO WILLIAM BLV SIDEWALKS	/D	09-09-2022	330,163
				MISCELLANEC	DUS IMPROVE	MENTS
LAUREL AV HAVANA 6-10842-0000	(ADD)	MASON	CHARLOTTE ST TO WILLIAM BLV SIDEWALKS	/D	09-09-2022	267,270
				MISCELLANEOUS IMPROVE		MENTS
MIDDLE RD WARSAW 6-10897-0001		HANCOCK	AT SHUHART CREEK DIVERSION W OF ZIEGLER RD IN WARSAW P.E. (PHASE I) P.E. (PHASE II)	N DITCH 0.1 MI	05-11-2023	56,000
				RECONSTRUC	UCTION - BRIDGES	
SPRINGFIELD HIGH S ( SPRINGFIELD 6-10877-0014	(ADD)	SANGAMON	SANGAMON AVE TO STANFORD (INCLUDING N GRAND OVERPAS NSRR/I&MRR)		01-06-2023	300,000
			LAND ACQUISITION	UNASSIGNED	]	
STANFORD AVE SPRINGFIELD 6-10718-0000	(C/O)	SANGAMON	11TH ST TO FOX BRIDGE RD IN BIKEWAY SIDEWALKS RECONSTRUCTION MILES = 0.61	SPRINGFIELD	12-22-2022	7,802,930
				RECONSTRUC	CTION - PAVEN	IENTS
STAUNTON- (G BUNKER HILL RD 6-10855-0003	(C/O)	MACOUPIN	AT WEST FORK CAHOKIA CREEI STAUNTON CONSTRUCTION ENGINEERING		10-03-2022	16,000
				PRESERVATIO	ON - BRIDGES	
TR 71 E 2500 N RD 6-10699-0000		HANCOCK	AT LAMOINE RIVER 3.3 MI SW O BRIDGE REPLACEMENT STRUCTURES = 1	F LAHARPE	10-24-2022	1,719,493
				RECONSTRUCTION - BRIDGES		
TR 71 E 2500 N RD 6-10699-0003		HANCOCK	AT LAMOINE RIVER 3.3 MI SW O CONSTRUCTION ENGINEERING		04-24-2023	48,000
					CTION - BRIDG	ES
VARIOUS 6-10883-0000	(C/O)	HANCOCK	VARIOUS LOCATIONS IN HANCO P.E. (BRIDGE INSPECTION)	OCK CO	10-13-2022	56,000
				MISCELLANEO	OUS IMPROVE	MENTS

EXHIBIT B

Route / City	County	Description	TAMP Category	Award Date	Award Cost
WHITES CROSSING AV (ADD) TR 21 0-01193-6002	MENARD	AT THE ILLINOIS & MIDLAND RA RR PROTECTION IMPROVEMEN		06-15-2023	128,020
			MISCELLANE	EOUS IMPROVEN	MENTS
WINCHESTER GLASCOW RD 6-10901-0000	SCOTT	ILL 106 TO VAN METER LN STANDARD OVERLAY MILES = 1.90		07-25-2022	656,121
			REHABILITAT	TION - PAVEMEN	TS

EXHIBIT B

Route / City		County	Description	TAMP Category	Award Date	Award Cost	
Illinois Routes							
ILL 128 E. DIVISION ST. N. MAIN LINCOLN AVE. ALTAMONT 0-00913-7004	(ADD)	EFFINGHAM	E DIVISION ST: N MAIN ST TO E N MAIN ST: ASH ST TO MADISO LINCOLN AVE: 4TH ST TO N MAI P.E. (PHASE II) P.E. (PHASE I)	N ST; W	08-19-2022	19,249	
				MISCELLANEOUS IMPROVEMENTS			
ILL 130 WEST ST OLNEY	(ADD)	RICHLAND	PARKER ST TO NORTH AVE CONSTRUCTION ENGINEERING	3	07-18-2022	51,185	
0-00107-7002				MISCELLANEOUS IMPROVEMENTS			
Other Beads 8 S	troote						
Other Roads & S	bireets	_			00.00.0000	044 700	
220 E RD 7-10902-0000	LAWRENCE	AT STREAM 1.6 MI N OF SUMNE BRIDGE (NEW) STRUCTURES = 1		06-02-2023	611,786		
				INITIAL CONS	STRUCTION - E	RIDGES	
220 E RD 7-10902-0010	LAV	LAWRENCE	AT STREAM 1.6 MI N OF SUMNE BRIDGE (NEW)	R	06-02-2023	97,664	
				INITIAL CONS	STRUCTION - E	RIDGES	
BRUSH COLLEGE RD DECATUR 7-10857-0000	(C/O) MACON	MACON	OVER FARIES PKWY & NS RR BRIDGE (NEW) STRUCTURES = 1		07-18-2023	51,302,869	
			INITIAL CONSTRUCTION - BRIDGES				
BRUSH COLLEGE RD DECATUR 7-10857-0013	(C/O)	MACON	OVER FARIES PKWY & NS RR BRIDGE (NEW)		07-18-2023	1,500,000	
				INITIAL CONSTRUCTION - BRIDGES			
CH 1 ENTERPRISE RD 0-00107-7004	(ADD)	WAYNE	AT E 161 N RD (CH 2) CONSTRUCTION ENGINEERING	3	10-03-2022	34,000	
0-00107-7004				MISCELLANEOUS IMPROVEMENTS			
CH 4 BRUCE FINDLAY RD	(ADD)	MOULTRIE	0.3 MI E OF 2500 E RD TO ILL 32 SAFETY IMPROVEMENTS		10-25-2022	505,002	
0-00107-7001							

#### ILLINOIS HIGHWAY PROGRAM ACCOMPLISHMENTS FY 2023 REBUILD ILLINOIS PROGRAM - LOCAL PROJECTS

#### TAMP Award Award Route / City County Description Category Date Cost 0.3 MI E OF 2500 E RD TO ILL 32 10-25-2022 СН (C/O) MOULTRIE 291,982 4 BRUCE FINDLAY RD SAFETY IMPROVEMENTS 7-10931-0000 MISCELLANEOUS IMPROVEMENTS 700 N ST TO N 1000TH ST CH 6 **EFFINGHAM** 07-12-2023 1,622,541 E 1600TH AVE STANDARD OVERLAY MILES = 7-10657-0000 3 04 **REHABILITATION - PAVEMENTS** CH 6 **EFFINGHAM** 700 N ST TO N 1000TH ST 07-12-2023 137,159 E 1600TH AVE STANDARD OVERLAY 7-10657-0010 MILES = 0.01 **REHABILITATION - PAVEMENTS** CH 6 (ADD) LAWRENCE SAND BARRENS LN TO WABASH CO LINE 07-25-2023 1,389,384 LANCASTER RD STANDARD OVERLAY 7-10938-0000 MILES = 2.04 **REHABILITATION - PAVEMENTS** CH 8 MOULTRIE 2400 N RD TO 2200 N RD 07-25-2022 955,827 1500 E RD RECONSTRUCTION 7-10955-0000 MILES = 2 02 **RECONSTRUCTION - PAVEMENTS** CH 8 MOULTRIE 2400 N RD TO 2200 N RD 07-25-2022 105,025 1500 E RD RECONSTRUCTION 7-10955-0010 MILES = 0.01 **RECONSTRUCTION - PAVEMENTS** AT LAKE DECATUR (W AND E SIDE) CH 24 (C/O) MACON 05-09-2023 15,808,973 **REA'S BRIDGE RD** BRIDGE REPLACEMENT DECATUR STRUCTURES = 2 7-10673-0000 **RECONSTRUCTION - BRIDGES** CH 24 (C/O) MACON AT LAKE DECATUR (W AND E SIDE) 05-09-2023 4,218,362 REA'S BRIDGE RD BRIDGE REPLACEMENT DECATUR 7-10673-0010 **RECONSTRUCTION - BRIDGES** AT LAKE DECATUR (W AND E SIDE) CH 24 (ADD) MACON 05-09-2023 4,375,616 BRIDGE REPLACEMENT **REA'S BRIDGE RD** DECATUR 7-10673-0020 **RECONSTRUCTION - BRIDGES**

#### ILLINOIS HIGHWAY PROGRAM ACCOMPLISHMENTS FY 2023 REBUILD ILLINOIS PROGRAM - LOCAL PROJECTS

#### TAMP Award Award Route / City County Description Category Date Cost CH 24 (ADD) MACON AT LAKE DECATUR N OF US 36 (W AND E 05-09-2023 5,639,049 **REA'S BRIDGE RD** SIDE) DECATUR BRIDGE REPLACEMENT 7-10673-0030 **RECONSTRUCTION - BRIDGES** CH 16 (ADD) WAYNE MARION CO LINE TO CH 12 11-30-2022 80,000 **ILL 161 EXT** P.E. (PHASE I) JOHNSONVILLE P.E. (PHASE II) 7-10988-0001 **REHABILITATION - PAVEMENTS** DUNDAS LN RICHLAND ILL 130 TO EAST RD 09-23-2022 857,674 7-10957-0000 RECONSTRUCTION MILES = 1.01 **RECONSTRUCTION - PAVEMENTS** DUNDAS LN RICHLAND ILL 130 TO EAST RD 09-23-2022 90.872 7-10957-0010 RECONSTRUCTION MILES = 0.01 **RECONSTRUCTION - PAVEMENTS** US 45 TO 0.2 MI E OF US 45 E 1100TH AVE (ADD) EFFINGHAM 01-04-2023 346,213 AIRPORT RD RECONSTRUCTION 0-00303-7001 MILES = 0.21 MISCELLANEOUS IMPROVEMENTS E 1100TH AVE (ADD) EFFINGHAM US 45 TO 0.2 MI E OF US 45 01-04-2023 34.621 P.E. (PHASE I) AIRPORT RD 0-00303-7002 P.E. (PHASE II) MISCELLANEOUS IMPROVEMENTS E 1100TH AVE US 45 TO 0.2 MI E OF US 45 01-04-2023 (ADD) EFFINGHAM 31.160 AIRPORT RD CONSTRUCTION ENGINEERING 0-00303-7003 MISCELLANEOUS IMPROVEMENTS E 1100TH AVE (ADD) EFFINGHAM US 45 TO 0.2 MI E OF US 45 01-04-2023 40,900 AIRPORT RD RECONSTRUCTION 0-01745-7001 MILES = 0.21 **REHABILITATION - PAVEMENTS** E 700 AVE FAYETTE AT TRIB N FORK 6 MI W OF FARINA 07-25-2022 299.988 7-10879-0000 BRIDGE REPLACEMENT STRUCTURES = 1 **RECONSTRUCTION - BRIDGES**

# ILLINOIS HIGHWAY PROGRAM ACCOMPLISHMENTS FY 2023 REBUILD ILLINOIS PROGRAM - LOCAL PROJECTS

Route / City		County	Description	TAMP Category	Award Date	Awarc Cos
ELM ST CLAREMONT 0-01193-7002	(ADD)	RICHLAND	AT CSX TRANSPORTATION TRA MISCELLANEOUS	CKS	02-06-2023	7,500
0-01193-7002				MISCELLANE	OUS IMPROVE	MENTS
FARIES PKWY DECATUR 7-10951-0000		MACON	1 MI S OF GUN CLUB RD TO 0.3 CLUB RD RECONSTRUCTION MILES = 0.70	MI S OF GUN	08-08-2022	442,000
				RECONSTRU	CTION - PAVEN	IENTS
FARIES PKWY DECATUR 7-10951-0010		MACON	1 MI S OF GUN CLUB RD TO 0.3 CLUB RD RECONSTRUCTION MILES = 0.01	MI S OF GUN	08-08-2022	340,944
				RECONSTRU	CTION - PAVEM	IENTS
FARIES PKWY DECATUR 7-10951-0003		MACON	1 MI S OF GUN CLUB RD TO 0.3 CLUB RD CONSTRUCTION ENGINEERING		09-12-2022	48,000
					CTION - PAVEN	IENTS
ILL 161 EXT CH 16 JOHNSONVILLE	(ADD)	WAYNE	MARION CO LINE TO CH 12 STANDARD OVERLAY MILES = 8.91		05-17-2023	2,872,260
7-10988-0000				REHABILITAT	ION - PAVEMEN	ITS
INDUSTRIAL WAY SULLIVAN 0-00303-7005	(ADD)	MOULTRIE	ILL 32 TO 0.1 MI W OF ILL 32 NEW CONSTRUCTION MILES = 0.12		09-21-2022	259,59
				MISCELLANE	OUS IMPROVE	MENTS
INDUSTRIAL WAY SULLIVAN 0-00303-7006	(ADD)	MOULTRIE	ILL 32 TO 0.1 MI W OF ILL 32 CONSTRUCTION ENGINEERING	3	09-21-2022	18,172
				MISCELLANE	OUS IMPROVE	MENTS
INDUSTRIAL WAY SULLIVAN 0-00303-7007	(ADD)	MOULTRIE	ILL 32 TO 0.1 MI W OF ILL 32 P.E. (PHASE I) P.E. (PHASE II)		09-21-2022	25,960
u-uuuu-1001			т.е. (тнихое II)	MISCELLANE	OUS IMPROVE	MENTS
INDUSTRIAL WAY SULLIVAN	(ADD)	MOULTRIE	ILL 32 TO 0.1 MI W OF ILL 32 NEW CONSTRUCTION		09-21-2022	33,700
0-01745-7002			MILES = 0.12	REHABILITAT	ION - PAVEMEN	ITS

# ILLINOIS HIGHWAY PROGRAM ACCOMPLISHMENTS

EXHIBIT B

Route / City	County	Description	TAMP Category	Award Date	Award Cost
KYDEN DRIVE (ADD) MICHIGAN AVE TREFZ DR MARSHALL 0-00913-7003	CLARK	KYDEN DR: MICHIGAN AVE TO . MICHIGAN AVE; MICHIGAN AVE: N OF US 40; TREFZ DR: MICHIG MI E OF MICHIGAN AVE P.E. (PHASE I)	TREFZ DR TO	07-13-2022	62,500
0-00313-7003			MISCELLANE	OUS IMPROVEN	IENTS
MORGAN ST (ADD) S 1ST ST S 2ND ST SHELBYVILLE 0-00303-7004	STATE-WIDE SHELBY	ILL 16 TO S 2ND ST; MORGAN S ALLEY TO S MORGAN ST DESIGNED OVERLAY MILES = 0.20	T TO ALLEY;	09-01-2022	640,134
			MISCELLANE	OUS IMPROVEN	IENTS
N 1525 E RD (ADD) 7-10855-0010	SHELBY	AT ROBINSON CREEK 0.6 MI S ( WESTERVELT UTILITY ADJUSTMENT	DF	12-14-2022	37,000
			RECONSTRUC	S	
N 300 ST (ADD) 7-10885-0000	FAYETTE	AYETTE AT RACCOON CREEK 4 MI SW O BRIDGE REPLACEMENT STRUCTURES = 1		06-06-2023	404,888
			RECONSTRUC	CTION - BRIDGE	S
N 725 ST 7-10878-0000	FAYETTE AT STEVE BRANCH 3 MI SW OF BRIDGE REPLACEMENT STRUCTURES = 1		SHOBONIER	06-02-2023	310,889
			RECONSTRUC	CTION - BRIDGE	S
STEVENS CREEK BIKE (ADD) 0-00913-7001	MACON	CRESTHAVEN PARK IN DECATU LANE IN FORSYTH CONSTRUCTION ENGINEERING		08-02-2022	41,260
			MISCELLANE	OUS IMPROVEN	IENTS
STEVENS CREEK BIKE (ADD) 0-00913-7002	MACON	CRESTHAVEN PARK IN DECATU LANE IN FORSYTH UTILITY ADJUSTMENT	IR TO TIMBER	08-02-2022	18,803
			MISCELLANE	OUS IMPROVEN	IENTS
STEVENS CREEK BIKE (ADD) 0-00913-7005	MACON	GREENDELL PARK TO MOUND F DECATUR P.E. (PHASE I) P.E. (PHASE II)	RD IN	03-10-2023	244,440
			MISCELLANE	OUS IMPROVEN	IENTS

# ILLINOIS HIGHWAY PROGRAM ACCOMPLISHMENTS FY 2023 REBUILD ILLINOIS PROGRAM - LOCAL PROJECTS

Route / City		County	Description	TAMP Category	Award Date	Award Cost
THIES AVE EFFINGHAM 0-00303-7008	(ADD)	EFFINGHAM	W TERMINI OF THIES AVE TO 0. TERMINI OF THIES AVE NEW CONSTRUCTION MILES = 0.24	NSTRUCTION		260,320
				MISCELLANE	OUS IMPROVE	MENTS
THIES AVE EFFINGHAM 0-00303-7009	(ADD)	EFFINGHAM	W TERMINI OF THIES AVE TO 0. TERMINI OF THIES AVE CONSTRUCTION ENGINEERING		09-30-2022	23,453
				MISCELLANE	OUS IMPROVE	MENTS
THIES AVE EFFINGHAM 0-00303-7010	(ADD)	EFFINGHAM	W TERMINI OF THIES AVE TO 0. TERMINI OF THIES AVE P.E. (PHASE I) P.E. (PHASE II)	2 MI N OF W	09-30-2022	26,058
				MISCELLANE	OUS IMPROVE	MENTS
THIES AVE EFFINGHAM 0-01745-7003	HAM TERMINI OF THIES AVE		2 MI N OF W	09-30-2022	20,955	
0-01743-7003			NEW CONSTRUCTION	REHABILITAT	ION - PAVEMEN	TS
VARIOUS 0-00107-7003	07-7003 AND ANGLING RD		VARIOUS LOCATIONS ON CLAR AND ANGLING RD GUARDRAIL	KSVILLE RD	01-12-2023	647,174
				MISCELLANE	OUS IMPROVE	MENTS
VARIOUS 0-00107-7007	(ADD)	MOULTRIE	VARIOUS LOCATIONS IN MOULT GUARDRAIL	TRIE COUNTY	06-16-2023 (Low Bid)	399,958
				MISCELLANE	OUS IMPROVE	MENTS
VARIOUS WARRENSBURG 0-01756-7002	(ADD)	MACON	VARIOUS LOCATIONS IN THE VI WARRENSBURG SIDEWALKS	ILLAGE OF	03-29-2023	166,604
0 0 11 00 1 002				MISCELLANE	OUS IMPROVE	MENTS
VARIOUS WARRENSBURG 0-01756-7003	(ADD)	MACON	VARIOUS LOCATIONS IN THE VI WARRENSBURG CONSTRUCTION ENGINEERING		04-27-2023	24,728
					OUS IMPROVE	MENTS
VARIOUS 7-10911-0000		JASPER	VARIOUS LOCATIONS IN JASPE CHIP SEAL-A1 MILES = 25.14		10-11-2022 ON - PAVEMENT	265,208 -S
						-

# ILLINOIS HIGHWAY PROGRAM ACCOMPLISHMENTS FY 2023 REBUILD ILLINOIS PROGRAM - LOCAL PROJECTS

Route / City	County	Description	TAMP Category	Award Date	Award Cost
VARIOUS 7-10911-0010	JASPER	VARIOUS LOCATIONS IN JASPE CHIP SEAL-A1	R CO	10-11-2022	120,450
			PRESERVATIO	DN - PAVEMEN	TS
VARIOUS (C/O) 7-10989-0003	JASPER	VARIOUS GUARDRAIL LOCATIO COUNTY CONSTRUCTION ENGINEERING		10-03-2022	75,000
			MISCELLANE	OUS IMPROVE	MENTS
WABASH CANNON BALL(C/O) RD ST. FRANCISVILLE	LAWRENCE	AT WABASH RIVER IN ST. FRAN BRIDGE REPLACEMENT STRUCTURES = 1	CISVILLE	07-25-2023	11,635,682
7-10769-0000			RECONSTRUC	CTION - BRIDG	ES
FAU 7383 (ADD) DECATUR 0-01193-7003	MACON	AT EASTERN ILLINOIS RAILROA CROSSING MISCELLANEOUS	D TRACK	06-14-2023	20,000
			MISCELLANE	OUS IMPROVE	MENTS

#### ILLINOIS HIGHWAY PROGRAM ACCOMPLISHMENTS FY 2023 REBUILD ILLINOIS PROGRAM - LOCAL PROJECTS

Route / City		County	Description	TAMP Category	Award Date	Award Cost
<u>Interstates</u>						
I 255 DUPO 8-88880-0014	(ADD)	ST. CLAIR	AT IMBS STATION RD & DAVIS S IN DUPO LAND ACQUISITION	T FERRY RD	10-31-2022	25,756
				INITIAL CONS	TRUCTION - BI	RIDGES
I 255 DUPO 8-88880-0012	(ADD)	ST. CLAIR	AT IMBS STATION RD & DAVIS S IN DUPO P.E. (PHASE I)	T FERRY RD	03-03-2023	1,018,795
			P.E. (PHASE II)	INITIAL CONS	TRUCTION - BI	RIDGES
I 255 DUPO 8-88880-0400	PO IN DUPO	AT IMBS STATION RD & DAVIS S IN DUPO UTILITY ADJUSTMENT	T FERRY RD	03-31-2023	1,800,000	
0 00000 0400				INITIAL CONS	TRUCTION - BI	RIDGES
Other Roads & St CARGILL ELEVATOR ( RD CAHOKIA HEIGHTS 0-00303-8001		ST. CLAIR	MISSISSIPPI RIVER BARGE DOC TERMINAL) TO ILL 3 IN CAHOKIA CONSTRUCTION ENGINEERING	A Ì	10-28-2022	42,50
				MISCELLANE	OUS IMPROVE	MENTS
CARGILL ELEVATOR RD CAHOKIA HEIGHTS 8-10099-0013	(C/O)	ST. CLAIR	MISSISSIPPI RIVER BARGE DOC TERMINAL) TO ILL 3 IN CAHOKIA CONSTRUCTION ENGINEERING	A Ì	10-28-2022	200,000
8-10099-0013				RECONSTRU	CTION - PAVEM	IENTS
CH 10 8-10767-0000	(ADD)	WASHINGTON	ILL 153 TO ELKTON ECL STANDARD OVERLAY MILES = 3.40		06-06-2023	1,346,483
				REHABILITATI	ON - PAVEMEN	ITS
COLLEGE AVE ROCK SPRINGS RD JOHNSON ST ALTON 0-00913-8001	(ADD)	MADISON	COLLEGE AVE: PLEASANT ST TO ROCK SPRINGS DR: MEMORIAL COLLEGE AVE; JOHNSON ST: CO TO TREMONT ST CONSTRUCTION ENGINEERING	DR TO OLLEGE AVE	07-19-2022	10,200
0 00010 0001					OUS IMPROVE	MENTS

EXHIBIT B

Route / City		County	Description	TAMP Category	Award Date	Award Cost
E CLAY ST TROY 8-10667-0000	(C/O)	MADISON	N MAIN ST TO N DEWEY ST IN T RECONSTRUCTION MILES = 0.35	ROY	06-06-2023	1,474,800
				REHABILITATI	ON - PAVEMEN	NTS
E CLAY ST TROY 8-10667-0010		MADISON	N MAIN ST TO N DEWEY ST IN T RECONSTRUCTION MILES = 0.01	ROY	06-06-2023	61,488
				REHABILITATI	ON - PAVEMEN	NTS
E STATE ST OLD VINCENNES TRAIL O'FALLON 8-10795-0000		ST. CLAIR	E STATE ST: N SMILEY ST TO N RD; OLD VINCENNES TRAIL: N 3 RD TO SCOTT TROY RD STANDARD OVERLAY MILES = 1.59		02-08-2023	987,743
				REHABILITATI	ON - PAVEMEN	NTS
WATERLOO	(ADD)	MONROE	WATERLOO CL TO ST. CLAIR CO SAFETY IMPROVEMENTS	DLINE	07-12-2023	420,082
)-00107-8002				MISCELLANE	OUS IMPROVE	MENTS
FLORAVILLE RD WATERLOO 8-10761-0000		MONROE WATERLOO CL TO ST CLAIR CO STANDARD OVERLAY MILES = 2.63		LINE	07-12-2023	1,015,898
			MILLO 2.00	REHABILITATI	ON - PAVEMEN	NTS
FRANK SCOTT PKWY BELLEVILLE 8-11023-0005	(ADD) ST. CLAIR		AT N BELT W INTERSECTION IMPROVEMENT		03-29-2023	299,566
				MISCELLANE	OUS IMPROVE	MENTS
GERMANTOWN RD BREESE GERMANTOWN		CLINTON	OLD US 50 IN BREESE TO HENR GERMANTOWN STANDARD OVERLAY	RY ST IN	09-09-2022	1,826,522
8-10721-0000			MILES = 3.75	3.75 REHABILITATION - PAVEM		NTS
GERMANTOWN RD BREESE GERMANTOWN		CLINTON	OLD US 50 IN BREESE TO HENR GERMANTOWN STANDARD OVERLAY	RY ST IN	09-09-2022	164,956
8-10721-0010			MILES = 0.01	REHABILITATION - PAVEMENTS		
GM&O CONNECTOR TR	R(AADD)	MONROE	CHERRY ST TO CENTERVILLE A BIKEWAY	VE	07-05-2023	302,663
0-05150-8004				MISCELLANE	OUS IMPROVE	MENTS

# ILLINOIS HIGHWAY PROGRAM ACCOMPLISHMENTS FY 2023 REBUILD ILLINOIS PROGRAM - LOCAL PROJECTS

Route / City		County	Description	TAMP Category	Award Date	Award Cost
GM&O CONNECTOR TR COLUMBIA 8-10835-0000	R(AADD)	MONROE	CHERRY ST TO CENTERVILLE A BIKEWAY	VE	07-05-2023	53,031
				MISCELLANEC	OUS IMPROVE	MENTS
GRAGG ST CENTRALIA 8-10690-0000	(C/O)	MARION	LINCOLN BLVD TO COUNTRY CL CENTRALIA RECONSTRUCTION MILES = 1.62	UB RD IN	02-08-2023	1,869,547
				RECONSTRUC	CTION - PAVEM	IENTS
GRAGG ST CENTRALIA 8-10690-0010	(C/O)	MARION	LINCOLN BLVD TO COUNTRY CL CENTRALIA RECONSTRUCTION MILES = 0.01	UB RD IN	02-08-2023	58,890
				RECONSTRUC	CTION - PAVEM	IENTS
HEINZMANN RD KELL 8-10702-0000	(C/O)	MARION	ILL 161 TO KELL RD STANDARD OVERLAY MILES = 1.99		12-19-2022	1,647,597
				REHABILITATI	ON - PAVEMEN	ITS
HOLLOW AVE JERSEYVILLE 8-10745-0000		JERSEY	0.1 MI W OF N HICKORY ST TO V IN JERSEYVILLE RECONSTRUCTION MILES = 0.48	VESTLAKE DR	07-25-2023	2,034,135
			MILES = 0.48	RECONSTRUC	CTION - PAVEN	IENTS
HOOVER RD 8-10714-0000	(C/O)	WASHINGTON	AT ARCHIE CREEK SW OF ELKT BRIDGE REPLACEMENT STRUCTURES = 1	ON	06-02-2023	319,999
				RECONSTRUC	CTION - BRIDG	ES
IMBS STATION RD 8-10679-0000		ST. CLAIR	AT PRAIRIE DUPONT CREEK 2 M 163 BRIDGE REPLACEMENT STRUCTURES = 1	11 W OF ILL	07-14-2023	1,717,889
				RECONSTRUC	CTION - BRIDG	ES
L & N RAILWAY TRAI MASCOUTAH 0-00913-8002	(ADD)	ST. CLAIR	0.8 MI W OF S RAILWAY ST TO S P.E. (PHASE I) P.E. (PHASE II)	RAILWAY ST	02-10-2023	113,423
			· · · /	MISCELLANEO	OUS IMPROVE	MENTS

EXHIBIT B

Route / City		County	Description	TAMP Category	Award Date	Award Cost
LEBANON AVE BELLEVILLE 8-10670-0000	(C/O)	ST. CLAIR	F ST TO S OF ELMWOOD DR & B TO ILL 161 IN BELLEVILLE STANDARD OVERLAY MILES = 0.90	BRISTOW ST	06-06-2023	1,408,123
				REHABILITAT	ION - PAVEMEN	NTS
LEBANON AVE BELLEVILLE 8-10670-0010	(C/O)	ST. CLAIR	F ST TO S OF ELMWOOD DR & I TO ILL 161 IN BELLEVILLE STANDARD OVERLAY MILES = 0.90	BRISTOW ST	06-06-2023	73,922
				REHABILITAT	ION - PAVEMEN	NTS
MOORE ST WATERLOO 8-10762-0000		MONROE	ILL 3 TO 0.2 MI N OF COLUMBIA RECONSTRUCTION MILES = 0.19	AVE	07-12-2023	1,152,014
				RECONSTRU	ICTION - PAVEN	IENTS
MOORE ST WATERLOO 8-10762-0010	RLOO RECONSTRUCT		ILL 3 TO 0.2 MI N OF COLUMBIA RECONSTRUCTION MILES = 0.01	AVE	07-12-2023	45,114
				ICTION - PAVEN	IENTS	
N BUCHANAN ST EDWARDSVILLE 8-10664-0000	(C/O)	MADISON E UNION ST TO HILLSBOF EDWARDSVILLE STANDARD OVERLAY MILES = 0.34		E IN	02-08-2023	1,230,070
			WILES - 0.34	REHABILITAT	ION - PAVEMEN	NTS
N BUCHANAN ST EDWARDSVILLE 8-10664-0010		MADISON	E UNION ST TO HILLSBORO AVE EDWARDSVILLE STANDARD OVERLAY	EIN	02-08-2023	61,489
			MILES = 0.01	REHABILITAT	ION - PAVEMEN	NTS
N JEFFERSON ST SHA MASCOUTAH 0-05150-8001	(ADD)	ST. CLAIR	ONYX DR TO BERM TRAIL P.E. (PHASE I)		01-06-2023	68,000
0-05150-8001				MISCELLANE	OUS IMPROVE	MENTS
NORTH CENTER ST ADDIEVILLE 0-01193-8005	(ADD)	WASHINGTON	AT EVANSVILLE WESTERN RR RR CROSSING IMPROVEMENT		02-02-2023	10,120
				MISCELLANE	OUS IMPROVE	MENTS
OLD ILL 156 8-10774-0000		MONROE	AT DRAINAGE CANAL W OF WE BRIDGE REPLACEMENT STRUCTURES = 1	ST RD	02-08-2023	608,592
				RECONSTRU	ICTION - BRIDG	ES

#### ILLINOIS HIGHWAY PROGRAM ACCOMPLISHMENTS FY 2023 REBUILD ILLINOIS PROGRAM - LOCAL PROJECTS

#### TAMP Award Award Description Category Route / City County Date Cost AT DRAINAGE CANAL W OF WEST RD OLD ILL 156 (ADD) MONROE 02-08-2023 91,333 BRIDGE REPLACEMENT 8-10774-0010 **RECONSTRUCTION - BRIDGES** OTTERVILLE RD (ADD) JERSEY ILL 16 TO MAIN ST 02-09-2023 1,547,354 OTTERVILLE SAFETY IMPROVEMENTS 0-00107-8001 MISCELLANEOUS IMPROVEMENTS OTTERVILLE RD JERSEY ILL 16 TO MAIN ST 02-09-2023 2,555,610 OTTERVILLE RECONSTRUCTION 8-10727-0000 MILES = 4.65 **RECONSTRUCTION - PAVEMENTS** OTTERVILLE RD (ADD) JERSEY ILL 16 TO MAIN ST 02-09-2023 101,447 OTTERVILLE RECONSTRUCTION 8-10727-0010 MILES = 0.01 **RECONSTRUCTION - PAVEMENTS** WASHINGTON CO STATE RECREATION AREA PARK RD (ADD) WASHINGTON 12-19-2022 375,302 NEW CONSTRUCTION 0-00842-8001 MILES = 0.15 MISCELLANEOUS IMPROVEMENTS QUEENY AVE (C/O) ST. CLAIR AT ILL 003 06-07-2023 858,267 SAUGET INTERSECTION IMPROVEMENT 8-10747-0000 MISCELLANEOUS IMPROVEMENTS ILLINOIS JOBS NOW! PROGRAM QUEENY AVE (C/O) ST. CLAIR AT ILL 003 06-07-2023 753,096 SAUGET INTERSECTION IMPROVEMENT 8-10747-0010 MISCELLANEOUS IMPROVEMENTS QUEENY AVE (ADD) ST. CLAIR AT ILL 003 06-07-2023 417.352 INTERSECTION IMPROVEMENT SAUGET 8-11023-0006 MISCELLANEOUS IMPROVEMENTS WASHINGTON ST TO 0.1 MI W OF RENKEN RD MADISON 09-09-2022 2,134,250 8-10735-0000 TIMBERVIEW DR STANDARD OVERLAY MILES = 6.40 **REHABILITATION - PAVEMENTS**

EXHIBIT B

Route / City		County	Description	TAMP Category	Award Date	Award Cost
RENKEN RD 8-10735-0010	(ADD)	MADISON	WASHINGTON ST TO 0.1 MI W TIMBERVIEW DR STANDARD OVERLAY MILES = 0.01	OF	09-09-2022	200,448
				REHABILITAT	ION - PAVEMEN	ITS
ROCK SPRINGS DR COLLEGE AVE ALTON 0-05150-8002	(ADD)	MADISON	ROCK SPRINGS DR: MEMORIA BROWN ST; COLLEGE AVE: W SPRINGS DR TO E OF ROCK S BIKEWAY	OF ROCK	07-25-2023	642,226
				MISCELLANE	OUS IMPROVE	MENTS
SAUGET INDUSTRIAL PKWY SAUGET BUSINESS BLVD SAUGET 8-10711-0005	(C/O)	ST. CLAIR	SAUGET INDUSTRIAL PKWY: C STEINBERG DR TO SAUGET B & 0.1 MI W OF MOUSETTE LN T LN ; SAUGET BUSINESS BLVD: INDUSTRIAL PKWY 0.2 MI E OF STEINBERG DR TO SAUGET IN PKWY 0.1 MI W OF MOUSETTE SAUGET) UTILITY ADJUSTMENT	USINESS BLVD TO MOUSETTE SAUGET CURTIS IDUSTRIAL	01-30-2023	145,234
			·····	MISCELLANE	OUS IMPROVE	MENTS
SIMMONS RD O'FALLON 8-10742-0000		ST. CLAIR	AT OGLES CREEK 0.4 MI N OF O'FALLON BRIDGE REPLACEMENT STRUCTURES = 1	KYLE RD IN	03-29-2023	1,032,980
				RECONSTRU	CTION - BRIDG	ES
SIMMONS RD O'FALLON 8-10742-0010		ST. CLAIR	AT OGLES CREEK 0.4 MI N OF O'FALLON BRIDGE REPLACEMENT	KYLE RD IN	03-29-2023	73,960
				RECONSTRU	CTION - BRIDG	ES
STATE ST ALTON 8-10752-0000	(ADD)	MADISON	0.1 MI S OF ROZIER ST TO LOO STANDARD OVERLAY MILES = 0.50	GAN ST	12-19-2022	672,894
				REHABILITAT	ION - PAVEMEN	ITS
STATE ST ALTON 8-10752-0003	(ADD)	MADISON	0.1 MI S OF ROZIER ST TO LOO CONSTRUCTION ENGINEERIN		02-02-2023	68,000
8-10752-0003				REHABILITAT	ION - PAVEMEN	ITS
SULLIVAN DR SWANSEA FAIRVIEW HEIGHTS BELLEVILLE 8 10806 0000		ST. CLAIR	S OF FRANK SCOTT PKWY TO DR STANDARD OVERLAY MILES = 0.99	HUNTWOOD	07-14-2023	1,263,097
8-10806-0000				REHABILITAT	ION - PAVEMEN	ITS

Route / City	County	Description	TAMP Category	Award Date	Award Cost
UNIVERSITY DR EDWARDSVILLE 8-10731-0000	MADISON	ILL 157 TO E OF DEVON CT IN EDWARDSVILLE STANDARD OVERLAY MILES = 0.27		07-26-2023	842,773
			REHABILITA	FION - PAVEMEN	TS

**DISTRICT 9** 

EXHIBIT B

TAMP Award Award Description Route / City County Category Date Cost U.S. Routes US 45 (ADD) SALINE US 45: ILL 142 TO 0.1 MI E OF ILL 142; ILL 142: 09-27-2022 26,500 ILL 142 LOCUST ST TO US 45 CONSTRUCTION ENGINEERING ELDORADO 0-00913-9003 MISCELLANEOUS IMPROVEMENTS Illinois Routes ILL 148 (ADD) WILLIAMSON ADAMS ST TO WALNUT ST 06-06-2023 1,414,632 PARK AVE STREETSCAPING/BEAUT HERRIN 0-00913-9006 MISCELLANEOUS IMPROVEMENTS ILL 148 (ADD) WILLIAMSON ADAMS ST TO WALNUT ST 06-06-2023 158,517 PARK AVE LIGHTING HERRIN 0-00913-9007 MISCELLANEOUS IMPROVEMENTS **Other Roads & Streets** 3RD ST (ADD) HAMILTON AT EVANSVILLE WESTERN RAILWAY 72,796 05-22-2023 **RR CROSSING IMPROVEMENT** MAIN ST DAHLGREN 0-01193-9009 MISCELLANEOUS IMPROVEMENTS 5TH ST (ADD) WHITE AT EVANSVILLE WESTERN RAILWAY 10-24-2022 818,499 **RR CROSSING IMPROVEMENT** THIRD ST FIRST ST CARMI 0-01193-9007 MISCELLANEOUS IMPROVEMENTS **BIRCH ST** AT EVANSVILLE WESTERN RAILWAY (ADD) JEFFERSON 03-31-2023 248,015 **RR PROTECTION IMPROVEMENT BELLE RIVE** 0-01193-9008 MISCELLANEOUS IMPROVEMENTS MASSAC TEAGUE HILL RD TO BENTON RD CH 1 09-09-2022 887,854 NEW COLUMBIA RD STANDARD OVERLAY 9-10614-0000 MILES = 3 68 **REHABILITATION - PAVEMENTS** 

EXHIBIT B

#### TAMP Award Award Route / City County Description Category Date Cost JEFFERSON CO LINE TO EWING RD 04-03-2023 CH 2 FRANKLIN 967,116 LOG CABIN RD STANDARD OVERLAY 9-10649-0000 MILES = 2 57 **REHABILITATION - PAVEMENTS** SEXTON CREEK TO ILL 127 CH 4 (ADD) ALEXANDER 04-11-2023 411,613 **GRAPEVINE TRAIL** DESIGNED OVERLAY TAMMS 0-01745-9004 **REHABILITATION - PAVEMENTS** CH 4 ALEXANDER SEXTON CREEK TO ILL 127 04-11-2023 1,646,454 **GRAPEVINE TRAIL** DESIGNED OVERLAY TAMMS MILES = 7 60 9-10667-0000 **REHABILITATION - PAVEMENTS** CH 4 ALEXANDER SEXTON CREEK TO ILL 127 05-12-2023 71.000 GRAPEVINE TRAIL CONSTRUCTION ENGINEERING TAMMS 9-10667-0003 **REHABILITATION - PAVEMENTS** CH 5 CH 4 TO ECL OF JOPPA (ADD) MASSAC 12-19-2022 128.165 JOPPA ST STANDARD OVERLAY PORTLAND RD JOPPA 0-01745-9002 **REHABILITATION - PAVEMENTS** CH 4 TO ECL OF JOPPA CH 5 (ADD) MASSAC 12-19-2022 512,661 JOPPA ST STANDARD OVERLAY PORTLAND RD MILES = 1 99 JOPPA 9-10691-0000 **REHABILITATION - PAVEMENTS** WHITE 1300 N RD TO 1100 N RD 03-29-2023 1,007,415 CH 7 **FPWORTH RD** STANDARD OVERLAY 9-10640-0000 MILES = 2 01 **REHABILITATION - PAVEMENTS** 1300 N RD TO 1100 N RD CH 7 WHITE 03-29-2023 119.992 EPWORTH RD STANDARD OVERLAY 9-10640-0010 MILES = 0.01 **REHABILITATION - PAVEMENTS**

# ILLINOIS HIGHWAY PROGRAM ACCOMPLISHMENTS FY 2023 REBUILD ILLINOIS PROGRAM - LOCAL PROJECTS

Route / City	County	Description	TAMP Category	Award Date	Award Cost
CH 7 EPWORTH RD 9-10640-0003	WHITE	1300 N RD TO 1100 N RD CONSTRUCTION ENGINEERING	ì	05-30-2023	12,000
			REHABILITA	TION - PAVEMEN	NTS
CH 7 (C/O) SHAWNEE COLLEGE RD 9-10595-0002	PULASKI	AT UNNAMED CREEK 2 MI SE O P.E. (PHASE II) P.E. (PHASE I)	F ULLIN	02-22-2023	26,720
			MISCELLAN	EOUS IMPROVE	MENTS
CH 9 (ADD CAMBRIA RD 0-00107-9004	) WILLIAMSON	AT CARDINAL RD/GRAND AVE P.E. (PHASE I) P.E. (PHASE II)		05-11-2023	128,700
			MISCELLAN	EOUS IMPROVE	MENTS
CH 9 (ADD CAMBRIA RD 0-00107-9010	) WILLIAMSON	AT CARDINAL RD/GRAND AVE LAND ACQUISITION		05-11-2023	27,000
			MISCELLAN	EOUS IMPROVE	MENTS
CH 12 (ADD GIANT CITY RD 0-00107-9002	) JACKSON	AT E PLEASANT HILL RD SAFETY IMPROVEMENTS		07-18-2023	733,609
			MISCELLAN	EOUS IMPROVE	MENTS
CH 16 TULLER RD 9-10632-0000	SALINE	AT DRAINAGE DITCH 1.6 MI S O MILLS BRIDGE (NEW) STRUCTURES = 1	F CARRIER	06-06-2023	317,900
			INITIAL CON	STRUCTION - B	RIDGES
COLLEGE RD ELDORADO 9-10642-0000	SALINE	ILL 142 TO ILL 13 STANDARD OVERLAY MILES = 4.49		07-24-2023	1,063,122
			REHABILITA	TION - PAVEMEN	NTS
CORAL LN (ADD 0-01193-9006	) JEFFERSON	AT EVANSVILLE WESTERN RAIL RR CROSSING IMPROVEMENT		09-16-2022	278,572
			MISCELLAN	EOUS IMPROVE	MENTS
CRAB ORCHARD GREENADD MARION 0-00913-9002	) WILLIAMSON	MARION UNIT 2 HIGH SCHOOL <sup>-</sup> P.E. (PHASE I) P.E. (PHASE II)	TO ILL 148	02-07-2023	460,000
		· · · · ·	MISCELLAN	EOUS IMPROVE	MENTS

# ILLINOIS HIGHWAY PROGRAM ACCOMPLISHMENTS FY 2023 REBUILD ILLINOIS PROGRAM - LOCAL PROJECTS

Route / City		County	Description	TAMP Category	Award Date	Award Cost
CRAB ORCHARD GRE MARION 0-00913-9009	EEN(ADD)	WILLIAMSON	MARION UNIT 2 HIGH SCHOOL T BIKEWAY	TO ILL 148	07-12-2023	3,086,491
0-00913-9009				MISCELLANE	OUS IMPROVE	MENTS
CRENSHAW RD 0-00107-9005	(ADD)	WILLIAMSON	AT SKYLINE RD P.E. (PHASE I) P.E. (PHASE II)		04-27-2023	149,400
				MISCELLANE	OUS IMPROVE	MENTS
CRENSHAW RD 0-00107-9009	(ADD)	WILLIAMSON	AT SKYLINE RD LAND ACQUISITION		04-27-2023	180,000
				MISCELLANE	OUS IMPROVE	MENTS
DIX IRVINGTON RD 0-00107-9003	(ADD)	JEFFERSON	US 51 RAMPS (NB) TO RICHVIE COPPLE LN TO 0.5 MI E OF COF SAFETY IMPROVEMENTS		12-19-2022	1,603,905
				MISCELLANE	OUS IMPROVE	MENTS
DIX IRVINGTON RD 0-01745-9003	(ADD)	JEFFERSON	US 51 RAMPS (NB) TO BOYD RE STANDARD OVERLAY	)	12-19-2022	390,100
				REHABILITAT	ION - PAVEMEN	NTS
DIX IRVINGTON RD 9-10574-0000	(C/O)	JEFFERSON	US 51 RAMPS (NB) TO BOYD RE STANDARD OVERLAY MILES = 7.17	)	12-19-2022	2,114,922
				REHABILITAT	ION - PAVEMEN	NTS
DIX IRVINGTON RD 9-10574-0003	(C/O)	JEFFERSON	US 51 RAMPS (NB) TO BOYD RE CONSTRUCTION ENGINEERING	i	02-06-2023	40,000
				REHABILITAT	ION - PAVEMEN	NTS
E HERRIN ST N 3RD ST HERRIN		WILLIAMSON	E HERRIN ST: ILL 148 TO N 3RD N OF E BOND ST TO E HERRIN S STANDARD OVERLAY	,	: 07-11-2023	673,149
9-10597-0000			MILES = 1.13	REHABILITAT	ION - PAVEMEN	NTS
ELKVILLE RD ELKVILLE		JACKSON	HAULAGE RD TO US 51 STANDARD OVERLAY		09-12-2022	697,697
9-10630-0000			MILES = 2.63	REHABILITAT	ION - PAVEMEN	NTS

# ILLINOIS HIGHWAY PROGRAM ACCOMPLISHMENTS FY 2023 REBUILD ILLINOIS PROGRAM - LOCAL PROJECTS

Route / City		County	Description	TAMP Category	Award Date	Award Cost
ELKVILLE RD ELKVILLE 9-10630-0003		JACKSON	HAULAGE RD TO US 51 CONSTRUCTION ENGINEERING	i	10-07-2022	12,000
				REHABILITATIO	ON - PAVEMEN	ITS
ILL 13 BIKE TRAIL SALUKI GREENWAY CARBONDALE	(ADD)	JACKSON	WOOD RD TO NEW ERA RD/MUF RD P.E. (PHASE I)	RPHYSBORO	02-02-2023	300,000
0-00913-9005			P.E. (PHASE IÍ)	MISCELLANEC	OUS IMPROVE	MENTS
MAIN BELLE RIVE 0-01193-9005	(ADD)	JEFFERSON	AT EVANSVILLE WESTERN RAIL RR CROSSING IMPROVEMENT	WAY	09-16-2022	184,936
0-01193-9003				MISCELLANEC	OUS IMPROVE	MENTS
N 7TH ST MURPHYSBORO 9-10307-0034	(ADD)	JACKSON	0.4 MI S OF INDUSTRIAL PARK F AVE LAND ACQUISITION	RD TO ILLINOIS	02-28-2023	32,280
				REHABILITATIO	ON - PAVEMEN	ITS
NEW COLUMBIA RD UNIONVILLE RD 0-00107-9008	(ADD)	MASSAC	NEW COLUMBIA RD AT 7.6 MI NE AND UNIONVILLE RD AT 3.2 MI E BROOKPORT GUARDRAIL		07-11-2023	122,345
			GUANDINAL	MISCELLANEC	US IMPROVE	MENTS
NEW ERA RD CARBONDALE 9-10607-0003	(C/O)	JACKSON	RELOCATED AIRPORT RD TO S CONSTRUCTION ENGINEERING		10-13-2022	74,000
				RECONSTRUC	TION - PAVEM	IENTS
PARK AVE HERRIN 0-00913-9001	(ADD)	WILLIAMSON	ADAMS ST TO WALNUT ST P.E. (PHASE II)		03-09-2023	100,000
0-00313-3001				MISCELLANEC	US IMPROVE	MENTS
PARK ROAD - BURNIN 0-00842-9001	(ADD)	JACKSON	IDNR PARK ROAD - BURNING ST CHIP SEAL-A3 MILES = 7.70	TAR NO 5	06-06-2023	1,851,558
					US IMPROVE	MENTS

EXHIBIT B

Route / City		County	Description	TAMP Category	Award Date	Award Cost
PENTECOST RD OLD BAINBRIDGE TRAIL W MAIN ST/ OLD ROUTE 13 MARION 9-10627-0002	(C/O)	WILLIAMSON	PENTECOST RD: S OF W DEYO OLD ROUTE 13; OLD BAINBRID( W DEYOUNG ST TO OLD ROUTE ST / OLD ROUTE 13: N PLAINS A BOSWELL RD P.E. (PHASE II)	GE TRAIL: S OF E 13; W MAIN	03-24-2023	32,000
				REHABILITATI	ION - PAVEMEI	NTS
PITTSBURG RD PITTSBURG 0-00107-9001	(ADD)	WILLIAMSON	CORINTH RD TO ILL 13 SAFETY IMPROVEMENTS		10-26-2022	1,358,315
				MISCELLANE	OUS IMPROVE	MENTS
PITTSBURG RD PITTSBURG 9-10673-0000		WILLIAMSON	CORINTH RD TO ILL 13 STANDARD OVERLAY MILES = 6.28		10-26-2022	1,249,959
				REHABILITATI	ION - PAVEMEI	NTS
PITTSBURG RD PITTSBURG 9-10673-0010		WILLIAMSON	CORINTH RD TO ILL 13 STANDARD OVERLAY MILES = 0.01		10-26-2022	136,091
				REHABILITATI	ION - PAVEMEI	NTS
PITTSBURG RD PITTSBURG 9-10673-0003		WILLIAMSON	CORINTH RD TO ILL 13 CONSTRUCTION ENGINEERING	3	01-09-2023	32,000
				REHABILITATI	ION - PAVEMEI	NTS
PYATT-CUTLER RD 0-00107-9006	(ADD)	PERRY	UNION SCHOOL RD TO ILL 13/12 STANDARD OVERLAY MILES = 6.75	27	06-02-2023	971,663
				REHABILITATI	ION - PAVEMEI	NTS
PYATT-CUTLER RD 9-10450-0000		PERRY	UNION SCHOOL RD TO ILL 13/12 STANDARD OVERLAY MILES = 6.75	27	06-02-2023	1,019,713
				REHABILITATI	ION - PAVEMEI	NTS
PYATT-CUTLER RD 9-10450-0010		PERRY	UNION SCHOOL RD TO ILL 13/12 STANDARD OVERLAY MILES = 0.01	27	06-02-2023	98,000
				REHABILITATI	ION - PAVEMEI	NTS
PYATT-CUTLER RD 9-10456-0003	(C/O)	PERRY	ILL 4 TO UNION SCHOOL RD CONSTRUCTION ENGINEERING		10-04-2022	8,000
				REHABILITATI	ION - PAVEMEI	NTS

EXHIBIT B

Route / City	(	County	Description	TAMP Category	Award Date	Award Cost
RIDGWAY / NEW HAVEN RD RIDGWAY 9-10669-0000	(	GALLATIN	MURPHY ST IN RIDGWAY TO SH / NEW HAVEN RD STANDARD OVERLAY MILES = 3.70	AWNEETOWN	07-25-2022	775,030
				REHABILITATI	ON - PAVEMEN	ITS
RIDGWAY / NEW HAVEN RD RIDGWAY 9-10669-0003	(	GALLATIN	MURPHY ST IN RIDGWAY TO SH / NEW HAVEN RD CONSTRUCTION ENGINEERING		08-17-2022	16,000
				REHABILITATI	ON - PAVEMEN	ITS
S ACCESS RD (C HERRIN 9-10150-0011	C/O) \	WILLIAMSON	GRAND AVE TO 0.5 MI S IN HER P.E. (PHASE II)	RIN	10-26-2022	100,000
				RECONSTRUC	CTION - PAVEN	IENTS
S DAHLGREN RD 9-10625-0000	ł	HAMILTON	1900 N RD TO ILL 14 STANDARD OVERLAY MILES = 7.21		07-12-2023	1,432,052
			WILLO - 7.21	REHABILITATI	ON - PAVEMEN	ITS
THOMPSONVILLE RD (A 0-01745-9001	ADD) N	WILLIAMSON	LOCUST GROVE RD TO CORIN STANDARD OVERLAY	TH RD	07-22-2022	197,038
				REHABILITATI	ON - PAVEMEN	ITS
THOMPSONVILLE RD 9-10652-0000	١	WILLIAMSON	LOCUST GROVE RD TO CORIN STANDARD OVERLAY MILES = 2.15	TH RD	07-22-2022	788,151
				REHABILITATI	ON - PAVEMEN	ITS
THOMPSONVILLE RD 9-10652-0003	١	WILLIAMSON	LOCUST GROVE RD TO CORIN CONSTRUCTION ENGINEERING		08-19-2022	24,000
				REHABILITATI	ON - PAVEMEN	ITS
TUNNEL HILL RD 9-10534-0000		JOHNSON	ILL 37 TO PARRISH RIDGE RD STANDARD OVERLAY MILES = 2.86		07-25-2022	1,088,968
				REHABILITATI	ON - PAVEMEN	ITS
TUNNEL HILL RD 9-10534-0010		JOHNSON	ILL 37 TO PARRISH RIDGE RD STANDARD OVERLAY MILES = 0.01		07-25-2022	93,718
				REHABILITATI	ON - PAVEMEN	ITS

# ILLINOIS HIGHWAY PROGRAM ACCOMPLISHMENTS FY 2023 REBUILD ILLINOIS PROGRAM - LOCAL PROJECTS

Route / City	County	Description	TAMP Category	Award Date	Award Cost
VARIOUS 0-00842-9002	(ADD) FRANKLIN	WAYNE FITZGERRELL STATE P LAKE PAVING MILES = 4.77		07-11-2023 OUS IMPROVE	1,974,520 MENTS
WASTENA ST BENTON 9-10559-0000	(C/O) FRANKLIN	ILL 37 TO S MCLEANSBORO ST DESIGNED OVERLAY WIDENING EXISTING PAVEMEN MILES = 0.55	IT	12-19-2022 ION - PAVEMEN	1,598,362 NTS
WASTENA ST BENTON 9-10559-0003	(C/O) FRANKLIN	ILL 37 TO S MCLEANSBORO ST CONSTRUCTION ENGINEERING	G	02-06-2023 ION - PAVEME!	120,000 NTS

PART III:

SUMMARY OF LOCAL BENEFITS

FROM STATE ASSISTANCE

# SUMMARY OF LOCAL BENEFITS FROM STATE ASSISTANCE

This section presents a review of the programs that provide local units of government with assistance in financing their road and street improvement programs.

Two categories of state assistance are covered: Direct State Assistance and Special State Assistance programs.

The categories of assistance are briefly described with an accounting of the allocation of funds to the local units, as prescribed by the enacting legislation for each program. Additional distribution information is available on the <u>MFT Yearly Distribution</u> webpage.

#### **Direct State Assistance**

The Local Motor Fuel Tax (MFT) allotments are distributed to local governments based on the formula prescribed in MFT Law (35 ILCS 505) and fluctuate based on the revenue collected from the Motor Fuel Tax. The Local MFT allotments increased from FY 2022 to FY 2023. In FY 2022 the allocation was \$912.5 million and in FY 2023 the allocation was \$940.3 million.

#### **Special State Assistance Programs**

**Township Bridge** – In accordance with the Illinois Highway Code (605 ILCS 5/6-901), in FY 2023, \$15 million was allocated for townships/road districts to construct bridges.

The following three programs provide additional funding to local governments through the passage of Illinois FIRST in FY 1999, Public Act 91-20.

**Consolidated County Assistance** -- Every county, excluding Cook County, shared in \$36.6 million of additional state assistance under this program in FY 2023. The funding is treated as supplemental MFT allotments and can be used by counties for any permissible MFT use.

**Needy Townships** – This program provides assistance to townships/road districts that do not generate enough revenue locally to maintain their roadways. The funding is treated as supplement MFT allotments and can be used by townships for any permissible MFT use. In FY 2023, 770 township/road district units shared \$16.8 million in additional state assistance from this program.

**High Growth Cities** – This program supports municipalities who have experienced above-normal population growth. In FY 2023, 152 cities received a share of the \$6.7 million distribution of additional state assistance provided by this program. The funding is treated as supplemental MFT allotments and can be used by municipalities for any permissible MFT use.

# Township Bridge Program Allotments for Fiscal Year 2023

County	Allotment
Adams	\$247,202
Alexander	\$53,058
Bond	\$110,624
Boone	\$82,086
Brown	\$78,840
Bureau	\$232,781
Calhoun	\$55,109
Carroll	\$107,221
Cass	\$81,317
Champaign	\$325,526
Christian	\$232,680
Clark	\$160,871
Clay	\$145,215
Clinton	\$126,768
Coles	\$157,502
Cook	\$72,440
Crawford	\$136,984
Cumberland	\$126,844
DeKalb	\$166,086
DeWitt	\$120,502
Douglas	\$133,248
DuPage	\$87,687
Edgar	\$191,724
Edwards	\$61,270
Effingham	\$151,458
Fayette	\$231,374
Ford	\$152,453
Franklin	\$124,977
Fulton	\$190,296
Gallatin	\$72,462
Greene	\$129,269
Grundy	\$108,250
Hamilton	\$145,086
Hancock	\$235,050
Hardin	\$35,467
Henderson	\$90,025
Henry	\$219,347
Iroquois	\$351,574
Jackson	\$119,868
Jasper	\$161,976
Jefferson	\$189,479
Jersey	\$80,139
Jo Daviess	\$151,234
Johnson	\$73,923

County	Allotment
Kane	\$114,297
Kankakee	\$184,526
Kendall	\$184,520
	\$183,174
Knox	
Lake	\$100,594
LaSalle	\$301,148
Lawrence	\$109,109
Lee	\$192,273
Livingston	\$339,734
Logan	\$170,111
Macon	\$162,565
Macoupin	\$222,196
Madison	\$164,673
Marion	\$169,979
Marshall	\$95,238
Mason	\$137,392
Massac	\$64,472
McDonough	\$174,012
McHenry	\$163,355
McLean	\$321,367
Menard	\$84,644
Mercer	\$153,331
Monroe	\$90,386
Montgomery	\$204,147
Morgan	\$154,326
Moultrie	\$106,879
Ogle	\$196,387
Peoria	\$144,725
Perry	\$97,177
Piatt	\$139,719
Pike	\$216,880
Роре	\$63,773
Pulaski	\$49,291
Putnam	\$42,019
Randolph	\$117,085
Richland	\$124,314
Rock Island	\$78,593
Saline	\$97,660
Sangamon	\$220,971
Schuyler	\$122,462
Scott	\$122,402
Shelby	\$258,438
St. Clair	\$128,918
Stark	\$75,408

# Township Bridge Program Allotments for Fiscal Year 2023

Allotment
\$169,634
\$167,657
\$79,455
\$263,509
\$56,583
\$159,441
\$135,199
\$245,160
\$162,200
\$178,923
\$204,935
\$112,195
\$140,080
\$144,849

\$15,000,000

#### FY 2023 CONSOLIDATED COUNTY

COUNTY	AMOUNT OF ASSISTANCE
Adams	361,990
Alexander	150,673
Bond	186,974
Boone	303,657
Brown	161,297
Bureau	260,115
Calhoun	151,706
Carroll	199,962
Cass	179,974
Champaign	640,789
Christian	249,722
Clark	195,409
Clay	184,924
Clinton	267,535
Coles	273,559
Crawford	200,012
Cumberland	170,368
DeKalb	436,668
DeWitt	192,416
Douglas	203,255
DuPage	2,996,395
Edgar	193,779
Edwards	163,790
Effingham	290,624
Fayette	204,163
Ford	186,935
Franklin	253,091
Fulton	242,779
Gallatin	154,682
Greene	181,897
Grundy	330,872
Hamilton	162,737
Hancock	203,295
Hardin	144,372
Henderson	160,916
Henry	310,538
Iroquois	247,960
Jackson	277,278
Jasper	174,279

#### FY 2023 CONSOLIDATED COUNTY

COUNTY         ASSISTANCE           Jefferson         245,476           Jersey         210,616           Jo Daviess         219,775           Johnson         171,811           Kane         1,604,268           Kankakee         465,875           Kendall         515,913           Knox         281,691           Lake         2,098,167           LaSalle         494,763           Lawrence         180,139           Lee         247,276           Livingston         265,587           Logan         221,257           Macon         452,237           Macon         902,748           Marion         251,255           Marshall         180,440           Mason         185,116           Massac         174,517           McDonough         210,066           McHenry         1,108,818           McLean         642,774           Menard         178,543           Mercer         195,807           Monroe         265,689           Montgomery         230,505           Morgan         246,596           Moultrie         1	FY 2023 CONSOLIDAT	AMOUNT OF																																																																																																															
Jersey         210,616           Jo Daviess         219,775           Johnson         171,811           Kane         1,604,268           Kankakee         465,875           Kendall         515,913           Knox         281,691           Lake         2,098,167           LaSalle         494,763           Lawrence         180,139           Lee         247,276           Livingston         265,587           Logan         221,257           Macon         452,237           Macoupin         305,483           Madison         902,748           Marion         251,255           Marshall         180,440           Masson         185,116           Massac         174,517           McDonough         210,066           McHenry         1,108,818           McLean         642,774           Menard         178,543           Mercer         195,807           Monroe         265,689           Montgomery         230,505           Morgan         246,596           Moultrie         186,007           Ogle         315,	COUNTY																																																																																																																
Jo Daviess         219,775           Johnson         171,811           Kane         1,604,268           Kankakee         465,875           Kendall         515,913           Knox         281,691           Lake         2,098,167           LaSalle         494,763           Lawrence         180,139           Lee         247,276           Livingston         265,587           Logan         221,257           Macon         452,237           Macoupin         305,483           Matison         902,748           Marion         251,255           Marshall         180,440           Mason         185,116           Massac         174,517           McDonough         210,066           McHenry         1,108,818           McLean         642,774           Menard         178,543           Morcer         195,807           Monroe         265,689           Montgomery         230,505           Morgan         246,596           Moultrie         186,007           Ogle         315,279           Peoria         665,2	Jefferson	245,476																																																																																																															
Johnson         171,811           Kane         1,604,268           Kankakee         465,875           Kendall         515,913           Knox         281,691           Lake         2,098,167           LaSalle         494,763           Lawrence         180,139           Lee         247,276           Livingston         265,587           Logan         221,257           Macon         452,237           Macon         902,748           Marion         251,255           Marshall         180,440           Mason         185,116           Massac         174,517           McDonough         210,066           McHenry         1,108,818           McLean         642,774           Menard         178,543           Mortgomery         230,505           Morgan         246,596           Moultrie         186,007           Ogle         315,279           Peoria         665,263           Perry         194,089           Piatt         195,780           Pike         196,478 <tr t=""> Pope         144,804      <t< td=""><td>Jersey</td><td>210,616</td></t<></tr> <tr><td>Kane         1,604,268           Kankakee         465,875           Kendall         515,913           Knox         281,691           Lake         2,098,167           LaSalle         494,763           Lawrence         180,139           Lee         247,276           Livingston         265,587           Logan         221,257           Macon         452,237           Macon         452,237           Macoupin         305,483           Madison         902,748           Marion         251,255           Marshall         180,440           Massac         174,517           McDonough         210,066           McHenry         1,108,818           McLean         642,774           Menard         178,543           Mercer         195,807           Monroe         265,689           Montgomery         230,505           Morgan         246,596           Moultrie         186,007           Ogle         315,279           Peoria         665,263           Perry         194,089           Piatt         195,780</td><td>Jo Daviess</td><td>219,775</td></tr> <tr><td>Kankakee         465,875           Kendall         515,913           Knox         281,691           Lake         2,098,167           LaSalle         494,763           Lawrence         180,139           Lee         247,276           Livingston         265,587           Logan         221,257           Macon         452,237           Macon         902,748           Marion         200,748           Marion         251,255           Marshall         180,440           Mason         185,116           Massac         174,517           McDonough         210,066           McHenry         1,108,818           McLean         642,774           Menard         178,543           Mercer         195,807           Montgomery         230,505           Morgan         246,596           Moultrie         186,007           Ogle         315,279           Peoria         665,263           Perry         194,089           Piatt         195,780           Pike         196,478      <tr td="">         196,478</tr></td><td>Johnson</td><td>171,811</td></tr> <tr><td>Kendall         515,913           Knox         281,691           Lake         2,098,167           LaSalle         494,763           Lawrence         180,139           Lee         247,276           Livingston         265,587           Logan         221,257           Macon         452,237           Macon         452,237           Macoupin         305,483           Madison         902,748           Marion         251,255           Marshall         180,440           Mason         185,116           Massac         174,517           McDonough         210,066           McHenry         1,108,818           McLean         642,774           Menard         178,543           Mercer         195,807           Montgomery         230,505           Morgan         246,596           Moultrie         186,007           Ogle         315,279           Peoria         665,263           Perry         194,089           Piatt         195,780           Pike         196,478           Pope         144,804     <!--</td--><td>Kane</td><td>1,604,268</td></td></tr> <tr><td>Knox         281,691           Lake         2,098,167           LaSalle         494,763           Lawrence         180,139           Lee         247,276           Livingston         265,587           Logan         221,257           Macoupin         305,483           Madison         902,748           Marion         251,255           Marshall         180,440           Mason         185,116           Massac         174,517           McDonough         210,066           McHenry         1,108,818           McLean         642,774           Menard         178,543           Morcer         195,807           Monroe         265,689           Montgomery         230,505           Morgan         246,596           Moultrie         186,007           Ogle         315,279           Peoria         665,263           Perry         194,089           Piatt         195,780           Pike         196,478           Pope         144,804           Pulaski         151,316  </td><td>Kankakee</td><td>465,875</td></tr> <tr><td>Lake         2,098,167           LaSalle         494,763           Lawrence         180,139           Lee         247,276           Livingston         265,587           Logan         221,257           Macon         452,237           Macoupin         305,483           Marion         251,255           Marshall         180,440           Mason         185,116           Massac         174,517           McDonough         210,066           McHenry         1,108,818           McLean         642,774           Menard         178,543           Mercer         195,807           Montgomery         230,505           Morgan         246,596           Moultrie         186,007           Ogle         315,279           Peoria         665,263           Perry         194,089           Piatt         195,780           Pike         196,478           Pope         144,804           Pulaski         151,316</td><td>Kendall</td><td>515,913</td></tr> <tr><td>LaSalle         494,763           Lawrence         180,139           Lee         247,276           Livingston         265,587           Logan         221,257           Macon         452,237           Macoupin         305,483           Madison         902,748           Marion         251,255           Marshall         180,440           Mason         185,116           Massac         174,517           McDonough         210,066           McHenry         1,108,818           McLean         642,774           Menard         178,543           Mercer         195,807           Monroe         265,689           Montgomery         230,505           Morgan         246,596           Moultrie         186,007           Ogle         315,279           Peoria         665,263           Perry         194,089           Piatt         195,780           Pike         196,478           Pope         144,804           Pulaski         151,316</td><td>Knox</td><td>281,691</td></tr> <tr><td>Lawrence         180,139           Lee         247,276           Livingston         265,587           Logan         221,257           Macon         452,237           Macoupin         305,483           Matison         902,748           Marion         251,255           Marshall         180,440           Mason         185,116           Massac         174,517           McDonough         210,066           McHenry         1,108,818           McLean         642,774           Menard         178,543           Mercer         195,807           Monroe         265,689           Montgomery         230,505           Morgan         246,596           Moultrie         186,007           Ogle         315,279           Peoria         665,263           Perry         194,089           Piatt         195,780           Pike         196,478           Pope         144,804           Pulaski         151,316</td><td>Lake</td><td>2,098,167</td></tr> <tr><td>Lee         247,276           Livingston         265,587           Logan         221,257           Macon         452,237           Macoupin         305,483           Madison         902,748           Marion         251,255           Marshall         180,440           Mason         185,116           Massac         174,517           McDonough         210,066           McHenry         1,108,818           McLean         642,774           Menard         178,543           Mercer         195,807           Monroe         265,689           Montgomery         230,505           Morgan         246,596           Moultrie         186,007           Ogle         315,279           Peoria         665,263           Perry         194,089           Piatt         195,780           Pike         196,478           Pope         144,804           Pulaski         151,316</td><td>LaSalle</td><td>494,763</td></tr> <tr><td>Livingston         265,587           Logan         221,257           Macon         452,237           Macoupin         305,483           Madison         902,748           Marion         251,255           Marshall         180,440           Mason         185,116           Massac         174,517           McDonough         210,066           McHenry         1,108,818           McLean         642,774           Menard         178,543           Mercer         195,807           Monroe         265,689           Montgomery         230,505           Morgan         246,596           Moultrie         186,007           Ogle         315,279           Peoria         665,263           Perry         194,089           Piatt         195,780           Pike         196,478           Pope         144,804           Pulaski         151,316</td><td>Lawrence</td><td>180,139</td></tr> <tr><td>Logan         221,257           Macon         452,237           Macoupin         305,483           Madison         902,748           Marion         251,255           Marshall         180,440           Mason         185,116           Massac         174,517           McDonough         210,066           McHenry         1,108,818           McLean         642,774           Menard         178,543           Mercer         195,807           Monroe         265,689           Montgomery         230,505           Morgan         246,596           Moultrie         186,007           Ogle         315,279           Peoria         665,263           Perry         194,089           Piatt         195,780           Pike         196,478           Pope         144,804           Pulaski         151,316           Putnam         156,881</td><td>Lee</td><td>247,276</td></tr> <tr><td>Macon         452,237           Macoupin         305,483           Madison         902,748           Marion         251,255           Marshall         180,440           Mason         185,116           Massac         174,517           McDonough         210,066           McHenry         1,108,818           McLean         642,774           Menard         178,543           Mercer         195,807           Monroe         265,689           Montgomery         230,505           Morgan         246,596           Moultrie         186,007           Ogle         315,279           Peoria         665,263           Perry         194,089           Piatt         195,780           Pike         196,478           Pope         144,804           Pulaski         151,316           Putnam         156,881</td><td>Livingston</td><td>265,587</td></tr> <tr><td>Macoupin         305,483           Madison         902,748           Marion         251,255           Marshall         180,440           Mason         185,116           Massac         174,517           McDonough         210,066           McHenry         1,108,818           McLean         642,774           Menard         178,543           Mercer         195,807           Monroe         265,689           Montgomery         230,505           Morgan         246,596           Moultrie         186,007           Ogle         315,279           Peoria         665,263           Perry         194,089           Piatt         195,780           Pike         196,478           Pope         144,804           Pulaski         151,316           Putnam         156,881</td><td>Logan</td><td>221,257</td></tr> <tr><td>Madison         902,748           Marion         251,255           Marshall         180,440           Mason         185,116           Massac         174,517           McDonough         210,066           McHenry         1,108,818           McLean         642,774           Menard         178,543           Mercer         195,807           Monroe         265,689           Montgomery         230,505           Morgan         246,596           Moultrie         186,007           Ogle         315,279           Peoria         665,263           Perry         194,089           Piatt         195,780           Pike         196,478           Pope         144,804           Pulaski         151,316           Putnam         156,881</td><td>Macon</td><td>452,237</td></tr> <tr><td>Marion         251,255           Marshall         180,440           Mason         185,116           Mason         185,116           Massac         174,517           McDonough         210,066           McHenry         1,108,818           McLean         642,774           Menard         178,543           Mercer         195,807           Monroe         265,689           Montgomery         230,505           Morgan         246,596           Moultrie         186,007           Ogle         315,279           Peoria         665,263           Perry         194,089           Piatt         195,780           Pike         196,478           Pope         144,804           Pulaski         151,316           Putnam         156,881</td><td>Macoupin</td><td>305,483</td></tr> <tr><td>Marshall         180,440           Mason         185,116           Massac         174,517           McDonough         210,066           McHenry         1,108,818           McLean         642,774           Menard         178,543           Mercer         195,807           Monroe         265,689           Montgomery         230,505           Morgan         246,596           Moultrie         186,007           Ogle         315,279           Peoria         665,263           Perry         194,089           Piatt         196,478           Pope         144,804           Pulaski         151,316           Putnam         156,881</td><td>Madison</td><td>902,748</td></tr> <tr><td>Mason         185,116           Massac         174,517           McDonough         210,066           McHenry         1,108,818           McLean         642,774           Menard         178,543           Mercer         195,807           Monroe         265,689           Montgomery         230,505           Morgan         246,596           Moultrie         186,007           Ogle         315,279           Peoria         665,263           Perry         194,089           Piatt         195,780           Pike         196,478           Pope         144,804           Pulaski         151,316           Putnam         156,881</td><td>Marion</td><td>251,255</td></tr> <tr><td>Massac         174,517           McDonough         210,066           McHenry         1,108,818           McLean         642,774           Menard         178,543           Mercer         195,807           Monroe         265,689           Montgomery         230,505           Morgan         246,596           Moultrie         186,007           Ogle         315,279           Peoria         665,263           Perry         194,089           Piatt         195,780           Pike         196,478           Pope         144,804           Pulaski         151,316           Putnam         156,881</td><td>Marshall</td><td>180,440</td></tr> <tr><td>McDonough         210,066           McHenry         1,108,818           McLean         642,774           Menard         178,543           Mercer         195,807           Monroe         265,689           Montgomery         230,505           Morgan         246,596           Moultrie         186,007           Ogle         315,279           Peoria         665,263           Perry         194,089           Piatt         196,478           Pope         144,804           Pulaski         151,316           Putnam         156,881</td><td>Mason</td><td>185,116</td></tr> <tr><td>McHenry         1,108,818           McLean         642,774           Menard         178,543           Mercer         195,807           Monroe         265,689           Montgomery         230,505           Morgan         246,596           Moultrie         186,007           Ogle         315,279           Peoria         665,263           Perry         194,089           Piatt         195,780           Pike         196,478           Pope         144,804           Pulaski         151,316           Putnam         156,881</td><td>Massac</td><td>174,517</td></tr> <tr><td>McLean         642,774           Menard         178,543           Mercer         195,807           Monroe         265,689           Montgomery         230,505           Morgan         246,596           Moultrie         186,007           Ogle         315,279           Peoria         665,263           Perry         194,089           Piatt         195,780           Pike         196,478           Pope         144,804           Pulaski         151,316           Putnam         156,881</td><td>McDonough</td><td>210,066</td></tr> <tr><td>Menard         178,543           Mercer         195,807           Monroe         265,689           Montgomery         230,505           Morgan         246,596           Moultrie         186,007           Ogle         315,279           Peoria         665,263           Perry         194,089           Piatt         195,780           Pike         196,478           Pope         144,804           Pulaski         151,316           Putnam         156,881</td><td>McHenry</td><td>1,108,818</td></tr> <tr><td>Mercer         195,807           Monroe         265,689           Montgomery         230,505           Morgan         246,596           Moultrie         186,007           Ogle         315,279           Peoria         665,263           Perry         194,089           Piatt         195,780           Pike         196,478           Pope         144,804           Pulaski         151,316           Putnam         156,881</td><td>McLean</td><td>642,774</td></tr> <tr><td>Monroe         265,689           Montgomery         230,505           Morgan         246,596           Moultrie         186,007           Ogle         315,279           Peoria         665,263           Perry         194,089           Piatt         195,780           Pike         196,478           Pope         144,804           Pulaski         151,316           Putnam         156,881</td><td>Menard</td><td>178,543</td></tr> <tr><td>Montgomery         230,505           Morgan         246,596           Moultrie         186,007           Ogle         315,279           Peoria         665,263           Perry         194,089           Piatt         195,780           Pike         196,478           Pope         144,804           Pulaski         151,316           Putnam         156,881</td><td>Mercer</td><td>195,807</td></tr> <tr><td>Morgan         246,596           Moultrie         186,007           Ogle         315,279           Peoria         665,263           Perry         194,089           Piatt         195,780           Pike         196,478           Pope         144,804           Pulaski         151,316           Putnam         156,881</td><td>Monroe</td><td>265,689</td></tr> <tr><td>Moultrie         186,007           Ogle         315,279           Peoria         665,263           Perry         194,089           Piatt         195,780           Pike         196,478           Pope         144,804           Pulaski         151,316           Putnam         156,881</td><td>Montgomery</td><td>230,505</td></tr> <tr><td>Ogle         315,279           Peoria         665,263           Perry         194,089           Piatt         195,780           Pike         196,478           Pope         144,804           Pulaski         151,316           Putnam         156,881</td><td>Morgan</td><td>246,596</td></tr> <tr><td>Peoria         665,263           Perry         194,089           Piatt         195,780           Pike         196,478           Pope         144,804           Pulaski         151,316           Putnam         156,881</td><td>Moultrie</td><td>186,007</td></tr> <tr><td>Perry         194,089           Piatt         195,780           Pike         196,478           Pope         144,804           Pulaski         151,316           Putnam         156,881</td><td>Ogle</td><td>315,279</td></tr> <tr><td>Piatt         195,780           Pike         196,478           Pope         144,804           Pulaski         151,316           Putnam         156,881</td><td>Peoria</td><td>665,263</td></tr> <tr><td>Pike         196,478           Pope         144,804           Pulaski         151,316           Putnam         156,881</td><td>Perry</td><td>194,089</td></tr> <tr><td>Pope         144,804           Pulaski         151,316           Putnam         156,881</td><td>Piatt</td><td>195,780</td></tr> <tr><td>Pulaski         151,316           Putnam         156,881</td><td>Pike</td><td>196,478</td></tr> <tr><td>Putnam 156,881</td><td>Роре</td><td>144,804</td></tr> <tr><td>,</td><td>Pulaski</td><td>151,316</td></tr> <tr><td>Randolph 240,807</td><td>Putnam</td><td>156,881</td></tr> <tr><td></td><td>Randolph</td><td>240,807</td></tr>	Jersey	210,616	Kane         1,604,268           Kankakee         465,875           Kendall         515,913           Knox         281,691           Lake         2,098,167           LaSalle         494,763           Lawrence         180,139           Lee         247,276           Livingston         265,587           Logan         221,257           Macon         452,237           Macon         452,237           Macoupin         305,483           Madison         902,748           Marion         251,255           Marshall         180,440           Massac         174,517           McDonough         210,066           McHenry         1,108,818           McLean         642,774           Menard         178,543           Mercer         195,807           Monroe         265,689           Montgomery         230,505           Morgan         246,596           Moultrie         186,007           Ogle         315,279           Peoria         665,263           Perry         194,089           Piatt         195,780	Jo Daviess	219,775	Kankakee         465,875           Kendall         515,913           Knox         281,691           Lake         2,098,167           LaSalle         494,763           Lawrence         180,139           Lee         247,276           Livingston         265,587           Logan         221,257           Macon         452,237           Macon         902,748           Marion         200,748           Marion         251,255           Marshall         180,440           Mason         185,116           Massac         174,517           McDonough         210,066           McHenry         1,108,818           McLean         642,774           Menard         178,543           Mercer         195,807           Montgomery         230,505           Morgan         246,596           Moultrie         186,007           Ogle         315,279           Peoria         665,263           Perry         194,089           Piatt         195,780           Pike         196,478 <tr td="">         196,478</tr>	Johnson	171,811	Kendall         515,913           Knox         281,691           Lake         2,098,167           LaSalle         494,763           Lawrence         180,139           Lee         247,276           Livingston         265,587           Logan         221,257           Macon         452,237           Macon         452,237           Macoupin         305,483           Madison         902,748           Marion         251,255           Marshall         180,440           Mason         185,116           Massac         174,517           McDonough         210,066           McHenry         1,108,818           McLean         642,774           Menard         178,543           Mercer         195,807           Montgomery         230,505           Morgan         246,596           Moultrie         186,007           Ogle         315,279           Peoria         665,263           Perry         194,089           Piatt         195,780           Pike         196,478           Pope         144,804 </td <td>Kane</td> <td>1,604,268</td>	Kane	1,604,268	Knox         281,691           Lake         2,098,167           LaSalle         494,763           Lawrence         180,139           Lee         247,276           Livingston         265,587           Logan         221,257           Macoupin         305,483           Madison         902,748           Marion         251,255           Marshall         180,440           Mason         185,116           Massac         174,517           McDonough         210,066           McHenry         1,108,818           McLean         642,774           Menard         178,543           Morcer         195,807           Monroe         265,689           Montgomery         230,505           Morgan         246,596           Moultrie         186,007           Ogle         315,279           Peoria         665,263           Perry         194,089           Piatt         195,780           Pike         196,478           Pope         144,804           Pulaski         151,316	Kankakee	465,875	Lake         2,098,167           LaSalle         494,763           Lawrence         180,139           Lee         247,276           Livingston         265,587           Logan         221,257           Macon         452,237           Macoupin         305,483           Marion         251,255           Marshall         180,440           Mason         185,116           Massac         174,517           McDonough         210,066           McHenry         1,108,818           McLean         642,774           Menard         178,543           Mercer         195,807           Montgomery         230,505           Morgan         246,596           Moultrie         186,007           Ogle         315,279           Peoria         665,263           Perry         194,089           Piatt         195,780           Pike         196,478           Pope         144,804           Pulaski         151,316	Kendall	515,913	LaSalle         494,763           Lawrence         180,139           Lee         247,276           Livingston         265,587           Logan         221,257           Macon         452,237           Macoupin         305,483           Madison         902,748           Marion         251,255           Marshall         180,440           Mason         185,116           Massac         174,517           McDonough         210,066           McHenry         1,108,818           McLean         642,774           Menard         178,543           Mercer         195,807           Monroe         265,689           Montgomery         230,505           Morgan         246,596           Moultrie         186,007           Ogle         315,279           Peoria         665,263           Perry         194,089           Piatt         195,780           Pike         196,478           Pope         144,804           Pulaski         151,316	Knox	281,691	Lawrence         180,139           Lee         247,276           Livingston         265,587           Logan         221,257           Macon         452,237           Macoupin         305,483           Matison         902,748           Marion         251,255           Marshall         180,440           Mason         185,116           Massac         174,517           McDonough         210,066           McHenry         1,108,818           McLean         642,774           Menard         178,543           Mercer         195,807           Monroe         265,689           Montgomery         230,505           Morgan         246,596           Moultrie         186,007           Ogle         315,279           Peoria         665,263           Perry         194,089           Piatt         195,780           Pike         196,478           Pope         144,804           Pulaski         151,316	Lake	2,098,167	Lee         247,276           Livingston         265,587           Logan         221,257           Macon         452,237           Macoupin         305,483           Madison         902,748           Marion         251,255           Marshall         180,440           Mason         185,116           Massac         174,517           McDonough         210,066           McHenry         1,108,818           McLean         642,774           Menard         178,543           Mercer         195,807           Monroe         265,689           Montgomery         230,505           Morgan         246,596           Moultrie         186,007           Ogle         315,279           Peoria         665,263           Perry         194,089           Piatt         195,780           Pike         196,478           Pope         144,804           Pulaski         151,316	LaSalle	494,763	Livingston         265,587           Logan         221,257           Macon         452,237           Macoupin         305,483           Madison         902,748           Marion         251,255           Marshall         180,440           Mason         185,116           Massac         174,517           McDonough         210,066           McHenry         1,108,818           McLean         642,774           Menard         178,543           Mercer         195,807           Monroe         265,689           Montgomery         230,505           Morgan         246,596           Moultrie         186,007           Ogle         315,279           Peoria         665,263           Perry         194,089           Piatt         195,780           Pike         196,478           Pope         144,804           Pulaski         151,316	Lawrence	180,139	Logan         221,257           Macon         452,237           Macoupin         305,483           Madison         902,748           Marion         251,255           Marshall         180,440           Mason         185,116           Massac         174,517           McDonough         210,066           McHenry         1,108,818           McLean         642,774           Menard         178,543           Mercer         195,807           Monroe         265,689           Montgomery         230,505           Morgan         246,596           Moultrie         186,007           Ogle         315,279           Peoria         665,263           Perry         194,089           Piatt         195,780           Pike         196,478           Pope         144,804           Pulaski         151,316           Putnam         156,881	Lee	247,276	Macon         452,237           Macoupin         305,483           Madison         902,748           Marion         251,255           Marshall         180,440           Mason         185,116           Massac         174,517           McDonough         210,066           McHenry         1,108,818           McLean         642,774           Menard         178,543           Mercer         195,807           Monroe         265,689           Montgomery         230,505           Morgan         246,596           Moultrie         186,007           Ogle         315,279           Peoria         665,263           Perry         194,089           Piatt         195,780           Pike         196,478           Pope         144,804           Pulaski         151,316           Putnam         156,881	Livingston	265,587	Macoupin         305,483           Madison         902,748           Marion         251,255           Marshall         180,440           Mason         185,116           Massac         174,517           McDonough         210,066           McHenry         1,108,818           McLean         642,774           Menard         178,543           Mercer         195,807           Monroe         265,689           Montgomery         230,505           Morgan         246,596           Moultrie         186,007           Ogle         315,279           Peoria         665,263           Perry         194,089           Piatt         195,780           Pike         196,478           Pope         144,804           Pulaski         151,316           Putnam         156,881	Logan	221,257	Madison         902,748           Marion         251,255           Marshall         180,440           Mason         185,116           Massac         174,517           McDonough         210,066           McHenry         1,108,818           McLean         642,774           Menard         178,543           Mercer         195,807           Monroe         265,689           Montgomery         230,505           Morgan         246,596           Moultrie         186,007           Ogle         315,279           Peoria         665,263           Perry         194,089           Piatt         195,780           Pike         196,478           Pope         144,804           Pulaski         151,316           Putnam         156,881	Macon	452,237	Marion         251,255           Marshall         180,440           Mason         185,116           Mason         185,116           Massac         174,517           McDonough         210,066           McHenry         1,108,818           McLean         642,774           Menard         178,543           Mercer         195,807           Monroe         265,689           Montgomery         230,505           Morgan         246,596           Moultrie         186,007           Ogle         315,279           Peoria         665,263           Perry         194,089           Piatt         195,780           Pike         196,478           Pope         144,804           Pulaski         151,316           Putnam         156,881	Macoupin	305,483	Marshall         180,440           Mason         185,116           Massac         174,517           McDonough         210,066           McHenry         1,108,818           McLean         642,774           Menard         178,543           Mercer         195,807           Monroe         265,689           Montgomery         230,505           Morgan         246,596           Moultrie         186,007           Ogle         315,279           Peoria         665,263           Perry         194,089           Piatt         196,478           Pope         144,804           Pulaski         151,316           Putnam         156,881	Madison	902,748	Mason         185,116           Massac         174,517           McDonough         210,066           McHenry         1,108,818           McLean         642,774           Menard         178,543           Mercer         195,807           Monroe         265,689           Montgomery         230,505           Morgan         246,596           Moultrie         186,007           Ogle         315,279           Peoria         665,263           Perry         194,089           Piatt         195,780           Pike         196,478           Pope         144,804           Pulaski         151,316           Putnam         156,881	Marion	251,255	Massac         174,517           McDonough         210,066           McHenry         1,108,818           McLean         642,774           Menard         178,543           Mercer         195,807           Monroe         265,689           Montgomery         230,505           Morgan         246,596           Moultrie         186,007           Ogle         315,279           Peoria         665,263           Perry         194,089           Piatt         195,780           Pike         196,478           Pope         144,804           Pulaski         151,316           Putnam         156,881	Marshall	180,440	McDonough         210,066           McHenry         1,108,818           McLean         642,774           Menard         178,543           Mercer         195,807           Monroe         265,689           Montgomery         230,505           Morgan         246,596           Moultrie         186,007           Ogle         315,279           Peoria         665,263           Perry         194,089           Piatt         196,478           Pope         144,804           Pulaski         151,316           Putnam         156,881	Mason	185,116	McHenry         1,108,818           McLean         642,774           Menard         178,543           Mercer         195,807           Monroe         265,689           Montgomery         230,505           Morgan         246,596           Moultrie         186,007           Ogle         315,279           Peoria         665,263           Perry         194,089           Piatt         195,780           Pike         196,478           Pope         144,804           Pulaski         151,316           Putnam         156,881	Massac	174,517	McLean         642,774           Menard         178,543           Mercer         195,807           Monroe         265,689           Montgomery         230,505           Morgan         246,596           Moultrie         186,007           Ogle         315,279           Peoria         665,263           Perry         194,089           Piatt         195,780           Pike         196,478           Pope         144,804           Pulaski         151,316           Putnam         156,881	McDonough	210,066	Menard         178,543           Mercer         195,807           Monroe         265,689           Montgomery         230,505           Morgan         246,596           Moultrie         186,007           Ogle         315,279           Peoria         665,263           Perry         194,089           Piatt         195,780           Pike         196,478           Pope         144,804           Pulaski         151,316           Putnam         156,881	McHenry	1,108,818	Mercer         195,807           Monroe         265,689           Montgomery         230,505           Morgan         246,596           Moultrie         186,007           Ogle         315,279           Peoria         665,263           Perry         194,089           Piatt         195,780           Pike         196,478           Pope         144,804           Pulaski         151,316           Putnam         156,881	McLean	642,774	Monroe         265,689           Montgomery         230,505           Morgan         246,596           Moultrie         186,007           Ogle         315,279           Peoria         665,263           Perry         194,089           Piatt         195,780           Pike         196,478           Pope         144,804           Pulaski         151,316           Putnam         156,881	Menard	178,543	Montgomery         230,505           Morgan         246,596           Moultrie         186,007           Ogle         315,279           Peoria         665,263           Perry         194,089           Piatt         195,780           Pike         196,478           Pope         144,804           Pulaski         151,316           Putnam         156,881	Mercer	195,807	Morgan         246,596           Moultrie         186,007           Ogle         315,279           Peoria         665,263           Perry         194,089           Piatt         195,780           Pike         196,478           Pope         144,804           Pulaski         151,316           Putnam         156,881	Monroe	265,689	Moultrie         186,007           Ogle         315,279           Peoria         665,263           Perry         194,089           Piatt         195,780           Pike         196,478           Pope         144,804           Pulaski         151,316           Putnam         156,881	Montgomery	230,505	Ogle         315,279           Peoria         665,263           Perry         194,089           Piatt         195,780           Pike         196,478           Pope         144,804           Pulaski         151,316           Putnam         156,881	Morgan	246,596	Peoria         665,263           Perry         194,089           Piatt         195,780           Pike         196,478           Pope         144,804           Pulaski         151,316           Putnam         156,881	Moultrie	186,007	Perry         194,089           Piatt         195,780           Pike         196,478           Pope         144,804           Pulaski         151,316           Putnam         156,881	Ogle	315,279	Piatt         195,780           Pike         196,478           Pope         144,804           Pulaski         151,316           Putnam         156,881	Peoria	665,263	Pike         196,478           Pope         144,804           Pulaski         151,316           Putnam         156,881	Perry	194,089	Pope         144,804           Pulaski         151,316           Putnam         156,881	Piatt	195,780	Pulaski         151,316           Putnam         156,881	Pike	196,478	Putnam 156,881	Роре	144,804	,	Pulaski	151,316	Randolph 240,807	Putnam	156,881		Randolph	240,807
Jersey	210,616																																																																																																																
Kane         1,604,268           Kankakee         465,875           Kendall         515,913           Knox         281,691           Lake         2,098,167           LaSalle         494,763           Lawrence         180,139           Lee         247,276           Livingston         265,587           Logan         221,257           Macon         452,237           Macon         452,237           Macoupin         305,483           Madison         902,748           Marion         251,255           Marshall         180,440           Massac         174,517           McDonough         210,066           McHenry         1,108,818           McLean         642,774           Menard         178,543           Mercer         195,807           Monroe         265,689           Montgomery         230,505           Morgan         246,596           Moultrie         186,007           Ogle         315,279           Peoria         665,263           Perry         194,089           Piatt         195,780	Jo Daviess	219,775																																																																																																															
Kankakee         465,875           Kendall         515,913           Knox         281,691           Lake         2,098,167           LaSalle         494,763           Lawrence         180,139           Lee         247,276           Livingston         265,587           Logan         221,257           Macon         452,237           Macon         902,748           Marion         200,748           Marion         251,255           Marshall         180,440           Mason         185,116           Massac         174,517           McDonough         210,066           McHenry         1,108,818           McLean         642,774           Menard         178,543           Mercer         195,807           Montgomery         230,505           Morgan         246,596           Moultrie         186,007           Ogle         315,279           Peoria         665,263           Perry         194,089           Piatt         195,780           Pike         196,478 <tr td="">         196,478</tr>	Johnson	171,811																																																																																																															
Kendall         515,913           Knox         281,691           Lake         2,098,167           LaSalle         494,763           Lawrence         180,139           Lee         247,276           Livingston         265,587           Logan         221,257           Macon         452,237           Macon         452,237           Macoupin         305,483           Madison         902,748           Marion         251,255           Marshall         180,440           Mason         185,116           Massac         174,517           McDonough         210,066           McHenry         1,108,818           McLean         642,774           Menard         178,543           Mercer         195,807           Montgomery         230,505           Morgan         246,596           Moultrie         186,007           Ogle         315,279           Peoria         665,263           Perry         194,089           Piatt         195,780           Pike         196,478           Pope         144,804 </td <td>Kane</td> <td>1,604,268</td>	Kane	1,604,268																																																																																																															
Knox         281,691           Lake         2,098,167           LaSalle         494,763           Lawrence         180,139           Lee         247,276           Livingston         265,587           Logan         221,257           Macoupin         305,483           Madison         902,748           Marion         251,255           Marshall         180,440           Mason         185,116           Massac         174,517           McDonough         210,066           McHenry         1,108,818           McLean         642,774           Menard         178,543           Morcer         195,807           Monroe         265,689           Montgomery         230,505           Morgan         246,596           Moultrie         186,007           Ogle         315,279           Peoria         665,263           Perry         194,089           Piatt         195,780           Pike         196,478           Pope         144,804           Pulaski         151,316	Kankakee	465,875																																																																																																															
Lake         2,098,167           LaSalle         494,763           Lawrence         180,139           Lee         247,276           Livingston         265,587           Logan         221,257           Macon         452,237           Macoupin         305,483           Marion         251,255           Marshall         180,440           Mason         185,116           Massac         174,517           McDonough         210,066           McHenry         1,108,818           McLean         642,774           Menard         178,543           Mercer         195,807           Montgomery         230,505           Morgan         246,596           Moultrie         186,007           Ogle         315,279           Peoria         665,263           Perry         194,089           Piatt         195,780           Pike         196,478           Pope         144,804           Pulaski         151,316	Kendall	515,913																																																																																																															
LaSalle         494,763           Lawrence         180,139           Lee         247,276           Livingston         265,587           Logan         221,257           Macon         452,237           Macoupin         305,483           Madison         902,748           Marion         251,255           Marshall         180,440           Mason         185,116           Massac         174,517           McDonough         210,066           McHenry         1,108,818           McLean         642,774           Menard         178,543           Mercer         195,807           Monroe         265,689           Montgomery         230,505           Morgan         246,596           Moultrie         186,007           Ogle         315,279           Peoria         665,263           Perry         194,089           Piatt         195,780           Pike         196,478           Pope         144,804           Pulaski         151,316	Knox	281,691																																																																																																															
Lawrence         180,139           Lee         247,276           Livingston         265,587           Logan         221,257           Macon         452,237           Macoupin         305,483           Matison         902,748           Marion         251,255           Marshall         180,440           Mason         185,116           Massac         174,517           McDonough         210,066           McHenry         1,108,818           McLean         642,774           Menard         178,543           Mercer         195,807           Monroe         265,689           Montgomery         230,505           Morgan         246,596           Moultrie         186,007           Ogle         315,279           Peoria         665,263           Perry         194,089           Piatt         195,780           Pike         196,478           Pope         144,804           Pulaski         151,316	Lake	2,098,167																																																																																																															
Lee         247,276           Livingston         265,587           Logan         221,257           Macon         452,237           Macoupin         305,483           Madison         902,748           Marion         251,255           Marshall         180,440           Mason         185,116           Massac         174,517           McDonough         210,066           McHenry         1,108,818           McLean         642,774           Menard         178,543           Mercer         195,807           Monroe         265,689           Montgomery         230,505           Morgan         246,596           Moultrie         186,007           Ogle         315,279           Peoria         665,263           Perry         194,089           Piatt         195,780           Pike         196,478           Pope         144,804           Pulaski         151,316	LaSalle	494,763																																																																																																															
Livingston         265,587           Logan         221,257           Macon         452,237           Macoupin         305,483           Madison         902,748           Marion         251,255           Marshall         180,440           Mason         185,116           Massac         174,517           McDonough         210,066           McHenry         1,108,818           McLean         642,774           Menard         178,543           Mercer         195,807           Monroe         265,689           Montgomery         230,505           Morgan         246,596           Moultrie         186,007           Ogle         315,279           Peoria         665,263           Perry         194,089           Piatt         195,780           Pike         196,478           Pope         144,804           Pulaski         151,316	Lawrence	180,139																																																																																																															
Logan         221,257           Macon         452,237           Macoupin         305,483           Madison         902,748           Marion         251,255           Marshall         180,440           Mason         185,116           Massac         174,517           McDonough         210,066           McHenry         1,108,818           McLean         642,774           Menard         178,543           Mercer         195,807           Monroe         265,689           Montgomery         230,505           Morgan         246,596           Moultrie         186,007           Ogle         315,279           Peoria         665,263           Perry         194,089           Piatt         195,780           Pike         196,478           Pope         144,804           Pulaski         151,316           Putnam         156,881	Lee	247,276																																																																																																															
Macon         452,237           Macoupin         305,483           Madison         902,748           Marion         251,255           Marshall         180,440           Mason         185,116           Massac         174,517           McDonough         210,066           McHenry         1,108,818           McLean         642,774           Menard         178,543           Mercer         195,807           Monroe         265,689           Montgomery         230,505           Morgan         246,596           Moultrie         186,007           Ogle         315,279           Peoria         665,263           Perry         194,089           Piatt         195,780           Pike         196,478           Pope         144,804           Pulaski         151,316           Putnam         156,881	Livingston	265,587																																																																																																															
Macoupin         305,483           Madison         902,748           Marion         251,255           Marshall         180,440           Mason         185,116           Massac         174,517           McDonough         210,066           McHenry         1,108,818           McLean         642,774           Menard         178,543           Mercer         195,807           Monroe         265,689           Montgomery         230,505           Morgan         246,596           Moultrie         186,007           Ogle         315,279           Peoria         665,263           Perry         194,089           Piatt         195,780           Pike         196,478           Pope         144,804           Pulaski         151,316           Putnam         156,881	Logan	221,257																																																																																																															
Madison         902,748           Marion         251,255           Marshall         180,440           Mason         185,116           Massac         174,517           McDonough         210,066           McHenry         1,108,818           McLean         642,774           Menard         178,543           Mercer         195,807           Monroe         265,689           Montgomery         230,505           Morgan         246,596           Moultrie         186,007           Ogle         315,279           Peoria         665,263           Perry         194,089           Piatt         195,780           Pike         196,478           Pope         144,804           Pulaski         151,316           Putnam         156,881	Macon	452,237																																																																																																															
Marion         251,255           Marshall         180,440           Mason         185,116           Mason         185,116           Massac         174,517           McDonough         210,066           McHenry         1,108,818           McLean         642,774           Menard         178,543           Mercer         195,807           Monroe         265,689           Montgomery         230,505           Morgan         246,596           Moultrie         186,007           Ogle         315,279           Peoria         665,263           Perry         194,089           Piatt         195,780           Pike         196,478           Pope         144,804           Pulaski         151,316           Putnam         156,881	Macoupin	305,483																																																																																																															
Marshall         180,440           Mason         185,116           Massac         174,517           McDonough         210,066           McHenry         1,108,818           McLean         642,774           Menard         178,543           Mercer         195,807           Monroe         265,689           Montgomery         230,505           Morgan         246,596           Moultrie         186,007           Ogle         315,279           Peoria         665,263           Perry         194,089           Piatt         196,478           Pope         144,804           Pulaski         151,316           Putnam         156,881	Madison	902,748																																																																																																															
Mason         185,116           Massac         174,517           McDonough         210,066           McHenry         1,108,818           McLean         642,774           Menard         178,543           Mercer         195,807           Monroe         265,689           Montgomery         230,505           Morgan         246,596           Moultrie         186,007           Ogle         315,279           Peoria         665,263           Perry         194,089           Piatt         195,780           Pike         196,478           Pope         144,804           Pulaski         151,316           Putnam         156,881	Marion	251,255																																																																																																															
Massac         174,517           McDonough         210,066           McHenry         1,108,818           McLean         642,774           Menard         178,543           Mercer         195,807           Monroe         265,689           Montgomery         230,505           Morgan         246,596           Moultrie         186,007           Ogle         315,279           Peoria         665,263           Perry         194,089           Piatt         195,780           Pike         196,478           Pope         144,804           Pulaski         151,316           Putnam         156,881	Marshall	180,440																																																																																																															
McDonough         210,066           McHenry         1,108,818           McLean         642,774           Menard         178,543           Mercer         195,807           Monroe         265,689           Montgomery         230,505           Morgan         246,596           Moultrie         186,007           Ogle         315,279           Peoria         665,263           Perry         194,089           Piatt         196,478           Pope         144,804           Pulaski         151,316           Putnam         156,881	Mason	185,116																																																																																																															
McHenry         1,108,818           McLean         642,774           Menard         178,543           Mercer         195,807           Monroe         265,689           Montgomery         230,505           Morgan         246,596           Moultrie         186,007           Ogle         315,279           Peoria         665,263           Perry         194,089           Piatt         195,780           Pike         196,478           Pope         144,804           Pulaski         151,316           Putnam         156,881	Massac	174,517																																																																																																															
McLean         642,774           Menard         178,543           Mercer         195,807           Monroe         265,689           Montgomery         230,505           Morgan         246,596           Moultrie         186,007           Ogle         315,279           Peoria         665,263           Perry         194,089           Piatt         195,780           Pike         196,478           Pope         144,804           Pulaski         151,316           Putnam         156,881	McDonough	210,066																																																																																																															
Menard         178,543           Mercer         195,807           Monroe         265,689           Montgomery         230,505           Morgan         246,596           Moultrie         186,007           Ogle         315,279           Peoria         665,263           Perry         194,089           Piatt         195,780           Pike         196,478           Pope         144,804           Pulaski         151,316           Putnam         156,881	McHenry	1,108,818																																																																																																															
Mercer         195,807           Monroe         265,689           Montgomery         230,505           Morgan         246,596           Moultrie         186,007           Ogle         315,279           Peoria         665,263           Perry         194,089           Piatt         195,780           Pike         196,478           Pope         144,804           Pulaski         151,316           Putnam         156,881	McLean	642,774																																																																																																															
Monroe         265,689           Montgomery         230,505           Morgan         246,596           Moultrie         186,007           Ogle         315,279           Peoria         665,263           Perry         194,089           Piatt         195,780           Pike         196,478           Pope         144,804           Pulaski         151,316           Putnam         156,881	Menard	178,543																																																																																																															
Montgomery         230,505           Morgan         246,596           Moultrie         186,007           Ogle         315,279           Peoria         665,263           Perry         194,089           Piatt         195,780           Pike         196,478           Pope         144,804           Pulaski         151,316           Putnam         156,881	Mercer	195,807																																																																																																															
Morgan         246,596           Moultrie         186,007           Ogle         315,279           Peoria         665,263           Perry         194,089           Piatt         195,780           Pike         196,478           Pope         144,804           Pulaski         151,316           Putnam         156,881	Monroe	265,689																																																																																																															
Moultrie         186,007           Ogle         315,279           Peoria         665,263           Perry         194,089           Piatt         195,780           Pike         196,478           Pope         144,804           Pulaski         151,316           Putnam         156,881	Montgomery	230,505																																																																																																															
Ogle         315,279           Peoria         665,263           Perry         194,089           Piatt         195,780           Pike         196,478           Pope         144,804           Pulaski         151,316           Putnam         156,881	Morgan	246,596																																																																																																															
Peoria         665,263           Perry         194,089           Piatt         195,780           Pike         196,478           Pope         144,804           Pulaski         151,316           Putnam         156,881	Moultrie	186,007																																																																																																															
Perry         194,089           Piatt         195,780           Pike         196,478           Pope         144,804           Pulaski         151,316           Putnam         156,881	Ogle	315,279																																																																																																															
Piatt         195,780           Pike         196,478           Pope         144,804           Pulaski         151,316           Putnam         156,881	Peoria	665,263																																																																																																															
Pike         196,478           Pope         144,804           Pulaski         151,316           Putnam         156,881	Perry	194,089																																																																																																															
Pope         144,804           Pulaski         151,316           Putnam         156,881	Piatt	195,780																																																																																																															
Pulaski         151,316           Putnam         156,881	Pike	196,478																																																																																																															
Putnam 156,881	Роре	144,804																																																																																																															
,	Pulaski	151,316																																																																																																															
Randolph 240,807	Putnam	156,881																																																																																																															
	Randolph	240,807																																																																																																															

COUNTY	AMOUNT OF ASSISTANCE
Richland	189,974
Rock Island	526,011
Saline	210,607
Sangamon	714,892
Schuyler	159,118
Scott	151,682
Shelby	211,853
St Clair	871,238
Stark	156,618
Stephenson	282,732
Tazewell	557,199
Union	187,042
Vermilion	342,703
Wabash	170,127
Warren	187,030
Washington	198,093
Wayne	192,028
White	187,829
Whiteside	318,825
Will	2,212,986
Williamson	339,168
Winnebago	923,668
Woodford	281,278
TOTAL ASSISTANCE	36,624,000

COUNTY	LOCAL AGENCY NAME	AMOUNT OF ASSISTANCE	COUNTY
ADAMS		3	
	BEVERLY	4,569	CALHOUN
	CLAYTON	22,917	
	COLUMBUS	1,757	
	CONCORD	22,273	
	FALL CREEK	9,299	CARROLL
	GILMER	20,936	
	HONEY CREEK	4,986	
	HOUSTON	25,884	
	KEENE	18,710	
	LIBERTY	11,086	
		13,469	
	MCKEE	12,059	CASS
	NORTHEAST	19,065	
	RICHFIELD	26,138	
	COUNTY TOTAL	213,148	
	FR	-, -	
	CO UNIT RD DIST	183,136	
	COUNTY TOTAL	183,136	
BOND			
	LAGRANGE	13,907	
	MILLS	15,624	
	MULBERRY GROVE	24,099	СНАМРАІ
	OLD RIPLEY	3,834	
	PLEASANT MOUND	14,064	
	SHOAL CREEK	36,379	
	TAMALCO	24,537	
	COUNTY TOTAL	132,444	
BROWN		,	
	BUCKHORN	25,965	
	COOPERSTOWN	21,966	
	ELKHORN	29,878	
	LEE	35,892	CHRISTIA
	MISSOURI	34,523	
	MT STERLING	3,035	
	PEARIDGE	34,171	
	VERSAILLES	16,238	
	COUNTY TOTAL	201,668	
BUREAU			
	ARISPIE	7,429	
		22,709	
	DOVER	12,519	
	FAIRFIELD	14,856	
	GOLD	28,894	
	GREENVILLE	16,904	CLARK
	MACON	9,256	
	MANLIUS	8,475	
	MILO	19,999	
	MINERAL	16,865	
	NEPONSET	9,081	
	OHIO	12,675	1
	WESTFIELD	10,513	

2023 NEEDY TOWNSHIPS					
COUNTY	LOCAL AGENCY NAME	AMOUNT OF ASSISTANCE			
CALHOUN	COUNTY TOTAL	190,175			
OALIIOON	CO UNIT RD DIST	118,095			
	COUNTY TOTAL	118,095			
CARROLL					
	FAIRHAVEN	6,457			
	ROCK CREEK - LIMA	7,619			
	SALEM WOODLAND	7,913 6,369			
	COUNTY TOTAL	28,358			
CASS	COUNTITICIAL	20,330			
	ARENZVILLE	10,629			
	BLUFF SPRINGS	20,679			
	CHANDLERVILLE	9,524			
	HAGENER	30,227			
	NEWMANSVILLE	14,931			
	PANTHER CREEK	11,318			
	PHILADELPHIA	15,998			
		2,663			
	VIRGINIA -	11,096			
CHAMPAIG	COUNTY TOTAL	127,065			
CHAINPAIG		6,468			
	CONDIT	4,035			
	CRITTENDEN	19,562			
	KERR	11,298			
	PESOTUM	9,953			
	RAYMOND	21,236			
	STANTON	15,170			
	COUNTY TOTAL	87,722			
CHRISTIAN					
	ASSUMPTION	35,320			
	BUCKHART	20,879			
	GREENWOOD	16,011			
	JOHNSON	1,407			
	KING	5,706			
	LOCUST MOSQUITO	9,787			
	MUSQUITO	36,655 3,813			
	PRAIRIETON	14,672			
	RICKS	10,231			
	ROSAMOND	40,081			
	COUNTY TOTAL	194,562			
CLARK					
	ANDERSON	28,343			
	DARWIN	28,524			
	DOUGLAS	11,471			
	JOHNSON	33,810			
	MARTINSVILLE	28,317			
	MELROSE	28,891			
	ORANGE	42,766			

	2023 NEEDY TOWNSHI	PS		2023 NEEDY TOWNSH	
COUNTY	LOCAL AGENCY NAME	AMOUNT OF	COUNTY	LOCAL AGENCY NAME	AMOUNT OF ASSISTANCE
	PARKER	17,331		CROOKED CREEK	39,278
	WABASH	50,823		GREENUP	21,899
					,
	WESTFIELD	18,745			15,126
	YORK	47,159		SPRING POINT	21,082
	COUNTY TOTAL	336,180		SUMPTER	13,489
CLAY		;		UNION	53,001
ULAI	BIBLE GROVE	43,373		WOODBURY	7,390
	BLAIR	27,422		COUNTY TOTAL	205,726
	CLAY CITY	17,120	DEKALB		
	HARTER	5,668	DENALD	MILAN	19,774
	HOOSIER	42,237		PAW PAW	6,270
		27,360		COUNTY TOTAL	26,044
	LOUISVILLE	9,131	DEWITT		,
	OSKALOOSA	39,065		BARNETT	21,604
	PIXLEY	45,710		CREEK	
	SONGER	40,795			6,308
	STANFORD	40,773		DEWITT	14,018
	XENIA	9,400		RUTLEDGE	6,026
		240.054		WAYNESVILLE	13,245
	COUNTY TOTAL	348,054		WILSON	20,918
CLINTON				COUNTY TOTAL	82,119
	BROOKSIDE	9,216		COORT TOTAL	02,110
	CLEMENT	2,783	DOUGLAS		47 454
	EAST FORK	19,848		MURDOCK	17,451
	IRISHTOWN	2,740		SARGENT	18,439
	LAKE	13,021		COUNTY TOTAL	35,890
	MERIDIAN	15,562	EDGAR		
	SANTA FE	4,648	LDGAN	BROUILLETTS CREEK	43,295
	WHEATFIELD	3,951			
				BUCK	18,849
	COUNTY TOTAL	71,769		EDGAR	41,116
COLES				ELBRIDGE	40,378
	ASHMORE	25,040		EMBARRASS	46,363
	EAST OAKLAND	29,269		HUNTER	24,363
	HUMBOLDT	22,024		KANSAS	26,859
	HUTTON	8,658		PRAIRIE	45,901
	MORGAN	16,106		ROSS	19,657
	NORTH OKAW	30,797		SHILOH	44,401
	PARADISE	7,205		STRATTON	17,446
	PLEASANT GROVE	12,411		SYMMES	13,007
	SEVEN HICKORY	28,625		YOUNG AMERICA	9,442
	SEVER HISKORY				004 077
	COUNTY TOTAL	180,135		COUNTY TOTAL	391,077
CRAWFOR	RD		EDWARDS		
	HONEY CREEK	27,163		RD DIST 01	39,888
	HUTSONVILLE	29,616		RD DIST 02	26,254
	LAMOTTE	16,535		RD DIST 03	24,956
	LICKING	18,144		RD DIST 04	22,967
	MARTIN	26,975		RD DIST 05	10,382
	MONTGOMERY	46,185		RD DIST 06	18,558
	PRAIRIE	33,594		RD DIST 07	17,847
				RD DIST 14	6,381
	SOUTHWEST	15,198		RD DIST 15	10,771
	COUNTY TOTAL	213,410		COUNTY TOTAL	178,004
CUMBERL			EEENOUA		178,004
	COTTONWOOD	34,461	EFFINGHA	IAI	

	2023 NEEDY TOWNSHI	PS		2023 NEEDY TOWNSHI	IPS
COUNTY	LOCAL AGENCY NAME	AMOUNT OF ASSISTANCE	COUNTY	LOCAL AGENCY NAME	AMOUNT OF ASSISTANCE
	BANNER	6,009		FAIRVIEW	8,986
	JACKSON	5,757		FARMERS	27,797
	LIBERTY	12,029		HARRIS	15,335
	LUCAS	3,170		ISABEL	15,264
	MOCCASIN	15,235		JOSHUA	16,593
	ST FRANCIS	8,222		KERTON	5,595
	UNION	5,343		LEE	
					19,317
	WEST	16,886		LEWISTOWN	3,936
	COUNTY TOTAL	72,651		LIVERPOOL	13,707
AYETTE		,		ORION	13,497
	BEAR GROVE	29,193		UNION	14,375
				VERMONT	14,121
	BOWLING GREEN	22,334		WATERFORD	3,913
	CARSON	15,630		WOODLAND	15,713
	KASKASKIA	37,606		YOUNG HICKORY	11,585
	LACLEDE	22,327			
	LONE GROVE	44,740		COUNTY TOTAL	281,438
	LOUDON	39,657	GALLATIN		
	NORTH HURRICANE	27,885		ASBURY	22,846
	OTEGO	27,640		BOWLESVILLE	24,847
	POPE	27,573		EAGLE CREEK	29,428
	RAMSEY	48,391		EQUALITY	19,237
	SEFTON	57,681		GOLD HILL	15,207
	SEMINARY	35,229		NEW HAVEN	24,042
	SHAFTER	36,062		NORTH FORK	25,641
	SOUTH HURRICANE	25,532		OMAHA	18,225
	WHEATLAND	40,096		RIDGWAY	18,694
	WILBERTON	38,174		SHAWNEE _	15,500
	COUNTY TOTAL	575,750		COUNTY TOTAL	213,667
ORD			GREENE		
	BRENTON	4,456		ATHENSVILLE	18,522
	DIX	33,244		BLUFFDALE	6,336
	LYMAN	28,270		CARROLLTON	5,686
	MONA	8,688		KANE	14,255
	PEACH ORCHARD	18,122		LINDER	23,110
	PELLA	32,100		PATTERSON	29,359
	SULLIVANT	33,279		ROCKBRIDGE	1,057
	WALL	21,222		ROODHOUSE	1,901
				RUBICON	13,529
	COUNTY TOTAL	179,381		WALKERVILLE	23,665
	N			WHITE HALL	
	BARREN	5,602			8,704
	CAVE	26,166		WOODVILLE	27,933
	EWING	18,415		WRIGHTS	18,905
	GOODE	11,181		COUNTY TOTAL	192,962
	NORTHERN	12,529	GRUNDY		
	SIX MILE	12,529		GARFIELD	6,625
	TYRONE	12,230		GOODFARM	0,025 18,807
	COUNTY TOTAL	99,439		COUNTY TOTAL	25,432
		55,755			20,702
			HAMILTON		
ULTON		11 313	HAMILTON		51 452
ULTON	ASTORIA	11,313 28 216	HAMILTON	BEAVER CREEK	51,452 39 707
ULTON	ASTORIA BERNADOTTE	28,216	HAMILTON	BEAVER CREEK CROOK	39,707
FULTON	ASTORIA BERNADOTTE CASS	28,216 25,846	HAMILTON	BEAVER CREEK CROOK CROUCH	39,707 42,091
FULTON	ASTORIA BERNADOTTE	28,216	HAMILTON	BEAVER CREEK CROOK	39,707

	2023 NEEDY TOWNSHI	PS	_	2023 NEEDY TOWNSH	IPS
COUNTY	LOCAL AGENCY NAME	AMOUNT OF ASSISTANCE	COUNTY	LOCAL AGENCY NAME	AI AS
	MAYBERRY	53,502		ASH GROVE	
	SOUTH CROUCH	18,769		ASHKUM	
	SOUTH FLANNIGAN	13,437		BEAVER	
	TWIGG	44,281		BEAVERVILLE	
		050 504		BELMONT	
	COUNTY TOTAL	353,504		CHEBANSE	
HANCOCH				CONCORD	
	APPANOOSE	13,162		CRESCENT	
	AUGUSTA	17,304		DANFORTH	
	BEAR CREEK	32,056		DOUGLAS	
	CHILI	28,634		FOUNTAIN CREEK	
	DALLAS CITY	2,642		IROQUOIS	
	FOUNTAIN GREEN	30,165		MARTINTON	
	HANCOCK	28,843		MIDDLEPORT	
	HARMONY	32,656		MILFORD	
	PILOT GROVE	8,858		MILKS GROVE	
	PONTOOSUC	16,676		ONARGA	
	PRAIRIE	15,851		PAPINEAU	
	ROCK CREEK	24,412		PIGEON GROVE	
	ROCKY RUN - WILCOX	24,813		PRAIRIE GREEN	
	SONORA	12,858		RIDGELAND	
	ST ALBANS	21,606		SHELDON	
	ST MARY	20,754		STOCKLAND	
	WALKER	17,593		COUNTY TOTAL	
	WYTHE	14,610	JACKSON	COUNTYTOTAL	
	COUNTY TOTAL	363,493	JACKSON	BRADLEY	
ARDIN		400.040		DEGOGNIA	
	CO UNIT RD DIST	120,043		DESOTO	
	COUNTY TOTAL	120,043		ELK	
HENDERS	ON			FOUNTAIN BLUFF	
	BALD BLUFF	12,037		KINKAID	
	CARMAN	8,829		LEVAN	
	GLADSTONE	14,336		ORA	
	LOMAX	4,515		POMONA	
	MEDIA	8,579		SAND RIDGE	
	OQUAWKA	4,174		SOMERSET	
	RARITAN	30,860		VERGENNES	
	ROZETTA	6,433		COUNTY TOTAL	
	STRONGHURST	4,083	JASPER	COULTIONAL	
	TERRE HAUTE	11,588	JASPER	CROOKED CREEK	
	COUNTY TOTAL	105,434		FOX	
	COUNTITOTAL	105,454		GRANDVILLE	
HENRY		14.004		GROVE	
	ALBA	14,204		HUNT CITY	
	ANNAWAN	5,018		NORTH MUDDY	
	BURNS	11,107		SMALLWOOD	
		14,128		SOUTH MUDDY	
	KEWANEE	5,008		ST MARIE	
		8,266		WILLOW HILL	
	MUNSON YORKTOWN	12,480 20,831		COUNTY TOTAL	
	COUNTY TOTAL	91,042	JEFFERSO	N	
ROQUOIS	5			BALD HILL BLISSVILLE	
	ARTESIA	51,735	I	DLIGGVILLE	

AMOUNT OF ASSISTANCE

> 54,330 44,964 2,264 21,541 13,553 8,483 32,134 34,118 28,344 2,249 29,552 14,441 15,836 6,920 15,847 9,986 29,545 1,014 7,915 14,779 33,922 17,028 8,020 498,520

> 6,875 11,402 9,819 22,864 27,625 9,810 20,004 20,206 22,755 5,188 5,295 32,947 **194,790**

> 46,045 30,465 22,357 21,369 29,719 5,944 24,324 12,927 20,071 16,954 **230,175**

> > 24,442 26,116

COUNTY	LOCAL AGENCY NAME	AMOUNT OF ASSISTANCE	cc
	CASNER	23,774	
	ELK PRAIRIE	9,570	
	FARRINGTON	41,538	
	GRAND PRAIRIE	30,282	
	MCCLELLAN	24,531	
	MOORES PRAIRIE	44,150	
	PENDLETON	33,861	
	ROME	23,642	
	SPRING GARDEN	16,021	
	WEBBER	26,792	
	COUNTY TOTAL	324,719	
JERSEY	ENGLISH	17,364	
	FIDELITY	8,855	
	RICHWOOD	26,332	
	ROSEDALE	14,688	
	RUYLE	4,336	LEE
	COUNTY TOTAL	71,575	
JO DAVIES		11,070	
	BERREMAN	8,122	
	PLEASANT VALLEY	5,601	
	COUNTY TOTAL	13,723	
JOHNSON	CO UNIT RD DIST	201,226	
	COUNTY TOTAL	201,226	
KANKAKE			
	ESSEX	12,553	
	NORTON	31,250	
	PEMBROKE	15,735	
	ROCKVILLE	7,630	
	SALINA	5,463	
	SUMNER	3,839	
	COUNTY TOTAL	76,470	
KENDALL	BRISTOL	19,441	
	COUNTY TOTAL	19,441	
KNOX		,	
	CHESTNUT	8,865	
	ELBA	2,090	
	HAW CREEK	8,635	
	INDIAN POINT	13,492	
	LYNN	5,158	
	MAQUON	9,221	
	ORANGE	10,459	
	WALNUT GROVE	3,792	
	COUNTY TOTAL	61,712	
LASALLE	EAGLE	10,302	
	EDEN	7,563	
	FARM RIDGE	7,354	

	2023 NEEDT TOWNSHI	-
OUNTY	LOCAL AGENCY NAME	AMOUNT OF
	MILLER	16,692
	OSAGE	29,578
	OTTER CREEK	9,942
	RICHLAND	9,430
	TROY GROVE	16,421
	VERMILLION	4,142
	WALTHAM	17,014
	COUNTY TOTAL	145,095
WRENC	E ALLISON	20 101
	BOND	28,484 37,026
	BRIDGEPORT	11,961
	LAWRENCE	14,557
	PETTY	66,307
	COUNTY TOTAL	158,335
E		
	ALTO	10,240
	BRADFORD	28,293
	HARMON	26,151
	LEE CENTER	5,942
	MARION	10,315
	NACHUSA	6,751
	REYNOLDS	27,050
	SUBLETTE	7,364
	VIOLA	12,442
/INGSTC		134,548
/110310	AMITY	5,827
	AVOCA	26,667
	BELLE PRAIRIE	20,114
	BROUGHTON	2,572
	CHARLOTTE	21,240
	CHATSWORTH	11,649
	EPPARDS POINT	35,934
	ESMEN	6,483
	FAYETTE	21,100
	FORREST	22,799
	GERMANVILLE	9,840
	INDIAN GROVE	16,527
	LONG POINT	31,760
	NEBRASKA	23,778
	NEVADA	26,052
	NEWTOWN	18,866
	ODELL	27,091
	OWEGO	35,242
	PIKE	31,229
	PLEASANT RIDGE READING	24,375 4,186
	READING ROOKS CREEK	4,186 24,113
	ROUND GROVE	38,017
	SAUNEMIN	34,672
	SULLIVAN	22,188
	SUNBURY	35,283
		00,200

	2023 NEEDY TOWNSHI			2023 NEED
COUNTY	LOCAL AGENCY NAME	AMOUNT OF ASSISTANCE	COUNTY	LOCAL AGE
	UNION	28,326		ROMINE
	WALDO	42,527		STEVENSON TONTI
LOGAN	COUNTY TOTAL	648,457		COUNT
LUGAN	AETNA	10,722	MARSHAL	
	ATLANTA	2,385		BELL PLAIN
	BROADWELL	18,714		BENNINGTON
	CHESTER	19,947		EVANS
	CORWIN	13,361		LAPRAIRIE
	ELKHART	21,336		RICHLAND
	EMINENCE	22,548		WHITEFIELD
	HURLBUT	3,180		COUNT
	LAENNA	8,780	MASON	000111
	LAKE FORK	6,632		ALLENS GRO
	ORAN	22,965		BATH
	ORVIL PRAIRIE CREEK	26,591		CRANE CREE
	SHERIDAN	34,839 21,996		FOREST CITY
	WEST LINCOLN	30,039		KILBOURNE
				LYNCHBURG
	COUNTY TOTAL	264,035		MASON CITY
MACON				PENNSYLVAN
	NIANTIC	12,263		QUIVER
	SOUTH MACON	3,059		SALT CREEK
	COUNTY TOTAL	15,322		SHERMAN
MACOUPI	N			COUNT
	BARR	21,684	MASSAC	
	BIRD	17,324		CO UNIT RD I
	BRUSHY MOUND	3,925		COUNT
	BUNKER HILL	2,195	MCDONOU	
		18,280		BETHEL
	CHESTERFIELD	2,827		BLANDINSVIL
	HILLYARD HONEY POINT	20,056		ELDORADO
	NILWOOD	34,484 2,420		HIRE
	NORTH PALMYRA	1,371		INDUSTRY
	POLK	12,805		LAMOINE
	SCOTTVILLE	17,711		MACOMB
	SHAWS POINT	9,751		MOUND
	SHIPMAN	4,498		NEW SALEM
	SOUTH OTTER	12,331		PRAIRIE CITY
	SOUTH PALMYRA	7,345		SCIOTA
	WESTERN MOUND	16,517		WALNUT GRO
	COUNTY TOTAL	205,524		COUNT
MARION		/ - /	MCLEAN	ALLIN
	ALMA	27,184		BELLFLOWER
	CARRIGAN	27,748		BLUE MOUNE
	FOSTER	14,104		CROPSEY
	HAINES IUKA	24,817 12,650		DALE
				DOWNS
	KINMUNDY	20 816		Donno
	KINMUNDY MEACHAM	29,816 10 414		FUNKS GRO
	KINMUNDY MEACHAM OMEGA	29,816 10,414 24,914		

2023 NEEDY TOWNSHIPS					
COUNTY	LOCAL AGENCY NAME	AMOUNT OF ASSISTANCE			
	ROMINE	27,618			
	STEVENSON	21,301			
	TONTI	23,107			
MARSHAL	COUNTY TOTAL	267,520			
WARJAAL		20,715			
	BENNINGTON	9,292			
	EVANS	6,705			
	LAPRAIRIE	10,856			
	RICHLAND	5,091			
	WHITEFIELD	13,112			
	COUNTY TOTAL	65,771			
MASON					
	ALLENS GROVE	24,335			
	BATH	38,061			
	CRANE CREEK	22,405			
	FOREST CITY	37,073			
	KILBOURNE	13,563			
	LYNCHBURG	22,020			
	MASON CITY	1,822			
	PENNSYLVANIA	30,965			
	QUIVER	14,823			
	SALT CREEK	12,479			
	SHERMAN	14,824			
	COUNTY TOTAL	232,370			
MASSAC	CO UNIT RD DIST	146,245			
	COUNTY TOTAL	146,245			
MCDONOU					
	BETHEL	21,002			
	BLANDINSVILLE	10,144			
	ELDORADO	34,691			
	HIRE	22,821			
	INDUSTRY	29,452			
	LAMOINE	27,610			
	MACOMB	4,923			
	MOUND	14,944			
	NEW SALEM	8,540			
	PRAIRIE CITY	9,400			
	SCIOTA	19,216			
	WALNUT GROVE	17,466			
	COUNTY TOTAL	220,209			
MCLEAN	ALLIN	4,053			
	BELLFLOWER	25,527			
	BLUE MOUND	15,134			
	CROPSEY	13,168			
	DALE	7,113			
	DALE DOWNS				
		2,765			
	FUNKS GROVE	14,750			
	LAWNDALE LEXINGTON	22,994 13,193			
		13,193			

		AMOUNT OF		
COUNTY	LOCAL AGENCY NAME	ASSISTANCE		LOCAL
	MARTIN	32,873		RD DIST
	WEST	32,093		RD DIST
	YATES	33,766		RD DIST RD DIST
	COUNTY TOTAL	217,429		
MENARD				CO
	RD DIST 01	22,417	MOULTRIE	
	RD DIST 02 RD DIST 03	29,442		DORA
	RD DIST 03 RD DIST 04	22,652 24,678		LOVING1 MARROV
	RD DIST 04 RD DIST 05	45,663		SULLIVA
	RD DIST 06	35,286		
	RD DIST 07	20,462		CO
	RD DIST 09	22,527	OGLE	550010
	RD DIST 10	18,469		BROOKV
	COUNTY TOTAL	241,596		EAGLE F
MERCER				
	ABINGTON	10,121		LYNNVIL
	DUNCAN	20,389		PINE CR
	ELIZA	41,858		WHITE R
	GREENE	8,588		WOOSU
	MILLERSBURG	25,002		со
	NEW BOSTON	31,781	PEORIA	00
	NORTH HENDERSON	26,021	FEORIA	MILLBRC
		6,478		
	PERRYTON PREEMPTION	19,141 12,933		CO
	RIVOLI	13,786	PERRY	00 UNUT
	SUEZ	5,765		CO UNIT
	COUNTY TOTAL	221,863		CO
MONROE		,	PIATT	00005
	RD DIST 01	18,808		GOOSE
	RD DIST 03	14,624		CO
	RD DIST 04	21,237	PIKE	
	RD DIST 05	3,467		ATLAS
	RD DIST 07	19,923		BARRY
	RD DIST 08	27,489		CHAMBE
	RD DIST 09 RD DIST 10	26,711 45,587		CINCINN DERRY
	-			DETROIT
MONTGON		177,846		FAIRMOU
	AUDUBON	34,564		FLINT
	BOIS D ARC	1,258		GRIGGS' HADLEY
	EAST FORK	18,590		HARDIN
	FILLMORE	51,952		KINDER
	GRISHAM	6,894		LEVEE
	PITMAN	16,181		MARTINS
	ROUNTREE	9,700		MONTEZ
	WALSHVILLE WITT	8,006 22,019		NEW SA
	COUNTY TOTAL	169,164		NEWBUF PEARL
MORGAN	SOURT TOTAL	103,104		PERRY
	RD DIST 01	18,311		PLEASA

LOCAL AGENCY NAME	AMOUNT OF ASSISTANCE
RD DIST 03 RD DIST 05 RD DIST 09 RD DIST 11	5,693 6,769 31,872 15,370
COUNTY TOTAL	78,015
DORA	26,067
MARROWBONE SULLIVAN	42,286 17,442 23,477
COUNTY TOTAL	109,272
BROOKVILLE EAGLE POINT LEAF RIVER LINCOLN LYNNVILLE PINE CREEK WHITE ROCK WOOSUNG COUNTY TOTAL	14,223 11,604 4,284 15,864 12,603 2,277 5,186 6,236 <b>72,277</b>
MILLBROOK	1,746
COUNTY TOTAL	1,746
CO UNIT RD DIST	238,355
COUNTY TOTAL	238,355
GOOSE CREEK	10,598
COUNTY TOTAL	10,598
ATLAS BARRY CHAMBERSBURG CINCINNATI DERRY DETROIT FAIRMOUNT FLINT GRIGGSVILLE HADLEY HARDIN KINDERHOOK LEVEE MARTINSBURG MONTEZUMA NEW SALEM NEWBURG PEARL PERRY PLEASANT HILL	35,029 19,172 28,126 22,337 26,221 16,248 29,396 12,345 16,556 32,979 26,776 22,927 23,397 31,688 25,851 28,073 11,533 18,576 27,712 18,073
	RD DIST 03 RD DIST 05 RD DIST 09 RD DIST 11 COUNTY TOTAL DORA LOVINGTON MARROWBONE SULLIVAN COUNTY TOTAL BROOKVILLE EAGLE POINT LEAF RIVER LINCOLN LYNNVILLE PINE CREEK WHITE ROCK WOOSUNG COUNTY TOTAL INCOLN LYNNVILLE PINE CREEK WHITE ROCK WOOSUNG COUNTY TOTAL INCOLN COUNTY TOTAL INCOLN

	2023 NEEDY TOWNSHI	PS	_	2023 NEEDY TOWNSH	IPS
COUNTY	LOCAL AGENCY NAME	AMOUNT OF ASSISTANCE	COUNTY	LOCAL AGENCY NAME	AI AS
	PLEASANT VALE	22,852		COUNTY TOTAL	
	ROSS	15,483			
	SPRING CREEK	26,889	SCHUYLEF	K BAINBRIDGE	
	COUNTY TOTAL	538,239		BIRMINGHAM	
POPE		,		BROOKLYN	
	CO UNIT RD DIST	254,425		BROWNING	
				BUENA VISTA	
	COUNTY TOTAL	254,425		CAMDEN	
PULASKI		400.000		FREDERICK	
	CO UNIT RD DIST	168,983		HICKORY	
	COUNTY TOTAL	168,983		HUNTSVILLE	
UTNAM				LITTLETON	
	MAGNOLIA	11,057		OAKLAND	
		· · · · · · · · · · · · · · · · · · ·		RUSHVILLE	
	COUNTY TOTAL	11,057		WOODSTOCK	
	rh RD DIST 01	00 175		COUNTY TOTAL	
	RD DIST 04	83,475 25,554	SCOTT		
	RD DIST 04	25,554		RD DIST 01	
	COUNTY TOTAL	109,029		RD DIST 02	
RICHLAN	0			RD DIST 03	
	CLAREMONT	48,651		RD DIST 04	
	DECKER	42,501		RD DIST 05	
	DENVER	41,638		RD DIST 06	
	GERMAN	42,882		RD DIST 07	
	MADISON	36,153		COUNTY TOTAL	
	NOBLE PRESTON	7,729 13,953	SHELBY		
		· · · · · · · · · · · · · · · · · · ·		ASH GROVE	
	COUNTY TOTAL	233,507		BIG SPRING	
OCK ISL		10 100		CLARKSBURG COLD SPRING	
	BUFFALO PRAIRIE DRURY	10,120 16,839		DRY POINT	
	EDGINGTON	5,359		FLAT BRANCH	
				HERRICK	
	COUNTY TOTAL	32,318		HOLLAND	
ALINE				LAKEWOOD	
	BRUSHY	23,453		OCONEE	
	CARRIER MILLS	20,979		OKAW	
	COTTAGE	23,741		PENN	
	EAST ELDORADO	31,312		PICKAWAY	
	GALATIA INDEPENDENCE	9,799 20,263		PRAIRIE	
	LONG BRANCH	20,203		RICHLAND	
	MOUNTAIN	20,794		RIDGE	
	RALEIGH	23,805		RURAL	
	RECTOR	17,482		SIGEL TODDS POINT	
	STONEFORT	13,399		TOWER HILL	
	TATE	18,101		_	
	COUNTY TOTAL	247,443	ST. CLAIR	COUNTY TOTAL	
SANGAMO			JI. CLAIR	LENZBURG	
	ILLIOPOLIS	2,163		_	
	ISLAND GROVE	1,762		COUNTY TOTAL	
		18,655	STARK		
	MAXWELL	3,793	I	ELMIRA	

AMOUNT OF ASSISTANCE

26,373

42,200 36,574 35,152 32,158 14,274 29,925 6,246 14,279 39,091 25,845 39,961 7,607 30,913

354,225

9,077 24,444 22,785 23,753 26,123 1,996 19,610 **127,788** 

> 32,021 21,167 21,048 35,557 14,491 27,866 13,621 9,770 29,258 9,319 11,976 13,543 24,866 36,620 8,987 28,802 29,801 3,193 9,562 20,991

402,459

6,252

6,252

25,335

COUNTY	LOCAL AGENCY NAME	AMOUNT OF ASSISTANCE	COUNTY
	ESSEX	11,243	
	GOSHEN	23,514	
	OSCEOLA	12,071	
	PENN	16,334	WASHINGTO
	VALLEY	8,034	
	WEST JERSEY	25,248	E
	COUNTY TOTAL	121,779	E
STEPHEN		121,770	
	LORAN	2,262	
	ONECO	9,702	
	RIDOTT	12,482	
	COUNTY TOTAL	24,446	F
TAZEWEL			F
	MALONE	18,846	F
	SPRING LAKE	11,261	\ \
	COUNTY TOTAL	30,107	
JNION	CO UNIT RD DIST	223,631	WAYNE
	COUNTY TOTAL	223,631	/ E
/ERMILIO			E
	BUTLER	36,448	E
	CARROLL	13,872	E
	ELWOOD	11,388	E
	GRANT	21,007	F
	LOVE	11,930	
	MCKENDREE	14,718	
	MIDDLEFORK	38,152	
	OAKWOOD	7,329	
	PILOT	25,489	
	SIDELL	14,938	
	SOUTH ROSS	20,520	
	VANCE	11,006	l I
	COUNTY TOTAL	226,797	(
VABASH		05 700	
	RD DIST 01 RD DIST 02	25,798	4
	RD DIST 02 RD DIST 03	29,416 20,120	
	RD DIST 03	35,182	WHITE
	RD DIST 04	38,172	E
	RD DIST 06	13,906	E
			E E
	COUNTY TOTAL	162,594	
WARREN			
	BERWICK	14,708	ŀ
	COLDBROOK	22,415	
	ELLISON	9,382	1
	FLOYD	15,538	6
	HALE	22,803	
	KELLY POINT PLEASANT	32,038	WHITESIDE
		29,098	
			(
	SPRING GROVE SUMNER	17,332 9,223	

	2020 NEEDT TOWNON	-
COUNTY	LOCAL AGENCY NAME	AMOUNT OF
	SWAN	34,615
	COUNTY TOTAL	207,152
WASHING		
	ASHLEY	7,691
	BEAUCOUP	2,398
	BOLO	6,050
	COVINGTON	6,896
	DUBOIS	2,117
	HOYLETON	34,887
	JOHANNISBURG	27,845
	OAKDALE	17,679
	OKAWVILLE	4,551
	PILOT KNOB	12,905
	PLUM HILL	19,874
	RICHVIEW	3,950
	VENEDY	3,971
	COUNTY TOTAL	150,814
WAYNE	COUNTFICIAL	150,014
WATNE	ARRINGTON	10,859
	BARNHILL	18,708
	BEDFORD	29,139
	BERRY	39,909
	BIG MOUND	29,501
	ELM RIVER	24,980
	FOUR MILE	43,341
	GARDEN HILL	26,552
	HICKORY HILL	46,913
	INDIAN PRAIRIE	40,913
	JASPER	28,786
	KEITH	
	LAMARD	45,190
	LEECH	37,595
		35,810
	MASSILON	24,547
	MT ERIE	50,825
	ORCHARD	42,537
	OREL	23,707
	ZIF _	22,590
	COUNTY TOTAL	629,187
WHITE		10.000
	BURNT PRAIRIE	46,632
	EMMA	65,847
	ENFIELD	35,971
	GRAY	23,759
	HAWTHORNE	17,495
	HERALDS PRAIRIE	44,111
	INDIAN CREEK	24,826
	MILL SHOALS	59,971
	PHILLIPS	45,303
	COUNTY TOTAL	363,915
WHITESID		
	CLYDE	14,953
	FENTON	16,065
	GENESEE	23,103

	2023 NEEDY TOWNSHI	PS		
COUNTY	LOCAL AGENCY NAME	AMOUNT OF ASSISTANCE	COUNTY	L
	HAHNAMAN	8,477		
	HUME	12,127		
	JORDAN	3,958		
	NEWTON	16,497		
	PORTLAND	15,261		
	TAMPICO	19,970		
	USTICK	6,049		
	COUNTY TOTAL	136,460		
WILL				
	WESLEY	5,238		
	COUNTY TOTAL	5,238		
WINNEBA	GO			
	BURRITT	6,807		
	HARRISON	4,194		
	SHIRLAND	4,098		
	COUNTY TOTAL	15,099		
WOODFO	RD			
	CAZENOVIA	2,880		
	CLAYTON	11,806		
	GREENE	17,481		
	LINN	27,553		
	PALESTINE	2,103	1	
	COUNTY TOTAL	61,823		
	GRAND TOTAL	16,824,100		

		AMOUNT OF
COUNTY	LOCAL AGENCY NAME	ASSISTANCE

COUNTY		ALLOTMENT
BOONE	BELVIDERE	19,356
BOONE	POPLAR GROVE	5,526
CHAMPAIGN	CHAMPAIGN	247,785
CHAMPAIGN	MAHOMET	57,664
CHAMPAIGN	SAVOY	43,770
COOK	BARTLETT	37,987
COOK	BERWYN	69,295
COOK	BRIDGEVIEW	29,613
COOK	COUNTRYSIDE	17,973
COOK	GLENVIEW	137,022
COOK	HARWOOD HEIGHTS	18,963
COOK	HOFFMAN ESTATES	65,605
COOK	INVERNESS	12,292
COOK	JUSTICE	5,093
COOK	LEMONT	53,523
COOK	LINCOLNWOOD	32,618
COOK	LYNWOOD	11,358
COOK	LYONS	12,558
COOK	MATTESON	20,114
COOK	MELROSE PARK	10,613
COOK	MORTON GROVE	69,893
COOK	NORTH RIVERSIDE	24,054
COOK	NORTHBROOK	80,175
COOK	NORTHFIELD	13,001
COOK	OAK PARK	113,677
COOK	ORLAND PARK	100,603
COOK	PALATINE	52,103
COOK	PALOS HILLS	41,433
COOK	PARK RIDGE	87,279
COOK	SCHAUMBURG	177,184
COOK	SOUTH BARRINGTON	16,368
COOK	STICKNEY	14,177
COOK	STREAMWOOD	32,529
COOK	TINLEY PARK	38,559
COOK	WESTERN SPRINGS	27,908
COOK	WHEELING	71,483
СООК	WILLOW SPRINGS	13,149
DEKALB	GENOA	7,528
DEKALB	SANDWICH	2,626
DEKALB	SYCAMORE	41,746
DUPAGE	BURR RIDGE	25,052
DUPAGE	CLARENDON HILLS	14,646
DUPAGE	DOWNERS GROVE	102,953
DUPAGE	GLEN ELLYN	59,330
DUPAGE	ITASCA	29,244
DUPAGE	LISLE	64,523
DUPAGE	NAPERVILLE	317,584
DUPAGE	WILLOWBROOK	24,538

FY	2023 HIGH GROWTH CIT	IES
COUNTY	MUNICIPALITY	
DUPAGE	WINFIELD	26,437
DUPAGE	WOODRIDGE	59,884
FAYETTE	VANDALIA	16,565
GRUNDY	COAL CITY	8,216
GRUNDY	MINOOKA	53,311
GRUNDY	MORRIS	25,605
JERSEY	JERSEYVILLE	5,321
KANE	BATAVIA	26,753
KANE	CAMPTON HILLS	5,192
KANE	CARPENTERSVILLE	43,717
KANE	ELBURN	18,801
KANE	ELGIN	259,551
KANE	GILBERTS	41,286
KANE	HAMPSHIRE	54,330
KANE	MONTGOMERY	60,442
KANE	NORTH AURORA	51,294
KANE	PINGREE GROVE	139,950
KANE	SOUTH ELGIN	65,218
KANE	ST CHARLES	34,797
KANE	SUGAR GROVE	15,344
KANE	WEST DUNDEE	15,431
KANKAKEE	BOURBONNAIS	7,408
KANKAKEE	MANTENO	9,159
KENDALL	OSWEGO	128,014
KENDALL	PLANO	33,660
KENDALL	YORKVILLE	123,724
	ANTIOCH	18,601
	BEACH PARK	27,558
	DEERFIELD	40,417
	FOX LAKE	19,636
LAKE	GRAYSLAKE	
	GURNEE	27,296 16,983
LAKE	HAWTHORN WOODS	40,010
LAKE		
	LAKE VILLA LAKE ZURICH	8,565
		22,210
	LINCOLNSHIRE	22,578
		12,871
	LONG GROVE	15,385
		14,736
	ROUND LAKE	27,958
	ROUND LAKE PARK	11,420
	VERNON HILLS	64,962
LAKE	VOLO	77,048
LAKE	WAUCONDA	24,504
LAKE	ZION	29,545
MACON	MT ZION	10,037
MADISON	EDWARDSVILLE	82,232
MADISON	GLEN CARBON	33,768

#### **FY 2023 HIGH GROWTH CITIES**

FY	2023	HIGH	GROWTH	CITIES

FY 2	<u>023 HIGH GROWTH CIT</u>	IES	
COUNTY	MUNICIPALITY	ALLOTMENT	COUNTY
MADISON	GODFREY	13,973	WILLIAMS
MADISON	HIGHLAND	11,392	WILLIAMS
MADISON	MARYVILLE	24,388	WINNEBA
MADISON	TROY	34,593	WINNEBA
MCHENRY	ALGONQUIN	21,404	WINNEBA
MCHENRY	CARY	7,566	WINNEBA
MCHENRY	CRYSTAL LAKE	28,913	WINNEBA
MCHENRY	HARVARD	9,768	WOODFC
MCHENRY	HUNTLEY	103,928	Grand To
MCHENRY	JOHNSBURG	6,628	Granu 10
MCHENRY	LAKE IN THE HILLS	28,778	
MCHENRY	LAKEMOOR	9,729	
MCHENRY	MARENGO	5,636	
MCHENRY	MCHENRY	29,772	
MCHENRY	WOODSTOCK	44,251	
MCLEAN	BLOOMINGTON	123,160	
MCLEAN	NORMAL	56,995	
MONROE	COLUMBIA	39,527	
MONROE	WATERLOO	37,538	
PIATT	MONTICELLO	14,567	
ROCK ISLAND	SILVIS	19,502	
SANGAMON	СНАТНАМ	78,106	
ST. CLAIR	FAIRVIEW HEIGHTS	8,093	
ST. CLAIR	MASCOUTAH	36,860	
ST. CLAIR	O'FALLON	120,824	
ST. CLAIR	SHILOH	46,013	
ST. CLAIR	SWANSEA	35,369	
TAZEWELL	MORTON	35,687	
TAZEWELL	WASHINGTON	36,598	
WILL	BOLINGBROOK	84,809	
WILL	BRAIDWOOD	6,136	
WILL	CHANNAHON	31,427	
WILL	CREST HILL	11,637	
WILL	CRETE	12,879	
WILL	FRANKFORT	75,829	
WILL	HOMER GLEN	31,237	
WILL	JOLIET	212,516	
WILL	LOCKPORT	53,496	
WILL	MANHATTAN	61,132	
WILL	MOKENA	45,010	
WILL	MONEE	4,580	
WILL	NEW LENOX	89,417	
WILL	PLAINFIELD	159,148	
WILL	ROMEOVILLE	43,134	
WILL	SHOREWOOD	75,029	
WILL	UNIVERSITY PARK	7,358	
WILL	WILMINGTON	4,215	
WILLIAMSON	CARTERVILLE	13,563	
L	1		

COUNTY	MUNICIPALITY	ALLOTMENT	
WILLIAMSON	HERRIN	8,788	
WILLIAMSON	MARION	8,995	
WINNEBAGO	LOVES PARK	9,598	
WINNEBAGO	MACHESNEY PARK	10,273	
WINNEBAGO	ROCKTON	11,666	
WINNEBAGO	ROSCOE	15,168	
WINNEBAGO	SOUTH BELOIT	9,987	
WOODFORD	EUREKA	3,609	

otal:

\$6,720,000.00