# DISTRICT 1 **OVERVIEW**

FY 2024-2029

#### **6** COUNTIES

COOK

LAKE

 DUPAGE
 MCHENRY KANE

WILL

**2,712** MILES OF HIGHWAYS

**1.454** BRIDGES

55 MILLION VEHICLE MILES OF TRAVEL DAILY

**\$6.6 BILLION** FOR IMPROVEMENTS DURING FY 2024-2029

## MAJOR DISTRICT HIGHWAY PROJECTS BY COUNTY

- I-190 from Bessie Coleman Drive to I-90 (Kennedy Expressway): \$611.5 million for reconstruction and construction of auxiliary lanes, construction of auxiliary lanes and additional ramps from Bessie Coleman Drive to I-90, improving safety and access to O'Hare International Airport in Chicago and Rosemont.
- I-290 Corridor: \$366 million for bridge replacement and/or rehabilitation from Mannheim Road to Racine Avenue.
- Illinois 53: \$111.4 million for twelve new bridge decks, three bridge superstructure replacements and other improvements from U.S. 12 to Illinois 62 in Arlington Heights, Palatine and Rolling Meadows.
- Illinois 43: \$91.3 million to construct railroad grade separation at 65th Street in Bedford Park.
- U.S. 12/20/45 (95th Street): \$81.7 million for several bridge replacements, intersection reconstruction and additional improvements at Stony Island Avenue
- Pershing Road: \$54 million for bridge replacement at Racine Avenue and CN Railroad in Chicago.
- I-90/94: \$42.4 million for bridge deck overlays, bridge joint replacements and repairs, bridge approach roadwork, patching and other improvements from I-94 to Hubbard Street in Chicago.
- I-55: \$37.9 million for bridge replacement at Illinois 43 in Forest View.
- I-80: \$29.2 million for bridge replacement at I-294 in Hazel Crest.
- Ida B Wells Drive: \$26.7 million for bridge superstructure replacement, superstructure rehabilitation and new bridge deck at the old post office in Chicago.
- Willow Road: \$22 million for reconstruction, intersection improvements and construction of additional lanes from east of Des Plaines River to Waterview Drive in Glenview and Prospect Heights.
- Rand Road: \$15.6 million for bridge replacement and ADA improvements at Des Plaines River.
- Illinois 43: \$14.6 million for bridge superstructure rehabilitation and bridge repair at Sanitary and Ship Canal in Forest View.

#### **DUPAGE**

Illinois 56 corridor improvements: \$39.9 million for a new bridge, reconstruction and construction of additional lanes from west of Illinois 53 to west of I-355, and at Illinois 53.

#### KANE

- U.S. 20: \$124.5 million for bridge replacements, construction of auxiliary lanes and other improvements from west of Randall Road to east of Shales Parkway in Elgin.
- Illinois 47/U.S. 30: \$70.6 million to improve 4.3 miles with bridge replacements, reconstruction and additional lanes, as well as other improvements from Cross Street to south of Galena Road in Sugar Grove and Yorkville.
- U.S. 20: \$59.4 million for interchange reconstruction, retaining walls and bridge replacement at Shales Parkway in Elgin.

#### **LAKE**

- Illinois 60/Illinois 83: \$142 million for reconstruction and additional lanes, as well as construction of a railroad grade separation from Illinois 176 (Maple Avenue) to CN Railroad in Mundelein.
- Illinois 131: \$87.5 million to improve 2.5 miles with reconstruction and additional lanes from Wadsworth Road to Sunset Avenue in Beach Park.
- U.S. 41: \$84.1 million for interchange reconstruction, auxiliary lanes, ped/bike improvements, bridge installation and pump station at Illinois 176 in Lake Bluff.
- U.S. 45: \$28.2 million for construction of additional lanes and reconstruction of 2 miles from Illinois 132 to Washington Street.
- Illinois 120: \$28.8 million for reconstruction and additional lanes from Ashford Lane to U.S. 45 in Grayslake.

#### **MCHENRY**

- Illinois 31: \$106 million for reconstruction and construction of additional lanes for 6.3 miles, drainage improvements, traffic signal modernization, ADA improvements and other improvements from south of Illinois 120 to north of Illinois 176 in McHenry, Prairie Grove and Crystal Lake.
- Illinois 47: \$88.2 million total investment. (\$41.9 million for reconstruction and additional lanes, as well as intersection improvements, from north of Illinois 120 to U.S. 14 in Woodstock. \$46.3 million for intersection reconstruction at Illinois 176 (north and south junctions) and at Pleasant Valley Road.)
- Barrington Road: \$18.6 million for reconstruction and construction of additional lanes for 1.5 miles from Illinois 62 to Central Road in South Barrington.

#### WILL

- I-80 from Ridge Road to U.S. 30: Total \$1.1 billion investment to rebuild critical freight corridor and improve safety in high-growth area. Multiple bridge replacements, including aging, obsolete structures over the Des Plaines River. Capacity enhancements include auxiliary lanes and shoulders in Joliet, New Lenox and Minooka.
- I-55: \$200.9 million for bridge replacements and construction of interchanges at Airport Road/Lockport Road and at Illinois 126 in Romeoville.
- I-55: \$143.7 million for interchange reconstruction and bridge replacement at Lorenzo Road and at Illinois 129. Auxiliary lanes and resurfacing from Illinois 129 to Lorenzo and reconstruction of the frontage roads between Kavanaugh and Lorenzo roads.
- U.S. 52: \$90.4 million for reconstruction and construction of additional lanes from River Road to Houbolt Road in Joliet and Shorewood.
- Illinois 53/U.S. 52: \$45.5 million for intersection improvements from Patterson Road to Arsenal Road in Joliet, Elwood and Wilmington.



#### **COOK COUNTY**

FY 2024-2029

PROPOSED HIGHWAY IMPROVEMENT PROGRAM

### State Highways

Route / Street	Location	Improvements	Est. Cost	City	M	P Years
		TAMP Category			Pas	st Current
I 55	CASS AVE TO 0.5 MI E OF ILL 171	BRIDGE PAINTING RR FLAGGER	\$2,300,000	HODGKINS SUMMIT DARIEN	6	2025-2029
		PRESERVATION - BRIDGES				
I 55 (EASTBOUND) STEVENSON EXPWY	WOLF RD TO CHINATOWN FEEDER RAMPS	BRIDGE DECK OVERLAY BRIDGE JOINT REPLACE/REPAIR	\$35,000,000	CHICAGO INDIAN HEAD PARK HODGKINS SUMMIT	2	2025-2029
		PRESERVATION - BRIDGES				
I 55	WOLF RD TO CHINATOWN FEEDER RAMPS	P.E. (PHASE II)	\$1,000,000	CHICAGO	2	2024
		PRESERVATION - BRIDGES				
l 55	WOLF RD TO CHINATOWN FEEDER RAMPS	P.E. (PHASE II)	\$2,738,000	CHICAGO	2	2025-2029
		PRESERVATION - BRIDGES				
I 55 STEVENSON EXPWY	WOLF RD TO CHINATOWN FEEDER RAMPS	CONSTRUCTION ENGINEERING	\$6,844,000	CHICAGO	2	2025-2029
		PRESERVATION - BRIDGES				

### District 1

### State Highways

	Improvements	Est. Cost	City	IVI T	P Years
	TAMP Category			Pas	t Current
WOLF RD TO CHINATOWN FEEDER RAMPS	BRIDGE DECK OVERLAY BRIDGE JOINT REPLACE/REPAIR	\$45,626,000	CHICAGO INDIAN HEAD PARK BURR RIDGE HODGKINS SUMMIT	2	2025-2029
	PRESERVATION - BRIDGES	]			
AT ILL 43 (HARLEM AVE) (OVERHEAD)	BRIDGE REPLACEMENT ADA IMPROVEMENTS	\$30,680,000	FOREST VIEW	3	2025-2029
ILLINOIS SPECIAL BRIDGE PROGRAM PROJECT.					
	RECONSTRUCTION - BRIDGES	]	Structure Information	Truck	Det NUIC
			0160316 35,800	4	Y
AT ILL 43 (HARLEM AVE)	P.E. (PHASE II)	\$2,915,000	FOREST VIEW	3	2024
ILLINOIS SPECIAL BRIDGE PROGRAM PROJECT.					
	RECONSTRUCTION - BRIDGES				
AT ILL 43 (HARLEM AVE)	LAND ACQUISITION	\$290,000	FOREST VIEW	3	2024
ILLINOIS SPECIAL BRIDGE PROGRAM PROJECT.	RECONSTRUCTION - BRIDGES				
	AT ILL 43 (HARLEM AVE) (OVERHEAD)  ILLINOIS SPECIAL BRIDGE PROGRAM PROJECT.  AT ILL 43 (HARLEM AVE)  ILLINOIS SPECIAL BRIDGE PROGRAM PROJECT.  AT ILL 43 (HARLEM AVE)	WOLF RD TO CHINATOWN FEEDER RAMPS  BRIDGE DECK OVERLAY BRIDGE JOINT REPLACE/REPAIR  PRESERVATION - BRIDGES  AT ILL 43 (HARLEM AVE) (OVERHEAD)  BRIDGE REPLACEMENT ADA IMPROVEMENTS  ILLINOIS SPECIAL BRIDGE PROGRAM PROJECT.  RECONSTRUCTION - BRIDGES  AT ILL 43 (HARLEM AVE)  P.E. (PHASE II)  ILLINOIS SPECIAL BRIDGE PROGRAM PROJECT.  RECONSTRUCTION - BRIDGES  AT ILL 43 (HARLEM AVE)  LAND ACQUISITION  ILLINOIS SPECIAL BRIDGE PROGRAM PROJECT.	WOLF RD TO CHINATOWN FEEDER RAMPS  BRIDGE DECK OVERLAY BRIDGE JOINT REPLACE/REPAIR  PRESERVATION - BRIDGES  AT ILL 43 (HARLEM AVE) (OVERHEAD) BRIDGE REPLACEMENT ADA IMPROVEMENTS  ### Style="color: red;">\$30,680,000  ### ADA IMPROVEMENTS  ### ADA IMPROVEMENTS  AT ILL 43 (HARLEM AVE)  ### P.E. (PHASE II)  \$2,915,000  ### ILLINOIS SPECIAL BRIDGE PROGRAM PROJECT.  RECONSTRUCTION - BRIDGES  AT ILL 43 (HARLEM AVE)  ### LAND ACQUISITION \$290,000  ### ILLINOIS SPECIAL BRIDGE PROGRAM PROJECT.	BRIDGE DECK OVERLAY BRIDGE JOINT REPLACE/REPAIR  S45,626,000 CHICAGO INDIAN HEAD PARK BURR RIDGE HODGKINS SUMMIT  AT ILL 43 (HARLEM AVE) (OVERHEAD) BRIDGE REPLACEMENT ADA IMPROVEMENTS  RECONSTRUCTION - BRIDGES  Structure Information Sit Number AADT 0160316 35,800  AT ILL 43 (HARLEM AVE)  P.E. (PHASE II)  \$2,915,000 FOREST VIEW  AT ILL 43 (HARLEM AVE)  LAND ACQUISITION \$290,000 FOREST VIEW  ILLINOIS SPECIAL BRIDGE PROGRAM PROJECT.	BRIDGE DECK OVERLAY BRIDGE DECK OVERLAY BRIDGE DECK OVERLAY BRIDGE JOINT REPLACE/REPAIR  AT ILL 43 (HARLEM AVE) (OVERHEAD)  BRIDGE REPLACEMENT ADA IMPROVEMENTS  BRIDGE REPLACEMENT S30,680,000 FOREST VIEW 3  BRIDGE REPLACEMENT S40,680,000 FOREST VIEW 3  BRIDGE DECK OVERLAY S45,626,000 FOREST VIEW 3

#### **State Highways**

Route / Street	Location	Improvements	Est. Cost	City	MYP	ears/
	·	TAMP Category			Past C	urrent
I 55 STEVENSON EXPWY	AT ILL 43 (HARLEM AVE)	CONSTRUCTION ENGINEERING	\$4,020,000	FOREST VIEW	3 202	25-2029
	ILLINOIS SPECIAL BRIDGE PROGRAM PROJECT.					
		RECONSTRUCTION - BRIDGES				
I 55 STEVENSON EXPWY	AT ILL 50 (CICERO AVE)	BRIDGE REPLACEMENT	\$52,100,000	STICKNEY	2 202	25-2029
	ILLINOIS SPECIAL BRIDGE PROGRAM PROJECT.					
		RECONSTRUCTION - BRIDGES		Structure Information Str Number AADT	Truck Pct	NHS
				0160016 64,100	10	Υ
				0160017 64,100	10	Υ
				0160018 64,100	10	Υ
				0160019 70,450	8	Υ
I 55 STEVENSON EXPWY	AT ILL 50 (CICERO AVE)	P.E. (PHASE II)	\$1,850,000	STICKNEY	2	2024
	ILLINOIS SPECIAL BRIDGE PROGRAM PROJECT.					
		RECONSTRUCTION - BRIDGES				
I 55 STEVENSON EXPWY	AT ILL 50 (CICERO AVE)	P.E. (PHASE II)	\$1,850,000	STICKNEY	1 202	25-2029
	ILLINOIS SPECIAL BRIDGE PROGRAM PROJECT.	RECONSTRUCTION - BRIDGES				

### State Highways

Location	Improvements	Est. Cost	City	MYP	Years
	TAMP Category			Past	Current
AT ILL 50 (CICERO AVE)	LAND ACQUISITION	\$840,000	STICKNEY	1 2	2025-2029
ILLINOIS SPECIAL BRIDGE PROGRAM PROJECT.					
	RECONSTRUCTION - BRIDGES				
AT ILL 50 (CICERO AVE)	CONSTRUCTION ENGINEERING	\$7,900,000	STICKNEY	2 2	2025-2029
ILLINOIS SPECIAL BRIDGE PROGRAM PROJECT.					
	RECONSTRUCTION - BRIDGES				
AT BRC RR 0.3 MI E OF ILL 50	BRIDGE REPLACEMENT	\$21,000,000	CHICAGO	2 2	2025-2029
ILLINOIS SPECIAL BRIDGE PROGRAM PROJECT.					
	RECONSTRUCTION - BRIDGES				
					ct NHS Y
					Y
AT BRC RR 0.3 MI E OF ILL 50	P.E. (PHASE II)	\$1,575,000	CHICAGO	2	2024
ILLINOIS SPECIAL BRIDGE PROGRAM PROJECT.					
	RECONSTRUCTION - BRIDGES				
AT BRC RR 0.3 MI E OF ILL 50	P.E. (PHASE II)	\$1,575,000	CHICAGO	1 2	2025-2029
	RECONSTRUCTION - BRIDGES				
	AT ILL 50 (CICERO AVE)  ILLINOIS SPECIAL BRIDGE PROGRAM PROJECT.  AT ILL 50 (CICERO AVE)  ILLINOIS SPECIAL BRIDGE PROGRAM PROJECT.  AT BRC RR 0.3 MI E OF ILL 50  ILLINOIS SPECIAL BRIDGE PROGRAM PROJECT.  AT BRC RR 0.3 MI E OF ILL 50  ILLINOIS SPECIAL BRIDGE PROGRAM PROJECT.	AT ILL 50 (CICERO AVE)  ILLINOIS SPECIAL BRIDGE PROGRAM PROJECT.  RECONSTRUCTION - BRIDGES  AT ILL 50 (CICERO AVE)  CONSTRUCTION ENGINEERING  ILLINOIS SPECIAL BRIDGE PROGRAM PROJECT.  RECONSTRUCTION - BRIDGES  AT BRC RR 0.3 MI E OF ILL 50  BRIDGE REPLACEMENT  ILLINOIS SPECIAL BRIDGE PROGRAM PROJECT.  RECONSTRUCTION - BRIDGES  AT BRC RR 0.3 MI E OF ILL 50  P.E. (PHASE II)  ILLINOIS SPECIAL BRIDGE PROGRAM PROJECT.  RECONSTRUCTION - BRIDGES  AT BRC RR 0.3 MI E OF ILL 50  P.E. (PHASE II)  P.E. (PHASE II)	AT ILL 50 (CICERO AVE)  LAND ACQUISITION \$840,000  ILLINOIS SPECIAL BRIDGE PROGRAM PROJECT.  RECONSTRUCTION - BRIDGES  AT ILL 50 (CICERO AVE)  CONSTRUCTION ENGINEERING \$7,900,000  ILLINOIS SPECIAL BRIDGE PROGRAM PROJECT.  RECONSTRUCTION - BRIDGES  AT BRC RR 0.3 MI E OF ILL 50  BRIDGE REPLACEMENT \$21,000,000  ILLINOIS SPECIAL BRIDGE PROGRAM PROJECT.  RECONSTRUCTION - BRIDGES  AT BRC RR 0.3 MI E OF ILL 50  P.E. (PHASE II) \$1,575,000  AT BRC RR 0.3 MI E OF ILL 50  P.E. (PHASE II) \$1,575,000	AT ILL 50 (CICERO AVE)  LAND ACQUISITION \$840,000 STICKNEY  LAND ACQUISITION \$840,000 STICKNEY  RECONSTRUCTION - BRIDGES  AT ILL 50 (CICERO AVE)  CONSTRUCTION ENGINEERING \$7,900,000 STICKNEY  RECONSTRUCTION - BRIDGES  AT BRC RR 0.3 MI E OF ILL 50 BRIDGE PROGRAM PROJECT.  RECONSTRUCTION - BRIDGES  STRUCTURE Information SIT Number ADDT 0160018 64,100 0160019 70,450  AT BRC RR 0.3 MI E OF ILL 50 P.E. (PHASE II) \$1,575,000 CHICAGO  LLINOIS SPECIAL BRIDGE PROGRAM PROJECT.  RECONSTRUCTION - BRIDGES  AT BRC RR 0.3 MI E OF ILL 50 P.E. (PHASE II) \$1,575,000 CHICAGO  AT BRC RR 0.3 MI E OF ILL 50 P.E. (PHASE II) \$1,575,000 CHICAGO	AT ILL 50 (CICERO AVE)  LAND ACQUISITION \$840,000 STICKNEY 1 2  ILLINOIS SPECIAL BRIDGE PROGRAM PROJECT.  RECONSTRUCTION - BRIDGES  AT ILL 50 (CICERO AVE)  CONSTRUCTION ENGINEERING \$7,900,000 STICKNEY 2 2  ILLINOIS SPECIAL BRIDGE PROGRAM PROJECT.  RECONSTRUCTION - BRIDGES  AT BRC RR 0.3 MI E OF ILL 50 BRIDGE REPLACEMENT \$21,000,000 CHICAGO 2 2  ILLINOIS SPECIAL BRIDGE PROGRAM PROJECT.  RECONSTRUCTION - BRIDGES  Structure Information SIX Number AADT Truck Profession 10 (160018) 64,100 10 (160018) 70,450 8  AT BRC RR 0.3 MI E OF ILL 50 P.E. (PHASE II) \$1,575,000 CHICAGO 2  ILLINOIS SPECIAL BRIDGE PROGRAM PROJECT.  RECONSTRUCTION - BRIDGES  AT BRC RR 0.3 MI E OF ILL 50 P.E. (PHASE II) \$1,575,000 CHICAGO 1 2

### State Highways

Route / Street	Location	Improvements	Est. Cost	City	MYP Years
		TAMP Category			Past Current
I 55 STEVENSON EXPWY	AT BRC RR 0.3 MI E OF ILL 50	UTILITY ADJUSTMENT	\$400,000	CHICAGO	1 2025-2029
	ILLINOIS SPECIAL BRIDGE PROGRAM PROJECT.				
		RECONSTRUCTION - BRIDGES			
I 55 STEVENSON EXPWY	AT BRC RR 0.3 MI E OF ILL 50	CONSTRUCTION ENGINEERING	\$3,150,000	CHICAGO	2 2025-2029
	ILLINOIS SPECIAL BRIDGE PROGRAM PROJECT.				
		RECONSTRUCTION - BRIDGES			
I 55 STEVENSON EXPWY	OVER WESTERN AVE VIADUCT	BRIDGE DECK OVERLAY	\$15,800,000	CHICAGO	2 2025-2029
	ILLINOIS SPECIAL BRIDGE PROGRAM PROJECT.				
		PRESERVATION - BRIDGES			
I 55 STEVENSON EXPWY	OVER WESTERN AVE VIADUCT	P.E. (PHASE II)	\$2,418,000	CHICAGO	2 2025-2029
	ILLINOIS SPECIAL BRIDGE PROGRAM PROJECT.				
		PRESERVATION - BRIDGES			
I 55 STEVENSON EXPWY	OVER WESTERN AVE VIADUCT	CONSTRUCTION ENGINEERING	\$2,800,000	CHICAGO	2 2025-2029
	ILLINOIS SPECIAL BRIDGE PROGRAM PROJECT.	PRESERVATION - BRIDGES	]		

#### **State Highways**

Route / Street	Location	Improvements	Est. Cost	City	MYP Years
		TAMP Category			Past Current
I 55 (EASTBOUND)	AT DAMEN AVE & 4 RAMPS	BRIDGE DECK OVERLAY BRIDGE JOINT REPLACE/REPAIR	\$10,540,000	CHICAGO	1 2025-2029
	ILLINOIS SPECIAL BRIDGE PROGRAM PROJECT.				
		PRESERVATION - BRIDGES			
I 55 STEVENSON EXPWY	AT DAMEN AVE AND 4 RAMPS	P.E. (PHASE II)	\$3,000,000	CHICAGO	1 2025-2029
	ILLINOIS SPECIAL BRIDGE PROGRAM PROJECT.				
		PRESERVATION - BRIDGES			
I 55 STEVENSON EXPWY	AT DAMEN AVE & 4 RAMPS	CONSTRUCTION ENGINEERING	\$1,660,000	CHICAGO	1 2025-2029
	ILLINOIS SPECIAL BRIDGE PROGRAM PROJECT.				
		PRESERVATION - BRIDGES			
I 55 STEVENSON EXPWY	ELEVATED OVER ASHLAND AVE VIADUCT (EB)	BRIDGE DECK OVERLAY BRIDGE JOINT REPLACE/REPAIR	\$10,540,000	CHICAGO	1 2025-2029
	ILLINOIS SPECIAL BRIDGE PROGRAM PROJECT.				
		PRESERVATION - BRIDGES	]		
I 55 STEVENSON EXPWY	ELEVATED OVER ASHLAND AVE VIADUCT (EB)	P.E. (PHASE II)	\$4,000,000	CHICAGO	1 2025-2029
	ILLINOIS SPECIAL BRIDGE PROGRAM PROJECT.				
		PRESERVATION - BRIDGES			

#### **State Highways**

Route / Street	Location	Improvements	Est. Cost	City	MYP Years
		TAMP Category			Past Current
I 55	ELEVATED OVER ASHLAND AVE VIADUCT (EB)	CONSTRUCTION ENGINEERING	\$1,660,000	CHICAGO	1 2025-2029
	ILLINOIS SPECIAL BRIDGE PROGRAM PROJECT.				
		PRESERVATION - BRIDGES			
I 55 STEVENSON EXPWY	WB ELEVATED OVER ASHLAND AVE VIADUCT	BRIDGE DECK OVERLAY BRIDGE JOINT REPLACE/REPAIR	\$9,920,000	CHICAGO	1 2025-2029
	ILLINOIS SPECIAL BRIDGE PROGRAM PROJECT.				
		PRESERVATION - BRIDGES			
I 55 STEVENSON EXPWY	ELEVATED OVER ASHLAND AVE VIADUCT (WB)	P.E. (PHASE II)	\$1,290,000	CHICAGO	1 2025-2029
	ILLINOIS SPECIAL BRIDGE PROGRAM PROJECT.				
		PRESERVATION - BRIDGES			
I 55	ELEVATED OVER ASHLAND AVE VIADUCT (WB)	CONSTRUCTION ENGINEERING	\$1,580,000	CHICAGO	1 2025-2029
	ILLINOIS SPECIAL BRIDGE PROGRAM PROJECT.				
		PRESERVATION - BRIDGES			

### District 1

### State Highways

Route / Street	Location	Improvements	Est. Cost	City	MYP Years
		TAMP Category			Past Current
I 57	WILL CO LINE / STEGER RD TO US 6 (159TH ST) Miles = 9.83	SMART OVERLAY	\$13,000,000	MATTESON RICHTON PARK COUNTRY CLUB HILLS MARKHAM OAK FOREST	3 <b>2024</b>
		PRESERVATION - PAVEMENTS			
I 57	AT VOLLMER RD (OVERHEAD)	BRIDGE SUPERSTRUCTURE REPLACE	\$7,000,000	MATTESON	2 2025-2029
		REHABILITATION - BRIDGES		Structure Information Str Number AADT 0161098 17,200	Truck Pct NHS 2 N
I 57	AT VOLLMER RD (OVERHEAD)	P.E. (PHASE I)	\$120,000	MATTESON	1 2024
		REHABILITATION - BRIDGES			
I 57	AT VOLLMER RD (OVERHEAD)	P.E. (PHASE II)	\$910,000	MATTESON	2 2025-2029
		REHABILITATION - BRIDGES			
I 57	AT VOLLMER RD (OVERHEAD)	CONSTRUCTION ENGINEERING	\$1,050,000	MATTESON	2 2025-2029
		REHABILITATION - BRIDGES			

### District 1

### State Highways

Route / Street	Location	Improvements	Est. Cost	City	MYP Years
		TAMP Category			Past Current
I 57	AT FLOSSMOOR RD (OVERHEAD)	BRIDGE NEW DECK	\$6,940,000		2 2025-2029
		REHABILITATION - BRIDGES		Structure Information Str Number AADT	Truck Pct NHS
				0161099 3,550	3 N
l 57	AT FLOSSMOOR RD (OVERHEAD)	P.E. (PHASE I)	\$100,000		1 2024
		REHABILITATION - BRIDGES			
I 57	AT FLOSSMOOR RD (OVERHEAD)	P.E. (PHASE II)	\$900,000		2 2025-2029
		REHABILITATION - BRIDGES			
l 57	AT FLOSSMOOR RD (OVERHEAD)	CONSTRUCTION ENGINEERING	\$975,000		2 2025-2029
		REHABILITATION - BRIDGES			
I 57	AT 183RD ST (OVERHEAD)	BRIDGE REPLACEMENT	\$3,690,000	COUNTRY CLUB HILLS	2 2025-2029
		RECONSTRUCTION - BRIDGES		Structure Information Str Number AADT	Truck Pct NHS
				0160583 7,850	4 N

#### District 1

#### **State Highways**

Route / Street	Location	Improvements	Est. Cost	City	MYP Years
		TAMP Category			Past Current
I 57	AT 183RD ST (OVERHEAD)	P.E. (PHASE I)	\$100,000	COUNTRY CLUB HILLS	1 2024
		RECONSTRUCTION - BRIDGES	]		
I 57	AT 183RD ST (OVERHEAD)	P.E. (PHASE II)	\$540,000	COUNTRY CLUB HILLS	1 2025-2029
		RECONSTRUCTION - BRIDGES			
I 57	AT US 6 (159TH ST) (OVERHEAD)	BRIDGE NEW DECK BRIDGE WIDENING BRIDGE REPAIR	\$7,000,000	MARKHAM	8 2025-2029
		REHABILITATION - BRIDGES	]	Structure Information	
			1	<u>Str Number AADT</u> 0161013 24,200	Truck Pct NHS 3 Y
-				0101013 24,200	J 1
I 57	AT US 6 (159TH ST) (OVERHEAD)	CONSTRUCTION ENGINEERING	\$1,100,000	MARKHAM	2 2025-2029
		REHABILITATION - BRIDGES	1		
		RENABILITATION - BRIDGES			
I 57	S OF I-294 (TRI-STATE TOLLWAY) TO ILL 1 (HALSTED ST)	CONSTRUCTION ENGINEERING	\$1,000,000	MARKHAM POSEN DIXMOOR RIVERDALE BLUE ISLAND CALUMET PARK CHICAGO	1 2024
		REHABILITATION - PAVEMENTS	]		
			=		

### District 1

### State Highways

Route / Street	Location	Improvements	Est. Cost	City	MYP Years
	•	TAMP Category		·	Past Current
I 57	AT I-294 (TRI-STATE TOLLWAY)	INTERCHANGE (NEW)	\$5,800,000	MARKHAM	11 <b>2024</b>
		MISCELLANEOUS IMPROVEMENTS		Structure Information Str Number AADT	Truck Pct NHS
				0161251 97,400	4 Y
				0161252 97,400	4 Y
I 57	AT I-294 (TRI-STATE TOLLWAY)	INTERCHANGE (NEW)	\$5,000,000	MARKHAM	1 2025-2029
		MISCELLANEOUS IMPROVEMENTS			
I 57	AT I-294 (TRI-STATE TOLLWAY)	INTERCHANGE (NEW)	\$5,000,000	MARKHAM	1 2025-2029
		MISCELLANEOUS IMPROVEMENTS			
I 57 DAN RYAN EXPWY	AT PARNELL AVE (OVERHEAD)	BRIDGE SUPERSTRUCTURE REPLACE BRIDGE NEW DECK ADA IMPROVEMENTS	\$5,500,000	CHICAGO	7 2024
		REHABILITATION - BRIDGES		Structure Information	
				Str Number         AADT           0162029         500	Truck Pct NHS 3 N
I 80	AT ILL 43 (HARLEM AVE) (OVERHEAD)	BRIDGE NEW DECK BRIDGE REPAIR	\$4,000,000	TINLEY PARK	3 2025-2029
		REHABILITATION - BRIDGES		Structure Information	
				Str Number AADT	Truck Pct NHS
				0160325 33,800	6 Y

#### District 1

### State Highways

Route / Street	Location	Improvements	Est. Cost	City	MYP Years
		TAMP Category			Past Current
I 80	AT ILL 43 (HARLEM AVE) (OVERHEAD)	CONSTRUCTION ENGINEERING	\$600,000	TINLEY PARK	1 2025-2029
		REHABILITATION - BRIDGES			
I 80	AT OAK PARK AVE (OVERHEAD)	BRIDGE SUPERSTRUCTURE REPLACE BRIDGE WIDENING BIKEWAY	\$2,674,000	TINLEY PARK	8 2025-2029
		REHABILITATION - BRIDGES		Structure Information	
			'	<u>Str Number AADT</u> 0160927 3,850	Truck Pct NHS 7 N
				0100027 0,000	
I 80	AT 183RD ST (OVERHEAD)	BRIDGE REPLACEMENT	\$7,900,000		2 2025-2029
		RECONSTRUCTION - BRIDGES		Structure Information Str Number AADT 0160582 8,450	Truck Pct NHS 6 N
I 80	AT 183RD ST (OVERHEAD)	P.E. (PHASE I)	\$100,000		1 2024
		RECONSTRUCTION - BRIDGES			
I 80	AT 183RD ST (OVERHEAD)	P.E. (PHASE II)	\$675,000		2 2025-2029
		RECONSTRUCTION - BRIDGES			

#### District 1

### State Highways

Route / Street	Location	Improvements	Est. Cost	City	MYP Years
	•	TAMP Category			Past Current
I 80	AT 183RD ST (OVERHEAD)	CONSTRUCTION ENGINEERING	\$1,000,000		2 2025-2029
		RECONSTRUCTION - BRIDGES			
I 80	I-57 TO KEDZIE AVE	BRIDGE DECK OVERLAY BRIDGE JOINT REPLACE/REPAIR	\$6,200,000	COUNTRY CLUB HILLS HAZEL CREST	5 <b>2024</b>
		PRESERVATION - BRIDGES			
I 80	I-57 TO KEDZIE AVE	CONSTRUCTION ENGINEERING	\$930,000	COUNTRY CLUB HILLS	2 <b>2024</b>
		PRESERVATION - BRIDGES			
I 80 (EASTBOUND)	AT I-294 (TRI-STATE TOLLWAY) (NB)	BRIDGE REPLACEMENT	\$22,420,000	HAZEL CREST	7 2025-2029
(=,	ILLINOIS SPECIAL BRIDGE PROGRAM PROJECT.				
		RECONSTRUCTION - BRIDGES		Structure Information Str Number AADT	Truck Pct NHS
				0162132 1,500	N/A Y
I 80 (EASTBOUND)	AT I-294 (TRI-STATE TOLLWAY) (NB)	P.E. (PHASE II)	\$1,900,000	HAZEL CREST	4 2024
	ILLINOIS SPECIAL BRIDGE PROGRAM PROJECT.				
		RECONSTRUCTION - BRIDGES			

#### District 1

#### **State Highways**

Route / Street	Location	Improvements	Est. Cost	City	MYP Years
		TAMP Category			Past Current
I 80 (EASTBOUND)	AT I-294 (TRI-STATE TOLLWAY) (NB)	P.E. (PHASE II)	\$1,180,000	HAZEL CREST	3 2025-2029
	ILLINOIS SPECIAL BRIDGE PROGRAM PROJECT.				
		RECONSTRUCTION - BRIDGES			
I 80 (EASTBOUND)	AT I-294 (TRI-STATE TOLLWAY) (NB)	LAND ACQUISITION	\$295,000	HAZEL CREST	3 2024
	ILLINOIS SPECIAL BRIDGE PROGRAM PROJECT.				
		RECONSTRUCTION - BRIDGES			
I 80	AT I-294 (TRI-STATE TOLLWAY) (NB)	CONSTRUCTION ENGINEERING	\$3,363,000	HAZEL CREST	5 2025-2029
	ILLINOIS SPECIAL BRIDGE PROGRAM PROJECT.				
		RECONSTRUCTION - BRIDGES			
I 90 I 94 KENNEDY EXPWY	I-94 (EDENS EXPWY) TO HUBBARD ST	PATCHING	\$4,000,000	CHICAGO	2 2025-2029
		MAINTENANCE - PAVEMENTS			
I 90 I 94 KENNEDY EXPWY	I-94 (EDENS EXPWY) TO HUBBARD ST	SIGN MAINTENANCE	\$1,100,000	CHICAGO	2 2025-2029
(NORTHBOUND)		MISCELLANEOUS IMPROVEMENTS			

### District 1

#### **State Highways**

Route / Street	Location	Improvements	Est. Cost	City	MYP Years
		TAMP Category			Past Current
I 90 I 94 DAN RYAN EXPWY	OHIO ST TO 31ST ST	P.E. (FEASIBILITY STUDY)	\$12,000,000	CHICAGO	2 2025-2029
	DATA DRIVEN DECISIONS PROJECT				
		RECONSTRUCTION - BRIDGES			
I 90 I 94 KENNEDY EXPWY	AT OGDEN AVE (SB) (OVERHEAD)	BRIDGE SUBSTRUCTURE REHAB	\$4,500,000	CHICAGO	2 2025-2029
		REHABILITATION - BRIDGES		Structure Information	
				Str Number         AADT           0162047         10,100	Truck Pct NHS 5 Y
I 90 I 94 KENNEDY EXPWY	AT OGDEN AVE (SB) (OVERHEAD)	P.E. (PHASE I)	\$270,000	CHICAGO	2 2025-2029
		REHABILITATION - BRIDGES			
I 90 I 94 KENNEDY EXPWY	AT OGDEN AVE (SB) (OVERHEAD)	P.E. (PHASE II)	\$585,000	CHICAGO	2 2025-2029
NEIWEST EX WI		REHABILITATION - BRIDGES			
I 90 I 94 KENNEDY EXPWY	AT OGDEN AVE (SB) (OVERHEAD)	CONSTRUCTION ENGINEERING	\$675,000	CHICAGO	2 2025-2029
NEIMEDI EN WI		REHABILITATION - BRIDGES			

### State Highways

Route / Street	Location	Improvements	Est. Cost	City	MYP Years
	•	TAMP Category			Past Current
I 90 I 94 KENNEDY EXPWY	AT OGDEN AVE (NB) (OVERHEAD)	BRIDGE SUBSTRUCTURE REHAB	\$5,000,000	CHICAGO	2 2025-2029
		REHABILITATION - BRIDGES		Structure Information Str Number AADT	Truck Pct NHS
				0162049 10,100	5 N
I 90 I 94 KENNEDY EXPWY	AT OGDEN AVE (NB) (OVERHEAD)	P.E. (PHASE I)	\$300,000	CHICAGO	2 2025-2029
		REHABILITATION - BRIDGES			
I 90 I 94 KENNEDY EXPWY	AT OGDEN AVE (NB) (OVERHEAD)	P.E. (PHASE II)	\$650,000	CHICAGO	2 2025-2029
		REHABILITATION - BRIDGES			
I 90 I 94 KENNEDY EXPWY	AT OGDEN AVE (NB) (OVERHEAD)	CONSTRUCTION ENGINEERING	\$750,000	CHICAGO	2 2025-2029
		REHABILITATION - BRIDGES			
I 90 I 94 KENNEDY EXPWY	AT GRAND AVE	BRIDGE SUPERSTRUCTURE REPLACE	\$8,500,000	CHICAGO	2 2025-2029
		REHABILITATION - BRIDGES		Structure Information Str Number AADT 0162048 8,900	Truck Pct NHS 4 N

#### District 1

### State Highways

	Location	Improvements	Est. Cost	City	MYP	<b>Years</b>
	•	TAMP Category			Past	Current
I 90 I 94 KENNEDY EXPWY	AT GRAND AVE	P.E. (PHASE I)	\$510,000	CHICAGO	2 2	2025-2029
		REHABILITATION - BRIDGES				
I 90 I 94 KENNEDY EXPWY	AT GRAND AVE	P.E. (PHASE II)	\$1,105,000	CHICAGO	2 2	2025-2029
		REHABILITATION - BRIDGES	]			
I 90 I 94 KENNEDY EXPWY	AT GRAND AVE	CONSTRUCTION ENGINEERING	\$1,275,000	CHICAGO	2 2	2025-2029
		REHABILITATION - BRIDGES				
I 90 I 94 KENNEDY EXPWY	AT GRAND AVE (WB)	BRIDGE PAINTING LIGHTING	\$3,650,000	CHICAGO	1	2024
		PRESERVATION - BRIDGES				
I 90 I 94 DAN RYAN EXPWY	AT ROOSEVELT RD	BRIDGE DECK OVERLAY BRIDGE JOINT REPLACE/REPAIR	\$1,100,000	CHICAGO	1	2024
		PRESERVATION - BRIDGES	1			

#### District 1

#### **State Highways**

Route / Street	Location	Improvements	Est. Cost	City	MYP Years
	•	TAMP Category		•	Past Current
I 90 I 94 DAN RYAN EXPWY	AT 47TH ST	BRIDGE DECK OVERLAY BRIDGE JOINT REPLACE/REPAIR	\$2,040,000	CHICAGO	2 2024
		PRESERVATION - BRIDGES			
I 90 KENNEDY EXPWY	AT FOSTER AVE	BRIDGE REPLACEMENT DRAINAGE ADA IMPROVEMENTS RR FLAGGER	\$20,000,000	CHICAGO	7 2025-2029
		RECONSTRUCTION - BRIDGES		Structure Information Str Number AADT	Truck Pct NHS
				0161100 19,300	4 N
I 90 KENNEDY EXPWY	AT FOSTER AVE	CONSTRUCTION ENGINEERING	\$3,000,000	CHICAGO	7 2025-2029
		RECONSTRUCTION - BRIDGES			
I 90 I 94 KENNEDY EXPWY (NORTHBOUND)	I-94 (EDENS EXPWY) TO HUBBARD ST	BRIDGE DECK OVERLAY BRIDGE JOINT REPLACE/REPAIR BRIDGE APPROACH ROADWAY RR FLAGGER	\$31,026,000	CHICAGO	8 2025-2029

#### District 1

### State Highways

Route / Street	Location	Improvements	Est. Cost	City	MYP Years
		TAMP Category			Past Current
I 90 I 94 KENNEDY EXPWY	I-94 (EDENS EXPWY) TO HUBBARD ST	CONSTRUCTION ENGINEERING	\$4,834,000	CHICAGO	2 2025-2029
(NORTHBOUND)					
		PRESERVATION - BRIDGES			
I 90 I 94 KENNEDY EXPWY	I-94 (EDENS EXPWY) (SB) TO HUBBARD ST & (EXPRESS / REVERSIBLE LANES)	CONSTRUCTION ENGINEERING	\$3,000,000	CHICAGO	5 2024
		PRESERVATION - BRIDGES			
I 90 I 94 KENNEDY EXPWY	I-94 (EDENS EXPWY) (SB) TO HUBBARD ST & (EXPRESS / REVERSIBLE LANES)	CONSTRUCTION ENGINEERING	\$3,500,000	CHICAGO	3 2025-2029
		PRESERVATION - BRIDGES			
I 94 EDENS EXPWY / TRI-ST CONNECTOR	AT PFINGSTEN RD (OVERHEAD)	BRIDGE REPLACEMENT	\$2,200,000	DEERFIELD	7 2025-2029
2. 22	IDOT PARTICIPATION IN PROJECT.				
		RECONSTRUCTION - BRIDGES			

#### District 1

### State Highways

Route / Street	Location	Improvements	Est. Cost	City	MYP Years
		TAMP Category			Past Current
I 94 US 41 EDENS EXPWY	AT DUNDEE RD, TOWER RD & LAKE AVE INTCHGS (ITS - SMART HIGHWAY)	LIGHTING	\$3,956,000	NORTHBROOK NORTHFIELD WILMETTE	2 2025-2029
		MISCELLANEOUS IMPROVEMENTS	]		
I 94 US 41 EDENS EXPWY	AT WINNETKA RD (OVERHEAD)	BRIDGE REPLACEMENT RETAINING WALL	\$3,200,000	NORTHFIELD	26 2025-2029
		RECONSTRUCTION - BRIDGES	1	Structure Information	
			J	Str Number AADT	Truck Pct NHS 3 N
				0160923 6,750	3 N
I 94 EDENS EXPWY	AT OAKTON ST (OVERHEAD)	BRIDGE REPLACEMENT TRAF SIGNAL REPLACEMENT ADA IMPROVEMENTS	\$9,887,000	SKOKIE MORTON GROVE	8 <b>2024</b>
	ILLINOIS SPECIAL BRIDGE PROGRAM PROJECT.	, <u></u>			
		RECONSTRUCTION - BRIDGES	]	Structure Information Str Number AADT	Truck Pct NHS
				0160827 24,300	4 N
I 94 EDENS EXPWY	AT OAKTON ST (OVERHEAD)	CONSTRUCTION ENGINEERING	\$1,300,000	SKOKIE MORTON GROVE	5 <b>2024</b>
	ILLINOIS SPECIAL BRIDGE PROGRAM PROJECT.	RECONSTRUCTION - BRIDGES	]		

#### District 1

### State Highways

Route / Street	Location	Improvements	Est. Cost	City	MYP Years
		TAMP Category			Past Current
I 94	AT TOUHY AVE (OVERHEAD)	BRIDGE SUPERSTRUCTURE REPLACE	\$8,930,000	LINCOLNWOOD	2 2025-2029
	ILLINOIS SPECIAL BRIDGE PROGRAM PROJECT.				
		REHABILITATION - BRIDGES		Structure Information	
				Str Number         AADT           0160713         30,000	Truck Pct NHS 7 Y
I 94 EDENS EXPWY	AT TOUHY AVE (OVERHEAD)	P.E. (PHASE II)	\$1,520,000	LINCOLNWOOD	2 2025-2029
	ILLINOIS SPECIAL BRIDGE PROGRAM PROJECT.				
		REHABILITATION - BRIDGES			
I 94 EDENS EXPWY	AT TOUHY AVE (OVERHEAD)	CONSTRUCTION ENGINEERING	\$1,370,000	LINCOLNWOOD	2 2025-2029
	ILLINOIS SPECIAL BRIDGE PROGRAM PROJECT.				
		REHABILITATION - BRIDGES			
I 94 EDENS EXPWY	AT DEVON AVE (OVERHEAD)	BRIDGE REPLACEMENT	\$7,850,000	CHICAGO	7 2025-2029
		RECONSTRUCTION - BRIDGES		Structure Information	
				<u>Str Number AADT</u> 0160834 21,500	Truck Pct NHS 3 N
				21,000	
I 94 EDENS EXPWY	AT DEVON AVE (OVERHEAD)	CONSTRUCTION ENGINEERING	\$832,000	CHICAGO	2 2025-2029
		RECONSTRUCTION - BRIDGES			

#### District 1

#### **State Highways**

Route / Street	Location	Improvements	Est. Cost	City	MYP Years
		TAMP Category			Past Current
I 94 I 90 KENNEDY EXPWY	AT HUBBARD ST (WB)	BRIDGE PAINTING LIGHTING	\$3,400,000	CHICAGO	1 2024
		PRESERVATION - BRIDGES			
I 94 I 90 KENNEDY EXPWY	KINZIE ST TO WAYMAN ST (HUBBARDS CAVE) (WB)	BRIDGE PAINTING LIGHTING	\$8,900,000	CHICAGO	1 2024
		PRESERVATION - BRIDGES			
I 94 I 90 KENNEDY EXPWY	AT GREEN ST (WB)	BRIDGE PAINTING LIGHTING	\$2,800,000	CHICAGO	1 <b>2024</b>
		PRESERVATION - BRIDGES			
I 94 I 90 KENNEDY EXPWY	AT FULTON ST (OVERHEAD)	BRIDGE NEW DECK	\$20,000,000	CHICAGO	5 2025-2029
		RECONSTRUCTION - BRIDGES		Structure Information           Str Number         AADT           0162051         3,750	Truck Pct NHS 8 N
I 94 I 90 KENNEDY EXPWY	AT FULTON ST (OVERHEAD)	P.E. (PHASE I)	\$1,200,000	CHICAGO	2 2025-2029
		RECONSTRUCTION - BRIDGES			

#### District 1

### State Highways

Route / Street	Location	Improvements	Est. Cost	City	MY	P Years
		TAMP Category			Pas	t Current
I 94 I 90 KENNEDY EXPWY	AT FULTON ST (OVERHEAD)	P.E. (PHASE II)	\$2,600,000	CHICAGO	2	2025-2029
		RECONSTRUCTION - BRIDGES				
I 94 I 90 KENNEDY EXPWY	AT FULTON ST (OVERHEAD)	CONSTRUCTION ENGINEERING	\$3,000,000	CHICAGO	2	2025-2029
		RECONSTRUCTION - BRIDGES				
I 94 BISHOP FORD EXPWY	W OF MARTIN LUTHER KING DR TO US 6 (159TH ST) Miles = 9.14	STANDARD OVERLAY DRAINAGE SIGN BOARD SYSTEM RR FLAGGER	\$18,100,000	CHICAGO CALUMET CITY DOLTON SOUTH HOLLAND	7	2025-2029
Roadway Information Miles AADT Truck I 9.14 143,220 1.		REHABILITATION - PAVEMENTS				
I 94 BISHOP FORD EXPWY	W OF MARTIN LUTHER KING DR TO US 6 (159TH ST)	BRIDGE DECK OVERLAY BRIDGE JOINT REPLACE/REPAIR RR FLAGGER CULVERT REPAIR	\$18,100,000	CHICAGO CALUMET CITY	7	2025-2029
		PRESERVATION - BRIDGES	]			

### State Highways

Route / Street	Location	Improvements	Est. Cost	City	MY	P Years
		TAMP Category			Pas	t Current
I 94 BISHOP FORD EXPWY	W OF MARTIN LUTHER KING DR TO US 6 (159TH ST)	LAND ACQUISITION	\$100,000	CHICAGO CALUMET CITY DOLTON SOUTH HOLLAND	2	2024
		REHABILITATION - PAVEMENTS				
I 94 BISHOP FORD EXPWY	W OF MARTIN LUTHER KING DR TO US 6 (159TH ST)	LAND ACQUISITION	\$1,200,000	CHICAGO CALUMET CITY DOLTON SOUTH HOLLAND	1	2025-2029
		REHABILITATION - PAVEMENTS	]			
I 94 BISHOP FORD EXPWY	W OF MARTIN LUTHER KING DR TO US 6 (159TH ST)	CONSTRUCTION ENGINEERING	\$5,000,000	CHICAGO CALUMET CITY DOLTON SOUTH HOLLAND	6	2025-2029
		REHABILITATION - PAVEMENTS	1			
			_			
I 94 BISHOP FORD EXPWY	W OF MARTIN LUTHER KING DR TO US 6 (159TH ST)	CONSTRUCTION ENGINEERING	\$2,715,000	CHICAGO CALUMET CITY	3	2025-2029
		PRESERVATION - BRIDGES				
I 94 BISHOP FORD EXPWY	AT 111TH ST (OVERHEAD)	BRIDGE REPAIR BRIDGE DECK OVERLAY BRIDGE PAINTING	\$3,400,000	CHICAGO	9	2024
		MAINTENANCE - BRIDGES	]			

#### District 1

### State Highways

Route / Street	Location	Improvements	Est. Cost	City	MYP Years
		TAMP Category			Past Current
I 94 BISHOP FORD EXPWY	AT 111TH ST	P.E. (PHASE I)	\$1,200,000	CHICAGO	3 <b>2024</b>
		RECONSTRUCTION - PAVEMENTS			
I 94 BISHOP FORD EXPWY	AT MICHIGAN CITY RD (OVERHEAD)	BRIDGE REPLACEMENT LIGHTING	\$5,200,000	DOLTON	7 2025-2029
	ILLINOIS SPECIAL BRIDGE PROGRAM PROJECT.				
		RECONSTRUCTION - BRIDGES		Structure Information	T   D   NUO
				Str Number         AADT           0161068         7,950	Truck Pct NHS 5 N
I 94 BISHOP FORD EXPWY	AT MICHIGAN CITY RD (OVERHEAD)	CONSTRUCTION ENGINEERING	\$780,000	DOLTON	2 2025-2029
	ILLINOIS SPECIAL BRIDGE PROGRAM PROJECT.				
		RECONSTRUCTION - BRIDGES			
I 94 BISHOP FORD EXPWY	AT US 6 (159TH ST) (OVERHEAD) & AT 154TH ST (OVERHEAD)	BRIDGE REPAIR BRIDGE DECK OVERLAY	\$4,578,000	SOUTH HOLLAND DOLTON	9 2025-2029
		MAINTENANCE - BRIDGES			
I 94 BISHOP FORD EXPWY	AT US 6 (159TH ST) (OVERHEAD) & AT 154TH ST (OVERHEAD)	CONSTRUCTION ENGINEERING	\$546,000	SOUTH HOLLAND DOLTON	2 2025-2029
		MAINTENANCE - BRIDGES			

#### **State Highways**

Route / Street	Location	Improvements	Est. Cost	City	MYP Years
		TAMP Category			Past Current
I 94 BISHOP FORD EXPWY	AT GREENWOOD AVE	BRIDGE SUBSTRUCTURE REHAB BRIDGE DECK OVERLAY	\$3,382,000	DOLTON	8 2025-2029
		REHABILITATION - BRIDGES		Structure Information Str Number AADT	Truck Pct NHS
				0160162 138,900	9 Y
I 94 BISHOP FORD EXPWY	AT GREENWOOD AVE	CONSTRUCTION ENGINEERING	\$390,000	DOLTON	1 2025-2029
		REHABILITATION - BRIDGES			
I 94 BISHOP FORD EXPWY	AT LITTLE CALUMET RIVER	BRIDGE DECK OVERLAY BRIDGE REPAIR	\$2,630,000	SOUTH HOLLAND	8 2025-2029
		PRESERVATION - BRIDGES			
	AT LITTLE CALUMET RIVER	CONSTRUCTION ENGINEERING	\$270,000	SOUTH HOLLAND	1 2025-2029
BISHOP FORD EXPWY			Ψ=1.0,000		. 2020 2020
		PRESERVATION - BRIDGES			
I 190 KENNEDY EXPY	AT BESSIE COLEMAN INTCHG	INTERCHANGE (NEW) ADD AUXILIARY LANES BRIDGE (NEW) BRIDGE REPLACEMENT	\$71,900,000	CHICAGO	3 2025-2029
		INITIAL CONSTRUCTION - PAVEMENTS		Structure Information Str Number AADT	Truck Pct NHS
				0166588 42,000 0166589 42,000	3 Y 3 Y
				0100000 72,000	

#### District 1

#### **State Highways**

Route / Street	Location	Improvements	Est. Cost	City	MY	P Years
		TAMP Category		•	Pas	t Current
I 190 KENNEDY EXPY	AT BESSIE COLEMAN INTCHG	CONSTRUCTION ENGINEERING	\$9,500,000	CHICAGO	2	2025-2029
		INITIAL CONSTRUCTION - PAVEMENTS				
I 190 KENNEDY EXPY	BESSIE COLEMAN DR TO I-90 (KENNEDY EXPY) Miles = 2.08	RECONSTRUCTION	\$100,000,000	CHICAGO ROSEMONT	1	2025-2029
Roadway Information Miles AADT Truck I 2.08 72,343 3.	P <u>ct NHS</u> 4 Y	RECONSTRUCTION - PAVEMENTS				
I 190 KENNEDY EXPY	BESSIE COLEMAN DR TO I-90 (KENNEDY EXPWY)	UTILITY ADJUSTMENT	\$6,000,000	CHICAGO ROSEMONT	5	2025-2029
		RECONSTRUCTION - PAVEMENTS				
I 190 KENNEDY EXPY	BESSIE COLEMAN (EB) INTERCHANGE TO I-294 (TRI-STATE TOLLWAY) Miles = 2.18	RECONSTRUCTION ADD RAMPS BRIDGE REPLACEMENT	\$61,735,000	CHICAGO ROSEMONT	2	2025-2029
Roadway Information Miles AADT Truck I 0.96 91,200 3.	Pct NHS 2 Y	RECONSTRUCTION - PAVEMENTS		Structure Information Str Number AADT 0160508 46,150	Truck 3	Pct NHS Y

#### District 1

### State Highways

Route / Street	Location	Improvements	Est. Cost	City	MYP Years
		TAMP Category			Past Current
I 190 KENNEDY EXPY	BESSIE COLEMAN (EB) INTERCHANGE TO I-294 (TRI-STATE TOLLWAY)	ADD AUXILIARY LANES	\$10,000,000	CHICAGO ROSEMONT	1 2025-2029
		INITIAL CONSTRUCTION - PAVEMENTS			
I 190 KENNEDY EXPY	BESSIE COLEMAN (EB) INTERCHANGE TO I-294 (TRI-STATE TOLLWAY)	BRIDGE (NEW)	\$4,465,000	CHICAGO ROSEMONT	2 2025-2029
		INITIAL CONSTRUCTION - BRIDGES			
I 190 KENNEDY EXPWY (EASTBOUND)	AT I-294 (TRI-STATE TOLLWAY) (BESSIE COLEMAN INTCHG)	CONSTRUCTION ENGINEERING	\$9,750,000	CHICAGO ROSEMONT	2 2025-2029
		RECONSTRUCTION - PAVEMENTS			
I 190 KENNEDY EXPY	I-294 (TRI-STATE TOLLWAY) TO DES PLAINES RIVER RD	ADD AUXILIARY LANES	\$10,000,000	ROSEMONT CHICAGO	1 2025-2029
		INITIAL CONSTRUCTION - PAVEMENTS			

#### District 1

### State Highways

Route / Street	Location	Improvements	Est. Cost	City	MYP Years
		TAMP Category			Past Current
I 190 KENNEDY EXPWY	I-294 (TRI-STATE TOLLWAY) TO DES PLAINES RIVER RD	CONSTRUCTION ENGINEERING	\$7,000,000	ROSEMONT CHICAGO	2 2025-2029
		RECONSTRUCTION - PAVEMENTS			
I 190 KENNEDY EXPY	US 12/45 (MANNHEIM RD) (NB) & ALL CONNECTED RAMPS Miles = 1.24	RECONSTRUCTION ADD RAMPS BRIDGE REPLACEMENT	\$8,300,000	CHICAGO	2 2025-2029
	<u>s Pct NHS</u> 9.3 Y	RECONSTRUCTION - PAVEMENTS		Structure Information Str Number AADT 0162717 11,750	Truck Pct NHS 18 Y
I 190 KENNEDY EXPY	US 12/45 (MANNHEIM RD) (NB) & ALL CONNECTED RAMPS	ADD AUXILIARY LANES	\$5,000,000	CHICAGO	1 2024
		INITIAL CONSTRUCTION - PAVEMENTS			
I 190 KENNEDY EXPY	US12/45 (MANNHEIM RD) (NB) & ALL CONNECTED RAMPS	CONSTRUCTION ENGINEERING	\$2,250,000	CHICAGO	2 2025-2029
		RECONSTRUCTION - PAVEMENTS			

#### District 1

#### **State Highways**

Route / Street	Location	Improvements	Est. Cost	City	MYP Years
	•	TAMP Category			Past Current
I 190 US 12 US 45 KENNEDY EXPY	US 12/45 (MANNHEIM RD) (SB) & ALL CONNECTED RAMPS Miles = 1.24	RECONSTRUCTION BRIDGE WIDENING	\$18,800,000	CHICAGO	2 2025-2029
Roadway Information Miles AADT Truck 1.24 27,315 9.	<u>Pct NHS</u> 3 Y	RECONSTRUCTION - PAVEMENTS		Structure Information Str Number AADT 0162718 11,750	Truck Pct NHS 18 Y
I 190 US 12 US 45 KENNEDY EXPWY	US 12/45 (MANNHEIM RD) (SB) & ALL CONNECTED RAMPS	CONSTRUCTION ENGINEERING	\$3,750,000	CHICAGO	2 2025-2029
		RECONSTRUCTION - PAVEMENTS			
I 190	I-90 (KENNEDY EXPRESSWAY) TO I-190 WB RAMP TO AIRPORT Miles = 0.03	RELOCATION MISCELLANEOUS	\$6,000,000	ROSEMONT	1 2025-2029
		RECONSTRUCTION - PAVEMENTS			

#### District 1

### State Highways

Route / Street	Location	Improvements	Est. Cost	City	MYP Years
•	•	TAMP Category			Past Current
I 190 KENNEDY EXPY	AT US 12/45 (MANNHEIM RD) INTCHG Miles = 0.51	RECONSTRUCTION INTERCHANGE RECONSTRUCTION BRIDGE REPLACEMENT RETAINING WALL	\$56,513,000	ROSEMONT CHICAGO	2 2025-2029
Roadway Information Miles AADT Tru 0.51 90,788	ick Pct NHS 3.2 Y	RECONSTRUCTION - PAVEMENTS			
I 190 KENNEDY EXPY	AT US 12/45 (MANNHEIM RD) INTCHG	BRIDGE (NEW)	\$11,987,000	ROSEMONT CHICAGO	2 2025-2029
		INITIAL CONSTRUCTION - BRIDGES			
I 190 KENNEDY EXPY	AT US 12/45 (MANNHEIM RD) INTCHG	ADD AUXILIARY LANES	\$10,000,000	ROSEMONT CHICAGO	1 2025-2029
		INITIAL CONSTRUCTION - PAVEMENTS			
I 190 KENNEDY EXPY	AT US 12/45 (MANNHEIM RD) INTCHG	RR FLAGGER	\$200,000	ROSEMONT CHICAGO	2 2025-2029
		RECONSTRUCTION - PAVEMENTS			

#### District 1

### State Highways

Route / Street	Location	Improvements	Est. Cost	City	MYP Years
		TAMP Category			Past Current
I 190 KENNEDY EXPY	AT US 12/45 (MANNHEIM RD) INTCHG	CONSTRUCTION ENGINEERING	\$250,000	ROSEMONT CHICAGO	2 <b>2024</b>
		RECONSTRUCTION - PAVEMENTS			
I 190 KENNEDY EXPY	AT US 12/45 (MANNHEIM RD) INTCHG	CONSTRUCTION ENGINEERING	\$10,750,000	ROSEMONT CHICAGO	2 2025-2029
		RECONSTRUCTION - PAVEMENTS			
I 190 KENNEDY EXPY	I-294 (TRI-STATE TOLLWAY) TO DES PLAINES RIVER RD Miles = 0.82	RECONSTRUCTION BRIDGE REPLACEMENT	\$39,200,000	ROSEMONT CHICAGO	2 2025-2029
Roadway Information Miles AADT Tru	uck Pct NHS	RECONSTRUCTION - PAVEMENTS		Structure Information Str Number AADT	Truck Pct NHS
0.82 61,559	3.9 Y			0160510 37,850	3 Y
				0160511 28,800	3 Y
				0160514 28,800	3 Y
I 190 KENNEDY EXPWY	DES PLAINES RIVER BRIDGE TO RIVER RD Miles = 0.53	RECONSTRUCTION BRIDGE REPLACEMENT	\$43,300,000	CHICAGO	2 2025-2029
	uck Pct NHS	RECONSTRUCTION - PAVEMENTS		Structure Information Str Number AADT	Truck Pct NHS
0.53 57,600	3.3 Y			0160513 28,800	3 Y
				0160512 28,800	3 Y

### District 1

### State Highways

Route / Street	Location	Improvements	Est. Cost	City	MYP Years
		TAMP Category			Past Current
I 190 KENNEDY EXPY	DES PLAINES RIVER BRIDGE TO RIVER RD	ADD AUXILIARY LANES	\$10,000,000	CHICAGO ROSEMONT	1 2025-2029
		INITIAL CONSTRUCTION - PAVEMENTS			
I 190 KENNEDY EXPY	DES PLAINES RIVER BRIDGE TO RIVER RD	CONSTRUCTION ENGINEERING	\$7,000,000	CHICAGO ROSEMONT	2 2025-2029
		RECONSTRUCTION - PAVEMENTS			
I 190 KENNEDY EXPY	DES PLAINES RIVER RD TO BESSIE COLEMAN INTERCHANGE (WB) Miles = 1.34	RECONSTRUCTION BRIDGE REPLACEMENT	\$58,800,000	CHICAGO ROSEMONT	2 2025-2029
	<u>s Pct NHS</u> 3.4 Y	RECONSTRUCTION - PAVEMENTS		Structure Information           Str Number         AADT           0161091         37,850           0160509         86,950	Truck Pct NHS 3 Y 13 Y
I 190 KENNEDY EXPY	DES PLAINES RIVER RD TO BESSIE COLEMAN INTERCHANGE (WB)	ADD AUXILIARY LANES	\$10,000,000	CHICAGO ROSEMONT	1 2025-2029
		INITIAL CONSTRUCTION - PAVEMENTS			

#### District 1

#### **State Highways**

Route / Street	Location	Improvements	Est. Cost	City	MYP Years
I 190 KENNEDY EXPY	DES PLAINES RIVER RD TO BESSIE COLEMAN INTCHG (WB)	TAMP Category  CONSTRUCTION ENGINEERING	\$9,000,000	CHICAGO ROSEMONT	Past   Current 2 2025-2029
(WESTBOUND)		RECONSTRUCTION - PAVEMENTS			
I 290 EISENHOWER EXPWY	AT UP RR(SOUTH) 0.6 MI S OF ILL 64 (NORTH AVE)	BRIDGE REPAIR BRIDGE JOINT REPLACE/REPAIR RR FLAGGER	\$1,300,000	BERKELEY	3 2025-2029
		MAINTENANCE - BRIDGES			
I 290 ILL 110 EISENHOWER EXPWY	AT IHB RR 0.2 MI W OF 25TH AVE INTCHG	RR SEPARATION REPLACEMENT RETAINING WALL	\$50,000,000	BELLWOOD	1 2025-2029
		INITIAL CONSTRUCTION - PAVEMENTS			
I 290 ILL 110 EISENHOWER EXPWY	AT IHB RR 0.2 MI W OF 25TH AVE INTCHG	RR FLAGGER	\$2,000,000	BELLWOOD	1 2025-2029
		INITIAL CONSTRUCTION - PAVEMENTS			
I 290 ILL 110	AT IHB RR 0.2 MI W OF 25TH AVE INTCHG	P.E. (PHASE II)	\$6,477,000	BELLWOOD	1 2025-2029
EISENHOWER EXPWY		INITIAL CONSTRUCTION - PAVEMENTS			

#### District 1

### **State Highways**

Route / Street	Location	Improvements	Est. Cost	City	MYP Years
	·	TAMP Category		•	Past Current
I 290 ILL 110 EISENHOWER EXPWY	AT IHB RR 0.2 MI W OF 25TH AVE INTCHG	CONSTRUCTION ENGINEERING	\$7,473,000	BELLWOOD	1 2025-2029
		INITIAL CONSTRUCTION - PAVEMENTS			
I 290 ILL 110 EISENHOWER EXPWY	AT IHB RR 0.2 MI W OF 25TH AVE INTCHG	UTILITY ADJUSTMENT	\$1,000,000	BELLWOOD	1 2025-2029
		INITIAL CONSTRUCTION - PAVEMENTS			
I 290 ILL 110 EISENHOWER EXPWY	AT 17TH AVE (OVERHEAD)	BRIDGE REPLACEMENT	\$9,680,000	BROADVIEW	1 2025-2029
LIGHTION LIVE AND THE	ILLINOIS SPECIAL BRIDGE PROGRAM PROJECT.				
		RECONSTRUCTION - BRIDGES		Structure Information           Str Number         AADT           0160694         8,550	Truck Pct NHS 4 N
I 290 ILL 110	AT 17TH AVE (OVERHEAD)	P.E. (PHASE II)	\$950,000	BROADVIEW	1 2025-2029
EISENHOWER EXPWY	ILLINOIS SPECIAL BRIDGE PROGRAM PROJECT.	RECONSTRUCTION - BRIDGES			

#### District 1

### **State Highways**

Route / Street	Location	Improvements	Est. Cost	City	MYP Years
	•	TAMP Category			Past Current
I 290 ILL 110 EISENHOWER EXPWY	AT 17TH AVE (OVERHEAD)	LAND ACQUISITION	\$100,000	BROADVIEW	1 2025-2029
LIGHTIOWER EXI WI	ILLINOIS SPECIAL BRIDGE PROGRAM PROJECT.				
		RECONSTRUCTION - BRIDGES			
I 290 ILL 110 EISENHOWER EXPWY	AT 17TH AVE (OVERHEAD)	CONSTRUCTION ENGINEERING	\$1,520,000	BROADVIEW	1 2025-2029
LIOLINI IOWEN EXI WI	ILLINOIS SPECIAL BRIDGE PROGRAM PROJECT.				
		RECONSTRUCTION - BRIDGES			
I 290 ILL 110 EISENHOWER EXPWY	AT 9TH AVE (OVERHEAD)	BRIDGE REPLACEMENT	\$9,550,000	MAYWOOD	1 2025-2029
LIOLINIO WEIX EXI WI	ILLINOIS SPECIAL BRIDGE PROGRAM PROJECT.				
		RECONSTRUCTION - BRIDGES		Structure Information Str Number AADT 0162058 9,300	Truck Pct NHS 6 N
I 290 ILL 110	AT 9TH AVE (OVERHEAD)	P.E. (PHASE II)	\$1,250,000	MAYWOOD	1 2025-2029
EISENHOWER EXPWY	ILLINOIS SPECIAL BRIDGE PROGRAM PROJECT.	RECONSTRUCTION - BRIDGES			

#### District 1

### **State Highways**

Route / Street	Location	Improvements	Est. Cost	City	MYP Years
		TAMP Category			Past Current
I 290 ILL 110 EISENHOWER EXPWY	AT 9TH AVE (OVERHEAD)	LAND ACQUISITION	\$200,000	MAYWOOD	1 2025-2029
	ILLINOIS SPECIAL BRIDGE PROGRAM PROJECT.				
		RECONSTRUCTION - BRIDGES			
I 290 ILL 110 EISENHOWER EXPWY	AT 9TH AVE (OVERHEAD)	CONSTRUCTION ENGINEERING	\$1,450,000	MAYWOOD	1 2025-2029
EISENHOWER EXPWY	ILLINOIS SPECIAL BRIDGE PROGRAM PROJECT.				
		RECONSTRUCTION - BRIDGES			
I 290 ILL 110 EISENHOWER EXPWY	AT DES PLAINES RIVER	BRIDGE REPLACEMENT	\$27,000,000	FOREST PARK	2 2025-2029
		RECONSTRUCTION - BRIDGES		Structure Information Str Number AADT	Truck Pct NHS
				0160090 172,200	6 Y
I 290 ILL 110 EISENHOWER EXPWY	AT DES PLAINES RIVER	P.E. (PHASE II)	\$1,755,000	FOREST PARK	2 <b>2024</b>
		RECONSTRUCTION - BRIDGES			

#### District 1

### **State Highways**

Route / Street	Location	Improvements	Est. Cost	City	MYP Years
		TAMP Category			Past Current
I 290 ILL 110 EISENHOWER EXPWY	AT DES PLAINES RIVER	P.E. (PHASE II)	\$1,755,000	FOREST PARK	1 2025-2029
		RECONSTRUCTION - BRIDGES	]		
I 290 ILL 110	AT DES PLAINES RIVER	LAND ACQUISITION	\$500,000	FOREST PARK	2 <b>2024</b>
EISENHOWER EXPWY			1		
		RECONSTRUCTION - BRIDGES			
I 290	AT DES PLAINES RIVER	CONSTRUCTION ENGINEERING	\$4,050,000	FOREST PARK	2 2025-2029
ILL 110 EISENHOWER EXPWY					
		RECONSTRUCTION - BRIDGES	]		
			1		
I 290 ILL 110	DES PLAINES RIVER TO AUSTIN BLVD	P.E. (PHASE II)	\$20,000,000	OAK PARK FOREST PARK	1 2024
EISENHOWER EXPWY	POTENTIAL INNOVATIVE PROJECT DELIVERY METHOD PI	PO IECT			
	POTENTIAL INNOVATIVE PROJECT DELIVERT METHOD PI		1		
		MAINTENANCE - PAVEMENTS			
I 290	DES PLAINES RIVER TO AUSTIN BLVD	P.E. PROJECT MANAGERS	\$5,000,000	OAK PARK	1 2024
ILL 110 EISENHOWER EXPWY		P.E. (CORRIDOR STUDY)	, -,, - <b>0</b>	FOREST PARK	· =-=·
EISENHOWER EAPWY	POTENTIAL INNOVATIVE PROJECT DELIVERY METHOD PI	ROJECT			
		MAINTENANCE - PAVEMENTS	1		
			1		
-					

## District 1

## State Highways

Route / Street	Location	Improvements	Est. Cost	City	MYP Years
		TAMP Category			Past Current
I 290 ILL 110	AT DES PLAINES AVE	BRIDGE REPLACEMENT	\$9,300,000	FOREST PARK	1 2025-2029
EISENHOWER EXPWY					
		RECONSTRUCTION - BRIDGES		Structure Information Str Number AADT	Truck Pct NHS
				0160706 21,900	3 N
I 290 ILL 110 EISENHOWER EXPWY	AT DES PLAINES AVE	P.E. (PHASE II)	\$930,000	FOREST PARK	1 2025-2029
		RECONSTRUCTION - BRIDGES			
I 290 ILL 110 EISENHOWER EXPWY	AT DES PLAINES AVE	CONSTRUCTION ENGINEERING	\$1,400,000	FOREST PARK	1 2025-2029
		RECONSTRUCTION - BRIDGES			
I 290 ILL 110 EISENHOWER EXPWY	AT RIDGELAND AVE (OVERHEAD)	BRIDGE REPLACEMENT RETAINING WALL	\$22,000,000	OAK PARK	2 2025-2029
	ILLINOIS SPECIAL BRIDGE PROGRAM PROJECT.				
		RECONSTRUCTION - BRIDGES		Structure Information Str Number AADT	Truck Pct NHS
				0160710 9,600	6 N

#### District 1

### **State Highways**

Location	Improvements	Est. Cost	City	MYP Years
•	TAMP Category		•	Past Current
AT RIDGELAND AVE (OVERHEAD)	RR FLAGGER	\$750,000	OAK PARK	2 2025-2029
ILLINOIS SPECIAL BRIDGE PROGRAM PROJECT.				
	RECONSTRUCTION - BRIDGES			
AT RIDGELAND AVE (OVERHEAD)	P.E. (PHASE II)	\$1,504,000	OAK PARK	2 2024
ILLINOIS SPECIAL BRIDGE PROGRAM PROJECT.				
	RECONSTRUCTION - BRIDGES			
AT RIDGELAND AVE (OVERHEAD)	UTILITY ADJUSTMENT	\$500,000	OAK PARK	2 2025-2029
ILLINOIS SPECIAL BRIDGE PROGRAM PROJECT.				
	RECONSTRUCTION - BRIDGES			
AT RIDGELAND AVE (OVERHEAD)	CONSTRUCTION ENGINEERING	\$3,300,000	OAK PARK	2 2025-2029
ILLINOIS SPECIAL BRIDGE PROGRAM PROJECT.	RECONSTRUCTION - BRIDGES			
	AT RIDGELAND AVE (OVERHEAD)  ILLINOIS SPECIAL BRIDGE PROGRAM PROJECT.  AT RIDGELAND AVE (OVERHEAD)  ILLINOIS SPECIAL BRIDGE PROGRAM PROJECT.  AT RIDGELAND AVE (OVERHEAD)  ILLINOIS SPECIAL BRIDGE PROGRAM PROJECT.  AT RIDGELAND AVE (OVERHEAD)	AT RIDGELAND AVE (OVERHEAD)  RR FLAGGER  RECONSTRUCTION - BRIDGES  AT RIDGELAND AVE (OVERHEAD)  P.E. (PHASE II)  AT RIDGELAND AVE (OVERHEAD)  LLINOIS SPECIAL BRIDGE PROGRAM PROJECT.  RECONSTRUCTION - BRIDGES  AT RIDGELAND AVE (OVERHEAD)  UTILITY ADJUSTMENT  RECONSTRUCTION - BRIDGES  AT RIDGELAND AVE (OVERHEAD)  CONSTRUCTION - BRIDGES  AT RIDGELAND AVE (OVERHEAD)  CONSTRUCTION ENGINEERING	AT RIDGELAND AVE (OVERHEAD)  RECONSTRUCTION - BRIDGES  RECONSTRUCTION - BRIDGES  AT RIDGELAND AVE (OVERHEAD)  LILLINOIS SPECIAL BRIDGE PROGRAM PROJECT.  RECONSTRUCTION - BRIDGES  AT RIDGELAND AVE (OVERHEAD)  LILLINOIS SPECIAL BRIDGE PROGRAM PROJECT.  RECONSTRUCTION - BRIDGES  AT RIDGELAND AVE (OVERHEAD)  LILLINOIS SPECIAL BRIDGE PROGRAM PROJECT.  RECONSTRUCTION - BRIDGES  AT RIDGELAND AVE (OVERHEAD)  CONSTRUCTION - BRIDGES  AT RIDGELAND AVE (OVERHEAD)  CONSTRUCTION ENGINEERING  \$3,300,000	AT RIDGELAND AVE (OVERHEAD)  RECONSTRUCTION - BRIDGES  AT RIDGELAND AVE (OVERHEAD)  P.E. (PHASE II)  S1,504,000  OAK PARK  P.E. (PHASE II)  AT RIDGELAND AVE (OVERHEAD)  UTILITY ADJUSTMENT  S500,000  OAK PARK  ILLINOIS SPECIAL BRIDGE PROGRAM PROJECT.  RECONSTRUCTION - BRIDGES  AT RIDGELAND AVE (OVERHEAD)  TRECONSTRUCTION - BRIDGES  AT RIDGELAND AVE (OVERHEAD)  OAK PARK  ILLINOIS SPECIAL BRIDGE PROGRAM PROJECT.  RECONSTRUCTION - BRIDGES  AT RIDGELAND AVE (OVERHEAD)  CONSTRUCTION ENGINEERING  S3,300,000  OAK PARK

#### District 1

### **State Highways**

Route / Street	Location	Improvements	Est. Cost	City	MYP Years
	•	TAMP Category			Past Current
I 290 ILL 110 EISENHOWER EXPWY	AT LARAMIE AVE (OVERHEAD)	BRIDGE REPLACEMENT RETAINING WALL	\$18,600,000	CHICAGO	2 2025-2029
	ILLINOIS SPECIAL BRIDGE PROGRAM PROJECT.				
		RECONSTRUCTION - BRIDGES		Structure Information Str Number AADT	Truck Pct NHS
				0162064 12,100	7 N
I 290 ILL 110	AT LARAMIE AVE (OVERHEAD)	RR FLAGGER	\$400,000	CHICAGO	2 2025-2029
EISENHOWER EXPWY	ILLINOIS SPECIAL BRIDGE PROGRAM PROJECT.				
		RECONSTRUCTION - BRIDGES			
I 290 ILL 110	AT LARAMIE AVE (OVERHEAD)	P.E. (PHASE II)	\$1,450,000	CHICAGO	2 2024
EISENHOWER EXPWY	ILLINOIS SPECIAL BRIDGE PROGRAM PROJECT.				
		RECONSTRUCTION - BRIDGES			
I 290 ILL 110 EISENHOWER EXPWY	AT LARAMIE AVE (OVERHEAD)	LAND ACQUISITION	\$500,000	CHICAGO	2 2024
LISENHOWER EXPWY	ILLINOIS SPECIAL BRIDGE PROGRAM PROJECT.	RECONSTRUCTION - BRIDGES			

#### District 1

### **State Highways**

Route / Street	Location	Improvements	Est. Cost	City	MYP Years
	·	TAMP Category			Past Current
I 290 ILL 110 EISENHOWER EXPWY	AT LARAMIE AVE (OVERHEAD)	UTILITY ADJUSTMENT	\$1,000,000	CHICAGO	2 2025-2029
LISLINI IOWLIN EXPWI	ILLINOIS SPECIAL BRIDGE PROGRAM PROJECT.				
		RECONSTRUCTION - BRIDGES			
I 290 ILL 110 EISENHOWER EXPWY	AT LARAMIE AVE (OVERHEAD)	CONSTRUCTION ENGINEERING	\$2,800,000	CHICAGO	2 2025-2029
EIGENTIOWER EXIT	ILLINOIS SPECIAL BRIDGE PROGRAM PROJECT.				
		RECONSTRUCTION - BRIDGES			
I 290 ILL 110 EISENHOWER EXPWY	AT KOSTNER AVE (OVERHEAD)	BRIDGE SUBSTRUCTURE REHAB BRIDGE SUPERSTRUCTURE REHAB	\$8,610,000	CHICAGO	2 2025-2029
LIOLINIOWER EXI WI	ILLINOIS SPECIAL BRIDGE PROGRAM PROJECT.				
		REHABILITATION - BRIDGES		Structure Information Str Number AADT 0162066 7,350	Truck Pct NHS
I 290 ILL 110	AT KOSTNER AVE (OVERHEAD)	P.E. (PHASE II)	\$900,000	CHICAGO	2 2024
EISENHOWER EXPWY	ILLINOIS SPECIAL BRIDGE PROGRAM PROJECT.	REHABILITATION - BRIDGES			

#### District 1

### **State Highways**

Route / Street	Location	Improvements	Est. Cost	City	MYP Years
	•	TAMP Category			Past Current
I 290 ILL 110 EISENHOWER EXPWY	AT KOSTNER AVE (OVERHEAD)	CONSTRUCTION ENGINEERING	\$1,390,000	CHICAGO	2 2025-2029
	ILLINOIS SPECIAL BRIDGE PROGRAM PROJECT.				
		REHABILITATION - BRIDGES			
I 290 ILL 110 EISENHOWER EXPWY	AT KEELER AVE (OVERHEAD)	BRIDGE SUBSTRUCTURE REHAB BRIDGE SUPERSTRUCTURE REHAB	\$5,332,000	CHICAGO	2 2025-2029
		REHABILITATION - BRIDGES		Structure Information	
				Str Number         AADT           0162068         2,650	Truck Pct NHS 18 N
I 290 ILL 110 EISENHOWER EXPWY	AT KEELER AVE (OVERHEAD)	P.E. (PHASE II)	\$700,000	CHICAGO	2 2024
		REHABILITATION - BRIDGES			
I 290 ILL 110 EISENHOWER EXPWY	AT KEELER AVE (OVERHEAD)	CONSTRUCTION ENGINEERING	\$800,000	CHICAGO	2 2025-2029
		REHABILITATION - BRIDGES			

#### District 1

### **State Highways**

Route / Street	Location	Improvements	Est. Cost	City	MYP Years
	•	TAMP Category			Past Current
I 290 ILL 110 EISENHOWER EXPWY	AT PULASKI RD (OVERHEAD)	BRIDGE SUBSTRUCTURE REHAB BRIDGE SUPERSTRUCTURE REHAB	\$8,930,000	CHICAGO	2 2025-2029
	ILLINOIS SPECIAL BRIDGE PROGRAM PROJECT.				
		REHABILITATION - BRIDGES		Structure Information Str Number AADT	Truck Pct NHS
				0160738 15,500	12 N
I 290 ILL 110 EISENHOWER EXPWY	AT PULASKI RD (OVERHEAD)	P.E. (PHASE II)	\$570,000	CHICAGO	2 <b>2024</b>
EISENHOWER EXPWY	ILLINOIS SPECIAL BRIDGE PROGRAM PROJECT.				
		REHABILITATION - BRIDGES			
I 290 ILL 110	AT PULASKI RD (OVERHEAD)	P.E. (PHASE II)	\$570,000	CHICAGO	1 2025-2029
EISENHOWER EXPWY	ILLINOIS SPECIAL BRIDGE PROGRAM PROJECT.				
		REHABILITATION - BRIDGES			
I 290 ILL 110 EISENHOWER EXPWY	AT PULASKI RD (OVERHEAD)	CONSTRUCTION ENGINEERING	\$1,370,000	CHICAGO	2 2025-2029
LIGHTIOWEN EAFWI	ILLINOIS SPECIAL BRIDGE PROGRAM PROJECT.	REHABILITATION - BRIDGES			

# State Highways

Route / Street	Location	Improvements	Est. Cost	City	MYP Years
		TAMP Category			Past Current
I 290 EISENHOWER EXPWY	AT INDEPENDENCE BLVD (OVERHEAD)	BRIDGE SUBSTRUCTURE REHAB BRIDGE SUPERSTRUCTURE REPLACE	\$9,000,000	CHICAGO	7 2025-2029
		REHABILITATION - BRIDGES		Structure Information	
				Str Number AADT	Truck Pct NHS
				0162070 15,200	3 N
				0162071 15,200	3 N
I 290 EISENHOWER EXPWY	AT INDEPENDENCE BLVD (OVERHEAD)	CONSTRUCTION ENGINEERING	\$1,170,000	CHICAGO	7 2025-2029
		REHABILITATION - BRIDGES			
l 290	AT CENTRAL PARK AVE (OVERHEAD)	BRIDGE SUBSTRUCTURE REHAB	\$5,000,000	CHICAGO	7 2025-2029
EISENHOWER EXPWY		BRIDGE SUPERSTRUCTURE REPLACE			
		REHABILITATION - BRIDGES		Structure Information	
				Str Number AADT	Truck Pct NHS
				0162072 8,450	5 N
I 290 EISENHOWER EXPWY	AT CENTRAL PARK AVE (OVERHEAD)	CONSTRUCTION ENGINEERING	\$750,000	CHICAGO	7 2025-2029
		REHABILITATION - BRIDGES			
l 290	AT SACRAMENTO BLVD (OVERHEAD)	BRIDGE SUPERSTRUCTURE REPLACE	\$4,500,000	CHICAGO	7 2025-2029
EISENHOWER EXPWY	AT SACIAMIENTO DEVD (OVERTIEND)	BRIDGE GOF ENGINGETURE REFLACE	φ4,300,000	GINOAGO	1 2020-2029
		REHABILITATION - BRIDGES		Structure Information	
				Str Number AADT	Truck Pct NHS
				0160754 11,550	13 N

### District 1

## State Highways

Route / Street	Location	Improvements	Est. Cost	City		P Years
		TAMP Category			Pas	t Current
I 290 EISENHOWER EXPWY	AT SACRAMENTO BLVD (OVERHEAD)	CONSTRUCTION ENGINEERING	\$675,000	CHICAGO	7	2025-2029
		REHABILITATION - BRIDGES				
I 290 ILL 110 EISENHOWER EXPWY	AT WESTERN AVE (OVERHEAD)	BRIDGE SUPERSTRUCTURE REPLACE RR FLAGGER	\$11,850,000	CHICAGO	2	2025-2029
EIGENTIOWER EXT WI	ILLINOIS SPECIAL BRIDGE PROGRAM PROJECT.					
		REHABILITATION - BRIDGES		Structure Information Str Number AADT	Truck	Pct NHS
				0162083 19,300	9	Y
I 290 ILL 110	AT WESTERN AVE (OVERHEAD)	P.E. (PHASE I)	\$400,000	CHICAGO	2	2024
	ILLINOIS SPECIAL BRIDGE PROGRAM PROJECT.					
		REHABILITATION - BRIDGES				
I 290 ILL 110	AT WESTERN AVE (OVERHEAD)	P.E. (PHASE II)	\$1,532,000	CHICAGO	2	2024
EISENHOWER EXPWY	ILLINOIS SPECIAL BRIDGE PROGRAM PROJECT.					
	ILLINOIS SPECIAL BRIDGE PROGRAM PROJECT.	REHABILITATION - BRIDGES				
I 290 ILL 110	AT WESTERN AVE (OVERHEAD)	LAND ACQUISITION	\$500,000	CHICAGO	2	2024
	ILLINOIS SPECIAL BRIDGE PROGRAM PROJECT.					
		REHABILITATION - BRIDGES				

### District 1

### **State Highways**

	Improvements	Est. Cost	City	MYP Years
	TAMP Category	-		Past Current
AT WESTERN AVE (OVERHEAD)	CONSTRUCTION ENGINEERING	\$1,800,000	CHICAGO	2 2025-2029
ILLINOIS SPECIAL BRIDGE PROGRAM PROJECT.				
	REHABILITATION - BRIDGES			
AT LEAVITT ST (OVERHEAD)	BRIDGE SUPERSTRUCTURE REPLACE	\$9,400,000	CHICAGO	4 2025-2029
ILLINOIS SPECIAL BRIDGE PROGRAM PROJECT.				
	REHABILITATION - BRIDGES		Structure Information	Truck Pct NHS
			0162079 1,350	3 N
AT LEAVITT ST (OVERHEAD)	CONSTRUCTION ENGINEERING	\$1,400,000	CHICAGO	4 2025-2029
ILLINOIS SPECIAL BRIDGE PROGRAM PROJECT.				
	REHABILITATION - BRIDGES			
AT OGDEN AVE (OVERHEAD)	BRIDGE REPLACEMENT	\$17,740,000	CHICAGO	4 2025-2029
ILLINOIS SPECIAL BRIDGE PROGRAM PROJECT.				
	RECONSTRUCTION - BRIDGES		Structure Information Str Number AADT	Truck Pct NHS
			0160235 17,100	8 N
AT OGDEN AVE (OVERHEAD)	CONSTRUCTION ENGINEERING	\$2,660,000	CHICAGO	4 2025-2029
ILLINOIS SPECIAL BRIDGE PROGRAM PROJECT.	RECONSTRUCTION - BRIDGES			
	AT LEAVITT ST (OVERHEAD)  ILLINOIS SPECIAL BRIDGE PROGRAM PROJECT.  AT LEAVITT ST (OVERHEAD)  ILLINOIS SPECIAL BRIDGE PROGRAM PROJECT.  AT OGDEN AVE (OVERHEAD)  ILLINOIS SPECIAL BRIDGE PROGRAM PROJECT.  AT OGDEN AVE (OVERHEAD)  AT OGDEN AVE (OVERHEAD)	AT WESTERN AVE (OVERHEAD)  CONSTRUCTION ENGINEERING  CONSTRUCTION ENGINEERING  CONSTRUCTION ENGINEERING  REHABILITATION - BRIDGES  BRIDGE SUPERSTRUCTURE REPLACE  ILLINOIS SPECIAL BRIDGE PROGRAM PROJECT.  REHABILITATION - BRIDGES  AT LEAVITT ST (OVERHEAD)  CONSTRUCTION ENGINEERING  ILLINOIS SPECIAL BRIDGE PROGRAM PROJECT.  REHABILITATION - BRIDGES  AT OGDEN AVE (OVERHEAD)  BRIDGE REPLACEMENT  ILLINOIS SPECIAL BRIDGE PROGRAM PROJECT.  RECONSTRUCTION - BRIDGES  AT OGDEN AVE (OVERHEAD)  CONSTRUCTION ENGINEERING	AT WESTERN AVE (OVERHEAD)  CONSTRUCTION ENGINEERING \$1,800,000  ILLINOIS SPECIAL BRIDGE PROGRAM PROJECT.  REHABILITATION - BRIDGES  AT LEAVITT ST (OVERHEAD)  BRIDGE SUPERSTRUCTURE REPLACE \$9,400,000  ILLINOIS SPECIAL BRIDGE PROGRAM PROJECT.  REHABILITATION - BRIDGES  AT LEAVITT ST (OVERHEAD)  CONSTRUCTION ENGINEERING \$1,400,000  ILLINOIS SPECIAL BRIDGE PROGRAM PROJECT.  REHABILITATION - BRIDGES  AT OGDEN AVE (OVERHEAD)  BRIDGE REPLACEMENT \$17,740,000  ILLINOIS SPECIAL BRIDGE PROGRAM PROJECT.  RECONSTRUCTION - BRIDGES  AT OGDEN AVE (OVERHEAD)  CONSTRUCTION ENGINEERING \$2,660,000	AT LEAVITT ST (OVERHEAD)  AT LEAVITT ST (OVERHEAD)  CONSTRUCTION ENGINEERING  BRIDGE SUPERSTRUCTURE REPLACE  BRIDGES  STRUCTURE Information Sit Number ADT 0162079  1.350  AT LEAVITT ST (OVERHEAD)  CONSTRUCTION ENGINEERING  CONSTRUCTION ENGINEERING  STRUCTURE INFORMATION SIT Number ADT 0162079  1.350  AT CODEN AVE (OVERHEAD)  BRIDGE REPLACEMENT  S17,740,000  CHICAGO  STRUCTION - BRIDGES  STRUCTURE INFORMATION SIT Number ADT 0162079  STRUCTURE INFORMATION SIT Number ADT 0162035  TO GODEN AVE (OVERHEAD)  CONSTRUCTION - BRIDGES  STRUCTURE INFORMATION SIT Number ADT 0160235  TO GODEN AVE (OVERHEAD)  CONSTRUCTION ENGINEERING  STRUCTURE INFORMATION SIT Number ADT 0160235  TO GODEN AVE (OVERHEAD)  CONSTRUCTION ENGINEERING  CONSTRUCTION ENGINEERING  CONSTRUCTION ENGINEERING  CONSTRUCTION ENGINEERING  CONSTRUCTION ENGINEERING  CHICAGO  CHICAGO

# State Highways

Route / Street	Location	Improvements	Est. Cost	City	MYP Years
		TAMP Category			Past Current
I 290 EISENHOWER EXPWY	AT PAULINA ST (OVERHEAD)	BRIDGE SUPERSTRUCTURE REPLACE	\$9,200,000	CHICAGO	7 2025-2029
		REHABILITATION - BRIDGES		Structure Information	
				Str Number AADT	Truck Pct NHS
				0160098 3,450	3 N
I 290 EISENHOWER EXPWY	AT PAULINA ST (OVERHEAD)	CONSTRUCTION ENGINEERING	\$1,381,000	CHICAGO	7 2025-2029
		REHABILITATION - BRIDGES			
I 290 EISENHOWER EXPWY	AT ASHLAND AVE (OVERHEAD)	BRIDGE SUPERSTRUCTURE REPLACE	\$11,740,000	CHICAGO	4 2025-2029
	ILLINOIS SPECIAL BRIDGE PROGRAM PROJECT.				
		REHABILITATION - BRIDGES		Structure Information	
				Str Number AADT	Truck Pct NHS
				0160783 21,900	7 Y
I 290 EISENHOWER EXPWY	AT ASHLAND AVE (OVERHEAD)	CONSTRUCTION ENGINEERING	\$1,760,000	CHICAGO	4 2025-2029
	ILLINOIS SPECIAL BRIDGE PROGRAM PROJECT.				
		REHABILITATION - BRIDGES			
I 290 ILL 110 EISENHOWER EXPWY	AT LOOMIS ST (OVERHEAD)	BRIDGE SUPERSTRUCTURE REPLACE	\$13,640,000	CHICAGO	2 2025-2029
LIGHTIOWER EAF WIT	ILLINOIS SPECIAL BRIDGE PROGRAM PROJECT.				
		REHABILITATION - BRIDGES		Structure Information	
				Str Number AADT	Truck Pct NHS
				0162114 5,300	5 N

#### District 1

### **State Highways**

Route / Street	Location	Improvements	Est. Cost	City	MY	P Years
	•	TAMP Category		•	Pas	t Current
I 290 ILL 110 EISENHOWER EXPWY	AT LOOMIS ST (OVERHEAD)	P.E. (PHASE II)	\$1,430,000	CHICAGO	2	2024
LISENTIOWER EXPWI	ILLINOIS SPECIAL BRIDGE PROGRAM PROJECT.					
		REHABILITATION - BRIDGES				
I 290 ILL 110 EISENHOWER EXPWY	AT LOOMIS ST (OVERHEAD)	LAND ACQUISITION	\$50,000	CHICAGO	2	2024
LISENI IOWEN EXFWI	ILLINOIS SPECIAL BRIDGE PROGRAM PROJECT.					
		REHABILITATION - BRIDGES				
I 290 ILL 110	AT LOOMIS ST (OVERHEAD)	CONSTRUCTION ENGINEERING	\$2,060,000	CHICAGO	2	2025-2029
EISENHOWER EXPWY	ILLINOIS SPECIAL BRIDGE PROGRAM PROJECT.					
		REHABILITATION - BRIDGES				
I 290 ILL 110 EISENHOWER EXPWY	AT RACINE AVE (OVERHEAD)	BRIDGE SUPERSTRUCTURE REPLACE	\$8,000,000	CHICAGO	2	2025-2029
		REHABILITATION - BRIDGES		Structure Information		
				<u>Str Number AADT</u> 0162115 9,750	Truck 10	Pct NHS N
				0102113 0,730		

#### District 1

### **State Highways**

T RACINE AVE (OVERHEAD)  T RACINE AVE (OVERHEAD)	P.E. (PHASE II)  REHABILITATION - BRIDGES  CONSTRUCTION ENGINEERING  REHABILITATION - BRIDGES	\$550,000 \$1,200,000	CHICAGO	1	2024 2025-2029
	REHABILITATION - BRIDGES  CONSTRUCTION ENGINEERING	]			
IT RACINE AVE (OVERHEAD)	CONSTRUCTION ENGINEERING	\$1,200,000	CHICAGO	2	2025-2029
T RACINE AVE (OVERHEAD)		\$1,200,000	CHICAGO	2	2025-2029
	REHABILITATION - BRIDGES				
		]			
OF WOLF RD TO WILL-COOK RD Miles = 1.01	DESIGNED OVERLAY	\$522,000	ORLAND PARK	3	2025-2029
	REHABILITATION - PAVEMENTS	]			
t NHS N		_			
4TH AVE TO WESTERN AVE	CRACK & JOINT SEALING	\$830,000	ORLAND PARK TINLEY PARK MARKHAM OAK FOREST ORLAND HILLS	2	2025-2029
	PRESERVATION - PAVEMENTS	]			
HARDING AVE TO 173RD ST Hiles = 2.99	SMART OVERLAY	\$3,800,000	CALUMET CITY LANSING	2	2024
	PRESERVATION - PAVEMENTS				
	Iiles = 1.01  t NHS N  4TH AVE TO WESTERN AVE  ARDING AVE TO 173RD ST	REHABILITATION - PAVEMENTS  TO WESTERN AVE  CRACK & JOINT SEALING  PRESERVATION - PAVEMENTS  ARDING AVE TO 173RD ST  SMART OVERLAY	REHABILITATION - PAVEMENTS  TO WESTERN AVE  CRACK & JOINT SEALING  PRESERVATION - PAVEMENTS  ARDING AVE TO 173RD ST  SMART OVERLAY  \$3,800,000	REHABILITATION - PAVEMENTS  THE AVE TO WESTERN AVE  CRACK & JOINT SEALING  \$830,000  ORLAND PARK TINLEY PARK MARKHAM OAK FOREST ORLAND HILLS  PRESERVATION - PAVEMENTS  ARDING AVE TO 173RD ST  SMART OVERLAY  \$3,800,000  CALUMET CITY LANSING	REHABILITATION - PAVEMENTS  THE AVE TO WESTERN AVE  CRACK & JOINT SEALING  S830,000  ORLAND PARK TINLEY PARK MARKHAM OAK FOREST ORLAND HILLS  PRESERVATION - PAVEMENTS  ARDING AVE TO 173RD ST  SMART OVERLAY  \$3,800,000  CALUMET CITY LANSING  2

### District 1

## State Highways

Route / Street	Location	Improvements	Est. Cost	City	MYP Years
		TAMP Category			Past Current
US 6 159TH ST	CAROL AVE TO ILL 83 (TORRENCE AVE) Miles = 3.83	SMART OVERLAY	\$4,800,000	CALUMET CITY SOUTH HOLLAND HARVEY	2 2024
		PRESERVATION - PAVEMENTS			
US 12 US 45 KENNEDY EXPY	US 12/45 (MANNHEIM RD) (SB) & ALL CONNECTED RAMPS	ADD AUXILIARY LANES	\$10,000,000	CHICAGO	1 2024
		INITIAL CONSTRUCTION - PAVEMENTS			
US 12 US 45 MANNHEIM RD	PROSPECT AVE TO S OF W HIGGINS RD Miles = 1.37	SMART OVERLAY	\$1,600,000	DES PLAINES	2 2025-2029
		PRESERVATION - PAVEMENTS			
US 12 US 45 MANNHEIM RD	AT I-190 (KENNEDY EXPWY)	MISCELLANEOUS	\$5,000,000	CHICAGO	1 2025-2029
		MAINTENANCE - PAVEMENTS			

### District 1

## State Highways

Route / Street	Location	Improvements	Est. Cost	City	MY	P Years
		TAMP Category			Pas	t Current
US 12 US 20 US 45 MANNHEIM RD	ILL 19 (IRVING PARK RD) TO US 20 (LAKE ST)	P.E. (PHASE I)	\$2,000,000	CHICAGO MELROSE PARK NORTHLAKE STONE PARK FRANKLIN PARK SCHILLER PARK	1	2025-2029
		SAFETY				
US 12 US 20 US 45 MANNHEIM RD	AT UP RR (PROVISO YARD) 0.1 MI S OF US 20	BRIDGE DECK OVERLAY BRIDGE JOINT REPLACE/REPAIR	\$7,087,000	MELROSE PARK	2	2025-2029
		PRESERVATION - BRIDGES				
US 12 US 20 US 45 LA GRANGE RD (EASTBOUND)	AT ILL 171 (ARCHER AVE / 79TH ST)	BRIDGE REPLACEMENT	\$5,000,000	WILLOW SPRINGS	6	2024
(E.GIBOOND)	ILLINOIS SPECIAL BRIDGE PROGRAM PROJECT.	RECONSTRUCTION - BRIDGES		Structure Information Str Number AADT 0160518 17,300	Truck 21	Pct NHS Y

#### District 1

### **State Highways**

Route / Street	Location	Improvements	Est. Cost	City	MYP Years
	•	TAMP Category			Past Current
US 12 US 20 US 45 LA GRANGE RD	AT ILL 171 (ARCHER AVE/79TH ST)	CONSTRUCTION ENGINEERING	\$650,000	WILLOW SPRINGS	3 2024
(EASTBOUND)					
	ILLINOIS SPECIAL BRIDGE PROGRAM PROJECT.				
		RECONSTRUCTION - BRIDGES			
US 12 US 20 95TH ST	AT DRAINAGE DITCH W OF 54TH AVE	CULVERT REPLACEMENT	\$1,000,000	OAK LAWN	3 2025-2029
		RECONSTRUCTION - BRIDGES		Structure Information	
				Str Number         AADT           0160641         32,100	Truck Pct NHS 3 Y
US 12 US 20 95TH ST STONY ISLAND AVE	AT STONY ISLAND AVE	BRIDGE REPLACEMENT RR SEPARATION REPLACEMENT INTERSECTION RECONSTN LOWER ROADWAY PUMP STATION LIGHTING ADA IMPROVEMENTS	\$58,700,000	CHICAGO	5 2025-2029
		RECONSTRUCTION - BRIDGES			

#### District 1

### **State Highways**

Route / Street	Location	Improvements	Est. Cost	City	MYP Years
	•	TAMP Category			Past Current
US 12 US 20 95TH ST STONY ISLAND AVE	AT STONY ISLAND AVE	RR FLAGGER	\$12,000,000	CHICAGO	5 2025-2029
		RECONSTRUCTION - BRIDGES			
US 12 US 20 95TH ST STONY ISLAND AVE	AT STONEY ISLAND AVE	RR ENGINEERING	\$1,000,000	CHICAGO	5 2024
		RECONSTRUCTION - BRIDGES			
US 12 US 20 95TH ST STONY ISLAND AVE	AT STONY ISLAND AVE	UTILITY ADJUSTMENT	\$1,000,000	CHICAGO	5 2025-2029
		RECONSTRUCTION - BRIDGES			

## District 1

## State Highways

Route / Street	Location	Improvements	Est. Cost	City	MYP Years
		TAMP Category			Past Current
US 12 US 20 95TH ST STONY ISLAND AVE	AT STONY ISLAND AVE	CONSTRUCTION ENGINEERING	\$9,000,000	CHICAGO	5 2025-2029
		RECONSTRUCTION - BRIDGES			
US 14 DEMPSTER ST	OZARK ST TO ILL 43 (WAUKEGAN RD)	DRAINAGE	\$5,000,000	MORTON GROVE	8 2025-2029
		MAINTENANCE - PAVEMENTS			
US 14 DEMPSTER ST	OZARK ST TO ILL 43 (WAUKEGAN RD)	LAND ACQUISITION	\$250,000	MORTON GROVE	5 <b>2024</b>
		MAINTENANCE - PAVEMENTS			
US 14 DEMPSTER ST	OZARK ST TO ILL 43 (WAUKEGAN RD)	CONSTRUCTION ENGINEERING	\$650,000	MORTON GROVE	2 2025-2029
		MAINTENANCE - PAVEMENTS			
US 20 LAKE ST	AT VILLA ST	BRIDGE DECK OVERLAY BRIDGE JOINT REPLACE/REPAIR	\$679,000	ELGIN	2 2025-2029
		PRESERVATION - BRIDGES			

### District 1

# State Highways

Route / Street	Location	Improvements	Est. Cost	City	MYP Years
		TAMP Category			Past Current
US 20 LAKE ST	AT SHALES PKWY	INTERCHANGE RECONSTRUCTION RETAINING WALL BRIDGE REPLACEMENT	\$45,000,000	ELGIN	5 2025-2029
		MISCELLANEOUS IMPROVEMENTS		Structure Information Str Number AADT 0160219 39,000	Truck Pct NHS 8 Y
US 20 LAKE ST	AT SHALES PKWY	P.E. (PHASE II)	\$2,250,000	ELGIN	5 <b>2024</b>
		MISCELLANEOUS IMPROVEMENTS			
US 20 LAKE ST	AT SHALES PKWY	P.E. (PHASE II)	\$2,250,000	ELGIN	4 2025-2029
		MISCELLANEOUS IMPROVEMENTS			
US 20 LAKE ST	AT SHALES PKWY	LAND ACQUISITION	\$2,000,000	ELGIN	5 <b>2024</b>
		MISCELLANEOUS IMPROVEMENTS			

## State Highways

Route / Street	Location	Improvements	Est. Cost	City	MYP Years
		TAMP Category			Past Current
US 20 LAKE ST	AT SHALES PKWY	LAND ACQUISITION	\$2,000,000	ELGIN	4 2025-2029
		MISCELLANEOUS IMPROVEMENTS			
US 20 LAKE ST	AT SHALES PKWY	CONSTRUCTION ENGINEERING	\$2,925,000	ELGIN	5 2025-2029
		MISCELLANEOUS IMPROVEMENTS			
US 20 LAKE ST	AT SHALES PKWY	CONSTRUCTION ENGINEERING	\$2,925,000	ELGIN	4 2025-2029
		MISCELLANEOUS IMPROVEMENTS			
US 20 LAKE ST	AT OAK AVE & AT BARTLETT RD	INTERSECTION IMPROVEMENT	\$3,058,000	BARTLETT	4 2025-2029
		SAFETY			
US 20 LAKE ST	I-294 (TRI-STATE TOLLWAY) TO WOLF RD	SIGNAL TIMING/PROGRESSION	\$209,000	NORTHLAKE	2 2025-2029
		MISCELLANEOUS IMPROVEMENTS			

### District 1

## State Highways

Route / Street	Location	Improvements	Est. Cost	City	MY	P Years
		TAMP Category			Pas	t Current
US 30 LINCOLN HWY	AT ILL 50 (CICERO AVE)	CONSTRUCTION ENGINEERING	\$1,000,000	MATTESON	1	2024
		MISCELLANEOUS IMPROVEMENTS				
US 30 14TH ST	HILLTOP AVE TO LOWE AVE Miles = 1.96	SMART OVERLAY ADA IMPROVEMENTS DRAINAGE	\$6,100,000	CHICAGO HEIGHTS	1	2024
		PRESERVATION - PAVEMENTS				
US 34 OGDEN AVE	AT WOLF RD	TRAF SIGNAL MODERNIZATION PAVEMENT MARKING ADA IMPROVEMENTS	\$600,000	WESTERN SPRINGS	5	2024
		MISCELLANEOUS IMPROVEMENTS				
US 34 OGDEN AVE	AT WOLF RD	MISCELLANEOUS	\$300,000	WESTERN SPRINGS	1	2024
		MISCELLANEOUS IMPROVEMENTS				
US 34 AT IHB RR E OF TI OGDEN AVE	AT IHB RR E OF TILDEN AVE	BRIDGE DECK OVERLAY BRIDGE JOINT REPLACE/REPAIR	\$3,264,000	LA GRANGE	2	2025-2029
		PRESERVATION - BRIDGES				

### District 1

### **State Highways**

Route / Street	Location	Improvements	Est. Cost	City	MYP Years
		TAMP Category			Past Current
US 41 CHURCH ST	US 41 (SKOKIE BLVD) AT CHURCH ST & CHURCH ST AT NILES CENTER RD	SIGNAL TIMING/PROGRESSION	\$81,000	SKOKIE	2 2025-2029
		MISCELLANEOUS IMPROVEMENTS			
US 41 SKOKIE BLVD	AT MAIN ST	SIGNAL TIMING/PROGRESSION	\$117,000	SKOKIE	2 2025-2029
		MISCELLANEOUS IMPROVEMENTS			
US 45 DES PLAINES RIVER RD	AT MCDONALD CREEK N OF ENCLAVE DR	BRIDGE DECK OVERLAY BRIDGE JOINT REPLACE/REPAIR	\$550,000		2 2024
		PRESERVATION - BRIDGES			
US 45 US 12 ELK BLVD	US 12/45 (LEE ST / MANNHEIM RD) TO US 12 (RAND RD) Miles = 0.20	STANDARD OVERLAY ADA IMPROVEMENTS	\$170,000	DES PLAINES	7 2025-2029
	ck Pct NHS	REHABILITATION - PAVEMENTS			
0.02 5,950 0.18	3.7 Y 0.0 N				
ILL 1 HALSTED ST	AT LITTLE CALUMET RIVER	BRIDGE REPAIR	\$1,290,000	CHICAGO	3 2025-2029
		MAINTENANCE - BRIDGES			

### **State Highways**

Route / Street	Location	Improvements	Est. Cost	City	MYP Years
		TAMP Category			Past Current
ILL 1 HALSTED ST	AT ILL 83 (147TH ST)	TRAF SIGNAL MODERNIZATION ADA IMPROVEMENTS	\$550,000	HARVEY	6 2025-2029
		MISCELLANEOUS IMPROVEMENTS			
ILL 7 143RD ST	WILL-COOK RD TO 108TH AVE	DRAINAGE	\$2,000,000	ORLAND PARK	1 2025-2029
		MAINTENANCE - PAVEMENTS			
ILL 7 143RD ST	WEST AVE TO SOUTHWEST HWY Miles = 0.16	WIDENING & RESURFACING	\$2,000,000	ORLAND PARK	1 2025-2029
		REHABILITATION - PAVEMENTS			
ILL 7 SOUTHWEST HWY	131ST ST TO 135TH ST	CONSTRUCTION ENGINEERING	\$1,500,000	PALOS PARK	4 2025-2029
		RECONSTRUCTION - PAVEMENTS			
ILL 7 SOUTHWEST HWY	AT ILL 43 (HARLEM AVE)	TRAF SIGNAL MODERNIZATION LEFT TURN LANES	\$950,000	WORTH	6 2025-2029
		MISCELLANEOUS IMPROVEMENTS			

## State Highways

Route / Street	Location	Improvements	Est. Cost	City	MYP Years
		TAMP Category			Past Current
ILL 21 MILWAUKEE AVE	N OF SANDERS RD TO S OF EUCLID AVE / LAKE AVE Miles = 0.42	INTERSECTION IMPROVEMENT RECONSTRUCTION TRAF SIGNAL MODERNIZATION SIGNAL TIMING/PROGRESSION	\$12,000,000	GLENVIEW	26 2025-2029
		SAFETY			
ILL 21 MILWAUKEE AVE (NORTHBOUND)	N OF SANDERS RD TO S OF EUCLID AVE / LAKE AVE Miles = 0.01	ADDITIONAL LANES	\$1,375,000	GLENVIEW	6 2025-2029
		INITIAL CONSTRUCTION - PAVEMENTS			
ILL 21 MILWAUKEE AVE	N OF SANDERS RD TO S OF EUCLID AVE / LAKE AVE	LAND ACQUISITION	\$850,000	GLENVIEW	21 2024
		MISCELLANEOUS IMPROVEMENTS			
ILL 21 MILWAUKEE AVE	N OF SANDERS RD TO S OF EUCLID AVE / LAKE AVE	LAND ACQUISITION	\$3,150,000	GLENVIEW	5 2025-2029
		MISCELLANEOUS IMPROVEMENTS			
ILL 21 MILWAUKEE AVE	N OF SANDERS RD TO S OF EUCLID AVE / LAKE AVE	CONSTRUCTION ENGINEERING	\$1,160,000	GLENVIEW	13 2025-2029
		MISCELLANEOUS IMPROVEMENTS			
					_

### District 1

## State Highways

Route / Street	Location	Improvements	Est. Cost	City	MYP Years
		TAMP Category			Past Current
ILL 21 MILWAUKEE AVE	AT US 14 (DEMPSTER ST)	BRIDGE DECK OVERLAY BRIDGE JOINT REPLACE/REPAIR	\$550,000	NILES	2 2025-2029
		PRESERVATION - BRIDGES			
ILL 43 WAUKEGAN RD	AT UP RR S OF VOLTZ RD	BRIDGE DECK OVERLAY BRIDGE JOINT REPLACE/REPAIR	\$1,189,000		2 <b>2024</b>
		PRESERVATION - BRIDGES			
WALIKEGAN RD	N OF MAIN ST TO OAKTON ST & HARLEM AVE TO US 14 (CALDWELL AVE) Miles = 1.31	STANDARD OVERLAY	\$990,000	NILES MORTON GROVE	5 2025-2029
Roadway Information		REHABILITATION - PAVEMENTS			
Miles AADT Truck F 0.87 14,940 3.3	Pct NHS 2 Y				
0.44 26,600 4.5	2 N				
	S OF CULLOM AVE TO S OF ILL 19 (IRVING PARK RD) Miles = 0.38	DESIGNED OVERLAY WIDENING EXISTING PAVEMENT SIGNAL TIMING/PROGRESSION LIGHTING	\$1,790,000	NORRIDGE	6 2025-2029
Roadway Information	2.4. NUO	REHABILITATION - PAVEMENTS	]		
Miles AADT Truck I 0.38 26,145 2.3	Pct NHS 3 Y				

### District 1

## State Highways

Route / Street	Location	Improvements	Est. Cost	City	MYP Years
	•	TAMP Category			Past Current
ILL 43 HARLEM AVE	ARMITAGE AVE TO ILL 64 (NORTH AVE)	SIGNAL TIMING/PROGRESSION	\$194,000	CHICAGO	2 2025-2029
		MISCELLANEOUS IMPROVEMENTS			
ILL 43 HARLEM AVE	47TH ST TO SANITARY & SHIP CANAL Miles = 0.50	DESIGNED OVERLAY STORM SEWER (NEW)	\$2,400,000	LYONS FOREST VIEW	8 2025-2029
Roadway Informatio	n	REHABILITATION - PAVEMENTS			
Miles AADT T 0.50 35,800	<u>Fruck Pct NHS</u> 4.2 Y				
ILL 43 HARLEM AVE	47TH ST TO SANITARY & SHIP CANAL	LAND ACQUISITION	\$200,000	LYONS FOREST VIEW	5 <b>2024</b>
		REHABILITATION - PAVEMENTS			
ILL 43 HARLEM AVE	AT SANITARY & SHIP CANAL	BRIDGE SUPERSTRUCTURE REHAB BRIDGE REPAIR	\$12,909,000	FOREST VIEW	8 2025-2029
	ILLINOIS SPECIAL BRIDGE PROGRAM PROJECT.				
		REHABILITATION - BRIDGES		Structure Information Str Number AADT	Truck Pct NHS
				0160315 17,900	4 Y
				0160991 17,900	4 Y
ILL 43 HARLEM AVE	AT SANITARY & SHIP CANAL	CONSTRUCTION ENGINEERING	\$1,700,000	FOREST VIEW	8 2025-2029
	ILLINOIS SPECIAL BRIDGE PROGRAM PROJECT.				
		REHABILITATION - BRIDGES			

#### District 1

### **State Highways**

Route / Street	Location	Improvements	Est. Cost	City	MYP Years
		TAMP Category			Past Current
ILL 43 HARLEM AVE	AT BRC RR (65TH ST)	RR GRADE SEPARATION WATER MAIN TRAF SIGNAL REPLACEMENT ADA IMPROVEMENTS RR FLAGGER	\$75,000,000	BEDFORD PARK	5 2025-2029
		INITIAL CONSTRUCTION - BRIDGES			
ILL 43 HARLEM AVE	AT BRC RR (65TH ST)	RR FLAGGER	\$1,000,000	BEDFORD PARK	5 2025-2029
		INITIAL CONSTRUCTION - BRIDGES			
ILL 43 HARLEM AVE	AT BRC RR (65TH ST)	UTILITY ADJUSTMENT	\$4,000,000	BEDFORD PARK	5 2025-2029
		INITIAL CONSTRUCTION - BRIDGES			
ILL 43 HARLEM AVE	AT BRC RR (65TH ST)	CONSTRUCTION ENGINEERING	\$11,250,000	BEDFORD PARK	5 2025-2029
		INITIAL CONSTRUCTION - BRIDGES			

## District 1

## State Highways

Route / Street	Location	Improvements	Est. Cost	City	MYP Years
	·	TAMP Category			Past Current
ILL 43 HARLEM AVE	78TH ST TO 90TH ST Miles = 1.52	TRAF SIGNAL MODERNIZATION TRAF SIGNAL REPLACEMENT ADA IMPROVEMENTS CORRIDOR IMPROVEMENT	\$3,745,000	BRIDGEVIEW	6 <b>2024</b>
		MISCELLANEOUS IMPROVEMENTS			
ILL 43 HARLEM AVE	AT US 12/20 (95TH ST) 0.6 MI N OF I-294 (TRI-STATE TOLLWAY)	RR FLAGGER	\$300,000	BRIDGEVIEW	1 2024
		REHABILITATION - BRIDGES			
ILL 43 HARLEM AVE	AT US 12/20 (95TH ST) 0.6 MI N OF I-294 (TRI-STATE TOLLWAY)	UTILITY ADJUSTMENT	\$500,000	BRIDGEVIEW	1 2024
		REHABILITATION - BRIDGES			
ILL 43 HARLEM AVE	AT US 12/20 (95TH ST) 0.6 MI N OF I-294 (TRI-STATE TOLLWAY)	CONSTRUCTION ENGINEERING	\$1,250,000	BRIDGEVIEW	1 2024
	ILLINOIS SPECIAL BRIDGE PROGRAM PROJECT.	REHABILITATION - BRIDGES			
ILL 50 CICERO AVE	AT I-55 (STEVENSON EXPWY)	INTERCHANGE RECONSTRUCTION INTERSECTION RECONSTN RAMP REPAIR BRIDGE REPAIR ADA IMPROVEMENTS MISCELLANEOUS IMPROVEMENTS	\$8,750,000	CHICAGO	2 2025-2029

### **State Highways**

Route / Street	Location	Improvements	Est. Cost	City	M)	P Years
		TAMP Category			Pas	st Current
ILL 50 CICERO AVE	AT I-55 (STEVENSON EXPWY)	P.E. (PHASE II)	\$406,000	CHICAGO	2	2024
		MISCELLANEOUS IMPROVEMENTS				
ILL 50 CICERO AVE	AT I-55 (STEVENSON EXPWY)	P.E. (PHASE II)	\$406,000	CHICAGO	2	2025-2029
		MISCELLANEOUS IMPROVEMENTS				
ILL 50 CICERO AVE	AT I-55 (STEVENSON EXPWY)	LAND ACQUISITION	\$740,000	CHICAGO	2	2024
		MISCELLANEOUS IMPROVEMENTS				
ILL 50 CICERO AVE	AT I-55 (STEVENSON EXPWY)	CONSTRUCTION ENGINEERING	\$1,000,000	CHICAGO	2	2025-2029
		MISCELLANEOUS IMPROVEMENTS				
ILL 50 CICERO AVE	63RD ST TO 111TH ST	P.E. (PHASE I)	\$1,000,000	CHICAGO HOMETOWN OAK LAWN	1	2025-2029
		SAFETY				

### District 1

## State Highways

Route / Street	Location	Improvements	Est. Cost	City	MYP Years
	•	TAMP Category			Past Current
ILL 50 ILL 83 CICERO AVE	S OF 131ST ST TO N OF 147TH ST	CRACK & JOINT SEALING	\$210,000	ALSIP CRESTWOOD MIDLOTHIAN	2 <b>2024</b>
		PRESERVATION - PAVEMENTS			
ILL 50 CICERO AVE	ILL 83 (147TH ST) TO 157TH ST Miles = 1.25	SMART OVERLAY	\$1,600,000	OAK FOREST MIDLOTHIAN	2 2025-2029
		PRESERVATION - PAVEMENTS			
ILL 50 CICERO AVE	US 6 (159TH ST) TO 163RD ST Miles = 0.50	SMART OVERLAY ADA IMPROVEMENTS	\$600,000	OAK FOREST	2 2024
		PRESERVATION - PAVEMENTS			

## District 1

## State Highways

Route / Street	Location	Improvements	Est. Cost	City	MYP Years
		TAMP Category			Past Current
ILL 53 I 290	LAKE-COOK RD TO DES PLAINE AVE - (BUS ON SHOULDER)	SHOULDER REPAIR SIGNING (NEW) PAVEMENT MARKING	\$11,738,000	ARLINGTON HEIGHTS PALATINE ROLLING MEADOWS SCHAUMBURG ELK GROVE VILLAGE ITASCA ADDISON WOOD DALE ELMHURST BERKELEY HILLSIDE WESTCHESTER BELLWOOD BROADVIEW MAYWOOD FOREST PARK	2 2025-2029
		MAINTENANCE - PAVEMENTS			
ILL 53	LAKE-COOK RD TO ILL 68 (DUNDEE RD)	NOISE BARRIERS  MISCELLANEOUS IMPROVEMENTS	\$7,400,000	ARLINGTON HEIGHTS	7 2025-2029
ILL 53 W FR RD WILKE RD	US 12 (RAND RD) TO ANDERSON DR Miles = 0.98	STANDARD OVERLAY	\$395,000	PALATINE	6 2025-2029
	k Pct <u>NHS</u> 0.0 N	REHABILITATION - PAVEMENTS			

### District 1

## State Highways

Route / Street	Location	Improvements	Est. Cost	City	MYP Years
	•	TAMP Category			Past Currer
ILL 53	S OF US 12 (RAND RD) TO ILL 62 (ALGONQUIN RD)	BRIDGE NEW DECK BRIDGE SUPERSTRUCTURE REPLACE	\$46,000,000	ARLINGTON HEIGHTS PALATINE ROLLING MEADOWS	8 2025-202
		REHABILITATION - BRIDGES		Structure Information	T   D   NIIIO
				<u>Str Number AADT</u> 0160371 40,400	Truck Pct NHS 6 Y
				0160970 48,250	5 Y
				0160370 49,230	5 Y
				0160372 53,500	5 Y
				0161120 52,500	5 Y
				,	
ILL 53	S OF US 12 (RAND RD) TO ILL 62 (ALGONQUIN RD)	BRIDGE NEW DECK BRIDGE SUPERSTRUCTURE REPLACE	\$29,000,000	ARLINGTON HEIGHTS PALATINE ROLLING MEADOWS	1 2025-202
		REHABILITATION - BRIDGES		Structure Information	
				Str Number AADT	Truck Pct NHS
				0160371 40,400	6 Y
				0160970 48,250	5 Y
				0160372 89,000	5 Y
				0160375 52,500	5 Y
				0161120 52,500	5 Y
ILL 53	S OF US 12 (RAND RD) TO ILL 62 (ALGONQUIN RD)	P.E. (PHASE II)	\$7,000,000	ARLINGTON HEIGHTS PALATINE ROLLING MEADOWS	2 <b>2024</b>
		REHABILITATION - BRIDGES			
ILL 53	S OF US 12 (RAND RD) TO ILL 62 (ALGONQUIN RD)	P.E. (PHASE II)	\$4,803,000	ARLINGTON HEIGHTS PALATINE ROLLING MEADOWS	2 2025-202
		REHABILITATION - BRIDGES			

## State Highways

Route / Street	Location	Improvements	Est. Cost	City	MYP Years
		TAMP Category			Past Current
ILL 53	S OF US 12 (RAND RD) TO ILL 62 (ALGONQUIN RD)	CONSTRUCTION ENGINEERING	\$13,003,000	ARLINGTON HEIGHTS	8 2025-2029
		REHABILITATION - BRIDGES			
ILL 53	AT EUCLID AVE	BRIDGE SUPERSTRUCTURE REHAB	\$11,600,000	ROLLING MEADOWS	4 2025-2029
	ILLINOIS SPECIAL BRIDGE PROGRAM PROJECT.				
		REHABILITATION - BRIDGES		Structure Information	
				Str Number         AADT           0161018         18,000	Truck Pct NHS 4 N
ILL 58 GOLF RD	POPLAR CREEK TRIB 0.3 MI E OF ROHRSSEN RD	CULVERT REPAIR	\$707,000		7 <b>2024</b>
		MAINTENANCE - BRIDGES			
ILL 58 GOLF RD	ILL 59 (SUTTON RD) TO WINDSONG DR Miles = 3.21	STANDARD OVERLAY ADA IMPROVEMENTS	\$2,300,000	HOFFMAN ESTATES SCHAUMBURG	4 2025-2029
Roadway Information		REHABILITATION - PAVEMENTS			
Miles AADT Truck	<u>k Pct NHS</u> 2.3 Y				
ILL 58 GOLF RD	AT BARRINGTON RD	INTERSECTION IMPROVEMENT TRAF SIGNAL MODERNIZATION ADA IMPROVEMENTS	\$3,500,000	HOFFMAN ESTATES	5 2025-2029
		SAFETY			

### District 1

# State Highways

Route / Street	Location	Improvements	Est. Cost	City	M	P Years
	•	TAMP Category			Pas	t Current
	I-294 (TRI-STATE TOLLWAY) TO LINCOLN ST Miles = 3.10	SMART OVERLAY	\$5,200,000	NILES MORTON GROVE	2	2025-2029
		PRESERVATION - PAVEMENTS				
ILL 58 DEMPSTER ST	AT I-94 (EDENS EXPWY)	BRIDGE DECK OVERLAY BRIDGE JOINT REPLACE/REPAIR	\$1,686,000	SKOKIE	2	2024
		PRESERVATION - BRIDGES				
	LAKE-COOK RD / MAIN ST TO ILL 68 (DUNDEE RD) Miles = 2.33	SMART OVERLAY CRACK & JOINT SEALING ADA IMPROVEMENTS	\$600,000	BARRINGTON BARRINGTON HILLS	2	2024
		PRESERVATION - PAVEMENTS				
ILL 59 SUTTON RD	AT I-90 (JANE ADDAMS MEMORIAL TOLLWAY)	BRIDGE DECK OVERLAY BRIDGE JOINT REPLACE/REPAIR PRESERVATION - BRIDGES	\$3,000,000	HOFFMAN ESTATES	6	2025-2029

# District 1

# State Highways

Route / Street	Location	Improvements	Est. Cost	City	MYP Years
		TAMP Category			Past Current
ILL 62 ALGONQUIN RD	AT SPRING CREEK 1.4 MI W OF ILL 59	BRIDGE REPLACEMENT	\$5,630,000	BARRINGTON HILLS	7 2025-2029
		RECONSTRUCTION - BRIDGES		Structure Information Str Number AADT	Truck Pct NHS
				0160580 25,600	5 Y
ILL 62 ALGONQUIN RD	AT SPRING CREEK 1.4 MI W OF ILL 59	P.E. (PHASE II)	\$750,000	BARRINGTON HILLS	2 2025-2029
		RECONSTRUCTION - BRIDGES			
ILL 62 ALGONQUIN RD	AT SPRING CREEK 1.4 MI W OF ILL 59	LAND ACQUISITION	\$100,000	BARRINGTON HILLS	2 2025-2029
		RECONSTRUCTION - BRIDGES			
ILL 62 ALGONQUIN RD	AT SPRING CREEK 1.4 MI W OF ILL 59	CONSTRUCTION ENGINEERING	\$850,000	BARRINGTON HILLS	2 2025-2029
		RECONSTRUCTION - BRIDGES			
ILL 64 NORTH AVE N FR RD	I-294 (TRI-STATE TOLLWAY) TO ILL 43 (HARLEM AVE) & N FR RD: 7TH AVE (HOSPITAL ENTRANCE) TO 5TH AVE Miles = 5.99	STANDARD OVERLAY ADA IMPROVEMENTS	\$9,900,000	NORTHLAKE MELROSE PARK RIVER GROVE ELMWOOD PARK RIVER FOREST	5 2025-2029
Roadway Information		REHABILITATION - PAVEMENTS			
Miles AADT Tru 5.88 42,735	uck Pct NHS 6.1 Y				
0.11	0.0 N				

### District 1

# State Highways

Route / Street	Location	Improvements	Est. Cost	City	MYP Years
		TAMP Category			Past Current
ILL 64 NORTH AVE	I-294 (TRI-STATE TOLLWAY) TO ILL 43 (HARLEM AVE) & N FR RD: 7TH AVE (HOSPITAL ENTRANCE) TO 5TH AVE	CONSTRUCTION ENGINEERING	\$1,400,000	NORTHLAKE MELROSE PARK RIVER GROVE ELMWOOD PARK RIVER FOREST	2 2025-2029
		REHABILITATION - PAVEMENTS			
			· 		
ILL 64 NORTH AVE	AT IHB RR W OF 25TH AVE	NEW PUMP	\$7,000,000	MELROSE PARK	5 2025-2029
		MISCELLANEOUS IMPROVEMENTS			
ILL 64 NORTH AVE	AT IHB RR W OF 25TH AVE	STORM SEWER (NEW)	\$2,000,000	MELROSE PARK	8 2025-2029
	IDOT PARTICIPATION IN PROJECT.				
		MISCELLANEOUS IMPROVEMENTS			
ILL 64 NORTH AVE	AT IHB RR W OF 25TH AVE	P.E. (PHASE II)	\$1,000,000	MELROSE PARK	2 2025-2029
		MISCELLANEOUS IMPROVEMENTS			
ILL 64 NORTH AVE	AT IHB RR W OF 25TH AVE	LAND ACQUISITION	\$500,000	MELROSE PARK	8 2025-2029
	IDOT PARTICIPATION IN PROJECT.				
		MISCELLANEOUS IMPROVEMENTS			

#### District 1

### **State Highways**

Route / Street	Location	Improvements	Est. Cost	City	MY	P Years
		TAMP Category			Past	Current
ILL 64 NORTH AVE	AT IHB RR W OF 25TH AVE	UTILITY ADJUSTMENT	\$20,000	MELROSE PARK	12	2025-2029
		MISCELLANEOUS IMPROVEMENTS				
ILL 64 NORTH AVE	AT IHB RR W OF 25TH AVE	CONSTRUCTION ENGINEERING	\$1,000,000	MELROSE PARK	2	2025-2029
		MISCELLANEOUS IMPROVEMENTS				
ILL 64 NORTH AVE	CENTRAL PARK AVE TO DAMEN AVE Miles = 2.05	STANDARD OVERLAY	\$1,060,000	CHICAGO	3	2025-2029
Roadway Information Miles AADT Tru 2.05 23,900	uck Pct NHS 3.3 Y	REHABILITATION - PAVEMENTS				
ILL 68 DUNDEE RD	E BRANCH SALT CREEK 0.6 MI E OF QUENTIN RD	LEFT TURN LANES DRAINAGE CULVERT REPLACEMENT ADA IMPROVEMENTS	\$2,500,000	PALATINE	8	2025-2029
		MISCELLANEOUS IMPROVEMENTS				
ILL 68 DUNDEE RD	E OF KENNICOTT AVE TO NORTHGATE PARKWAY Miles = 3.60	STANDARD OVERLAY ADA IMPROVEMENTS RR FLAGGER	\$4,000,000	ARLINGTON HEIGHTS BUFFALO GROVE WHEELING	5	2025-2029
Roadway Information Miles AADT Tru 3.60 27,658	uck Pct NHS 2.7 Y	REHABILITATION - PAVEMENTS				

# District 1

# State Highways

Route / Street	Location	Improvements	Est. Cost	City	MYP Years
	•	TAMP Category			Past Current
ILL 72 ILL 83 HIGGINS RD	I-290 (EISENHOWER EXPWY) RAMPS (NB) TO 0.1 MI NW OF LANDMEIER RD	CONSTRUCTION ENGINEERING	\$1,300,000	ELK GROVE VILLAGE SCHAUMBURG DES PLAINES	1 2025-2029
		PRESERVATION - PAVEMENTS			
ILL 72 HIGGINS RD	AT WILLOW CREEK 0.3 MI W OF I-90	BRIDGE DECK OVERLAY BRIDGE JOINT REPLACE/REPAIR	\$550,000	ROSEMONT DES PLAINES	2 <b>2024</b>
		PRESERVATION - BRIDGES			
ILL 72 HIGGINS RD	E OF FAIRVIEW AVE TO I-90 RAMP (WB) Miles = 0.63	STANDARD OVERLAY	\$3,105,000	CHICAGO PARK RIDGE	2 2025-2029
		REHABILITATION - PAVEMENTS			
ILL 83 COLLEGE DR	AT NAVAJO CREEK W OF S NAGLE AVE	CULVERT REPLACEMENT	\$1,000,000	PALOS HEIGHTS	7 2025-2029
		RECONSTRUCTION - BRIDGES		Structure Information Str Number AADT 0161027 15,600	Truck Pct NHS 6 Y
ILL 83 127TH ST	AT CAL SAG CHANNEL	BRIDGE NEW DECK BRIDGE SUPERSTRUCTURE REPLACE	\$11,000,000	ALSIP	8 <b>2024</b>
		REHABILITATION - BRIDGES		Structure Information Str Number AADT	Truck Pct NHS
				0160570 19,100	8 Y

### District 1

# State Highways

Route / Street	Location	Improvements	Est. Cost	City	MYP Years
		TAMP Category			Past Current
ILL 83 SIBLEY BLVD	AT UP RR 0.2 MI E OF STATE ST / INDIANA AVE	BRIDGE DECK OVERLAY BRIDGE JOINT REPLACE/REPAIR BRIDGE REPAIR RR FLAGGER	\$1,840,000	DOLTON	5 2025-2029
		PRESERVATION - BRIDGES			
ILL 171 ARCHER AVE	AT IHB RR 0.1 MI S OF 59TH ST	BRIDGE DECK OVERLAY BRIDGE JOINT REPLACE/REPAIR	\$589,000	SUMMIT	2 2025-2029
		PRESERVATION - BRIDGES			
_					
ILL 171 ARCHER AVE	AT 95TH ST	INTERSECTION RECONSTN CULVERT REPLACEMENT	\$8,350,000		20 2025-2029
AROHERAVE		SAFETY	ı		
		SAFETY			
ILL 171	AT 95TH ST	CONSTRUCTION ENGINEERING	\$1,000,000		2 2025-2029
ARCHER AVE		MISSELL ANESULO IMPROVEMENTO	ı		
		MISCELLANEOUS IMPROVEMENTS			
ILL 171 ARCHER AVE	AT 95TH ST	LANDSCAPING	\$800,000		12 2025-2029
		MISCELLANEOUS IMPROVEMENTS			

### **State Highways**

Route / Street	Location	Improvements	Est. Cost	City	MYP Years
	•	TAMP Category			Past Current
ILL 171 FIRST AVE	ROOSEVELT RD TO 22ND ST (CERMAK RD)	DRAINAGE	\$1,794,000	MAYWOOD NORTH RIVERSIDE	1 <b>2024</b>
		MAINTENANCE - PAVEMENTS			
ILL 171 FIRST AVE	ROOSEVELT RD TO 22ND ST (CERMAK RD)	LAND ACQUISITION	\$400,000	MAYWOOD NORTH RIVERSIDE	8 2025-2029
	IDOT PARTICIPATION IN PROJECT.				
		MAINTENANCE - PAVEMENTS			
17TH AVE	I-290 (EISENHOWER EXPWY) TO 14TH ST	SIGNAL TIMING/PROGRESSION	\$201,000	BROADVIEW	2 2025-2029
		MISCELLANEOUS IMPROVEMENTS			
25TH AVE	AT SALT CREEK 0.3 MI S OF CERMAK RD	BRIDGE REPLACEMENT	\$5,500,000		2 2025-2029
		RECONSTRUCTION - BRIDGES		Structure Information Str Number AADT 0160689 7,450	Truck Pct NHS 3 N
25TH AVE	AT SALT CREEK 0.3 MI S OF CERMAK RD	P.E. (PHASE II)	\$715,000		2 2025-2029
		RECONSTRUCTION - BRIDGES			

# District 1

# State Highways

•	TAMP Category				
	TAIIII Category			Pas	st Current
AT SALT CREEK 0.3 MI S OF CERMAK RD	LAND ACQUISITION	\$100,000		1	2024
	RECONSTRUCTION - BRIDGES				
AT SALT CREEK 0.3 MI S OF CERMAK RD	CONSTRUCTION ENGINEERING	\$825,000		2	2025-2029
	RECONSTRUCTION - BRIDGES				
AT RIVERSIDE DR	SIGNAL TIMING/PROGRESSION	\$77,000	BERWYN	2	2025-2029
	MISCELLANEOUS IMPROVEMENTS				
AT DES PLAINES RIVER	BRIDGE DECK OVERLAY BRIDGE JOINT REPLACE/REPAIR	\$1,188,000	NORTH RIVERSIDE	2	2025-2029
	PRESERVATION - BRIDGES				
AT I-90/94 (DAN RYAN EXPWY) & CTA	BRIDGE DECK OVERLAY BRIDGE JOINT REPLACE/REPAIR	\$2,448,000	CHICAGO	2	2024
	PRESERVATION - BRIDGES				
	AT SALT CREEK 0.3 MI S OF CERMAK RD  AT RIVERSIDE DR  AT DES PLAINES RIVER	AT SALT CREEK 0.3 MI S OF CERMAK RD  CONSTRUCTION ENGINEERING  RECONSTRUCTION - BRIDGES  AT RIVERSIDE DR  SIGNAL TIMING/PROGRESSION  MISCELLANEOUS IMPROVEMENTS  AT DES PLAINES RIVER  BRIDGE DECK OVERLAY BRIDGE JOINT REPLACE/REPAIR  AT I-90/94 (DAN RYAN EXPWY) & CTA  BRIDGE DECK OVERLAY BRIDGE DECK OVERLAY BRIDGE JOINT REPLACE/REPAIR	RECONSTRUCTION - BRIDGES  AT SALT CREEK 0.3 MI S OF CERMAK RD  CONSTRUCTION ENGINEERING  RECONSTRUCTION - BRIDGES  AT RIVERSIDE DR  SIGNAL TIMING/PROGRESSION  \$77,000  MISCELLANEOUS IMPROVEMENTS  AT DES PLAINES RIVER  BRIDGE DECK OVERLAY BRIDGE JOINT REPLACE/REPAIR  AT I-90/94 (DAN RYAN EXPWY) & CTA  BRIDGE DECK OVERLAY BRIDGE JOINT REPLACE/REPAIR	AT SALT CREEK 0.3 MI S OF CERMAK RD  CONSTRUCTION ENGINEERING  RECONSTRUCTION - BRIDGES  AT RIVERSIDE DR  SIGNAL TIMING/PROGRESSION  S77,000  BERWYN  MISCELLANEOUS IMPROVEMENTS  AT DES PLAINES RIVER  BRIDGE DECK OVERLAY BRIDGE JOINT REPLACE/REPAIR  AT 1-90/94 (DAN RYAN EXPWY) & CTA  BRIDGE DECK OVERLAY	AT SALT CREEK 0.3 MI S OF CERMAK RD  CONSTRUCTION ENGINEERING  RECONSTRUCTION - BRIDGES  AT RIVERSIDE DR  SIGNAL TIMING/PROGRESSION  \$77,000 BERWYN  MISCELLANEOUS IMPROVEMENTS  AT DES PLAINES RIVER  BRIDGE DECK OVERLAY BRIDGES  PRESERVATION - BRIDGES  AT 1-90/94 (DAN RYAN EXPWY) & CTA  BRIDGE DECK OVERLAY BRIDGE DECK OVERLAY BRIDGE JOINT REPLACE/REPAIR  \$2,448,000 CHICAGO 2

### District 1

# State Highways

/ Street	Location	Improvements	Est. Cost	City	/M	P Years
		TAMP Category			Pa	st Current
ŀ	PLAINFIELD RD	STANDARD OVERLAY INTERSECTION IMPROVEMENT NEW MEDIAN ADA IMPROVEMENTS	\$8,300,000	WESTERN SPRINGS COUNTRYSIDE HINSDALE	7	2024
Information		REHABILITATION - PAVEMENTS				
			•			
		CONSTRUCTION ENGINEERING	\$1,350,000	WESTERN SPRINGS COUNTRYSIDE HINSDALE	4	2025-2029
		REHABILITATION - PAVEMENTS				
•	12/20/45	STANDARD OVERLAY WIDENING EXISTING PAVEMENT INTERSECTION IMPROVEMENT ADA IMPROVEMENTS	\$9,015,000	COUNTRYSIDE	7	2025-2029
Information		REHABILITATION - PAVEMENTS				
14,600 5.1	n					
		CONSTRUCTION ENGINEERING	\$1,175,000	COUNTRYSIDE	3	2025-2029
		REHABILITATION - PAVEMENTS	]			
			1			
	Information AADT Truck Policy	E OF I-294 (TRI-STATE TOLLWAY) TO W OF PLAINFIELD RD Miles = 1.76  Information AADT Truck Pct NHS 16,882 4.5 N  E OF I-294 (TRI-STATE TOLLWAY) TO W OF PLAINFIELD RD  US 12/20/45 (LA GRANGE RD) TO EAST AVE & AT US 12/20/45 Miles = 0.49  Information AADT Truck Pct NHS	E OF I-294 (TRI-STATE TOLLWAY) TO W OF PLAINFIELD RD Miles = 1.76  INFORMATION MILES = 1.76  REHABILITATION - PAVEMENTS  VIS 12/20/45 (LA GRANGE RD) TO EAST AVE & AT US 12/20/45 MILES = 0.49  INFORMATION REHABILITATION - PAVEMENT INTERSECTION IMPROVEMENT ADA IMPROVEMENT ADA IMPROVEMENTS  REHABILITATION - PAVEMENTS  REHABILITATION - PAVEMENT INTERSECTION IMPROVEMENT ADA IMPROVEMENTS  REHABILITATION - PAVEMENTS  REHABILITATION - PAVEMENTS  CONSTRUCTION ENGINEERING  12/20/45 (LA GRANGE RD) TO EAST AVE & AT US 12/20/45 (LA GRANGE RD) TO EAST AVE & AT US 12/20/45 (LA GRANGE RD) TO EAST AVE & AT US 12/20/45 (LA GRANGE RD) TO EAST AVE & AT US 12/20/45	TAMP Category   STANDARD OVERLAY   \$8,300,000	TAMP Category   STANDARD OVERLAY   \$8,300,000   WESTERN SPRINGS COUNTRYSIDE   HINSDALE	TAMP Category

### District 1

# State Highways

Route / Street	Location	Improvements	Est. Cost	City	M	P Years
		TAMP Category			Pas	st Current
(	VB CONNECTOR ILL 171 (ARCHER AVE) TO ILL 50 CICERO AVE) Miles = 5.90	STANDARD OVERLAY ADA IMPROVEMENTS	\$7,500,000	JUSTICE BRIDGEVIEW BURBANK WILLOW SPRINGS	1	2025-2029
Roadway Information		REHABILITATION - PAVEMENTS				
Miles AADT Truck Po 5.25 27,446 10.2						
0.65 21,500 14.7	N					
79TH ST 8	88TH AVE TO ILL 50 (CICERO AVE)	SIGNAL TIMING/PROGRESSION	\$1,150,000	JUSTICE BRIDGEVIEW BURBANK	2	2025-2029
		MISCELLANEOUS IMPROVEMENTS				
107TH ST #	AT CREEK 2.4 MI W OF 104TH ST	CULVERT REPLACEMENT	\$425,000		2	2025-2029
		RECONSTRUCTION - BRIDGES				
	PULASKI RD TO SACRAMENTO AVE Miles = 1.25	DESIGNED OVERLAY	\$800,000	CHICAGO	2	2025-2029
Roadway Information		REHABILITATION - PAVEMENTS	]			
Miles         AADT         Truck Po           1.25         13,535         4.4	ct <u>NHS</u> N					
111TH ST	ILL 7 (SOUTHWEST HWY) TO OKETO AVE	SIGNAL TIMING/PROGRESSION	\$164,000	WORTH PALOS HILLS	2	2024
		MISCELLANEOUS IMPROVEMENTS				

### District 1

# State Highways

Route / Street	Location	Improvements	Est. Cost	City	MYP Year	ırs
		TAMP Category			Past Curr	rent
111TH ST	OAK PARK AVE TO RIDGELAND AVE	SIGNAL TIMING/PROGRESSION	\$170,000	WORTH	2 <b>202</b> 4	<u>?</u> 4
		MISCELLANEOUS IMPROVEMENTS				
123RD ST	AT CREEK 0.3 MI E OF US 45	CULVERT REPLACEMENT	\$1,210,000	PALOS PARK	7 <b>202</b> 4	24
		RECONSTRUCTION - BRIDGES				
123RD ST	AT MILL CREEK W OF 90TH AVE	CULVERT REPLACEMENT	\$400,000	PALOS PARK	7 2024	 <u>2</u> 4
		RECONSTRUCTION - BRIDGES				
127TH ST	WIRETON RD TO SACRAMENTO AVE	SIGNAL TIMING/PROGRESSION	\$560,000	BLUE ISLAND	2 2024	<u></u> <u>2</u> 4
		MISCELLANEOUS IMPROVEMENTS				
131ST ST	AT METRA RR	BRIDGE DECK OVERLAY BRIDGE JOINT REPLACE/REPAIR	\$545,000		2 2025-2	2029
		PRESERVATION - BRIDGES				

### District 1

### **State Highways**

Route / Street	Location	Improvements	Est. Cost	City	MYP Years
		TAMP Category			Past Current
143RD ST	AT CREEK CROSSING DR	INTERSECTION IMPROVEMENT TRAF SIGNAL INSTALLATION SIGNAL TIMING/PROGRESSION	\$1,050,000	ORLAND PARK	16 2025-2029
		SAFETY			
ADDISON ST	AT I-90/94 (KENNEDY EXPWY)	BRIDGE DECK OVERLAY BRIDGE JOINT REPLACE/REPAIR	\$1,381,000	CHICAGO	2 2025-2029
		PRESERVATION - BRIDGES	1		
		TRESERVATION - BRIDGES			
ADDISON ST	ILL 171 (CUMBERLAND AVE) TO FOREST PRESERVE DR Miles = 0.56	STANDARD OVERLAY	\$715,000	CHICAGO	17 2025-2029
Roadway Information Miles AADT Tru 0.56 6,500	ck Pct NHS 4.0 N	REHABILITATION - PAVEMENTS			
AUSTIN AVE	GUNNISON ST TO N OF ILL 19 (IRVING PARK RD) Miles = 1.08	STANDARD OVERLAY	\$1,495,000	CHICAGO	7 2025-2029
	ck Pct NHS	REHABILITATION - PAVEMENTS			
1.08 10,385	3.8 N				

#### District 1

### **State Highways**

Route / Street	Location	Improvements	Est. Cost	City	MY	P Years
		TAMP Category			Pas	t Current
BARRINGTON RD	S OF ILL 62 (ALGONQUIN RD) TO CENTRAL RD Miles = 0.01	ADDITIONAL LANES ADA IMPROVEMENTS	\$9,225,000	SOUTH BARRINGTON	8	2024
		INITIAL CONSTRUCTION - PAVEMENTS				
BARRINGTON RD	S OF ILL 62 (ALGONQUIN RD) TO CENTRAL RD Miles = 1.53	RECONSTRUCTION CULVERT REPLACEMENT TRAF SIGNAL MODERNIZATION TRAF SIGNAL REPLACEMENT	\$6,150,000	SOUTH BARRINGTON	6	2024
Roadway Information Miles AADT Tru 1.53 20,215	uck Pct NHS 4.8 Y	RECONSTRUCTION - PAVEMENTS				
BARRINGTON RD	S OF ILL 62 (ALGONQUIN RD) TO CENTRAL RD	LAND ACQUISITION	\$706,000	SOUTH BARRINGTON	1	2024
		INITIAL CONSTRUCTION - PAVEMENTS				
BARRINGTON RD	S OF ILL 62 (ALGONQUIN RD) TO CENTRAL RD	UTILITY ADJUSTMENT	\$500,000	SOUTH BARRINGTON	8	2024
		INITIAL CONSTRUCTION - PAVEMENTS				

#### District 1

### **State Highways**

Route / Street	Location	Improvements	Est. Cost	City	MYP	Years
		TAMP Category			Past	Current
BARRINGTON RD	S OF ILL 62 (ALGONQUIN RD) TO CENTRAL RD	CONSTRUCTION ENGINEERING	\$1,000,000	SOUTH BARRINGTON	8	2024
		INITIAL CONSTRUCTION - PAVEMENTS				
BARRINGTON RD	S OF ILL 62 (ALGONQUIN RD) TO CENTRAL RD	CONSTRUCTION ENGINEERING	\$1,000,000	SOUTH BARRINGTON	4 2	025-2029
		INITIAL CONSTRUCTION - PAVEMENTS				
BARRINGTON RD	AT I-90 (JANE ADDAMS MEMORIAL TOLLWAY)	INTERCHANGE RECONSTRUCTION	\$4,233,000	HOFFMAN ESTATES	1	2024
		RECONSTRUCTION - PAVEMENTS				
BUSSE HWY	US 14 (MINER ST) TO DEE RD Miles = 1.71	STANDARD OVERLAY ADA IMPROVEMENTS	\$3,200,000	DES PLAINES PARK RIDGE	7 2	025-2029
	<u>k Pct NHS</u> 4.6 N	REHABILITATION - PAVEMENTS				
BUSSE HWY	DEE RD TO TOUHY AVE Miles = 1.47	STANDARD OVERLAY	\$1,300,000	PARK RIDGE	1 2	025-2029
	<u>k Pct NHS</u> 4.1 N	REHABILITATION - PAVEMENTS				

# District 1

# State Highways

Route / Street	Location	Improvements	Est. Cost	City	MY	P Years
		TAMP Category			Pas	t Current
	MCDANIEL AVE TO ASHLAND AVE & ASBURY AVE TO SHERMAN AVE Miles = 0.24	STANDARD OVERLAY	\$200,000	EVANSTON	1	2024
Roadway Information		REHABILITATION - PAVEMENTS				
Miles AADT Truck F 0.24 3,250 13.9	Pot NHS P N					
1ST AVENUE CUTOFF	CERMAK RD: DUPAGE CO LINE TO ILL 43 (HARLEM AVE); S FR RD - CERMAK RD TO GARDNER RD & 1ST AVE CUTOFF: FIRST AVE TO CERMAK RD Miles = 6.57	DESIGNED OVERLAY SIDEWALKS	\$7,200,000	WESTCHESTER NORTH RIVERSIDE BROADVIEW	3	2025-2029
Roadway Information		REHABILITATION - PAVEMENTS				
Miles AADT Truck F 2.71 22,304 2.9	P <u>ct NHS</u> 9 N					
0.23 23,500 3.6						
0.23 23,300 3.6						
2.66 31,088 3.1						
0.21 800 0.0						
0.21 0.0						
1ST AVENUE CUTOFF	CERMAK RD: DUPAGE CO LINE TO ILL 43 (HARLEM AVE); S FR RD - CERMAK RD TO GARDNER RD & 1ST AVE CUTOFF: FIRST AVE TO CERMAK RD	CONSTRUCTION ENGINEERING	\$1,100,000	WESTCHESTER NORTH RIVERSIDE BROADVIEW	1	2025-2029
		REHABILITATION - PAVEMENTS				
	US 12 (RAND RD) TO ALGONQUIN RD Miles = 1.07	RECONSTRUCTION RETAINING WALL	\$2,375,000	DES PLAINES	1	2024
Roadway Information Miles AADT Truck F 1.07 17,433 4.4	Pct NHS 1 N	RECONSTRUCTION - PAVEMENTS				

# District 1

# State Highways

Route / Street	Location	Improvements	Est. Cost	City	MYP Years
		TAMP Category			Past Current
DES PLAINES RIVER RD	N OF WINONA AVE	DRAINAGE EROSION CONTROL	\$465,000	SCHILLER PARK	7 2025-2029
		MAINTENANCE - PAVEMENTS			
DES PLAINES RIVER RD	N OF WINONA AVE	LANDSCAPING	\$15,000	SCHILLER PARK	5 2025-2029
		MAINTENANCE - PAVEMENTS			
DEVON AVE	AT DES PLAINES RIVER	BRIDGE REPLACEMENT	\$3,000,000	PARK RIDGE	7 2025-2029
		RECONSTRUCTION - BRIDGES		Structure Information	
				Str Number AADT	Truck Pct NHS
				0160832 7,850	3 N
DEVON AVE	ILL 50 (CICERO AVE) TO KENTON AVE / LEMONT AVE	SIGNAL TIMING/PROGRESSION	\$363,000	LINCOLNWOOD	2 2025-2029
		MISCELLANEOUS IMPROVEMENTS			
DEVON AVE	AT N BRANCH CHICAGO RIVER	BRIDGE DECK OVERLAY BRIDGE JOINT REPLACE/REPAIR	\$550,000	CHICAGO	2 2025-2029
		PRESERVATION - BRIDGES			

#### District 1

### **State Highways**

Route / Street	Location	Improvements	Est. Cost	City	M	P Years
		TAMP Category			Pas	t Current
DIXIE HWY	167TH ST TO I-80	SIGNAL TIMING/PROGRESSION	\$418,000	HAZEL CREST EAST HAZEL CREST	2	2024
		MISCELLANEOUS IMPROVEMENTS				
DIXIE HWY	SYCAMORE DR TO HARWOOD AVE Miles = 0.42	STANDARD OVERLAY DRAINAGE ADA IMPROVEMENTS RR FLAGGER	\$2,000,000	HOMEWOOD	8	2025-2029
Roadway Information		REHABILITATION - PAVEMENTS				
Miles AADT Truck	<u>k Pct NHS</u> 9.6 N					
DIXIE HWY	THORN CREEK TRIB 0.4 MI N OF ILL 1	CULVERT REPLACEMENT	\$940,000	CHICAGO HEIGHTS	7	2025-2029
		RECONSTRUCTION - BRIDGES				
DOTY AVE	110TH ST TO S OF KENSINGTON AVE (PS #27)	DREDGING	\$1,000,000	CHICAGO	8	2025-2029
		MISCELLANEOUS IMPROVEMENTS				
DUNDEE RD	I-94 (EDENS EXPWY) TO FOREST WAY DR Miles = 0.69	STANDARD OVERLAY ADA IMPROVEMENTS	\$800,000	GLENCOE NORTHBROOK	2	2025-2029
	<u>k Pct NHS</u> 3.8 N	REHABILITATION - PAVEMENTS				

#### District 1

# State Highways

Route / Street	Location	Improvements	Est. Cost	City	MYP Years
		TAMP Category			Past Current
EAST AVE	AT 47TH ST	TRAF SIGNAL INSTALLATION ADA IMPROVEMENTS LIGHTING DRAINAGE RR CROSSING IMPROVEMENT	\$10,900,000	MC COOK COUNTRYSIDE	8 2025-2029
		MISCELLANEOUS IMPROVEMENTS			
EAST AVE	AT 47TH ST	RR INTERCONNECT RR FLAGGER	\$700,000	MC COOK COUNTRYSIDE	5 2025-2029
		SAFETY			
EAST AVE	AT 47TH ST	CONSTRUCTION ENGINEERING	\$1,650,000	MC COOK COUNTRYSIDE	2 2025-2029
		MISCELLANEOUS IMPROVEMENTS			
EAST AVE	47TH ST TO W 55TH ST Miles = 1.02	STANDARD OVERLAY ADA IMPROVEMENTS	\$1,638,000	MC COOK COUNTRYSIDE	6 2025-2029
Roadway Information Miles AADT 1.02 17,441	ion <u>Truck Pct NHS</u> 10.6 N	REHABILITATION - PAVEMENTS			
FOREST AVE	AT DES PLAINES RIVER	BRIDGE DECK OVERLAY BRIDGE JOINT REPLACE/REPAIR ADA IMPROVEMENTS	\$650,000	RIVERSIDE	6 2025-2029
		PRESERVATION - BRIDGES			
			_		

#### District 1

### **State Highways**

Location	Improvements	Est. Cost	City	MYP	<b>Years</b>
•	TAMP Category		•	Past	Current
ILL 68 (DUNDEE RD) TO WILLOW RD Miles = 1.27	DESIGNED OVERLAY	\$885,000	WINNETKA	5	2024
Dot NIUS	REHABILITATION - PAVEMENTS				
0 N					
AT DITCH N OF WILLOW RD	CULVERT REPLACEMENT	\$1,000,000		6 2	2025-2029
ILLINOIS SPECIAL BRIDGE PROGRAM PROJECT.					
	RECONSTRUCTION - BRIDGES		Structure Information	Truck D	ot NI⊔Q
			0162309 2,400	17	N
BUTTERFIELD CREEK 1.3 MI N OF ILL 1 (N HALSTED ST)	BRIDGE REPAIR BRIDGE JOINT REPLACE/REPAIR BRIDGE DECK OVERLAY	\$2,300,000	GLENWOOD	15 2	2025-2029
	MAINTENANCE - BRIDGES				
S OF SCOTT AVE TO S OF KENILWORTH AVE Miles = 2.80	STANDARD OVERLAY	\$2,030,000	GLENCOE WINNETKA KENILWORTH	8 2	2025-2029
Pct NHS 0 N	REHABILITATION - PAVEMENTS				
	ILL 68 (DUNDEE RD) TO WILLOW RD  Miles = 1.27  Pct NHS 0 N  AT DITCH N OF WILLOW RD  ILLINOIS SPECIAL BRIDGE PROGRAM PROJECT.  BUTTERFIELD CREEK 1.3 MI N OF ILL 1 (N HALSTED ST)  S OF SCOTT AVE TO S OF KENILWORTH AVE Miles = 2.80	ILL 68 (DUNDEE RD) TO WILLOW RD  Miles = 1.27  PCT NHS  O N  AT DITCH N OF WILLOW RD  LILINOIS SPECIAL BRIDGE PROGRAM PROJECT.  BUTTERFIELD CREEK 1.3 MI N OF ILL 1 (N HALSTED ST)  BUTTERFIELD CREEK 1.3 MI N OF ILL 1 (N HALSTED BRIDGE JOINT REPLACE/REPAIR BRIDGE DECK OVERLAY MAINTENANCE - BRIDGES  S OF SCOTT AVE TO S OF KENILWORTH AVE Miles = 2.80  REHABILITATION - PAVEMENTS	ILL 68 (DUNDEE RD) TO WILLOW RD  Miles = 1.27  REHABILITATION - PAVEMENTS  AT DITCH N OF WILLOW RD  CULVERT REPLACEMENT  *\$1,000,000  ILLINOIS SPECIAL BRIDGE PROGRAM PROJECT.  RECONSTRUCTION - BRIDGES  BUTTERFIELD CREEK 1.3 MI N OF ILL 1 (N HALSTED BRIDGE REPAIR BRIDGE DECK OVERLAY MAINTENANCE - BRIDGES  \$2,300,000  S OF SCOTT AVE TO S OF KENILWORTH AVE Miles = 2.80  REHABILITATION - PAVEMENTS	ILL 68 (DUNDEE RD) TO WILLOW RD  DESIGNED OVERLAY  REHABILITATION - PAVEMENTS  REHABILITATION - PAVEMENTS  O N  AT DITCH N OF WILLOW RD  LILLINOIS SPECIAL BRIDGE PROGRAM PROJECT.  RECONSTRUCTION - BRIDGES  Structure Information SIT Number AADT 0162309 2,400  BUTTERFIELD CREEK 1.3 MI N OF ILL 1 (N HALSTED ST)  BUTTERFIELD CREEK 1.3 MI N OF ILL 1 (N HALSTED BRIDGE DECK OVERLAY MAINTENANCE - BRIDGES  S OF SCOTT AVE TO S OF KENILWORTH AVE  STANDARD OVERLAY  MILLINOIS SPECIAL BRIDGE DECK OVERLAY  MAINTENANCE - BRIDGES  S OF SCOTT AVE TO S OF KENILWORTH AVE  REHABILITATION - PAVEMENTS  REHABILITATION - PAVEMENTS	ILL 68 (DUNDEE RD) TO WILLOW RD  DESIGNED OVERLAY  S885,000  WINNETKA  5  REHABILITATION - PAVEMENTS  AT DITCH N OF WILLOW RD  CULVERT REPLACEMENT  SIT, Number AADT Truck Professory  RECONSTRUCTION - BRIDGES  STructure Information SIT Number AADT Truck Professory  O162309 2,400 17  BUTTERFIELD CREEK 1.3 MI N OF ILL 1 (N HALSTED BRIDGE REPAIR BRIDGE DECK OVERLAY  MAINTENANCE - BRIDGES  SOF SCOTT AVE TO S OF KENILWORTH AVE  STANDARD OVERLAY  REHABILITATION - PAVEMENTS  REHABILITATION - PAVEMENTS  REHABILITATION - PAVEMENTS

### District 1

# State Highways

Route / Street	Location	Improvements	Est. Cost	City	MYP Years
		TAMP Category			Past Current
IDA B WELLS DR	AT OLD POST OFFICE & OVER S BRANCH CHICAGO RIVER  ILLINOIS SPECIAL BRIDGE PROGRAM PROJECT.	BRIDGE SUPERSTRUCTURE REPLACE BRIDGE SUPERSTRUCTURE REHAB BRIDGE NEW DECK BRIDGE JOINT REPLACE/REPAIR BRIDGE DECK OVERLAY DRAINAGE LIGHTING	\$22,585,000	CHICAGO	7 2025-2029
	ILLINUIS SPECIAL DRIDGE PRUGRAM PROJECT.				
		REHABILITATION - BRIDGES		Structure Information Str Number AADT	Truck Pct NHS
				0160460 75,600	1 Y
				0160461 75,600	1 Y
				0160462 75,600	1 Y
				0162445 75,600	1 Y
IDA B WELLS DR	AT OLD POST OFFICE & OVER S BRANCH CHICAGO RIVER	P.E. (PHASE II)	\$1,350,000	CHICAGO	3 2024
	ILLINOIS SPECIAL BRIDGE PROGRAM PROJECT.				
		REHABILITATION - BRIDGES			
IDA B WELLS DR	AT OLD POST OFFICE & AT S BRANCH CHICAGO RIVER	CONSTRUCTION ENGINEERING	\$2,800,000	CHICAGO	7 2025-2029
	ILLINOIS SPECIAL BRIDGE PROGRAM PROJECT.				
		REHABILITATION - BRIDGES			
JOLIET RD	AT BRAINARD RD	INTERSECTION IMPROVEMENT	\$1,130,000	COUNTRYSIDE	7 2025-2029
		SAFETY			

### District 1

# State Highways

Location	Improvements	Est. Cost	City	MYP Years
•	TAMP Category		•	Past Current
S OF US 12/20 (95TH ST) TO 111TH ST Miles = 1.78	STANDARD OVERLAY ADA IMPROVEMENTS MILLED RUMBLE STRIP	\$784,000	PALOS HILLS	4 2025-2029
de Det - NUIO	REHABILITATION - PAVEMENTS			
0.0 N				
AT CAL SAG CHANNEL	BRIDGE SUPERSTRUCTURE REHAB BRIDGE PAINTING	\$13,220,000	ROBBINS	6 2025-2029
ILLINOIS SPECIAL BRIDGE PROGRAM PROJECT.				
	REHABILITATION - BRIDGES		Structure Information	Truck Pct NHS
			0160762 17,700	6 N
AT CAL SAG CHANNEL	CONSTRUCTION ENGINEERING	\$1,980,000	ROBBINS	2 2025-2029
ILLINOIS SPECIAL BRIDGE PROGRAM PROJECT.				
	REHABILITATION - BRIDGES			
OVER CSXT RR & WIRETON RD	BRIDGE SUPERSTRUCTURE REPLACE	\$30,000,000	BLUE ISLAND	2 2025-2029
	REHABILITATION - BRIDGES		Structure Information	
			Str Number         AAD I           0162430         17,700	Truck Pct NHS 6 N
OVER CSXT RR & WIRETON RD	RR ENGINEERING RR FLAGGER	\$120,000	BLUE ISLAND	1 2025-2029
	REHABILITATION - BRIDGES			
	S OF US 12/20 (95TH ST) TO 111TH ST Miles = 1.78  St. Pct. NHS 0.0 N  AT CAL SAG CHANNEL  ILLINOIS SPECIAL BRIDGE PROGRAM PROJECT.  AT CAL SAG CHANNEL  ILLINOIS SPECIAL BRIDGE PROGRAM PROJECT.  OVER CSXT RR & WIRETON RD	S OF US 12/20 (95TH ST) TO 111TH ST  Miles = 1.78  STANDARD OVERLAY ADA IMPROVEMENTS MILLED RUMBLE STRIP  REHABILITATION - PAVEMENTS  2.0 N  AT CAL SAG CHANNEL  ILLINOIS SPECIAL BRIDGE PROGRAM PROJECT.  BRIDGE SUPERSTRUCTURE REHAB BRIDGE PAINTING  CONSTRUCTION ENGINEERING  ILLINOIS SPECIAL BRIDGE PROGRAM PROJECT.  REHABILITATION - BRIDGES  OVER CSXT RR & WIRETON RD  BRIDGE SUPERSTRUCTURE REPLACE  REHABILITATION - BRIDGES  OVER CSXT RR & WIRETON RD  REHABILITATION - BRIDGES  OVER CSXT RR & WIRETON RD  REHABILITATION - BRIDGES  OVER CSXT RR & WIRETON RD  REHABILITATION - BRIDGES  OVER CSXT RR & WIRETON RD  REHABILITATION - BRIDGES  REHABILITATION - BRIDGES	S OF US 12/20 (95TH ST) TO 111TH ST  Miles = 1.78  STANDARD OVERLAY ADA IMPROVEMENTS MILLED RUMBLE STRIP REHABILITATION - PAVEMENTS  3 T3,220,000  REHABILITATION - BRIDGES  AT CAL SAG CHANNEL  ILLINOIS SPECIAL BRIDGE PROGRAM PROJECT.  REHABILITATION - BRIDGES  AT CAL SAG CHANNEL  CONSTRUCTION ENGINEERING  \$1,980,000  BRIDGE SUPERSTRUCTURE REHAB BRIDGES  \$1,980,000  REHABILITATION - BRIDGES  OVER CSXT RR & WIRETON RD  REHABILITATION - BRIDGES  OVER CSXT RR & WIRETON RD  REHABILITATION - BRIDGES  OVER CSXT RR & WIRETON RD  RR ENGINEERING RR FLAGGER  \$120,000	S OF US 12/20 (95TH ST) TO 111TH ST Miles = 1.78  STANDARD OVERLAY ADA IMPROVEMENTS MILLED RUMBLE STRIP REHABILITATION - PAVEMENTS  AT CAL SAG CHANNEL  BRIDGE SUPERSTRUCTURE REHAB BRIDGE PAINTING  Structure Information Str Number AADT 0160762 17.700  AT CAL SAG CHANNEL  CONSTRUCTION ENGINEERING \$1,980,000 ROBBINS  AT CAL SAG CHANNEL  CONSTRUCTION ENGINEERING \$1,980,000 ROBBINS  TREHABILITATION - BRIDGES  OVER CSXT RR & WIRETON RD  BRIDGE SUPERSTRUCTURE REPLACE \$30,000,000 BLUE ISLAND  REHABILITATION - BRIDGES  Structure Information Str Number AADT 0160742 17.700  TREHABILITATION - BRIDGES  STRUCTURE REPLACE \$30,000,000 BLUE ISLAND  REHABILITATION - BRIDGES  OVER CSXT RR & WIRETON RD  REHABILITATION - BRIDGES  STRUCTURE INFORMATION Str Number AADT 0162430 17.700  OVER CSXT RR & WIRETON RD  REHABILITATION - BRIDGES  STRUCTURE INFORMATION STR Number AADT 0162430 17.700  OVER CSXT RR & WIRETON RD  REHABILITATION - BRIDGES  STRUCTURE INFORMATION STR Number AADT 0162430 17.700  OVER CSXT RR & WIRETON RD  REHABILITATION - BRIDGES  STRUCTURE INFORMATION STR Number AADT 0162430 17.700  OVER CSXT RR & WIRETON RD  REHABILITATION - BRIDGES  STRUCTURE INFORMATION STR Number AADT 0162430 17.700  OVER CSXT RR & WIRETON RD  REHABILITATION - BRIDGES  STRUCTURE INFORMATION STR Number AADT 0162430 17.700

### District 1

# State Highways

Route / Street	Location	Improvements	Est. Cost	City	MYP Years
		TAMP Category			Past Current
KEDZIE AVE	OVER CSXT RR & WIRETON RD	P.E. (PHASE I)	\$1,000,000	BLUE ISLAND	2 <b>2024</b>
		REHABILITATION - BRIDGES			
KEDZIE AVE	OVER CSXT RR & WIRETON RD	P.E. (PHASE I)	\$1,000,000	BLUE ISLAND	1 2025-2029
		REHABILITATION - BRIDGES			
KEDZIE AVE	OVER CSXT RR & WIRETON RD	P.E. (PHASE II)	\$3,900,000	BLUE ISLAND	2 2025-2029
		REHABILITATION - BRIDGES			
KEDZIE AVE	OVER CSXT RR & WIRETON RD	CONSTRUCTION ENGINEERING	\$4,500,000	BLUE ISLAND	2 2025-2029
		REHABILITATION - BRIDGES			
LAWRENCE AVE	AT DES PLAINES RIVER	BRIDGE DECK OVERLAY BRIDGE JOINT REPLACE/REPAIR	\$1,319,000	CHICAGO	2 2025-2029
		PRESERVATION - BRIDGES			
					_

### District 1

# State Highways

Route / Street	Location	Improvements	Est. Cost	City	MYP Years
	•	TAMP Category			Past Current
MAIN ST	WHEELER DR TO ILL 83/171 (ARCHER AVE)	BRIDGE REPLACEMENT CULVERT REPLACEMENT DRAINAGE	\$11,000,000	LEMONT	7 2025-2029
		RECONSTRUCTION - BRIDGES	]		
MAIN ST	WHEELER DR TO ILL 83/171 (ARCHER AVE)	CONSTRUCTION ENGINEERING	\$865,000	LEMONT	2 2025-2029
		RECONSTRUCTION - BRIDGES			
MICHIGAN AVE	AT I-55 (STEVENSON EXPWY)	BRIDGE DECK OVERLAY BRIDGE JOINT REPLACE/REPAIR	\$1,205,000	CHICAGO	2 2025-2029
		PRESERVATION - BRIDGES	]		
MORGAN ST	63RD ST TO 79TH ST & 82ND ST TO 87TH ST Miles = 2.13	STANDARD OVERLAY SMART OVERLAY ADA IMPROVEMENTS	\$1,700,000	CHICAGO	6 2025-2029
Roadway Information	1	PRESERVATION - PAVEMENTS	]		
Miles AADT Tr 1.50 2,052	ruck Pct NHS 0.0 N				
0.63 1,600	0.0 N				

#### District 1

### **State Highways**

Route / Street	Location	Improvements	Est. Cost	City	MYP Years
		TAMP Category			Past Current
OAKTON ST	AT DES PLAINES RIVER	BRIDGE DECK OVERLAY BRIDGE JOINT REPLACE/REPAIR	\$1,128,000	DES PLAINES	2 2025-2029
		PRESERVATION - BRIDGES			
OHIO ST	AT N BRANCH CHICAGO RIVER, KINGSBURY ST & UP	CONSTRUCTION ENGINEERING	\$1,000,000	CHICAGO	2 2024
	ILLINOIS SPECIAL BRIDGE PROGRAM PROJECT.				
		MAINTENANCE - BRIDGES			
PALATINE RD	OVER SALT CREEK (0.1 MI E OF ROSELLE RD)	CULVERT REPLACEMENT	\$250,000	PALATINE	2 2025-2029
		RECONSTRUCTION - BRIDGES			
PALATINE RD	AT SALT CREEK 0.2 MI W OF WINSTON DR (W OF ILL 53)	CULVERT REPLACEMENT	\$1,700,000	PALATINE	6 2025-2029
		RECONSTRUCTION - BRIDGES		Structure Information Str Number AADT	Truck Pct NHS
				0162653 17,000	5 Y
PALATINE RD	AT SALT CREEK 0.2 MI W OF WINSTON DR (W OF ILL 53)	LAND ACQUISITION	\$200,000	PALATINE	5 <b>2024</b>
		RECONSTRUCTION - BRIDGES			

#### District 1

### **State Highways**

Route / Street	Location	Improvements	Est. Cost	City	MYP Years
		TAMP Category			Past Current
PALATINE RD N FR RD N WILKE RD	WILLIAMS DR TO ALISON DR Miles = 0.79	STANDARD OVERLAY	\$800,000	PALATINE	8 2025-2029
		REHABILITATION - PAVEMENTS			
PALATINE RD S FR RD	E OF US 12 (RAND RD) TO E OF PINECREST DR Miles = 3.61	STANDARD OVERLAY ADA IMPROVEMENTS	\$1,283,000	ARLINGTON HEIGHTS PROSPECT HEIGHTS WHEELING	7 2025-2029
Roadway Information Miles AADT 0.32	on <u>Truck Pct NHS</u> 0.0 N	REHABILITATION - PAVEMENTS			
0.99	0.0 N				
0.49	0.0 N				
0.49	0.0 N				
0.59	0.0 N				
0.34	0.0 N				
0.39	0.0 N				
PAULINA ST	127TH ST TO VERMONT AVE Miles = 0.34	STANDARD OVERLAY	\$146,000	CALUMET PARK	2 2025-2029
Roadway Information Miles AADT 0.34	on Truck Pct NHS 0.0 N	REHABILITATION - PAVEMENTS			

# District 1

# State Highways

Location	Improvements	Est. Cost	City	MYP	Years
	TAMP Category			Past	Current
0.1 MI E OF ASHLAND AVE TO W OF WELLS ST Miles = 1.53	STANDARD OVERLAY ADA IMPROVEMENTS	\$1,860,000	CHICAGO	6 2	025-2029
uck Pct NHS	REHABILITATION - PAVEMENTS				
13.5 Y					
RACINE AVE & CN RR 1.3 MI W OF I-94	BRIDGE REPLACEMENT ADA IMPROVEMENTS	\$48,000,000	CHICAGO	14 2	025-2029
ILLINOIS SPECIAL BRIDGE PROGRAM PROJECT.					
	RECONSTRUCTION - BRIDGES				
			0160396 15,500	12	Y NHS
RACINE AVE & CN RR 1.3 MI W OF I-94	RR FLAGGER	\$300,000	CHICAGO	1	2024
ILLINOIS SPECIAL BRIDGE PROGRAM PROJECT.					
	RECONSTRUCTION - BRIDGES				
RACINE AVE & CN RR 1.3 MI W OF I-94	CONSTRUCTION ENGINEERING	\$5,750,000	CHICAGO	7	2024
II I INOIS SPECIAL RRIDGE PROGRAM PRO JECT					
	RECONSTRUCTION - BRIDGES				
COLUMBUS AVE TO US 12 (95TH ST) Miles = 1.05	SMART OVERLAY	\$1,000,000	CHICAGO HOMETOWN OAK LAWN	2	2024
	PRESERVATION - PAVEMENTS				
	0.1 MI E OF ASHLAND AVE TO W OF WELLS ST Miles = 1.53  LICK PCt NHS 13.5 Y  RACINE AVE & CN RR 1.3 MI W OF I-94  ILLINOIS SPECIAL BRIDGE PROGRAM PROJECT.  RACINE AVE & CN RR 1.3 MI W OF I-94  ILLINOIS SPECIAL BRIDGE PROGRAM PROJECT.  RACINE AVE & CN RR 1.3 MI W OF I-94  ILLINOIS SPECIAL BRIDGE PROGRAM PROJECT.  COLUMBUS AVE TO US 12 (95TH ST)	O.1 MI E OF ASHLAND AVE TO W OF WELLS ST  Miles = 1.53  STANDARD OVERLAY ADA IMPROVEMENTS  REHABILITATION - PAVEMENTS  RECONSTRUCTION - PAVEMENTS  RECONSTRUCTION - BRIDGES  RACINE AVE & CN RR 1.3 MI W OF I-94  RECONSTRUCTION - BRIDGES  RACINE AVE & CN RR 1.3 MI W OF I-94  CONSTRUCTION - BRIDGES  RACINE AVE & CN RR 1.3 MI W OF I-94  RECONSTRUCTION ENGINEERING  ILLINOIS SPECIAL BRIDGE PROGRAM PROJECT.  RECONSTRUCTION - BRIDGES  COLUMBUS AVE TO US 12 (95TH ST)  SMART OVERLAY	D.1 MI E OF ASHLAND AVE TO W OF WELLS ST Miles = 1.53  STANDARD OVERLAY ADA IMPROVEMENTS  REHABILITATION - PAVEMENTS  REHABILITATION - PAVEMENTS  REACINE AVE & CN RR 1.3 MI W OF I-94  RACINE AVE & CN RR 1.3 MI W OF I-94  RACINE AVE & CN RR 1.3 MI W OF I-94  RECONSTRUCTION - BRIDGES  RACINE AVE & CN RR 1.3 MI W OF I-94  RECONSTRUCTION - BRIDGES  RACINE AVE & CN RR 1.3 MI W OF I-94  CONSTRUCTION - BRIDGES  RACINE AVE & CN RR 1.3 MI W OF I-94  RECONSTRUCTION - BRIDGES  RACINE AVE & CN RR 1.3 MI W OF I-94  CONSTRUCTION - BRIDGES  COLUMBUS AVE TO US 12 (95TH ST)  SMART OVERLAY  \$1,000,000	TAMP Category  0.1 MI E OF ASHLAND AVE TO W OF WELLS ST Miles = 1.53  STANDARD OVERLAY ADA IMPROVEMENTS  REHABILITATION - PAVEMENTS  RECONSTRUCTION - BRIDGES  COLUMBUS AVE & CN RT 1.3 MI W OF I-94  CONSTRUCTION - BRIDGES  COLUMBUS AVE TO US 12 (95TH ST)  SMART OVERLAY  \$1,000,000  CHICAGO HOMETOWN OAK LAWN	TÂMP Category

# District 1

# State Highways

Route / Street	Location	Improvements	Est. Cost	City	MYP Years
		TAMP Category			Past Current
RAND RD	AT DES PLAINES RIVER  ILLINOIS SPECIAL BRIDGE PROGRAM PROJECT.	BRIDGE REPLACEMENT RETAINING WALL ADA IMPROVEMENTS	\$14,000,000	DES PLAINES	17 <b>2024</b>
		RECONSTRUCTION - BRIDGES		Structure Information	
				Str Number         AADT           0160362         25,500	Truck Pct NHS 4 N
RAND RD	AT DES PLAINES RIVER	CONSTRUCTION ENGINEERING	\$800,000	DES PLAINES	3 <b>2024</b>
	ILLINOIS SPECIAL BRIDGE PROGRAM PROJECT.				
		RECONSTRUCTION - BRIDGES			
RAND RD	AT DES PLAINES RIVER	CONSTRUCTION ENGINEERING	\$800,000	DES PLAINES	3 2025-2029
	ILLINOIS SPECIAL BRIDGE PROGRAM PROJECT.				
		RECONSTRUCTION - BRIDGES			
RIDGE BLVD	HOWARD ST TO 0.3 MI S OF PRATT BLVD (PEDESTRIAN IMPROVEMENTS)	MISCELLANEOUS	\$2,000,000	CHICAGO	5 2025-2029
		MISCELLANEOUS IMPROVEMENTS			
RIDGE BLVD	HOWARD ST TO 0.3 MI S OF PRATT BLVD (PEDESTRIAN IMPROVEMENTS)	LAND ACQUISITION	\$100,000	CHICAGO	2 2024
		MISCELLANEOUS IMPROVEMENTS			
	(PEDESTRIAN IMPROVEMENTS)		\$100,000	CHICAGO	

### District 1

# State Highways

Location	Improvements	Est. Cost	City	MYP Years
	TAMP Category			Past Current
AT IHB RR & GARDNER RD	BRIDGE DECK OVERLAY BRIDGE JOINT REPLACE/REPAIR	\$3,423,000	WESTCHESTER	2 2024
	PRESERVATION - BRIDGES			
N OF CARROLL AVE TO ROOSEVELT RD Miles = 1.52	DESIGNED OVERLAY ADA IMPROVEMENTS	\$1,100,000	CHICAGO	6 2025-2029
	REHABILITATION - PAVEMENTS			
Pct NHS .9 N				
(WEST ELEVATED) OVER 26TH ST CONNECTION	BRIDGE NEW DECK	\$300,000	CICERO	3 2025-2029
	REHABILITATION - BRIDGES		Structure Information Str Number AADT 0162465 100	Truck Pct NHS N/A N
AT N BRANCH CHICAGO RIVER 0.6 MI E OF ILL 43	BRIDGE REPLACEMENT TRAF SIGNAL MODERNIZATION ADA IMPROVEMENTS	\$5,200,000	NILES	15 2025-2029
	RECONSTRUCTION - BRIDGES		Structure Information	T 1 B 1 1110
			0160363 27,000	Truck Pct NHS 6 Y
AT KOSTNER AVE	TRAF SIGNAL MODERNIZATION ADA IMPROVEMENTS	\$720,000	LINCOLNWOOD	4 2024
	MISCELLANEOUS IMPROVEMENTS			
	AT IHB RR & GARDNER RD  N OF CARROLL AVE TO ROOSEVELT RD Miles = 1.52  Pct NHS 9 N  (WEST ELEVATED) OVER 26TH ST CONNECTION  AT N BRANCH CHICAGO RIVER 0.6 MI E OF ILL 43	AT IHB RR & GARDNER RD  BRIDGE DECK OVERLAY BRIDGE JOINT REPLACE/REPAIR  PRESERVATION - BRIDGES  N OF CARROLL AVE TO ROOSEVELT RD Miles = 1.52  DESIGNED OVERLAY ADA IMPROVEMENTS  REHABILITATION - PAVEMENTS  (WEST ELEVATED) OVER 26TH ST CONNECTION  BRIDGE NEW DECK  REHABILITATION - BRIDGES  AT N BRANCH CHICAGO RIVER 0.6 MI E OF ILL 43  BRIDGE REPLACEMENT TRAF SIGNAL MODERNIZATION ADA IMPROVEMENTS  RECONSTRUCTION - BRIDGES  AT KOSTNER AVE  TRAF SIGNAL MODERNIZATION ADA IMPROVEMENTS	AT IHB RR & GARDNER RD  BRIDGE DECK OVERLAY BRIDGE DECK OVERLAY BRIDGE JOINT REPLACE/REPAIR  PRESERVATION - BRIDGES  N OF CARROLL AVE TO ROOSEVELT RD DESIGNED OVERLAY ADA IMPROVEMENTS  REHABILITATION - PAVEMENTS  REHABILITATION - PAVEMENTS  (WEST ELEVATED) OVER 26TH ST CONNECTION  BRIDGE NEW DECK \$300,000  REHABILITATION - BRIDGES  AT N BRANCH CHICAGO RIVER 0.6 MI E OF ILL 43  BRIDGE REPLACEMENT TRAF SIGNAL MODERNIZATION ADA IMPROVEMENTS  RECONSTRUCTION - BRIDGES  AT KOSTNER AVE  TRAF SIGNAL MODERNIZATION ADA IMPROVEMENTS  RECONSTRUCTION - BRIDGES  \$720,000	AT IHB RR & GARDNER RD  BRIDGE DECK OVERLAY BRIDGE JOINT REPLACE/REPAIR  PRESERVATION - BRIDGES  N OF CARROLL AVE TO ROOSEVELT RD Miles = 1.52  REHABILITATION - PAVEMENTS  PEL NHS 9 N  (WEST ELEVATED) OVER 26TH ST CONNECTION  BRIDGE NEW DECK  REHABILITATION - BRIDGES  Structure Information Sit Number AADT 0162465 100  AT N BRANCH CHICAGO RIVER 0.6 MI E OF ILL 43  BRIDGE REPLACEMENT TRAF SIGNAL MODERNIZATION ADA IMPROVEMENTS  RECONSTRUCTION - BRIDGES  Structure Information Sit Number AADT 0162465 100  AT N BRANCH CHICAGO RIVER 0.6 MI E OF ILL 43  TRAF SIGNAL MODERNIZATION ADA IMPROVEMENTS  RECONSTRUCTION - BRIDGES  Structure Information Sit Number AADT 0160363 27.000  AT KOSTNER AVE  TRAF SIGNAL MODERNIZATION ADA IMPROVEMENTS  S720,000  LINCOLNWOOD

#### District 1

### **State Highways**

Route / Street	Location	Improvements	Est. Cost	City	MYP Years
	•	TAMP Category			Past Current
TOUHY AVE	AT HAMLIN AVE	CHANNELIZATION TRAF SIGNAL INSTALLATION	\$750,000	LINCOLNWOOD	16 2025-2029
		SAFETY			
TOUHY AVE	AT HAMLIN AVE	LAND ACQUISITION	\$85,000	LINCOLNWOOD	10 2025-2029
		MISCELLANEOUS IMPROVEMENTS			
TOWER RD	AT I-94/US 41 (EDENS EXPWY)	BRIDGE DECK OVERLAY BRIDGE JOINT REPLACE/REPAIR	\$650,000	NORTHFIELD	2 <b>2024</b>
		PRESERVATION - BRIDGES			
VARIOUS	VARIOUS LOCATIONS (ADA RAMPS - HANOVER, PALATINE & SCHAUMBURG TOWNSHIPS)	ADA IMPROVEMENTS	\$640,000		4 2025-2029
		MISCELLANEOUS IMPROVEMENTS			
VARIOUS	VARIOUS LOCATIONS (ADA RAMPS - ELK GROVE & WHEELING TOWNSHIPS)	ADA IMPROVEMENTS	\$675,000		2 2025-2029
		MISCELLANEOUS IMPROVEMENTS			

#### District 1

### **State Highways**

Route / Street	Location	Improvements	Est. Cost	City	MYP Years
		TAMP Category			Past Current
VARIOUS	VARIOUS LOCATIONS (ADA RAMPS - NORTHWOOD PARK & LEYDEN #2 TOWNSHIP)	ADA IMPROVEMENTS	\$550,000		2 2025-2029
		MISCELLANEOUS IMPROVEMENTS			
VARIOUS	VARIOUS LOCATIONS (ADA RAMPS - NEW TRIER TOWNSHIP #1)	ADA IMPROVEMENTS	\$706,000		2 2025-2029
		MISCELLANEOUS IMPROVEMENTS			
VARIOUS	VARIOUS LOCATIONS (ADA RAMPS - NEW TRIER TOWNSHIP #2)	ADA IMPROVEMENTS	\$706,000		2 2025-2029
		MISCELLANEOUS IMPROVEMENTS			
VARIOUS	VARIOUS LOCATIONS (ADA RAMPS - EVANSTON TOWNSHIP)	ADA IMPROVEMENTS	\$1,026,000		2 2025-2029
		MISCELLANEOUS IMPROVEMENTS			
VARIOUS	VARIOUS LOCATIONS (ADA RAMPS - NORTHFIELD TOWNSHIP)	ADA IMPROVEMENTS	\$1,265,000		2 2025-2029
		MISCELLANEOUS IMPROVEMENTS			
VARIOUS	VARIOUS LOCATIONS (ADA RAMPS - LEYDEN TOWNSHIP #1)	ADA IMPROVEMENTS	\$1,174,000		2 2025-2029
		MISCELLANEOUS IMPROVEMENTS			

#### District 1

### **State Highways**

Route / Street	Location	Improvements	Est. Cost	City	MYP Years
		TAMP Category			Past Current
VARIOUS	VARIOUS LOCATIONS (ADA RAMPS - MAINE TOWNSHIP #1)	ADA IMPROVEMENTS	\$1,131,000		2 2025-2029
		MISCELLANEOUS IMPROVEMENTS			
VARIOUS	VARIOUS LOCATIONS (ADA RAMPS - MAINE TOWNSHIP #2)	ADA IMPROVEMENTS	\$1,131,000		2 2025-2029
		MISCELLANEOUS IMPROVEMENTS			
VARIOUS	VARIOUS LOCATIONS (ADA RAMPS - NILES TOWNSHIP #1 & 4)	ADA IMPROVEMENTS	\$920,000		2 2025-2029
		MISCELLANEOUS IMPROVEMENTS			
VARIOUS	VARIOUS LOCATIONS (ADA RAMPS - NILES TOWNSHIP #2 & 3)	ADA IMPROVEMENTS	\$1,500,000		2 2025-2029
		MISCELLANEOUS IMPROVEMENTS			
VARIOUS	VARIOUS LOCATIONS (ADA RAMPS) (CHICAGO)	ADA IMPROVEMENTS	\$10,000,000		4 2025-2029
		MISCELLANEOUS IMPROVEMENTS			
VARIOUS	VARIOUS LOCATIONS (ADA RAMPS - N COOK)	ADA IMPROVEMENTS	\$350,000		4 2025-2029
		MISCELLANEOUS IMPROVEMENTS			
					-

### District 1

# State Highways

Route / Street	Location	Improvements	Est. Cost	City	MYP Years
		TAMP Category			Past Current
WASHINGTON BLVD	ILL 171 (FIRST AVE) TO THATCHER AVE	BRIDGE REPLACEMENT SAFETY IMPROVEMENTS PAVEMENT MARKING BIKEWAY	\$5,000,000	RIVER FOREST MAYWOOD	7 2025-2029
		RECONSTRUCTION - BRIDGES		Structure Information	
				Str Number         AADT           0160950         5,700	Truck Pct NHS 2 N
WESTERN AVE	87TH ST TO 91ST ST Miles = 0.50	SMART OVERLAY	\$600,000	EVERGREEN PARK	2 <b>2024</b>
		PRESERVATION - PAVEMENTS			
WESTERN AVE	AT THORN CREEK	BRIDGE DECK OVERLAY BRIDGE JOINT REPLACE/REPAIR	\$550,000	PARK FOREST	2 2025-2029
		PRESERVATION - BRIDGES			

#### District 1

### **State Highways**

Route / Street	Location	Improvements	Est. Cost	City	MYP Years
		TAMP Category			Past Current
WILLOW RD	E OF DES PLAINES RIVER TO WATERVIEW DR / PROTECTION PKWY Miles = 0.94	RECONSTRUCTION INTERSECTION IMPROVEMENT LIGHTING NOISE BARRIERS BRIDGE REPAIR WING WALL REPAIR ADA IMPROVEMENTS	\$7,600,000	PROSPECT HEIGHTS GLENVIEW	25 2025-2029
Roadway Information Miles AADT Tru 0.94 34,515	uck Pct NHS 6.9 Y	RECONSTRUCTION - PAVEMENTS			
WILLOW RD	E OF DES PLAINES RIVER TO WATERVIEW DR / PROTECTION PKWY Miles = 0.01	ADDITIONAL LANES	\$11,400,000	PROSPECT HEIGHTS GLENVIEW	6 2025-2029
		INITIAL CONSTRUCTION - PAVEMENTS			
WILLOW RD	E OF DES PLAINES RIVER TO WATERVIEW DR / PROTECTION PKWY	UTILITY ADJUSTMENT	\$500,000	PROSPECT HEIGHTS GLENVIEW	9 2025-2029
		INITIAL CONSTRUCTION - PAVEMENTS			
WILLOW RD	E OF DES PLAINES RIVER TO WATERVIEW DR / PROTECTION PKWY	CONSTRUCTION ENGINEERING	\$2,500,000	PROSPECT HEIGHTS GLENVIEW	20 2025-2029
		INITIAL CONSTRUCTION - PAVEMENTS			

#### District 1

# State Highways

Route / Street	Location	Improvements	Est. Cost	City	MYP Years
	•	TAMP Category			Past Current
WILLOW RD	AT W FORK N BRANCH CHICAGO RIVER	BRIDGE REPLACEMENT SIDEWALKS	\$9,400,000	NORTHBROOK	7 2025-2029
		RECONSTRUCTION - BRIDGES		Structure Information	
				Str Number         AADT           0160534         31,400	Truck Pct NHS 5 Y
WILLOW RD	AT W FORK N BRANCH CHICAGO RIVER	LAND ACQUISITION	\$400,000	NORTHBROOK GLENVIEW	1 2024
		RECONSTRUCTION - BRIDGES			
WILLOW RD	AT W FORK N BRANCH CHICAGO RIVER	CONSTRUCTION ENGINEERING	\$1,450,000	NORTHBROOK GLENVIEW	2 2025-2029
		RECONSTRUCTION - BRIDGES			
WILLOW SPRINGS RD	AT DES PLAINES RIVER & CANAL	BRIDGE SUPERSTRUCTURE REPLACE	\$30,000,000	WILLOW SPRINGS	2 2025-2029
		REHABILITATION - BRIDGES		Structure Information Str Number AADT	Truck Pct NHS
				0160540 16,700	4 N
WILLOW SPRINGS RD	AT DES PLAINES RIVER & CANAL	P.E. (PHASE I)	\$1,800,000	WILLOW SPRINGS	3 2025-2029
		REHABILITATION - BRIDGES			

#### District 1

### **State Highways**

Route / Street	Location	Improvements	Est. Cost	City	MY	P Years
		TAMP Category			Pas	t Current
WILLOW SPRINGS RD	AT DES PLAINES RIVER & CANAL	P.E. (PHASE II)	\$3,900,000	WILLOW SPRINGS	2	2025-2029
		REHABILITATION - BRIDGES				
WILLOW SPRINGS RD	AT DES PLAINES RIVER & CANAL	CONSTRUCTION ENGINEERING	\$4,500,000	WILLOW SPRINGS	2	2025-2029
		REHABILITATION - BRIDGES				
WILSON AVE	OVER I-94 (EDENS EXPWY)	BRIDGE DECK OVERLAY BRIDGE JOINT REPLACE/REPAIR	\$1,318,000	CHICAGO	2	2024
		PRESERVATION - BRIDGES				
WOLF RD	ILL 58 (GOLF RD) TO TOUHY AVE Miles = 2.91	DESIGNED OVERLAY ADA IMPROVEMENTS	\$2,265,000	DES PLAINES	4	2025-2029
	<u>k Pct NHS</u> 0.5 N	REHABILITATION - PAVEMENTS				
WOOD ST	S OF LITTLE CALUMET RIVER TO 0.3 MI S OF US 6 (159TH ST)	CONSTRUCTION ENGINEERING	\$4,225,000	BLUE ISLAND RIVERDALE DIXMOOR	6	2024
		INITIAL CONSTRUCTION - PAVEMENTS		HARVEY		

# DUPAGE COUNTY FY 2024-2029

PROPOSED HIGHWAY IMPROVEMENT PROGRAM

### District 1

### State Highways

Route / Street	Location	Improvements	Est. Cost	City			P Years
	•	TAMP Category				Pas	t Current
I 55	AT CASS AVE (OVERHEAD)	BRIDGE REPAIR	\$2,000,000	DARIEN		2	2025-2029
		MAINTENANCE - BRIDGES					
I 55	STREAM 0.9 MI E OF CASS AVE	CULVERT REPAIR	\$1,215,000			8	2025-2029
		MISCELLANEOUS IMPROVEMENTS					
I 290	AT I-355 (VETERANS MEMORIAL TOLLWAY) & AT SPRING BROOK	BRIDGE REPLACEMENT CULVERT REPLACEMENT	\$32,420,000	ITASCA		2	2025-2029
		RECONSTRUCTION - BRIDGES		Structure Inform	<b>nation</b> AADT	Truck	Pct NHS
					41,950	23	
					33,900	23	Υ
				0220094 2	20,800	10	Y
I 290	AT I-355 (VETERANS MEMORIAL TOLLWAY) & AT SPRING BROOK	P.E. (PHASE I)	\$1,950,000			2	2025-2029
		RECONSTRUCTION - BRIDGES					
I 290	AT I-355 (VETERANS MEMORIAL TOLLWAY) & AT SPRING BROOK	P.E. (PHASE II)	\$4,220,000			2	2025-2029
		RECONSTRUCTION - BRIDGES					

### District 1

### State Highways

Route / Street	Location	Improvements	Est. Cost	City	MY	P Years
		TAMP Category			Pas	t Current
l 290	AT I-355 (VETERANS MEMORIAL TOLLWAY) & AT SPRING BROOK	CONSTRUCTION ENGINEERING	\$4,870,000		2	2025-2029
		RECONSTRUCTION - BRIDGES				
US 20 LAKE ST	AT ILL 390 (ELGIN-O'HARE EXPWY)	BRIDGE DECK OVERLAY BRIDGE JOINT REPLACE/REPAIR	\$2,322,000	HANOVER PARK	2	2024
		PRESERVATION - BRIDGES	]			
US 34 OGDEN AVE	BEAUMONT DR / SHANDREW DR TO SW OF AURORA RD / OGDEN AVE Miles = 2.09	SMART OVERLAY	\$2,600,000	NAPERVILLE	2	2024
		PRESERVATION - PAVEMENTS				
US 34 OGDEN AVE	RICKERT DR TO FELDOTT LN	INTERSECTION IMPROVEMENT ADA IMPROVEMENTS	\$1,500,000	NAPERVILLE	6	2025-2029
		SAFETY				
US 34 OGDEN AVE	AT CRESS CREEK W OF BENEDETTI DR	CULVERT REPLACEMENT RIP RAP	\$550,000	NAPERVILLE	2	2025-2029
		RECONSTRUCTION - BRIDGES	1			

### District 1

### State Highways

Route / Street	Location	Improvements	Est. Cost	City	MYP Years
		TAMP Category			Past Current
US 34 OGDEN AVE	AT CRESS CREEK W OF BENEDETTI DR	LAND ACQUISITION	\$100,000	NAPERVILLE	1 2025-2029
		RECONSTRUCTION - BRIDGES			
			•		
US 34 OGDEN AVE	SW OF AUTHORITY DR TO W OF ILL 83 (KINGERY HWY)	CRACK & JOINT SEALING	\$490,000	DOWNERS GROVE WESTMONT CLARENDON HILLS	2 <b>2024</b>
		PRESERVATION - PAVEMENTS			
ILL 19 IRVING PARK RD	0.3 MI W OF MITCHELL BLVD TO ROSELLE RD Miles = 2.66	DESIGNED OVERLAY NEW SHOULDERS	\$2,167,000	SCHAUMBURG ROSELLE	3 2025-2029
Roadway Information	1.5.4.100	REHABILITATION - PAVEMENTS			
Miles AADT Truc 0.45 22,800	<u>ck Pct NHS</u> 8.2 N				
0.29 22,800	8.2 Y				
0.97 22,800	8.2 N				
0.95 13,100	6.3 N				
ILL 19 IRVING PARK RD	ROSELLE RD TO BAKER DR Miles = 2.44	DESIGNED OVERLAY NEW SHOULDERS ADA IMPROVEMENTS	\$2,890,000	ROSELLE ITASCA	7 2025-2029
Roadway Information		REHABILITATION - PAVEMENTS			
Miles AADT Truc 0.68 17,300	<u>ck Pct NHS</u> 4.8 Y		4		
1.76 16,043	3.9 N				

### District 1

### State Highways

Route / Street	Location	Improvements	Est. Cost	City		P Years
		TAMP Category			Pas	t Current
ILL 38 ROOSEVELT RD	E OF TECHNOLOGY BLVD TO W OF WINFIELD RD Miles = 4.97	DESIGNED OVERLAY STANDARD OVERLAY ADA IMPROVEMENTS RR FLAGGER	\$6,000,000	WEST CHICAGO WINFIELD	7	2025-2029
Roadway Information		REHABILITATION - PAVEMENTS				
Miles         AADT         Truck           4.97         24,477         11.	Pct NHS 7 Y					
ILL 38 ROOSEVELT RD	WINFIELD RD TO COUNTY FARM RD Miles = 0.93	DESIGNED OVERLAY WIDENING EXISTING PAVEMENT DRAINAGE	\$12,900,000	WINFIELD WHEATON	7	2025-2029
Roadway Information		REHABILITATION - PAVEMENTS				
Miles         AADT         Truck           0.93         21,200         10.	Pct NHS 6 Y					
ILL 38 ROOSEVELT RD	WINFIELD RD TO COUNTY FARM RD	LAND ACQUISITION	\$100,000	WINFIELD WHEATON	2	2024
		REHABILITATION - PAVEMENTS				
			1			
ILL 38 ROOSEVELT RD	WINFIELD RD TO COUNTY FARM RD	LAND ACQUISITION	\$793,000	WINFIELD WHEATON	1	2025-2029
		REHABILITATION - PAVEMENTS				
ILL 38 ROOSEVELT RD	WINFIELD RD TO COUNTY FARM RD	PATCHING	\$2,500,000	WINFIELD WHEATON	1	2025-2029
		MAINTENANCE - PAVEMENTS				

### District 1

### State Highways

Route / Street	Location	Improvements	Est. Cost	City	MYP Years
		TAMP Category			Past Current
ILL 38 ROOSEVELT RD	AT WINFIELD RD	INTERSECTION RECONSTN DRAINAGE	\$10,400,000	WINFIELD	23 2025-2029
		SAFETY			
ILL 38 ROOSEVELT RD	AT WINFIELD RD	P.E. (PHASE II)	\$1,175,000	WINFIELD	2 <b>2024</b>
		MISCELLANEOUS IMPROVEMENTS			
ILL 38 ROOSEVELT RD	AT WINFIELD RD	P.E. (PHASE II)	\$1,175,000	WINFIELD	2 2025-2029
		MISCELLANEOUS IMPROVEMENTS			
ILL 38 ROOSEVELT RD	AT WINFIELD RD	LAND ACQUISITION	\$100,000	WINFIELD	14 2024
		MISCELLANEOUS IMPROVEMENTS			
ILL 38 ROOSEVELT RD	AT WINFIELD RD	LAND ACQUISITION	\$1,240,000	WINFIELD	5 2025-2029
		MISCELLANEOUS IMPROVEMENTS			
ILL 38 ROOSEVELT RD	WINFIELD RD TO COUNTY FARM RD & AT COUNTY FARM RD	CONSTRUCTION ENGINEERING	\$3,246,000	WHEATON WINFIELD	7 2025-2029
		MISCELLANEOUS IMPROVEMENTS			

### District 1

### State Highways

Route / Street	Location	Improvements	Est. Cost	City	MYP Years
		TAMP Category			Past Current
ILL 38 ROOSEVELT RD	AT COUNTY FARM RD	INTERSECTION IMPROVEMENT BRIDGE REPLACEMENT DRAINAGE	\$12,500,000	WHEATON	8 2025-2029
		SAFETY		Structure Information	
				Str Number         AADT           0220145         21,200	Truck Pct NHS 10 Y
ILL 38 ROOSEVELT RD	AT COUNTY FARM RD	LAND ACQUISITION	\$100,000	WHEATON WINFIELD	8 <b>2024</b>
		MISCELLANEOUS IMPROVEMENTS			
ILL 38 ROOSEVELT RD	AT COUNTY FARM RD	LAND ACQUISITION	\$2,500,000	WHEATON WINFIELD	5 2025-2029
		MISCELLANEOUS IMPROVEMENTS			
ILL 38 ROOSEVELT RD	FAPP CIRCLE TO E OF PIERCE AVE Miles = 0.52	STANDARD OVERLAY DRAINAGE	\$2,500,000	WHEATON	5 2025-2029
Roadway Information		REHABILITATION - PAVEMENTS	]		
Miles AADT Truc	<u>k Pct NHS</u> 5.0 Y		1		
ILL 38 ROOSEVELT RD	AT ILL 53	BRIDGE DECK OVERLAY BRIDGE JOINT REPLACE/REPAIR	\$550,000	GLEN ELLYN	2 2025-2029
		PRESERVATION - BRIDGES			

## District 1

### State Highways

Route / Street	Location	Improvements	Est. Cost	City	MY	P Years
		TAMP Category			Pas	t Current
ILL 38 ROOSEVELT RD	E OF EDSON ST TO E OF I-294	CRACK & JOINT SEALING ADA IMPROVEMENTS	\$700,000	VILLA PARK LOMBARD ELMHURST OAKBROOK TERRACE HILLSIDE	2	2024
		PRESERVATION - PAVEMENTS				
ILL 53 ROHLWING RD	AT CN RR 0.1 MI S OF FULLERTON AVE	BRIDGE DECK OVERLAY BRIDGE JOINT REPLACE/REPAIR	\$910,000	ADDISON	2	2025-2029
		PRESERVATION - BRIDGES				
ILL 53 COLUMBINE AVE	AT PARKVIEW BLVD / SURREY DR	CHANNELIZATION TRAF SIGNAL INSTALLATION	\$525,000	GLEN ELLYN	15	2025-2029
		SAFETY				
ILL 53 (SOUTHBOUND)	AT E BRANCH DUPAGE RIVER & MORTON ARBORETUM DR	BRIDGE DECK OVERLAY BRIDGE JOINT REPLACE/REPAIR	\$550,000		2	2025-2029
		PRESERVATION - BRIDGES				

### District 1

### State Highways

Route / Street	Location	Improvements	Est. Cost	City	M	P Years
		TAMP Category			Pas	st Current
ILL 53 (NORTHBOUND)	AT E BRANCH DUPAGE RIVER & MORTON ARBORETUM DR	BRIDGE DECK OVERLAY BRIDGE JOINT REPLACE/REPAIR	\$550,000		2	2025-2029
		PRESERVATION - BRIDGES				
ILL 56 BUTTERFIELD RD	0.4 MI W OF ILL 59 TO NAPERVILLE RD Miles = 5.89	SMART OVERLAY	\$5,800,000	AURORA WHEATON WARRENVILLE	2	2025-2029
		PRESERVATION - PAVEMENTS				
ILL 56	ILL 59 TO YORK RD	TRAF SIGNAL MODERNIZATION SIGNAL TIMING/PROGRESSION CHANGEABLE MESSAGE SIGNS SIGNING (NEW) SURVEILLANCE MISCELLANEOUS ADA IMPROVEMENTS	\$8,103,000	OAK BROOK DOWNERS GROVE WHEATON WARRENVILLE LOMBARD OAKBROOK TERRACE ELMHURST	5	2024
		MISCELLANEOUS IMPROVEMENTS				

### District 1

### **State Highways**

Route / Street	Location	Improvements	Est. Cost	City	MYP Years
		TAMP Category			Past Current
ILL 56 22ND ST CERMAK RD BUTTERFIELD RD	ILL 59 TO YORK RD	RR FLAGGER	\$10,000	OAK BROOK WESTCHESTER BROADVIEW NORTH RIVERSIDE BERWYN CICERO OAKBROOK TERRACE DOWNERS GROVE WHEATON WARRENVILLE LOMBARD	5 2025-2029
		MISCELLANEOUS IMPROVEMENTS			
ILL 56 22ND ST CERMAK RD BUTTERFIELD RD	ILL 59 TO YORK RD	UTILITY ADJUSTMENT	\$100,000	OAK BROOK WESTCHESTER BROADVIEW NORTH RIVERSIDE BERWYN CICERO LOMBARD OAKBROOK TERRACE DOWNERS GROVE WHEATON WARRENVILLE	5 2025-2029
		MISCELLANEOUS IMPROVEMENTS			

### District 1

### State Highways

Route / Street	Location	Improvements	Est. Cost	City	MYP Years
		TAMP Category			Past Current
ILL 56 22ND ST	ILL 59 TO YORK RD	CONSTRUCTION ENGINEERING	\$900,000	OAK BROOK LOMBARD OAKBROOK TERRACE DOWNERS GROVE WHEATON WARRENVILLE	5 2025-2029
		MISCELLANEOUS IMPROVEMENTS			
ILL 56 22ND ST	ILL 59 TO YORK RD	CONSTRUCTION ENGINEERING	\$1,000,000	OAK BROOK LOMBARD OAKBROOK TERRACE DOWNERS GROVE WHEATON WARRENVILLE	1 2024
		MISCELLANEOUS IMPROVEMENTS			
ILL 56 BUTTERFIELD RD	0.3 MI W OF ILL 53 TO I-355 RAMP (SB) & AT ILL 53 Miles = 2.11	RECONSTRUCTION INTERSECTION RECONSTN ADA IMPROVEMENTS BRIDGE REPAIR BRIDGE NEW DECK BRIDGE BEAM REPLACEMENT NOISE BARRIERS RETAINING WALL BRIDGE (NEW)	\$14,000,000	DOWNERS GROVE	22 2024
Roadway Information Miles AADT Truck F	Dot. NIJS	RECONSTRUCTION - PAVEMENTS		Structure Information Str Number AADT	Truck Pct NHS
Miles AADT Truck F 1.61 29,433 1.9	P <u>ct NHS</u> 9 Y			0220057 15,350	1 Y
0.50 15,546 3.2	2 Y				

### District 1

### **State Highways**

Route / Street	Location	Improvements	Est. Cost	City	MY	P Years
		TAMP Category			Pas	t Current
ILL 56 BUTTERFIELD RD	$0.3\mathrm{MI}\mathrm{W}$ OF ILL 53 TO I-355 RAMP (SB) & AT ILL 53 Miles = $0.01$	ADDITIONAL LANES	\$21,000,000	DOWNERS GROVE	6	2024
		INITIAL CONSTRUCTION - PAVEMENTS				
ILL 56 BUTTERFIELD RD	0.3 MI W OF ILL 53 TO I-355 RAMP (SB) & AT ILL 53	UTILITY ADJUSTMENT	\$500,000	DOWNERS GROVE	11	2024
		RECONSTRUCTION - PAVEMENTS				
ILL 56 BUTTERFIELD RD	0.3 MI W OF ILL 53 TO I-355 RAMP (SB) & AT ILL 53	CONSTRUCTION ENGINEERING	\$4,350,000	DOWNERS GROVE	8	2024
		RECONSTRUCTION - PAVEMENTS				
ILL 56 BUTTERFIELD RD	TECHNOLOGY DR TO FOUNTAIN SQUARE DR	DRAINAGE EROSION CONTROL	\$2,000,000	LOMBARD OAK BROOK	2	2025-2029
		MAINTENANCE - PAVEMENTS				
ILL 56 BUTTERFIELD RD	TECHNOLOGY DR TO FOUNTAIN SQUARE DR	LAND ACQUISITION	\$450,000	LOMBARD OAK BROOK	2	2024
		MAINTENANCE - PAVEMENTS				

### District 1

### State Highways

Route / Street	Location	Improvements	Est. Cost	City	MYP Years
		TAMP Category			Past Current
ILL 59 NELTNOR BLVD	S OF HERITAGE WOODS DR TO N OF BATAVIA RD Miles = 5.76	SMART OVERLAY	\$7,500,000	WEST CHICAGO WARRENVILLE	2 2025-2029
		PRESERVATION - PAVEMENTS			
ILL 59 NELTNOR BLVD	AT UP & CN RR 0.2 MI S OF MAIN ST	BRIDGE REPLACEMENT RR FLAGGER	\$7,582,000	WEST CHICAGO	2 2025-2029
		RECONSTRUCTION - BRIDGES	]	Structure Information	
			1	Str Number         AADT           0220143         34,200	Truck Pct NHS 9 Y
ILL 59 NELTNOR BLVD	AT UP & CN RR 0.2 MI S OF MAIN ST	P.E. (PHASE I)	\$1,000,000	WEST CHICAGO	2 2025-2029
		RECONSTRUCTION - BRIDGES			
ILL 59 NELTNOR BLVD	AT UP & CN RR 0.2 MI S OF MAIN ST	P.E. (PHASE II)	\$910,000	WEST CHICAGO	2 2025-2029
		RECONSTRUCTION - BRIDGES			
ILL 59 NELTNOR BLVD	AT UP & CN RR 0.2 MI S OF MAIN ST	LAND ACQUISITION	\$100,000	WEST CHICAGO	2 2025-2029
		RECONSTRUCTION - BRIDGES			

### State Highways

Route / Street	Location	Improvements	Est. Cost	City	MYP Years
		TAMP Category			Past Current
ILL 59 NELTNOR BLVD	AT UP & CN RR 0.2 MI S OF MAIN ST	CONSTRUCTION ENGINEERING	\$1,140,000	WEST CHICAGO	2 2025-2029
		RECONSTRUCTION - BRIDGES	]		
ILL 59 NELTNOR BLVD	AT ILL 38 (ROOSEVELT RD)	BRIDGE REPLACEMENT	\$1,740,000	WEST CHICAGO	2 2025-2029
		RECONSTRUCTION - BRIDGES	]	Structure Information	
				Str Number         AADT           0220036         30,200	Truck Pct NHS 10 Y
ILL 59	AT BNSF RR 0.2 MI S OF N AURORA RD	BRIDGE REPLACEMENT RR FLAGGER	\$1,958,000	NAPERVILLE	2 2025-2029
		RECONSTRUCTION - BRIDGES			
			-		
ILL 64 NORTH AVE	SMITH / KAUTZ RD TO YORK RD	TRAF SIGNAL MODERNIZATION CHANGEABLE MESSAGE SIGNS SIGNAL TIMING/PROGRESSION SIGNING (NEW) SURVEILLANCE MISCELLANEOUS IMPROVEMENTS	\$11,232,000	ST. CHARLES WEST CHICAGO CAROL STREAM GLENDALE HEIGHTS LOMBARD VILLA PARK ELMHURST	5 2025-2029

### District 1

### State Highways

Route / Street	Location	Improvements	Est. Cost	City	MYP Years
		TAMP Category			Past Current
ILL 64 NORTH AVE	SMITH / KAUTZ RD TO YORK RD	CONSTRUCTION ENGINEERING	\$900,000	ST. CHARLES WEST CHICAGO CAROL STREAM GLENDALE HEIGHTS LOMBARD VILLA PARK ELMHURST	5 2025-2029
		MISCELLANEOUS IMPROVEMENTS			
ILL 64 NORTH AVE	YORK RD TO ILL 50 (CICERO AVE)	TRAF SIGNAL MODERNIZATION CHANGEABLE MESSAGE SIGNS SIGNAL TIMING/PROGRESSION SIGNING (NEW) SURVEILLANCE ADA IMPROVEMENTS  MISCELLANEOUS IMPROVEMENTS	\$9,500,000	ELMHURST CHICAGO OAK PARK MELROSE PARK ELMWOOD PARK NORTHLAKE RIVER FOREST RIVER GROVE	3 2024
ILL 83 KINGERY HWY	ILL 64 (NORTH AVE) TO ST CHARLES RD	P.E. (PHASE I)	\$2,000,000	ELMHURST	2 2025-2029
		MISCELLANEOUS IMPROVEMENTS			
ILL 83 KINGERY HWY	AT ILL 56 (BUTTERFIELD RD)	BRIDGE REPLACEMENT	\$12,875,000	OAKBROOK TERRACE	2 2025-2029
		RECONSTRUCTION - BRIDGES		Structure Information Str Number AADT	Truck Pct NHS
				0220117 31,950 0220118 13,900	7 Y 2 Y
				0220118 13,900	Y

### District 1

### State Highways

Route / Street	Location	Improvements	Est. Cost	City	MYP Years
•	•	TAMP Category		•	Past Current
ILL 83 KINGERY HWY	AT ILL 56 (BUTTERFIELD RD)	P.E. (PHASE I)	\$775,000	OAKBROOK TERRACE	2 2025-2029
		RECONSTRUCTION - BRIDGES	]		
ILL 83 KINGERY HWY	AT ILL 56 (BUTTERFIELD RD)	P.E. (PHASE II)	\$1,675,000	OAKBROOK TERRACE	2 2025-2029
		RECONSTRUCTION - BRIDGES	]		
ILL 83 KINGERY HWY	AT ILL 56 (BUTTERFIELD RD)	LAND ACQUISITION	\$10,000	OAKBROOK TERRACE	2 2025-2029
		RECONSTRUCTION - BRIDGES	]		
ILL 83 KINGERY HWY	AT ILL 56 (BUTTERFIELD RD)	CONSTRUCTION ENGINEERING	\$1,935,000	OAKBROOK TERRACE	2 2025-2029
		RECONSTRUCTION - BRIDGES	]		
ILL 83 KINGERY HWY	AT I-88	BRIDGE DECK OVERLAY BRIDGE JOINT REPLACE/REPAIR	\$2,500,000	OAK BROOK	6 2025-2029
		PRESERVATION - BRIDGES			

### District 1

### State Highways

Route / Street	Location	Improvements	Est. Cost	City	MYF	Years
		TAMP Category			Past	Current
ILL 83 KINGERY HWY	0.1 MI N OF RIDGEMOOR DR TO COOK CO LINE	CRACK & JOINT SEALING	\$470,000	WILLOWBROOK BURR RIDGE	2	2024
		PRESERVATION - PAVEMENTS				
ILL 83 KINGERY HWY	DITCH 0.6 MI S OF 91ST ST	CULVERT REPLACEMENT	\$800,000		8	2024
		RECONSTRUCTION - BRIDGES				
ILL 83 KINGERY HWY	AT BLUFF RD	TRAF SIGNAL MODERNIZATION MEDIAN BARRIER	\$700,000		6	2024
		MISCELLANEOUS IMPROVEMENTS				
ILL 83 KINGERY HWY	AT BNSF RR S OF BLUFF RD	BRIDGE DECK OVERLAY BRIDGE JOINT REPLACE/REPAIR	\$2,648,000		2	2024
		PRESERVATION - BRIDGES				

### District 1

### State Highways

Route / Street	Location	Improvements	Est. Cost	City	M	YP Years
		TAMP Category			Pas	st Current
22ND ST	YORK RD TO ILL 50 (CICERO AVE)	TRAF SIGNAL MODERNIZATION SIGNAL TIMING/PROGRESSION CHANGEABLE MESSAGE SIGNS SIGNING (NEW) SURVEILLANCE MISCELLANEOUS	\$7,420,000	OAK BROOK BERWYN BROADVIEW CICERO WESTCHESTER NORTH RIVERSIDE	3	2025-2029
		MISCELLANEOUS IMPROVEMENTS				
22ND ST	YORK RD TO ILL 50 (CICERO AVE)	CONSTRUCTION ENGINEERING	\$900,000	OAK BROOK WESTCHESTER BROADVIEW NORTH RIVERSIDE BERWYN CICERO	3	2024
		MISCELLANEOUS IMPROVEMENTS				
VARIOUS	VARIOUS LOCATIONS (ADA RAMPS)	ADA IMPROVEMENTS	\$1,000,000		4	2025-2029
		MISCELLANEOUS IMPROVEMENTS				

# KANE COUNTY

### FY 2024-2029

### PROPOSED HIGHWAY IMPROVEMENT PROGRAM

### District 1

### State Highways

Route / Street	Location	Improvements	Est. Cost	City	MYP	Years
		TAMP Category			Past	Current
US 20	AT BIG TIMBER RD	INTERSECTION RECONSTN TRAF SIGNAL REPLACEMENT	\$4,693,000		7 2	2025-2029
		SAFETY				
US 20	AT BIG TIMBER RD	LAND ACQUISITION	\$100,000		4 2	2025-2029
		MISCELLANEOUS IMPROVEMENTS				
US 20 LAKE ST	0.8 MI W OF RANDALL RD TO 0.3 MI E OF SHALES PKWY	RR FLAGGER	\$1,000,000	ELGIN	5	2024
	ILLINOIS SPECIAL BRIDGE PROGRAM PROJECT.					
		RECONSTRUCTION - BRIDGES				
US 20 LAKE ST	0.8 MI W OF RANDALL RD TO 0.3 MI E OF SHALES PKWY	UTILITY ADJUSTMENT	\$2,000,000	ELGIN	5	2024
	ILLINOIS SPECIAL BRIDGE PROGRAM PROJECT.					
		RECONSTRUCTION - BRIDGES				

### District 1

### **State Highways**

Route / Street	Location	Improvements	Est. Cost	City	MYP Years
		TAMP Category			Past Current
US 20 LAKE ST	0.8 MI W OF RANDALL RD TO 0.3 MI E OF SHALES PKWY	CONSTRUCTION ENGINEERING	\$2,500,000	ELGIN	5 2024
	ILLINOIS SPECIAL BRIDGE PROGRAM PROJECT.				
		RECONSTRUCTION - BRIDGES			
			1		
US 20 LAKE ST	0.8 MI W OF RANDALL RD TO 0.3 MI E OF SHALES PKWY	CONSTRUCTION ENGINEERING	\$2,500,000	ELGIN	4 2025-2029
	ILLINOIS SPECIAL BRIDGE PROGRAM PROJECT.				
		RECONSTRUCTION - BRIDGES			
US 20 LAKE ST	0.8 MI W OF RANDALL RD TO 0.3 MI E OF SHALES PKWY	CONSTRUCTION ENGINEERING	\$7,275,000	ELGIN	5 <b>2024</b>
	ILLINOIS SPECIAL BRIDGE PROGRAM PROJECT.				
		RECONSTRUCTION - BRIDGES			
US 20	ILL 31 TO E OF GRACE ST	CHANNELIZATION	\$49,500,000	ELGIN	5 <b>2024</b>
		SAFETY IMPROVEMENTS	, ,,,,,,,,,		
		ADD AUXILIARY LANES NOISE BARRIERS			
		Noise Branchis			
		SAFETY	1		
		SALLII			

### District 1

### State Highways

Route / Street	Location	Improvements	Est. Cost	City	MYF	<b>Years</b>
	•	TAMP Category			Past	Current
US 20	ILL 31 TO E OF GRACE ST	BRIDGE REPLACEMENT BRIDGE NEW DECK BRIDGE REPAIR BRIDGE WIDENING BRIDGE SUPERSTRUCTURE REPLACE	\$58,500,000	ELGIN	5	2024
	ILLINOIS SPECIAL BRIDGE PROGRAM PROJECT.					
		RECONSTRUCTION - BRIDGES		Structure Information Str Number AADT	Truck P	ct NHS
				0450004 38,100 0450005 38,100	16 16	Y
US 20	AT ILL 31	CONSTRUCTION ENGINEERING	\$1,200,000	ELGIN	4	2024
	ILLINOIS SPECIAL BRIDGE PROGRAM PROJECT.					
		RECONSTRUCTION - BRIDGES				
US 30	ILL 47 TO GALENA RD Miles = 2.16	STANDARD OVERLAY MILLED RUMBLE STRIP	\$1,275,000	MONTGOMERY	5 :	2025-2029
Roadway Information Miles AADT To 2.16 20,097	n ruck Pct NHS 6.2 Y	REHABILITATION - PAVEMENTS				
US 30	AT ORCHARD RD	P.E. (PHASE II)	\$5,850,000	MONTGOMERY	2 2	2025-2029
		MISCELLANEOUS IMPROVEMENTS				

### District 1

### **State Highways**

Route / Street	Location	Improvements	Est. Cost	City	MYP Years
		TAMP Category			Past Current
US 30	AT ORCHARD RD	LAND ACQUISITION	\$1,000,000	MONTGOMERY	2 2025-2029
		MISCELLANEOUS IMPROVEMENTS			
ILL 25 ST CHARLES ST	BLUFF CITY BLVD TO 0.4 MI N OF STEARNS RD Miles = 2.62	STANDARD OVERLAY ADA IMPROVEMENTS MILLED RUMBLE STRIP RR FLAGGER	\$2,300,000	ELGIN	3 2025-2029
Roadway Information		REHABILITATION - PAVEMENTS			
Miles AADT T 2.62 13,973	Truck Pct NHS 15.0 Y				
ILL 25	AT MAY LN, COURIER AVE & SEMINARY RD	CHANNELIZATION CULVERT REPLACEMENT	\$1,800,000		7 2025-2029
		SAFETY			
ILL 31 BATAVIA AVE	S OF FARGO BLVD	CULVERT REPLACEMENT	\$500,000	GENEVA	6 2025-2029
		RECONSTRUCTION - BRIDGES			
ILL 31 LAKE ST	AT I-88 RAMPS	CHANNELIZATION TRAF SIGNAL MODERNIZATION	\$1,000,000	NORTH AURORA	5 2025-2029
		SAFETY			
			-		

### District 1

### State Highways

Location	Improvements	Est. Cost	City	MYP Years
•	TAMP Category			Past Currer
N OF PRINCETON DR TO N OF JIM DHAMER DR Miles = $1.38$	STANDARD OVERLAY	\$2,600,000	HUNTLEY	4 2025-202
uck Pct NHS	REHABILITATION - PAVEMENTS			
7.6 Y				
0.6 MI S OF I -90 TO S OF PLANK RD	P.E. (PHASE I)	\$5,820,000	PINGREE GROVE	2 2025-202
DATA DRIVEN DECISIONS PROJECT				
	INITIAL CONSTRUCTION - PAVEMENTS			
CROSS ST TO JERICHO RD Miles = 0.01	ADDITIONAL LANES	\$19,224,000	SUGAR GROVE	6 2025-202
SAEETEA I II NATIONAL CODDIDOD INEDASTRICTI				
SAI LILA-LO NATIONAL CONNIDON INI NASTRUCTO				
	INITIAL CONSTRUCTION - PAVEINENTS			
CROSS ST TO JERICHO RD	RECONSTRUCTION	\$12,816,000	SUGAR GROVE	6 2025-202
Miles = 2.40	BRIDGE REPLACEMENT			
SAFETEA-LU NATIONAL CORRIDOR INFRASTRUCTU				
uck Pct NHS	RECONSTRUCTION - PAVEMENTS		Structure Information Str Number AADT	Truck Pct NHS
17.0 Y			0453044 1,300	3 N
CROSS ST TO 0.4 MI S OF GALENA RD	P.E. (PHASE II)	\$1,263,000	SUGAR GROVE YORKVILLE	2 <b>2024</b>
	INITIAL CONSTRUCTION - PAVEMENTS			
	N OF PRINCETON DR TO N OF JIM DHAMER DR Miles = 1.38  LUCK PCt NHS 7.6 Y  0.6 MI S OF I -90 TO S OF PLANK RD  DATA DRIVEN DECISIONS PROJECT  CROSS ST TO JERICHO RD Miles = 0.01  SAFETEA-LU NATIONAL CORRIDOR INFRASTRUCTO  CROSS ST TO JERICHO RD Miles = 2.40  SAFETEA-LU NATIONAL CORRIDOR INFRASTRUCTO  LUCK PCt NHS 17.0 Y	N OF PRINCETON DR TO N OF JIM DHAMER DR  N OF PRINCETON DR TO N OF JIM DHAMER DR  STANDARD OVERLAY  REHABILITATION - PAVEMENTS  P.E. (PHASE I)  DATA DRIVEN DECISIONS PROJECT  INITIAL CONSTRUCTION - PAVEMENTS  CROSS ST TO JERICHO RD  ADDITIONAL LANES ADA IMPROVEMENTS  SAFETEA-LU NATIONAL CORRIDOR INFRASTRUCTURE IMPROVEMENT PROJECT. STATE MATCH REQUIRED.  INITIAL CONSTRUCTION - PAVEMENTS  CROSS ST TO JERICHO RD  RECONSTRUCTION CULVERT REPLACEMENT BRIDGE REPLACEMENT BRIDGE REPLACEMENT ADA IMPROVEMENTS  SAFETEA-LU NATIONAL CORRIDOR INFRASTRUCTURE IMPROVEMENT PROJECT. STATE MATCH REQUIRED.  RECONSTRUCTION - PAVEMENTS  17.0 Y  CROSS ST TO 0.4 MI S OF GALENA RD  P.E. (PHASE II)	N OF PRINCETON DR TO N OF JIM DHAMER DR  STANDARD OVERLAY  \$2,600,000  Miles = 1.38  REHABILITATION - PAVEMENTS  REHABILITATION - PAVEMENTS  0.6 MI S OF I -90 TO S OF PLANK RD  DATA DRIVEN DECISIONS PROJECT  INITIAL CONSTRUCTION - PAVEMENTS  CROSS ST TO JERICHO RD  ADDITIONAL LANES ADA IMPROVEMENTS  SAFETEA-LU NATIONAL CORRIDOR INFRASTRUCTURE IMPROVEMENT PROJECT. STATE MATCH REQUIRED.  INITIAL CONSTRUCTION - PAVEMENTS  CROSS ST TO JERICHO RD  RECONSTRUCTION CULVERT REPLACEMENT BRIDGE REPLACEMENT BRIDGE REPLACEMENT ADA IMPROVEMENTS  SAFETEA-LU NATIONAL CORRIDOR INFRASTRUCTURE IMPROVEMENT PROJECT. STATE MATCH REQUIRED.  RECONSTRUCTION CULVERT REPLACEMENT ADA IMPROVEMENTS  SAFETEA-LU NATIONAL CORRIDOR INFRASTRUCTURE IMPROVEMENT PROJECT. STATE MATCH REQUIRED. RECONSTRUCTION - PAVEMENTS  17.0 Y  CROSS ST TO 0.4 MI S OF GALENA RD  P.E. (PHASE II) \$1,263,000	N OF PRINCETON DR TO N OF JIM DHAMER DR  STANDARD OVERLAY  S2,600,000 HUNTLEY  REHABILITATION - PAVEMENTS  S5,820,000 PINGREE GROVE  DATA DRIVEN DECISIONS PROJECT  INITIAL CONSTRUCTION - PAVEMENTS  SAFETEA-LU NATIONAL CORRIDOR INFRASTRUCTURE IMPROVEMENT PROJECT. STATE MATCH REQUIRED.  INITIAL CONSTRUCTION - PAVEMENTS  CROSS ST TO JERICHO RD  RECONSTRUCTION CULVERT REPLACEMENT BRIDGE REPLACEMENT BRIDGE REPLACEMENT BRIDGE REPLACEMENT ADA IMPROVEMENTS  SAFETEA-LU NATIONAL CORRIDOR INFRASTRUCTURE IMPROVEMENT PROJECT. STATE MATCH REQUIRED.  RECONSTRUCTION - PAVEMENTS  STRUCTURE Information SIT Number AADT 0453044 1,300  CROSS ST TO 0.4 MIS OF GALENARD  P.E. (PHASE II)  \$1,263,000 SUGAR GROVE YORKVILLE

### District 1

### State Highways

Route / S	Street	Location	Improvements	Est. Cost	City	MYI	P Years
			TAMP Category			Past	Current
ILL 47 US 30	(	CROSS ST TO 0.4 MI S OF GALENA RD	CONSTRUCTION ENGINEERING	\$8,450,000	SUGAR GROVE YORKVILLE	6	2025-2029
		SAFETEA-LU NATIONAL CORRIDOR INFRASTRUCTURE IM	PROVEMENT PROJECT. STATE MATCH REQUIRED				
			INITIAL CONSTRUCTION - PAVEMENTS				
ILL 47 US 30	(	CROSS ST TO 0.4 MI S OF GALENA RD	RR RELOCATION RR ENGINEERING RR FLAGGER	\$7,500,000	SUGAR GROVE YORKVILLE	2	2025-2029
			INITIAL CONSTRUCTION - PAVEMENTS				
ILL 47 US 30		JERICHO RD TO 0.4 MI S OF GALENA RD Miles = 0.01	ADDITIONAL LANES	\$12,816,000	YORKVILLE	3	2025-2029
			INITIAL CONSTRUCTION - PAVEMENTS				
ILL 47 US 30		JERICHO RD TO 0.4 MI S OF GALENA RD Miles = 1.87	RECONSTRUCTION CULVERT REPLACEMENT	\$8,544,000	YORKVILLE	3	2025-2029
Roadway Inf			RECONSTRUCTION - PAVEMENTS		Structure Information		
	ADT Truck P 1,100 14.1 1,727 10.0	ct NHS Y Y			Str Number         AADT           0452011         19,100	Truck F 14	Pct NHS Y
ILL 56	,	AT HANKES RD	BRIDGE NEW DECK BRIDGE SUBSTRUCTURE REHAB	\$2,540,000		2	2025-2029
			REHABILITATION - BRIDGES		Structure Information		
					Str Number         AADT           0450081         2,600	Truck F 11	Pct NHS N

### District 1

### **State Highways**

Route / Street	Location	Improvements	Est. Cost	City	MY	P Years
		TAMP Category			Pas	t Current
ILL 64 NORTH AVE	RENAUX BLVD TO BONNIE DR & AT BROWN RD	CHANNELIZATION WIDENING EXISTING PAVEMENT	\$4,900,000	CAMPTON HILLS	5	2025-2029
		SAFETY				
ILL 72 OAK KNOLL DR	DEKALB CO LINE TO AURORA DR Miles = 6.77	STANDARD OVERLAY MILLED RUMBLE STRIP NEW SHOULDERS	\$2,500,000	HAMPSHIRE PINGREE GROVE	7	2025-2029
	Pct NHS 5.5 Y	REHABILITATION - PAVEMENTS				
ILL 72	US 20 / ILL 47 TO REINKING RD Miles = 1.46	SMART OVERLAY	\$1,100,000	PINGREE GROVE	2	2024
		PRESERVATION - PAVEMENTS				
ILL 72	INDUSTRIAL DR TO 0.2 MI W OF HIGHLAND DR	CRACK & JOINT SEALING	\$80,000	GILBERTS	2	2024
		PRESERVATION - PAVEMENTS				

### District 1

# State Highways

Route / Street	Location	Improvements	Est. Cost	City	MY	P Years
		TAMP Category			Pas	t Current
ILL 72 MAIN ST	0.1 MI W OF RICHMOND RD TO 0.1 MI W OF ILL 31 (8TH ST)	CRACK & JOINT SEALING	\$210,000	WEST DUNDEE SLEEPY HOLLOW	2	2024
		PRESERVATION - PAVEMENTS				
GALENA BLVD	AT BLACKBERRY CREEK 0.1 MI W OF HANKES RD	BRIDGE DECK OVERLAY BRIDGE JOINT REPLACE/REPAIR	\$550,000	AURORA	2	2024
		PRESERVATION - BRIDGES				
HILL AVE	MONTGOMERY RD TO KENDALL CO LINE Miles = 0.56	SMART OVERLAY	\$400,000		2	2025-2029
		PRESERVATION - PAVEMENTS				
VARIOUS	VARIOUS LOCATIONS (ADA RAMPS -MCHENRY / KANE)	ADA IMPROVEMENTS	\$900,000		4	2024
		MISCELLANEOUS IMPROVEMENTS				
VARIOUS	VARIOUS LOCATIONS (ADA RAMPS - KANE)	ADA IMPROVEMENTS RR FLAGGER	\$613,000		2	2025-2029
		MISCELLANEOUS IMPROVEMENTS				

# LAKE COUNTY FY 2024-2029 PROPOSED HIGHWAY IMPROVEMENT PROGRAM

### District 1

### **State Highways**

Route / Street	Location	Improvements	Est. Cost	City	M	YP Years
	•	TAMP Category			Pa	st Current
US 12 ILL 59 RAND RD	STATE PARK RD / EAST ST TO 0.1 MI S OF FOX LAKE RD Miles = 6.03	SMART OVERLAY	\$7,000,000	VOLO FOX LAKE	2	2024
		PRESERVATION - PAVEMENTS				
US 12 ILL 59 RAND RD	ILL 59 TO S OF OLD RAND RD & AT CASE RD	CHANNELIZATION NEW SHOULDERS MILLED RUMBLE STRIP	\$5,228,000	FOX LAKE VOLO	2	2025-2029
		SAFETY				
US 14 NORTHWEST HWY	MCHENRY CO LINE TO HART RD Miles = 2.81	STANDARD OVERLAY NEW SHOULDERS MILLED RUMBLE STRIP	\$1,970,000	LAKE BARRINGTON BARRINGTON	5	2025-2029
	sk Pct NHS 4.8 Y	REHABILITATION - PAVEMENTS				
US 14 NORTHWEST HWY	AT CUBA RD	TRAF SIGNAL INSTALLATION RR INTERCONNECT	\$1,000,000	LAKE BARRINGTON	3	2025-2029
		MISCELLANEOUS IMPROVEMENTS				
US 41 SKOKIE HWY	0.5 MI N OF ILL 176 (ROCKLAND RD)	STORM SEWER (NEW) DRAINAGE GRADING RR FLAGGER	\$1,550,000	NORTH CHICAGO	8	2025-2029
		MISCELLANEOUS IMPROVEMENTS				

### District 1

### **State Highways**

Route / Street	Location	Improvements	Est. Cost	City	MYP Years
	•	TAMP Category			Past Current
US 41 SKOKIE HWY	AT ILL 176 (ROCKLAND RD) Miles = 0.01	ADDITIONAL LANES INTERCHANGE CONSTRUCTION ADA IMPROVEMENTS	\$30,600,000	LAKE BLUFF	5 2025-2029
		INITIAL CONSTRUCTION - PAVEMENTS			
US 41 SKOKIE HWY	AT ILL 176 (ROCKLAND RD)	MISCELLANEOUS	\$500,000	LAKE BLUFF	1 2025-2029
		MISCELLANEOUS IMPROVEMENTS			
US 41 SKOKIE HWY	AT ILL 176 (ROCKLAND RD) Miles = 0.90	RECONSTRUCTION INTERCHANGE RECONSTRUCTION ADD AUXILIARY LANES BRIDGE REPLACEMENT	\$20,400,000	LAKE BLUFF	5 2025-2029
	uck Pct NHS 10.1 Y 3.4 N	RECONSTRUCTION - PAVEMENTS		Structure Information Str Number AADT 0490131 15,700	Truck Pct NHS 3 N
US 41 SKOKIE HWY	AT ILL 176 (ROCKLAND RD) Miles = 0.90	RECONSTRUCTION	\$13,800,000	LAKE BLUFF	1 2025-2029
	uck Pct NHS 10.1 Y 3.4 N	RECONSTRUCTION - PAVEMENTS			

### District 1

### **State Highways**

Route / Street	Location	Improvements	Est. Cost	City		P Years
		TAMP Category			Pas	Current
US 41 SKOKIE HWY	AT ILL 176 (ROCKLAND RD)	LAND ACQUISITION	\$1,400,000	LAKE BLUFF NORTH CHICAGO	1	2024
		INITIAL CONSTRUCTION - PAVEMENTS				
US 41 SKOKIE HWY	AT ILL 176 (ROCKLAND RD)	UTILITY ADJUSTMENT	\$3,000,000	LAKE BLUFF NORTH CHICAGO	5	2025-2029
		INITIAL CONSTRUCTION - PAVEMENTS				
US 41 SKOKIE HWY	AT ILL 176 (ROCKLAND RD)	CONSTRUCTION ENGINEERING	\$5,000,000	LAKE BLUFF NORTH CHICAGO	5	2025-2029
		INITIAL CONSTRUCTION - PAVEMENTS				
US 41 SKOKIE HWY	AT ILL 176 (ROCKLAND RD) (PS #37)	PUMP STATION STORM SEWER (NEW) ADA IMPROVEMENTS RR FLAGGER MISCELLANEOUS IMPROVEMENTS	\$7,300,000	LAKE BLUFF	14	2024
US 41 SKOKIE HWY	AT ILL 176 (ROCKLAND RD) (PS #37)	CONSTRUCTION ENGINEERING	\$550,000	LAKE BLUFF	3	2024
		MISCELLANEOUS IMPROVEMENTS				

### District 1

### **State Highways**

Route / Street	Location	Improvements	Est. Cost	City	MYP Years
		TAMP Category			Past Current
US 41 SKOKIE HWY	AT UP RR S OF ILL 60 (TOWNLINE RD)	STORM SEWER (NEW) DRAINAGE STORM SEWER INSPECTION	\$5,000,000	LAKE FOREST	7 2025-2029
		MISCELLANEOUS IMPROVEMENTS			
US 41 SKOKIE HWY	AT UP RR S OF ILL 60 (TOWNLINE RD)	LAND ACQUISITION	\$100,000	LAKE FOREST	2 2025-2029
		MISCELLANEOUS IMPROVEMENTS			
US 41 SKOKIE HWY	AT DEERFIELD RD	BRIDGE NEW DECK	\$2,820,000	HIGHLAND PARK	7 2025-2029
		REHABILITATION - BRIDGES		Structure Information Str Number AADT 0490074 23,300	Truck Pct NHS
US 41 SKOKIE HWY DEERFIELD RD	US 41 AT DEERFIELD RD & DEERFIELD RD AT UP RR & OLD SKOKIE RD	CONSTRUCTION ENGINEERING	\$1,170,000	HIGHLAND PARK	5 2025-2029
		REHABILITATION - BRIDGES			
US 45 LAKE ST	0.1 MI N OF ILL 132 (GRAND AVE) TO WASHINGTON ST Miles = 0.01 DATA DRIVEN DECISIONS PROJECT	ADDITIONAL LANES ADA IMPROVEMENTS	\$14,000,000		2 2025-2029
		INITIAL CONSTRUCTION - PAVEMENTS			

### District 1

### **State Highways**

Route / Street	Location	Improvements	Est. Cost	City	MYP Years
		TAMP Category			Past Current
US 45 LAKE ST	0.1 MI N OF ILL 132 (GRAND AVE) TO WASHINGTON ST Miles = 2.03 DATA DRIVEN DECISIONS PROJECT	RECONSTRUCTION	\$6,000,000		2 2025-2029
	Pct NHS 5.9 Y	RECONSTRUCTION - PAVEMENTS			
2.03 18,746 5	9 1				
US 45 LAKE ST	0.1 MI N OF ILL 132 (GRAND AVE) TO WASHINGTON ST	P.E. (PHASE II)	\$1,000,000		2 <b>2024</b>
	DATA DRIVEN DECISIONS PROJECT				
		INITIAL CONSTRUCTION - PAVEMENTS			
US 45 LAKE ST	0.1 MI N OF ILL 132 (GRAND AVE) TO WASHINGTON ST	LAND ACQUISITION	\$200,000		2 2024
	DATA DRIVEN DECISIONS PROJECT				
		INITIAL CONSTRUCTION - PAVEMENTS			
US 45 LAKE ST	0.1 MI N OF ILL 132 (GRAND AVE) TO WASHINGTON ST	LAND ACQUISITION	\$2,800,000		2 2025-2029
	DATA DRIVEN DECISIONS PROJECT				
		INITIAL CONSTRUCTION - PAVEMENTS			
US 45 LAKE ST	0.1 MI N OF ILL 132 (GRAND AVE) TO WASHINGTON ST	UTILITY ADJUSTMENT	\$1,000,000		2 2025-2029
	DATA DRIVEN DECISIONS PROJECT				
		INITIAL CONSTRUCTION - PAVEMENTS			

### District 1

### State Highways

Route / Street	Location	Improvements	Est. Cost	City	MYP Years
		TAMP Category			Past Current
US 45 LAKE ST	0.1 MI N OF ILL 132 (GRAND AVE) TO WASHINGTON ST	CONSTRUCTION ENGINEERING	\$3,000,000		2 2025-2029
	DATA DRIVEN DECISIONS PROJECT				
		INITIAL CONSTRUCTION - PAVEMENTS			
US 45 LAKE ST	0.1 MI N OF ILL 132 (GRAND AVE) TO WASHINGTON ST	MISCELLANEOUS	\$200,000		1 2025-2029
		INITIAL CONSTRUCTION - PAVEMENTS			
US 45 LAKE ST	AT ILL 132 (GRAND AVE) & AT ROLLINS RD	INTERSECTION RECONSTN LIGHTING SIGNAL TIMING/PROGRESSION	\$15,000,000		2 2025-2029
		SAFETY			
US 45 LAKE ST	AT ILL 132 (GRAND AVE) & AT ROLLINS RD	LAND ACQUISITION	\$3,500,000		1 2025-2029
		MISCELLANEOUS IMPROVEMENTS			
US 45	AT DIAMOND LAKE DRAIN 0.7 MI E OF ILL 83	CULVERT REPLACEMENT	\$250,000	MUNDELEIN	2 2025-2029
		RECONSTRUCTION - BRIDGES			

### District 1

### State Highways

Route / Street	Location	Improvements	Est. Cost	City	MYP Years
		TAMP Category			Past Current
US 45	AT BUFFALO GROVE RD	INTERSECTION RECONSTN	\$10,000,000	VERNON HILLS	2 2025-2029
		SAFETY			
US 45	AT BUFFALO GROVE RD	P.E. (PHASE II)	\$1,000,000	VERNON HILLS	2 2025-2029
		MISCELLANEOUS IMPROVEMENTS			
US 45	AT BUFFALO GROVE RD	LAND ACQUISITION	\$100,000	VERNON HILLS	2 2025-2029
		MISCELLANEOUS IMPROVEMENTS			
US 45	AT BUFFALO GROVE RD	UTILITY ADJUSTMENT	\$100,000	VERNON HILLS	2 2025-2029
		MISCELLANEOUS IMPROVEMENTS			
US 45	AT BUFFALO GROVE RD	CONSTRUCTION ENGINEERING	\$1,800,000	VERNON HILLS	2 2025-2029
		MISCELLANEOUS IMPROVEMENTS			

### District 1

### State Highways

Route / Street	Location	Improvements	Est. Cost	City	MY	P Years
		TAMP Category			Pas	t Current
ILL 22	US 14 (NORTHWEST HWY) TO US 12 Miles = 5.18	SMART OVERLAY	\$3,400,000	NORTH BARRINGTON LAKE BARRINGTON LAKE ZURICH DEER PARK FOX RIVER GROVE	2	2024
		PRESERVATION - PAVEMENTS				
ILL 22 HALF DAY RD	QUENTIN RD TO E OF ILL 83 (MUNDELEIN RD) Miles = 0.01	ADDITIONAL LANES	\$40,200,000	KILDEER LONG GROVE LAKE ZURICH	23	2025-2029
		INITIAL CONSTRUCTION - PAVEMENTS				
ILL 22 HALF DAY RD	QUENTIN RD TO E OF ILL 83 (MUNDELEIN RD) Miles = 3.53	RECONSTRUCTION RETAINING WALL	\$19,924,000	KILDEER LONG GROVE LAKE ZURICH	6	2025-2029
	<u>S Pct NHS</u> 5.1 Y	RECONSTRUCTION - PAVEMENTS				
ILL 22 HALF DAY RD	QUENTIN RD TO E OF ILL 83 (MUNDELEIN RD)	CULVERT (NEW)	\$1,800,000	KILDEER LONG GROVE LAKE ZURICH	2	2025-2029
		INITIAL CONSTRUCTION - BRIDGES				
ILL 22 HALF DAY RD	QUENTIN RD TO W OF ILL 83 (MUNDELEIN RD)	LAND ACQ FINAL JUDGMENT	\$1,420,000	KILDEER LONG GROVE	1	2024
		INITIAL CONSTRUCTION - PAVEMENTS				

### District 1

### State Highways

Route / Street	Location	Improvements	Est. Cost	City	MYP Years
•		TAMP Category			Past Current
ILL 22 HALF DAY RD	QUENTIN RD TO E OF ILL 83 (MUNDELEIN RD)	UTILITY ADJUSTMENT	\$5,000,000	KILDEER LONG GROVE LAKE ZURICH	12 2025-2029
		INITIAL CONSTRUCTION - PAVEMENTS			
ILL 22 HALF DAY RD	QUENTIN RD TO E OF ILL 83 (MUNDELEIN RD)	CONSTRUCTION ENGINEERING	\$7,800,000	KILDEER LONG GROVE LAKE ZURICH	19 2025-2029
		INITIAL CONSTRUCTION - PAVEMENTS			
ILL 22 HALF DAY RD	AT ILL 83	INTERSECTION IMPROVEMENT	\$5,000,000	LONG GROVE	5 2025-2029
		SAFETY			
ILL 22 HALF DAY RD	AT ILL 83	LAND ACQUISITION	\$500,000	LONG GROVE	5 <b>2024</b>
		MISCELLANEOUS IMPROVEMENTS			
ILL 22 HALF DAY RD	AT ILL 83	CONSTRUCTION ENGINEERING	\$650,000	LONG GROVE	5 2025-2029
		MISCELLANEOUS IMPROVEMENTS			

### District 1

# **State Highways**

Route / Street	Location	Improvements	Est. Cost	City	MY	P Years
		TAMP Category			Pas	t Current
ILL 43 WAUKEGAN RD	SE OF HALF DAY RD TO LAKE-COOK RD Miles = 3.34	SMART OVERLAY	\$3,500,000	BANNOCKBURN DEERFIELD	2	2024
		PRESERVATION - PAVEMENTS				
ILL 59	ILL 132 (GRAND AVE) TO LONGWOOD DR Miles = 3.87	STANDARD OVERLAY ADA IMPROVEMENTS MILLED RUMBLE STRIP	\$2,035,000	FOX LAKE	5	2025-2029
Roadway Information		REHABILITATION - PAVEMENTS				
<u>Miles AADT Truc</u> 3.87 12,070	<u>ck Pct NHS</u> 6.5 Y					
ILL 59	AT METRA RR & ROLLINS RD	BRIDGE DECK OVERLAY BRIDGE JOINT REPLACE/REPAIR	\$1,543,000	FOX LAKE	2	2024
		PRESERVATION - BRIDGES				
ILL 60 ILL 83	ILL 176 (MAPLE AVE) TO MIDLOTHIAN RD Miles = 0.01	ADDITIONAL LANES	\$33,000,000	MUNDELEIN	5	2025-2029
		INITIAL CONSTRUCTION - PAVEMENTS				

# District 1

# State Highways

Rout	te / Street	Location	Improvements	Est. Cost	City	M	P Years
			TAMP Category			Pas	t Current
ILL 60 ILL 83		LL 176 (MAPLE AVE) TO MIDLOTHIAN RD Miles = 1.84	RECONSTRUCTION ADA IMPROVEMENTS	\$22,000,000	MUNDELEIN	5	2025-2029
Roadwa Miles 1.84	ny Information AADT Truck P 15,022 5.8	ct NHS Y	RECONSTRUCTION - PAVEMENTS				
ILL 60 ILL 83	ı	LL 176 (MAPLE AVE) TO CN RR	RR FLAGGER	\$4,350,000	MUNDELEIN LONG GROVE	5	2025-2029
			INITIAL CONSTRUCTION - PAVEMENTS				
ILL 60 ILL 83	I	LL 176 (MAPLE AVE) TO CN RR	UTILITY ADJUSTMENT	\$3,000,000	MUNDELEIN LONG GROVE	5	2025-2029
			INITIAL CONSTRUCTION - PAVEMENTS				
ILL 60 ILL 83	I	LL 176 (MAPLE AVE) TO CN RR	CONSTRUCTION ENGINEERING	\$11,700,000	MUNDELEIN LONG GROVE	5	2025-2029
			INITIAL CONSTRUCTION - PAVEMENTS				

### District 1

# **State Highways**

Route / Street	Location	Improvements	Est. Cost	City	MYP Years
		TAMP Category		<u>.</u>	Past Current
	MIDLOTHIAN RD TO 0.1 MI W OF DIAMOND LAKE RD Miles = 1.22	RECONSTRUCTION INTERSECTION RECONSTN TRAF SIGNAL MODERNIZATION DRAINAGE	\$22,975,000	MUNDELEIN LONG GROVE	1 2025-2029
Roadway Information Miles AADT Truck F 1.22 17,500 4.0	Pct NHS D Y	INITIAL CONSTRUCTION - BRIDGES			
	MIDLOTHIAN RD TO 0.1 MI W OF DIAMOND LAKE RD Miles = 1.22	ADDITIONAL LANES	\$22,461,000	MUNDELEIN LONG GROVE	1 2025-2029
		RECONSTRUCTION - PAVEMENTS			
ILL 60 ILL 83	MIDLOTHIAN RD TO 0.1 MI W OF DIAMOND LAKE RD	RR GRADE SEPARATION RR FLAGGER	\$22,564,000	MUNDELEIN LONG GROVE	1 2025-2029
		INITIAL CONSTRUCTION - BRIDGES			
ILL 83 BARRON BLVD	PETITE LAKE RD TO ILL 120 (BELVIDERE RD)	P.E. (PHASE II)	\$2,055,000	LAKE VILLA ROUND LAKE BEACH GRAYSLAKE	6 2025-2029
		INITIAL CONSTRUCTION - PAVEMENTS			

### District 1

# **State Highways**

Route / Street	Location	Improvements	Est. Cost	City	MYP Years
		TAMP Category		-	Past Current
ILL 120 BELVIDERE RD	ASHFORD LN TO US 45 Miles = 0.01	ADDITIONAL LANES	\$13,410,000	GRAYSLAKE	5 2025-2029
		INITIAL CONSTRUCTION - PAVEMENTS			
ILL 120 BELVIDERE RD	ASHFORD LN TO US 45 Miles = 0.77	RECONSTRUCTION ADA IMPROVEMENTS	\$8,940,000	GRAYSLAKE	5 2025-2029
	ck Pct NHS 6.7 Y	RECONSTRUCTION - PAVEMENTS			
ILL 120 BELVIDERE RD	ASHFORD LN TO US 45	P.E. (PHASE II)	\$2,235,000	GRAYSLAKE	5 <b>2024</b>
		INITIAL CONSTRUCTION - PAVEMENTS			
ILL 120 BELVIDERE RD	ASHFORD LN TO US 45	LAND ACQUISITION	\$750,000	GRAYSLAKE	5 <b>2024</b>
		INITIAL CONSTRUCTION - PAVEMENTS			

### District 1

# **State Highways**

Route / Street	Location	Improvements	Est. Cost	City		MYP Y	Years
		TAMP Category				Past	Current
ILL 120 BELVIDERE RD	ASHFORD LN TO US 45	UTILITY ADJUSTMENT	\$500,000	GRAYSLAKE		1 20	)25-2029
		INITIAL CONSTRUCTION - PAVEMENTS					
ILL 120 BELVIDERE RD	ASHFORD LN TO US 45	CONSTRUCTION ENGINEERING	\$2,900,000	GRAYSLAKE		5 20	)25-2029
		INITIAL CONSTRUCTION - PAVEMENTS					
ILL 120 BELVIDERE RD	AT DES PLAINES RIVER	BRIDGE NEW DECK	\$3,100,000	GURNEE		8	2024
	ILLINOIS SPECIAL BRIDGE PROGRAM PROJECT.						
		REHABILITATION - BRIDGES		Structure Info		Truck Pct	NHS
				0490044	12,950	5	Υ
				0490045	12,950	5	Υ
				0490046	14,900	6	Y
				0490047 0490053	14,900 1,800	6 11	Y Y
ILL 120 BELVIDERE RD	AT O'PLAINE RD	TRAF SIGNAL MODERNIZATION CHANNELIZATION ADA IMPROVEMENTS	\$1,000,000	GURNEE		9	2024
		MISCELLANEOUS IMPROVEMENTS					

# District 1

# State Highways

Route / Street	Location	Improvements	Est. Cost	City	MYP Years
ILL 120	KNIGHT AVE TO ILL 137 (AMSTUTZ EXPWY)	TAMP Category  STANDARD OVERLAY	\$2,245,000	WAUKEGAN	Past   Current   5 2025-2029
BELVIDERE ST	Miles = 2.80	ADA IMPROVEMENTS	φ2,243,000	WAUKEGAN	3 2023-2029
Roadway Information _Miles AADT Truck	Pct NHS	REHABILITATION - PAVEMENTS			
	5.5 N				
ILL 120 BELVIDERE ST	AT DITCH 0.4 MI W OF ILL 131 AND AT KNIGHT/RUTH WILCOX AVE	CULVERT REPLACEMENT INTERSECTION IMPROVEMENT	\$500,000	WAUKEGAN	5 2025-2029
		RECONSTRUCTION - BRIDGES			
ILL 131 GREEN BAY RD	WADSWORTH RD TO SUNSET AVE Miles = 0.01	ADDITIONAL LANES ADA IMPROVEMENTS	\$26,280,000	BEACH PARK WAUKEGAN	5 2025-2029
		INITIAL CONSTRUCTION - PAVEMENTS			
ILL 131 GREEN BAY RD	WADSWORTH RD TO SUNSET AVE Miles = 2.55	RECONSTRUCTION	\$17,520,000	BEACH PARK WAUKEGAN	5 2025-2029
Roadway Information Miles AADT Truck	Pct NHS	RECONSTRUCTION - PAVEMENTS			
	5.1 N				
ILL 131 GREEN BAY RD	WADSWORTH RD TO SUNSET AVE Miles = 2.55	RECONSTRUCTION	\$36,000,000	BEACH PARK WAUKEGAN	1 2025-2029
Roadway Information _Miles AADT Truck	: Pct NHS	RECONSTRUCTION - PAVEMENTS			
	5.1 N				

# District 1

# **State Highways**

Route / Street	Location	Improvements	Est. Cost	City	MYP Years
		TAMP Category			Past Current
ILL 131 GREEN BAY RD	WADSWORTH RD TO SUNSET AVE	UTILITY ADJUSTMENT	\$2,000,000	BEACH PARK WAUKEGAN	5 2025-2029
		INITIAL CONSTRUCTION - PAVEMENTS			
ILL 131 GREEN BAY RD	WADSWORTH RD TO SUNSET AVE	CONSTRUCTION ENGINEERING	\$5,700,000	BEACH PARK WAUKEGAN	5 2025-2029
		INITIAL CONSTRUCTION - PAVEMENTS			
ILL 131 GREEN BAY RD	AT WASHINGTON ST	TURNING LANES	\$2,500,000	WAUKEGAN	5 2025-2029
		MISCELLANEOUS IMPROVEMENTS			
ILL 131 GREEN BAY RD	AT MARTIN LUTHER KING DR	SIGNAL TIMING/PROGRESSION	\$182,000	NORTH CHICAGO	2 2025-2029
		MISCELLANEOUS IMPROVEMENTS			
ILL 131 GREEN BAY RD	SARATOGA ST TO ILL 137	SIGNAL TIMING/PROGRESSION	\$81,000	NORTH CHICAGO	2 2025-2029
		MISCELLANEOUS IMPROVEMENTS			

# District 1

# **State Highways**

Route / Street	Location	Improvements	Est. Cost	City	MYP	Years
		TAMP Category			Past (	Current
ILL 132 GRAND AVE	DRY LAND BRIDGE E OF CEDAR LAKE RD	CONSTRUCTION ENGINEERING	\$850,000	LAKE VILLA	5	2024
		RECONSTRUCTION - BRIDGES				
ILL 132 GRAND AVE	0.2 MI E OF HUNT CLUB RD TO FERNDALE ST	CRACK & JOINT SEALING	\$370,000	GURNEE	2	2024
		PRESERVATION - PAVEMENTS				
ILL 137 SHERIDAN RD	BULL CREEK 0.2 MI S OF WADSWORTH RD	CULVERT REPLACEMENT ADA IMPROVEMENTS	\$5,000,000	BEACH PARK	7	2024
		RECONSTRUCTION - BRIDGES				
ILL 137 GREENWOOD AVE	0.1 MI E OF JOE FAVERO DR TO 0.2 MI N OF GENESSE ST	CRACK & JOINT SEALING	\$160,000	WAUKEGAN	2	2024
		PRESERVATION - PAVEMENTS				
ILL 137 BUCKLEY RD	ILL 120 (BELVIDERE RD) TO PETERSEN RD	P.E. (PHASE I)	\$275,000	LIBERTYVILLE GRAYSLAKE	2	2024
		RECONSTRUCTION - PAVEMENTS				

# District 1

# **State Highways**

Route / Street	Location	Improvements	Est. Cost	City	MY	P Years
	•	TAMP Category			Pas	t Current
ILL 173 ROSECRANS RD	W OF ILL 59 TO E OF US 41	LAND ACQUISITION	\$1,000,000	ANTIOCH OLD MILL CREEK	7	2025-2029
		INITIAL CONSTRUCTION - PAVEMENTS				
ILL 173 ROSECRANS RD	AT KILBOURNE RD	TRAF SIGNAL INSTALLATION CHANNELIZATION	\$1,100,000	WADSWORTH	4	2025-2029
		MISCELLANEOUS IMPROVEMENTS				
ILL 173 ROSECRANS RD	0.5 MI E OF ILL 131 (GREEN BAY RD)	CULVERT REPLACEMENT	\$600,000	ZION	7	2025-2029
		RECONSTRUCTION - BRIDGES				
ILL 173 ROSECRANS RD	0.5 MI E OF ILL 131 (GREEN BAY RD)	LAND ACQUISITION	\$20,000	ZION	5	2024
		MISCELLANEOUS IMPROVEMENTS				
ILL 176 LIBERTY ST	AT BANGS LAKE OUTLET	CULVERT REPLACEMENT MISCELLANEOUS	\$1,000,000	WAUCONDA	6	2025-2029
		RECONSTRUCTION - BRIDGES		Structure Information Str Number AADT		Pct NHS
				0490113 14,700	3	Υ

# District 1

# State Highways

Route / Street	Location	Improvements	Est. Cost	City	MYP Y	ears
		TAMP Category			Past Cu	urrent
ILL 176 LIBERTY ST	AT BANGS LAKE OUTLET	LAND ACQUISITION	\$150,000	WAUCONDA	5 <b>2</b>	2024
		RECONSTRUCTION - BRIDGES				
ILL 176 PARK AVE	GARFIELD RD TO PARK PL Miles = 0.37	DESIGNED OVERLAY	\$1,000,000	LIBERTYVILLE	1 2029	5-2029
Roadway Information		REHABILITATION - PAVEMENTS				
	k Pct NHS 4.6 N					
DEERFIELD RD	AT UP RR & OLD SKOKIE RD	BRIDGE NEW DECK RR FLAGGER	\$10,000,000	HIGHLAND PARK	9 202	5-2029
		REHABILITATION - BRIDGES		Structure Information		
				Str Number         AADT           0490073         23,300	Truck Pct 2	NHS N
OLD SKOKIE RD	WISCONSIN STATE LINE TO US 41 (SKOKIE HWY) Miles = 1.63	DESIGNED OVERLAY NEW SHOULDERS	\$2,000,000	WADSWORTH	3 2029	5-2029
Roadway Information		REHABILITATION - PAVEMENTS				
	k Pct NHS 8.5 Y					
SHERIDAN RD	AT ILL 176 (SCRANTON RD)	BRIDGE NEW DECK BRIDGE SUPERSTRUCTURE REHAB BRIDGE REPAIR	\$3,750,000	LAKE BLUFF	2 2029	5-2029
		REHABILITATION - BRIDGES		Structure Information Str Number AADT	Truck Pct	NILIC
				0490039 4,550	3	N N

# District 1

# State Highways

Route / Street	Location	Improvements	Est. Cost	City	MYP Years
•	·	TAMP Category			Past Current
SHERIDAN RD	CREEK 1 MI & 1.3 MI N OF LAKE COOK RD	CULVERT REPLACEMENT ADA IMPROVEMENTS	\$7,200,000	HIGHLAND PARK	8 2025-2029
		RECONSTRUCTION - BRIDGES			
SHERIDAN RD	CREEK 1 MI & 1.3 MI N OF LAKE COOK RD	LAND ACQUISITION	\$800,000	HIGHLAND PARK	2 <b>2024</b>
		RECONSTRUCTION - BRIDGES			
SHERIDAN RD	CREEK 1 MI & 1.3 MI N OF LAKE COOK RD	CONSTRUCTION ENGINEERING	\$1,080,000	HIGHLAND PARK	2 2025-2029
		RECONSTRUCTION - BRIDGES			
SHERIDAN RD	CREEK 1 MI & 1.3 MI N OF LAKE COOK RD	TREE REMOVAL	\$100,000	HIGHLAND PARK	1 2025-2029
		MISCELLANEOUS IMPROVEMENTS			
VARIOUS	VARIOUS LOCATIONS (ADA RAMPS - LAKE CO)	ADA IMPROVEMENTS RR FLAGGER	\$960,000		2 2025-2029
		MISCELLANEOUS IMPROVEMENTS			

# District 1

# State Highways

Route / Street	Location	Improvements	Est. Cost	City	MYP Years
		TAMP Category			Past Current
VARIOUS	VARIOUS LOCATIONS (ADA RAMPS - SOUTHEAST LAKE)	ADA IMPROVEMENTS RR FLAGGER	\$800,000		2 2025-2029
		MISCELLANEOUS IMPROVEMENTS	]		
	'		J		
VARIOUS	VARIOUS LOCATIONS (ADA RAMPS - CENTRAL LAKE)	ADA IMPROVEMENTS	\$690,000		2 2025-2029
		MISCELLANEOUS IMPROVEMENTS			
VARIOUS	VARIOUS LOCATIONS (ADA RAMPS - NORTHWEST LAKE)	ADA IMPROVEMENTS	\$660,000		2 2025-2029
		MISCELLANEOUS IMPROVEMENTS			

# MCHENRY COUNTY FY 2024-2029 PROPOSED HIGHWAY IMPROVEMENT PROGRAM

# District 1

# State Highways

Route / Street	Location	Improvements	Est. Cost	City	MYF	<b>Years</b>
		TAMP Category			Past	Current
US 12	ILL 31 (TRYON GROVE RD) TO STATE PARK RD / EAST ST Miles = 6.79	SMART OVERLAY	\$5,200,000	SPRING GROVE RICHMOND	2	2024
		PRESERVATION - PAVEMENTS				
US 14 DIVISION ST	CROWLEY RD TO ILL 173 (DIGGINS RD) Miles = 1.62	SMART OVERLAY	\$1,400,000	HARVARD	2	2024
		PRESERVATION - PAVEMENTS				
US 14 ILL 173 DIVISION ST DIGGINS ST	US 14 / ILL 173 (DIVISION ST): BRINK ST TO DIGGINS ST & ILL 173 (DIGGINS ST): DIVISION ST TO E OF GARFIELD ST Miles = 0.81	SMART OVERLAY	\$500,000	HARVARD	2	2024
		PRESERVATION - PAVEMENTS				
US 14 DIVISION ST	AT RUSH CREEK 0.1 MI N OF ILL 23	BRIDGE DECK OVERLAY BRIDGE JOINT REPLACE/REPAIR	\$550,000	HARVARD	2	2024
		PRESERVATION - BRIDGES				

# District 1

# State Highways

Route / Street	Location	Improvements	Est. Cost	City	MYP Years
		TAMP Category			Past Current
US 14	BRINK ST TO E OF PARK LANE DR Miles = 7.63	SMART OVERLAY CRACK & JOINT SEALING	\$2,890,000	HARVARD	2 <b>2024</b>
		PRESERVATION - PAVEMENTS			
US 14	AT KISHWAUKEE RIVER S OF BUNKER HILL RD	BRIDGE DECK OVERLAY BRIDGE JOINT REPLACE/REPAIR	\$550,000		2 <b>2024</b>
		PRESERVATION - BRIDGES			
US 14	AT HARTLAND RD / HUGHES RD	INTERSECTION RECONSTN	\$3,650,000		4 2025-2029
		SAFETY			
US 14	AT HARTLAND RD / HUGHES RD	P.E. (PHASE II)	\$200,000		2 2024
		MISCELLANEOUS IMPROVEMENTS			
US 14	AT HARTLAND RD / HUGHES RD	P.E. (PHASE II)	\$550,000		2 2025-2029
		MISCELLANEOUS IMPROVEMENTS			

# District 1

# State Highways

Route / Street	Location	Improvements	Est. Cost	City	M	P Years
		TAMP Category			Pas	st Current
US 14	AT HARTLAND RD / HUGHES RD	LAND ACQUISITION	\$900,000		4	2025-2029
		MISCELLANEOUS IMPROVEMENTS				
US 14 NORTHWEST HWY	0.4 MI SE OF CARY / ALGONQUIN RD TO SE OF SPRING BEACH WAY Miles = 1.05	SMART OVERLAY	\$1,400,000	CARY	2	2025-2029
		PRESERVATION - PAVEMENTS				
US 14 NORTHWEST HWY	SPRING BEACH WAY TO LAKE CO LINE Miles = 1.80	STANDARD OVERLAY ADA IMPROVEMENTS	\$2,275,000	CARY FOX RIVER GROVE	7	2025-2029
	<u>k Pct NHS</u> 4.3 Y	REHABILITATION - PAVEMENTS				
US 20	AT DRAINAGE DITCH E OF THORNE RD	CULVERT REPLACEMENT	\$5,000,000		2	2025-2029
		RECONSTRUCTION - BRIDGES				
ILL 31	AT RINGWOOD RD	INTERSECTION RECONSTN DRAINAGE	\$2,166,000	RINGWOOD	2	2025-2029
		SAFETY				

# State Highways

Route / Street	Location	Improvements	Est. Cost	City	MYP Years
		TAMP Category			Past Current
FRONT ST	ILL 120 TO BULL VALLEY RD & DRAINAGE DITCH 4 MI S OF US 12 (S OF AMES RD) Miles = 1.67	ADDITIONAL LANES	\$21,975,000	MC HENRY	1 2025-2029
		INITIAL CONSTRUCTION - PAVEMENTS			
FRONT ST	ILL 120 TO BULL VALLEY RD & DRAINAGE DITCH 4 MI S OF US 12 (S OF AMES RD) Miles = 1.67	RECONSTRUCTION WIDENING EXISTING PAVEMENT TRAF SIGNAL MODERNIZATION CULVERT REPLACEMENT DRAINAGE	\$15,650,000	MC HENRY PRAIRIE GROVE	1 2025-2029
Roadway Information Miles AADT Truck F 1.67 17,100 6.4	Pct NHS 4 Y	RECONSTRUCTION - PAVEMENTS			
FRONT ST	S OF ILL 120 (BELVIDERE RD) TO N OF ILL 176 (TERRA COTTA AVE) & DRAINAGE DITCH 4 MI S OF US 12 Miles = 6.32	RECONSTRUCTION	\$16,500,000	MC HENRY PRAIRIE GROVE CRYSTAL LAKE RINGWOOD	1 2025-2029
Roadway Information		RECONSTRUCTION - PAVEMENTS			
Miles AADT Truck F 1.43 17,100 6.4	P <u>ct_NHS</u> 4Y				
4.88 23,425 8.3					
0.01 7,000 8.6	6 Y				
FRONT ST	S OF ILL 120 (BELVIDERE RD) TO N OF ILL 176 (TERRA COTTA AVE) & DRAINAGE DITCH 4 MI S OF US 12	UTILITY ADJUSTMENT	\$4,000,000	MC HENRY PRAIRIE GROVE CRYSTAL LAKE RINGWOOD	5 2025-2029
		INITIAL CONSTRUCTION - PAVEMENTS			

# District 1

# State Highways

Route / Street	Location	Improvements	Est. Cost	City	MYP Years
		TAMP Category			Past Current
ILL 31 FRONT ST	S OF ILL 120 (BELVIDERE RD) TO N OF ILL 176 (TERRA COTTA AVE) (1100 MCCONNELL RD, WOODSTOCK)	DEMOLITION	\$50,000	MC HENRY PRAIRIE GROVE CRYSTAL LAKE	1 2024
		MISCELLANEOUS IMPROVEMENTS			
ILL 31 FRONT ST	BULL VALLEY RD TO ILL 176 (TERRA COTTA AVE) Miles = 0.01	ADDITIONAL LANES ADA IMPROVEMENTS	\$21,975,000	MC HENRY CRYSTAL LAKE PRAIRIE GROVE	5 2025-2029
	SAFETEA-LU HIGH PRIORITY PROJECT. STATE AND/OR	LOCAL MATCH REQUIRED.			
		INITIAL CONSTRUCTION - PAVEMENTS			
ILL 31	BULL VALLEY RD TO ILL 176 (TERRA COTTA AVE) Miles = 5.06	RECONSTRUCTION CULVERT REPLACEMENT WIDENING EXISTING PAVEMENT DRAINAGE TRAF SIGNAL MODERNIZATION ADA IMPROVEMENTS CULVERT (NEW)	\$15,650,000	MC HENRY PRAIRIE GROVE CRYSTAL LAKE	5 2025-2029
	ek Pct NHS 8.3 Y	RECONSTRUCTION - PAVEMENTS			
ILL 31	BULL VALLEY RD TO ILL 176 (TERRA COTTA AVE)	CONSTRUCTION ENGINEERING	\$9,750,000	MC HENRY PRAIRIE GROVE CRYSTAL LAKE	6 2025-2029
		INITIAL CONSTRUCTION - PAVEMENTS			

### District 1

# **State Highways**

Route / Street	Location	Improvements	Est. Cost	City	MYP Years
	•	TAMP Category			Past Current
ILL 31 FRONT ST	BULL VALLEY RD TO ILL 176 (TERRA COTTA AVE)	MISCELLANEOUS	\$500,000	MC HENRY CRYSTAL LAKE PRAIRIE GROVE	1 2025-2029
		MISCELLANEOUS IMPROVEMENTS			
ILL 47 MAIN ST	WARE RD TO ILL 173 Miles = 9.07	ULTRA-THIN BND WR COURSE	\$2,500,000	WOODSTOCK HEBRON	3 2025-2029
		PRESERVATION - PAVEMENTS			
ILL 47	AT NIPPERSINK CREEK 0.5 MI N OF ALLENDALE RD	BRIDGE DECK OVERLAY BRIDGE JOINT REPLACE/REPAIR	\$550,000		2 <b>2024</b>
		PRESERVATION - BRIDGES			
ILL 47	AT SMALL STREAM 0.1 MI N OF RAYCRAFT RD	BRIDGE DECK OVERLAY BRIDGE JOINT REPLACE/REPAIR	\$550,000		2 2025-2029
		PRESERVATION - BRIDGES			

# District 1

# State Highways

Route / Street	Location	Improvements	Est. Cost	City	MYP Years
		TAMP Category			Past Current
ILL 47 SEMINARY ST	0.1 MI N OF ILL 120 (MCHENRY AVE) TO US 14 Miles = 0.01	ADDITIONAL LANES ADA IMPROVEMENTS	\$23,160,000	WOODSTOCK	5 <b>2024</b>
		INITIAL CONSTRUCTION - PAVEMENTS			
ILL 47 SEMINARY ST	0.1 MI N OF ILL 120 (MCHENRY AVE) TO US 14 Miles = 1.99	RECONSTRUCTION INTERSECTION IMPROVEMENT CULVERT REPLACEMENT RETAINING WALL ADA IMPROVEMENTS RR FLAGGER	\$15,440,000	WOODSTOCK	5 <b>2024</b>
Roadway Information Miles AADT Tru 1.99 13,713	uck Pct NHS 5.3 Y	RECONSTRUCTION - PAVEMENTS			
ILL 47 SEMINARY ST	0.1 MI N OF ILL 120 (MCHENRY AVE) TO US 14	DEMOLITION	\$750,000	WOODSTOCK	1 2024
		MISCELLANEOUS IMPROVEMENTS			
ILL 47 SEMINARY ST	0.1 MI N OF ILL 120 (MCHENRY AVE) TO US 14	CONSTRUCTION ENGINEERING	\$2,500,000	WOODSTOCK	4 2024
		INITIAL CONSTRUCTION - PAVEMENTS			

# State Highways

Route / Street	Location	Improvements	Est. Cost	City	MYP Years
		TAMP Category			Past Current
ILL 47 ILL 176 PLEASANT VALLEY RD	AT ILL 176 (N & S JCT) & AT PLEASANT VALLEY RD	INTERSECTION RECONSTN CULVERT REPLACEMENT ADA IMPROVEMENTS	\$41,000,000	LAKEWOOD	5 <b>2024</b>
		SAFETY			
ILL 47 ILL 176 PLEASANT VALLEY RD	AT ILL 176 (N & S JCT) & AT PLEASANT VALLEY RD	UTILITY ADJUSTMENT	\$3,000,000	LAKEWOOD	1 2024
		MISCELLANEOUS IMPROVEMENTS			
ILL 47 ILL 176 PLEASANT VALLEY RD	AT ILL 176 (N & S JCT) & AT PLEASANT VALLEY RD	CONSTRUCTION ENGINEERING	\$2,325,000	LAKEWOOD	4 2025-2029
		MISCELLANEOUS IMPROVEMENTS			
ILL 173	BOONE CO LINE TO FLAT IRON RD Miles = 3.47	SMART OVERLAY	\$1,900,000		2 2025-2029
		PRESERVATION - PAVEMENTS			

# District 1

# State Highways

Route / Street	Location	Improvements	Est. Cost	City	MYP Yea	ars
		TAMP Category			Past Cur	rrent
ILL 173	HARVARD HILLS RD TO SW OF RIGHEIMER RD Miles = 1.38	SMART OVERLAY	\$700,000		2 2025-	-2029
		PRESERVATION - PAVEMENTS				
ILL 173	NE OF RIGHEIMER RD TO 0.2 MI S OF OAK GROVE RD Miles = 3.16	SMART OVERLAY	\$1,300,000		2 2025-	-2029
		PRESERVATION - PAVEMENTS				
ILL 173 MAPLE AVE	ALDEN RD TO E OF GREENWOOD RD Miles = 7.64	DESIGNED OVERLAY MILLED RUMBLE STRIP RR FLAGGER	\$6,000,000	HEBRON	7 2025-	-2029
Roadway Information		REHABILITATION - PAVEMENTS				
Miles         AADT         Truck           7.64         3,977         11.	Pct NHS 3 Y					
ILL 173 MAPLE AVE	ALDEN RD TO E OF GREENWOOD RD	DRAINAGE GRADING	\$1,000,000	HEBRON	2 2025-	-2029
		MAINTENANCE - PAVEMENTS				
ILL 173 MAPLE AVE	ALDEN RD TO MADISON AVE	CONSTRUCTION ENGINEERING	\$2,000,000	HEBRON RICHMOND ANTIOCH	2 2025-	-2029
		REHABILITATION - PAVEMENTS				

# District 1

# State Highways

Route / Street	Location	Improvements	Est. Cost	City	MYP Years
		TAMP Category			Past Current
ILL 173 KENOSHA ST	GREENWOOD RD TO MADISON AVE Miles = 16.24	DESIGNED OVERLAY MILLED RUMBLE STRIP RR FLAGGER	\$10,500,000	RICHMOND ANTIOCH	3 2025-2029
Roadway Information	on .	REHABILITATION - PAVEMENTS			
Miles AADT 7.20 12,529	Truck Pct NHS 7.8 Y		-		
9.04 7,323	8.5 Y				
ILL 173 KENOSHA ST	GREENWOOD RD TO MADISON AVE	DRAINAGE GRADING	\$1,500,000	RICHMOND ANTIOCH	2 2025-2029
		MAINTENANCE - PAVEMENTS			
ILL 173 KENOSHA ST	AT N BRANCH NIPPERSINK 0.3 MI E OF HUNT CLUB RD	CULVERT REPLACEMENT	\$375,000		7 2025-2029
		MISCELLANEOUS IMPROVEMENTS			
ILL 173 KENOSHA ST	AT SOLON RD & AT LAKEVIEW RD	CHANNELIZATION	\$1,500,000		7 2025-2029
		SAFETY			
ILL 173 KENOSHA ST	DRAINAGE DITCH 1.7 MI E OF US 12 / ILL 31	CULVERT REPLACEMENT	\$250,000		7 2025-2029
		RECONSTRUCTION - BRIDGES			

# State Highways

Route	/ Street	Location	Improvements	Est. Cost	City	MY	P Years
			TAMP Category			Pas	t Current
ILL 176		E OF US 14 (VIRGINIA ST) TO MISTWOOD LN Miles = 2.63	DESIGNED OVERLAY	\$2,200,000	CRYSTAL LAKE	1	2025-2029
Roadway	Information		REHABILITATION - PAVEMENTS				
Miles		ct NHS Y		I			
ILL 176		AT BUHL RD & AT BAY VIEW BEACH RD	LEFT TURN LANES	\$1,800,000		6	2025-2029
			MISCELLANEOUS IMPROVEMENTS				
ILL 176		AT FOX RIVER	BRIDGE DECK OVERLAY BRIDGE JOINT REPLACE/REPAIR	\$1,253,000		2	2025-2029
			PRESERVATION - BRIDGES				

# WILL COUNTY FY 2024-2029 PROPOSED HIGHWAY IMPROVEMENT PROGRAM

# District 1

# State Highways

Route / Street	Location	Improvements	Est. Cost	City	MYP Years
I 55	ILL 129 TO LORENZO RD Miles = 2.45	STANDARD OVERLAY	\$14,375,000		Past   Current   17   2025-2029
Roadway Information Miles AADT Truck 2.45 33,588 17.	Pct NHS	WIDENING EXISTING PAVEMENT  REHABILITATION - PAVEMENTS			
I 55	ILL 129 TO LORENZO RD	ADD AUXILIARY LANES	\$14,375,000		6 2025-2029
		INITIAL CONSTRUCTION - PAVEMENTS			
I 55	ILL 129 TO LORENZO RD	P.E. (PHASE I)	\$4,400,000		15 2025-2029
_		INITIAL CONSTRUCTION - PAVEMENTS			_
I 55	ILL 129 TO LORENZO RD	P.E. (PHASE II)	\$3,500,000		1 2025-2029
		REHABILITATION - PAVEMENTS			
I 55	ILL 129 TO LORENZO RD	LAND ACQUISITION	\$3,500,000		15 2025-2029
		INITIAL CONSTRUCTION - PAVEMENTS			

# District 1

# **State Highways**

Route / Street	Location	Improvements	Est. Cost	City		P Years
		TAMP Category			Past	Current
I 55	ILL 129 TO LORENZO RD	UTILITY ADJUSTMENT	\$500,000		11	2025-2029
		REHABILITATION - PAVEMENTS				
I 55	ILL 129 TO LORENZO RD	CONSTRUCTION ENGINEERING	\$15,000,000		17	2025-2029
		REHABILITATION - PAVEMENTS				
I 55	AT ILL 129	INTERCHANGE RECONSTRUCTION BRIDGE REPLACEMENT	\$46,000,000		17	2025-2029
		RECONSTRUCTION - PAVEMENTS				
I 55	AT ILL 129	UTILITY ADJUSTMENT	\$2,000,000		9	2025-2029
		RECONSTRUCTION - PAVEMENTS				

# District 1

# **State Highways**

Route / Street	Location	Improvements	Est. Cost	City	MYP Years
		TAMP Category			Past Current
I 55	AT ILL 129 & AT LORENZO RD Miles = 0.01	RECONSTRUCTION	\$16,000,000		1 2025-2029
		RECONSTRUCTION - PAVEMENTS			
I 55	AT LORENZO RD	INTERCHANGE RECONSTRUCTION BRIDGE REPLACEMENT	\$23,000,000		17 2025-2029
		RECONSTRUCTION - PAVEMENTS		Structure Information Str Number AADT 0990193 9,600	Truck Pct NHS 27 N
I 55	AT LORENZO RD	UTILITY ADJUSTMENT	\$1,000,000		9 2025-2029
		RECONSTRUCTION - PAVEMENTS			
I 55 (NORTHBOUND)	AT DES PLAINES RIVER	BRIDGE SUPERSTRUCTURE REHAB	\$4,000,000		1 2024
		REHABILITATION - BRIDGES		Structure Information         Str Number       AADT         0990009       26,950         0990008       26,950	Truck Pct NHS 6 Y 6 Y
I 55 (NORTHBOUND)	AT DES PLAINES RIVER	CONSTRUCTION ENGINEERING	\$600,000		1 2024
		REHABILITATION - BRIDGES			

# District 1

# **State Highways**

Route / Street	Location	Improvements	Est. Cost	City	MYP Years
		TAMP Category			Past Current
I 55	AT CATON FARM RD (OVERHEAD) 3 MI N OF US 52	BRIDGE DECK OVERLAY BRIDGE JOINT REPLACE/REPAIR	\$1,000,000	JOLIET	3 2025-2029
		PRESERVATION - BRIDGES			
I 55	AT AIRPORT RD / LOCKPORT RD	INTERCHANGE CONSTRUCTION BRIDGE WIDENING BRIDGE REPLACEMENT	\$70,000,000	ROMEOVILLE	5 2025-2029
		INITIAL CONSTRUCTION - PAVEMENTS		Structure Information Str Number AADT 0990176 14,200	Truck Pct NHS 5 N
I 55	AT AIRPORT RD / LOCKPORT RD Miles = 0.01	RECONSTRUCTION	\$15,400,000	ROMEOVILLE	1 2025-2029
		INITIAL CONSTRUCTION - PAVEMENTS			
I 55	AT AIRPORT RD / LOCKPORT RD	P.E. (PHASE II)	\$2,850,000	ROMEOVILLE	4 2024
		INITIAL CONSTRUCTION - PAVEMENTS			

# District 1

# State Highways

Route / Street	Location	Improvements	Est. Cost	City	MYP Years
		TAMP Category			Past Current
I 55	AT AIRPORT RD / LOCKPORT RD	LAND ACQUISITION	\$3,000,000	ROMEOVILLE	4 2025-2029
		INITIAL CONSTRUCTION - PAVEMENTS			
l 55	AT AIRPORT RD / LOCKPORT RD	UTILITY ADJUSTMENT	\$1,000,000	ROMEOVILLE	5 2025-2029
		INITIAL CONSTRUCTION - PAVEMENTS			
I 55	AT AIRPORT RD / LOCKPORT RD	CONSTRUCTION ENGINEERING	\$7,410,000	ROMEOVILLE	5 2025-2029
		INITIAL CONSTRUCTION - PAVEMENTS			
I 55	AT ILL 126 (MAIN ST)	INTERCHANGE CONSTRUCTION BRIDGE REPLACEMENT BRIDGE WIDENING	\$70,000,000	ROMEOVILLE	5 2025-2029
		INITIAL CONSTRUCTION - PAVEMENTS		Structure Information           Str Number         AADT           0990262         15,500           0990031         9,000           0990407         78,200	Truck Pct NHS  13 N  10 Y  14 Y

# District 1

# **State Highways**

Route / Street	Location	Improvements	Est. Cost	City	MY	P Years
		TAMP Category			Pas	t Current
I 55	AT ILL 126 (MAIN ST) Miles = 0.37	RECONSTRUCTION	\$15,400,000	ROMEOVILLE	1	2025-2029
Roadway Information		INITIAL CONSTRUCTION - PAVEMENTS				
Miles AADT Truck 0.37 85,395 14	<u>1.8 Y</u>					
I 55	AT ILL 126 (MAIN ST)	P.E. (PHASE II)	\$2,450,000	ROMEOVILLE	4	2024
		INITIAL CONSTRUCTION - PAVEMENTS				
I 55	AT ILL 126 (MAIN ST)	LAND ACQUISITION	\$3,000,000	ROMEOVILLE	4	2025-2029
		INITIAL CONSTRUCTION - PAVEMENTS				
I 55	AT ILL 126 (MAIN ST)	UTILITY ADJUSTMENT	\$4,000,000	ROMEOVILLE	5	2025-2029
		INITIAL CONSTRUCTION - PAVEMENTS				

# District 1

# State Highways

Route / Street	Location	Improvements	Est. Cost	City	MYP Years
		TAMP Category			Past Current
I 55	AT ILL 126 (MAIN ST)	CONSTRUCTION ENGINEERING	\$6,370,000	ROMEOVILLE	5 2025-2029
		INITIAL CONSTRUCTION - PAVEMENTS			
I 55 I 90 I 94	I-55: PULASKI RD TO WEBER RD & I-90/94: HALSTED ST TO ROOSEVELT RD	MISC TRAFFIC CONTROL	\$3,520,000	ROMEOVILLE JOLIET BOLINGBROOK WOODRIDGE BURR RIDGE INDIAN HEAD PARK COUNTRYSIDE HODGKINS SUMMIT FOREST VIEW STICKNEY CHICAGO DARIEN WILLOWBROOK	6 2025-2029
		MISCELLANEOUS IMPROVEMENTS			

# District 1

# **State Highways**

Route / Street	Location	Improvements	Est. Cost	City	MY	P Years
•		TAMP Category			Pas	t Current
	I-55: PULASKI RD TO WEBER RD & I-90/94: HALSTED ST TO ROOSEVELT RD	P.E. (PHASE II)	\$352,000	ROMEOVILLE JOLIET BOLINGBROOK WOODRIDGE BURR RIDGE INDIAN HEAD PARK COUNTRYSIDE HODGKINS SUMMIT FOREST VIEW STICKNEY CHICAGO DARIEN WILLOWBROOK	1	2024
		MISCELLANEOUS IMPROVEMENTS				
I 57	AT EAGLE LAKE RD	INTERCHANGE (NEW)	\$150,000,000		5	2025-2029
		INITIAL CONSTRUCTION - PAVEMENTS				
I 57	AT EAGLE LAKE RD	RR CROSSING CONSTRUCTION	\$2,000,000		5	2025-2029
		INITIAL CONSTRUCTION - PAVEMENTS				

### District 1

# **State Highways**

Route / Street	Location	Improvements	Est. Cost	City	MYP Years
	·	TAMP Category		-	Past Current
I 57	AT EAGLE LAKE RD	P.E. (PHASE II)	\$15,000,000		5 2025-2029
		INITIAL CONSTRUCTION - PAVEMENTS			
I 57	AT EAGLE LAKE RD	LAND ACQUISITION	\$10,000,000		5 2025-2029
		INITIAL CONSTRUCTION - PAVEMENTS			
I 57	AT EAGLE LAKE RD	UTILITY ADJUSTMENT	\$2,000,000		5 2025-2029
		INITIAL CONSTRUCTION - PAVEMENTS			
I 57	AT EAGLE LAKE RD	CONSTRUCTION ENGINEERING	\$19,500,000		4 2025-2029
		INITIAL CONSTRUCTION - PAVEMENTS			

# District 1

# **State Highways**

Route / Street	Location	Improvements	Est. Cost	City	MYP Years
		TAMP Category			Past Current
I 57	AT PAULING RD (OVERHEAD)	BRIDGE NEW DECK	\$5,870,000		7 2025-2029
		REHABILITATION - BRIDGES		Structure Information Str Number AADT 0990204 1,800	Truck Pct NHS 12 N
l 57	AT PAULING RD (OVERHEAD)	CONSTRUCTION ENGINEERING	\$880,000		2 <b>2024</b>
		REHABILITATION - BRIDGES			
I 80	RIDGE RD TO US 30 (LINCOLN HWY)	MISCELLANEOUS PROJECTS	\$9,486,000	JOLIET NEW LENOX MINOOKA	5 2024
		MISCELLANEOUS IMPROVEMENTS			
I 80	RIDGE RD TO US 30 (LINCOLN HWY) Miles = 16.00	RECONSTRUCTION	\$45,000,000	JOLIET NEW LENOX MINOOKA	1 2025-2029
Roadway Information		REHABILITATION - PAVEMENTS			
Miles AADT True	<u>ck Pct NHS</u> 26.0 Y				
	24.7 Y				
I 80	RIDGE RD TO US 30 (LINCOLN HWY) Miles = 16.00	RECONSTRUCTION	\$48,000,000	JOLIET NEW LENOX MINOOKA	1 2025-2029
Roadway Information		REHABILITATION - PAVEMENTS			
	<u>ck Pct NHS</u> 26.0 Y				
	24.7 Y				

# District 1

# **State Highways**

Route / Street	Location	Improvements	Est. Cost	City	MYP Years
		TAMP Category			Past Current
I 80	RIDGE RD TO US 30 (LINCOLN HWY)	PAVEMENT MARKING	\$15,000,000	JOLIET NEW LENOX MINOOKA	1 2025-2029
		MISCELLANEOUS IMPROVEMENTS			
I 80	RIDGE RD TO US 30 (LINCOLN HWY)	RR FLAGGER	\$1,700,000	JOLIET NEW LENOX MINOOKA	5 2025-2029
		MAINTENANCE - PAVEMENTS			
I 80	RIDGE RD TO US 30 (LINCOLN HWY) (AT THE DES PLAINES RIVER)	LAND ACQUISITION	\$5,000,000	JOLIET NEW LENOX MINOOKA	1 2024
		INITIAL CONSTRUCTION - PAVEMENTS			
I 80	RIDGE RD TO US 30 (LINCOLN HWY) (AT THE DES PLAINES RIVER)	LAND ACQUISITION	\$17,000,000	JOLIET NEW LENOX MINOOKA	1 2025-2029
		INITIAL CONSTRUCTION - PAVEMENTS			
I 80	RIDGE RD TO US 30 (LINCOLN HWY)	UTILITY ADJUSTMENT	\$2,200,000	JOLIET NEW LENOX MINOOKA	5 <b>2024</b>
		RECONSTRUCTION - PAVEMENTS			

## District 1

## **State Highways**

Route / Street	Location	Improvements	Est. Cost	City	M	P Years
		TAMP Category			Pas	st Current
I 80	RIDGE RD TO US 30 (LINCOLN HIGHWAY) (CORRIDOR MANAGER)	CONSTRUCTION ENGINEERING	\$4,900,000	JOLIET NEW LENOX MINOOKA	5	2024
		RECONSTRUCTION - PAVEMENTS				
I 80	RIDGE RD TO US 30 (LINCOLN HIGHWAY) (CORRIDOR MANAGER)	CONSTRUCTION ENGINEERING	\$5,775,000	JOLIET NEW LENOX MINOOKA	5	2025-2029
		RECONSTRUCTION - PAVEMENTS				
I 80	RIDGE RD TO US 30 (LINCOLN HIGHWAY) (CORRIDOR MANAGER)	CONSTRUCTION ENGINEERING	\$17,325,000	JOLIET NEW LENOX MINOOKA	1	2025-2029
		RECONSTRUCTION - PAVEMENTS				
I 80	RIDGE RD TO US 30 (LINCOLN HWY)	BIKEWAY LIGHTING LANDSCAPING	\$3,500,000	JOLIET NEW LENOX MINOOKA	2	2024
		MISCELLANEOUS IMPROVEMENTS				

## District 1

## State Highways

Route / Stre	et Locatio	n	Improvements	Est. Cost	City		MYF	Years
	•		TAMP Category				Past	Current
I 80	RIVER RD TO HOUBOLT RI Miles = 2.57	0	BRIDGE REPLACEMENT RECONSTRUCTION ADD AUXILIARY LANES SHOULDER RECONSTRUCTION	\$91,234,000	JOLIET		2	2024
Roadway Inform			RECONSTRUCTION - BRIDGES		Structure Info			
Miles AADT 2.57 60,546	Truck Pct NHS 25.1 Y				Str Number 0990040	AADT 28,700	Truck Po	ot NHS Y
2.01 00,040	20.1				0990040	28,700	24	Y
					0990042	28,700	24	Y
					0990043	28,700	24	Υ
					0990044	28,700	24	Y
I 80	RIVER RD TO HOUBOLT RI	)	BRIDGE FABRICATION MISCELLANEOUS	\$3,100,000	JOLIET		1	2024
			MISCELLANEOUS IMPROVEMENTS					
I 80	RIVER RD TO HOUBOLT RI	)	BRIDGE (NEW)	\$2,914,000	JOLIET		2	2024
			INITIAL CONSTRUCTION - BRIDGES					
I 80	RIVER RD TO HOUBOLT RI	)	CONSTRUCTION ENGINEERING	\$3,650,000	JOLIET		2 2	2025-2029
			RECONSTRUCTION - BRIDGES					

### District 1

## **State Highways**

Route / Street	Location	Improvements	Est. Cost	City	MYP Years
		TAMP Category			Past Current
I 80	AT I-55	INTERCHANGE RECONSTRUCTION BRIDGE (NEW) RETAINING WALL	\$31,657,000	JOLIET	2 2025-2029
		RECONSTRUCTION - PAVEMENTS			
I 80	AT I-55	UTILITY ADJUSTMENT	\$1,000,000	JOLIET	1 2025-2029
		RECONSTRUCTION - PAVEMENTS			
I 80	AT I-55	CONSTRUCTION ENGINEERING	\$250,000	JOLIET	2 2024
		RECONSTRUCTION - PAVEMENTS			
I 80	AT I-55	CONSTRUCTION ENGINEERING	\$4,250,000	JOLIET	2 2025-2029
		RECONSTRUCTION - PAVEMENTS			
I 80	AT I-55	MISCELLANEOUS	\$642,000	JOLIET	1 2025-2029
		RECONSTRUCTION - PAVEMENTS			

## District 1

## State Highways

Route / Street	Location	Improvements	Est. Cost	City	MYP Years
		TAMP Category			Past Current
I 80	HOUBOLT RD TO JOLIET JUNCTION TRAIL	SHOULDER RECONSTRUCTION RAMP MODIFICATIONS BRIDGE WIDENING BRIDGE SUPERSTRUCTURE REPLACE CULVERT (NEW)	\$59,000,000	JOLIET	2 <b>2024</b>
		MAINTENANCE - PAVEMENTS		Structure Information	
				<u>Str Number AADT</u> 0990301 26,500	Truck Pct NHS 27 Y
				0990301 26,500 0990302 26,500	27 Y
I 80	HOUBOLT RD TO JOLIET JUNCTION TRAIL	CONSTRUCTION ENGINEERING	\$7,000,000	JOLIET	2 2024
		INITIAL CONSTRUCTION - BRIDGES			
I 80	HOUBOLT RD TO JOLIET JUNCTION TRAIL	CONSTRUCTION ENGINEERING	\$1,850,000	JOLIET	2 2025-2029
		MAINTENANCE - PAVEMENTS			
I 80	HOUBOLT RD TO JOLIET JUNCTION TRAIL	CONSTRUCTION ENGINEERING	\$3,000,000	JOLIET	2 2025-2029
		MAINTENANCE - PAVEMENTS			

## District 1

## State Highways

Route / Street	Location	Improvements	Est. Cost	City	MYP Years
		TAMP Category			Past Current
I 80	HOUBOLT RD TO JOLIET JUNCTION TRAIL	CONSTRUCTION ENGINEERING	\$6,050,000	JOLIET	1 2025-2029
		INITIAL CONSTRUCTION - BRIDGES			
I 80	AT JOLIET JUNCTION TRAIL (ABANDONED RR)	BRIDGE REPLACEMENT	\$15,595,000	JOLIET	7 2024
	ILLINOIS SPECIAL BRIDGE PROGRAM PROJECT.				
		RECONSTRUCTION - BRIDGES		Structure Information Str Number AADT	Truck Pct NHS
				0990048 26,500	27 Y
				0990049 26,500	27 Y
I 80	AT JOLIET JUNCTION TRAIL (ABANDONED RR)	UTILITY ADJUSTMENT	\$2,000,000	JOLIET	1 <b>2024</b>
		RECONSTRUCTION - BRIDGES			
I 80	W OF JOLIET JUNCTION TRAIL TO WHEELER AVE	BRIDGE REPLACEMENT BRIDGE WIDENING	\$60,618,000	JOLIET	1 2024
		RECONSTRUCTION - BRIDGES		Structure Information Str Number AADT 0990050 38,300	Truck Pct NHS
				0990050 38,300	21 Y

## District 1

## **State Highways**

Route / Street	Location	Improvements	Est. Cost	City	MYP Years
		TAMP Category		_	Past Current
I 80	AT ILL 7 (LARKIN AVE)	INTERCHANGE RECONSTRUCTION BRIDGE REPAIR BRIDGE PAINTING RETAINING WALL	\$14,861,000	JOLIET	2 2025-2029
		RECONSTRUCTION - PAVEMENTS			
I 80	AT ILL 7 (LARKIN AVE)	UTILITY ADJUSTMENT	\$1,000,000	JOLIET	1 2025-2029
		RECONSTRUCTION - PAVEMENTS			
1 80	AT ILL 7 (LARKIN AVE)	CONSTRUCTION ENGINEERING	\$2,000,000	JOLIET	2 2025-2029
		RECONSTRUCTION - PAVEMENTS			
I 80	AT CENTER ST	DEMOLITION	\$454,000	JOLIET	2 2025-2029
		MISCELLANEOUS IMPROVEMENTS			

### District 1

## **State Highways**

Route / Street	Location	Improvements	Est. Cost	City	MYP Years
		TAMP Category			Past Current
I 80	W OF DES PLAINES RIVER	DEMOLITION	\$1,410,000	JOLIET	2 2025-2029
		MISCELLANEOUS IMPROVEMENTS			
I 80	AT VARIOUS LOCATIONS	DEMOLITION	\$1,410,000	JOLIET	1 2025-2029
		MISCELLANEOUS IMPROVEMENTS			
I 80	AT DES PLAINES RIVER Miles = 0.24	BRIDGE REPLACEMENT RECONSTRUCTION	\$210,957,000	JOLIET	2 2025-2029
		RECONSTRUCTION - BRIDGES		Structure Information           Str Number         AADT           0990056         38,600           0990057         38,600	Truck Pct NHS 20 Y
I 80	AT US 6 & DES PLAINES RIVER	RR FLAGGER	\$400,000	JOLIET	2 2025-2029
		RECONSTRUCTION - BRIDGES			

## District 1

## **State Highways**

Route / Street	Location	Improvements	Est. Cost	City	MYP Years
		TAMP Category			Past Current
I 80	AT DES PLAINES RIVER	CONSTRUCTION ENGINEERING	\$31,000,000	JOLIET	2 2025-2029
		RECONSTRUCTION - BRIDGES			
I 80	AT CENTER ST INTCHG	INTERCHANGE RECONSTRUCTION BRIDGE SUPERSTRUCTURE REPLACE RETAINING WALL BRIDGE REPLACEMENT NOISE BARRIERS	\$85,355,000	JOLIET	2 2025-2029
		RECONSTRUCTION - PAVEMENTS		Structure Information	
				Str Number AADT	Truck Pct NHS
				0990188 2,000 0990186 9,550	5 N 5 N
I 80	AT CENTER ST INTCHG	CONSTRUCTION ENGINEERING	\$12,000,000	JOLIET	2 2025-2029
		RECONSTRUCTION - PAVEMENTS			

## District 1

## **State Highways**

Route / Street	Location	Improvements	Est. Cost	City	MYP Years
	•	TAMP Category			Past Current
I 80	AT ILL 53 (CHICAGO ST) INTCHG	INTERCHANGE RECONSTRUCTION BRIDGE (NEW) RETAINING WALL BRIDGE REPLACEMENT ADA IMPROVEMENTS	\$90,662,000	JOLIET	2 2025-2029
		RECONSTRUCTION - PAVEMENTS		Structure Information Str Number AADT	Truck Pct NHS
				0990059 38,600	20 Y
				0990058 45,600	21 Y
				0990083 24,800	26 Y
I 80	AT ILL 53 (CHICAGO ST) INTCHG	CONSTRUCTION ENGINEERING	\$15,000,000	JOLIET	2 2025-2029
		RECONSTRUCTION - PAVEMENTS			
I 80	AT ILL 53 (CHICAGO ST) & UP RR	BRIDGE SUPERSTRUCTURE REHAB	\$700,000	JOLIET	2 2025-2029
		REHABILITATION - BRIDGES		Structure Information Str Number AADT 0990058 45,600	Truck Pct NHS
					20 Y
				0990058 45,600 0990059 38,600	

### District 1

## **State Highways**

Route / Street	Location	Improvements	Est. Cost	City	MYP Year	rs
		TAMP Category			Past Curre	ent
I 80	VARIOUS LOCATIONS (ITS & LANDSCAPING)	LANDSCAPING MISCELLANEOUS	\$17,000,000	JOLIET	2 2025-20	029
		MISCELLANEOUS IMPROVEMENTS				
I 80	VARIOUS LOCATIONS (ITS & LANDSCAPING)	CONSTRUCTION ENGINEERING	\$2,500,000	JOLIET	2 2025-20	.029
		MAINTENANCE - PAVEMENTS				
I 80	ILL 53 (CHICAGO ST) TO ROWELL AVE (GROUP A STRUCTURES WB)	CONSTRUCTION ENGINEERING	\$1,746,000	JOLIET	3 2025-20	:029
	ILLINOIS SPECIAL BRIDGE PROGRAM PROJECT.					
		RECONSTRUCTION - PAVEMENTS				
I 80	ILL 53 (CHICAGO ST) TO ROWELL AVE (GROUP A STRUCTURES WB)	CONSTRUCTION ENGINEERING	\$2,500,000	JOLIET	6 <b>202</b> 4	4
	ILLINOIS SPECIAL BRIDGE PROGRAM PROJECT.	RECONSTRUCTION - PAVEMENTS				

## District 1

## **State Highways**

Route / Street	Location	Improvements	Est. Cost	City	MYP Years
	•	TAMP Category			Past Current
I 80	ILL 53 (CHICAGO ST) TO GARDNER ST (EB)	BRIDGE REPLACEMENT BRIDGE REPAIR	\$11,785,000	JOLIET	5 2025-2029
		RECONSTRUCTION - BRIDGES		Structure Information Str Number AADT	Truck Pct NHS
				0990060 45,600	21 Y
				0990061 45,600	21 Y
I 80	ROWELL AVE TO GOUGAR RD	BRIDGE REPLACEMENT CULVERT (NEW) RETAINING WALL BRIDGE WIDENING BRIDGE SUPERSTRUCTURE REPLACE	\$101,877,000	NEW LENOX	2 <b>2024</b>
		RECONSTRUCTION - BRIDGES		Structure Information	
				<u>Str Number AADT</u> 0990216 12,700	Truck Pct NHS 12 N
				0990216 12,700	12 N 8 N
				0990203 8,900	8 N
I 80	ROWELL AVE TO GOUGAR RD	CONSTRUCTION ENGINEERING	\$4,750,000	NEW LENOX	2 2025-2029
		RECONSTRUCTION - BRIDGES			
I 80	AT BRIGGS ST	CONSTRUCTION ENGINEERING	\$1,195,000		1 2024
		RECONSTRUCTION - BRIDGES			

### District 1

# State Highways

Route / Street	Location	Improvements	Est. Cost	City	MYP Years
		TAMP Category			Past Current
I 80	AT FRANCIS RD (OVERHEAD)	BRIDGE REPLACEMENT	\$3,500,000		7 2025-2029
	ILLINOIS SPECIAL BRIDGE PROGRAM PROJECT.				
		RECONSTRUCTION - BRIDGES		Structure Information	
				Str Number         AADT           0990205         3,950	Truck Pct NHS 1 N
US 6 US 30 COLLINS ST	MAYOR ART SCHULTZ DR / MICHIGAN ST TO US 6/30 (LINCOLN HWY) (CASS ST) Miles = 0.53	SMART OVERLAY	\$500,000	JOLIET	2 <b>2024</b>
		PRESERVATION - PAVEMENTS			
US 6 EAMES ST	0.2 MI S OF MCCLINTOCK RD TO 0.5 MI NE OF I-55 Miles = 1.13	SMART OVERLAY	\$500,000	JOLIET CHANNAHON	2 2025-2029
		PRESERVATION - PAVEMENTS			
US 6 CHANNAHON RD	SW OF TERRY DR TO NE OF HOLLYWOOD RD Miles = 0.96	SMART OVERLAY	\$900,000	JOLIET	2 2024
		PRESERVATION - PAVEMENTS			

#### District 1

## **State Highways**

Route / Street	Location	Improvements	Est. Cost	City	MYP Years
	•	TAMP Category			Past Current
US 6 US 52 MCDONOUGH ST	AT DES PLAINES RIVER	BRIDGE SUPERSTRUCTURE REPLACE	\$3,500,000	JOLIET	2 2025-2029
		REHABILITATION - BRIDGES		Structure Information	
				Str Number AADT	Truck Pct NHS
				0999904 10,300	4 N
US 6 MAPLE RD	AT EJ&E RR 0.7 MI E OF ILL 171 (COLLINS ST)	BRIDGE DECK OVERLAY BRIDGE JOINT REPLACE/REPAIR	\$1,525,000	JOLIET	2 <b>2024</b>
		PRESERVATION - BRIDGES			
US 6 ILL 53 WASHINGTON ST	E OF S CHICAGO ST TO CHICAGO ST Miles = 0.99	SMART OVERLAY	\$800,000	JOLIET	2 <b>2024</b>
		PRESERVATION - PAVEMENTS			
US 6 C US 30 US 30 A CASS ST	US 6/30 (COLLINS ST) TO US 30 (JEFFERSON ST / CENTER ST) Miles = 1.18	SMART OVERLAY	\$1,000,000	JOLIET	2 2024
		PRESERVATION - PAVEMENTS			

#### District 1

## **State Highways**

Location	Improvements	Est. Cost	City	MYP '	Years
·	TAMP Category			Past C	Current
AT DES PLAINES RIVER	BRIDGE SUPERSTRUCTURE REPLACE	\$12,000,000	JOLIET	6 20	)25-2029
ILLINOIS SPECIAL BRIDGE PROGRAM PROJECT.					
	REHABILITATION - BRIDGES		Structure Information	Truck Pct	NHS
			0990166 1,510	6	Υ Υ
AT DES PLAINES RIVER	CONSTRUCTION ENGINEERING	\$1,800,000	JOLIET	4 20	)25-2029
ILLINOIS SPECIAL BRIDGE PROGRAM PROJECT.					
	REHABILITATION - BRIDGES				
AT DES PLAINES RIVER	BRIDGE SUPERSTRUCTURE REPLACE ADA IMPROVEMENTS	\$11,400,000	JOLIET	7	2024
ILLINOIS SPECIAL BRIDGE PROGRAM PROJECT.					
	REHABILITATION - BRIDGES		Structure Information Str Number AADT	Truck Pct	NHS
			0990101 11,910	2	Υ
AT DES PLAINES RIVER	CONSTRUCTION ENGINEERING	\$1,500,000	JOLIET	7	2024
ILLINOIS SPECIAL BRIDGE PROGRAM PROJECT.					
	REHABILITATION - BRIDGES				
	AT DES PLAINES RIVER  ILLINOIS SPECIAL BRIDGE PROGRAM PROJECT.  AT DES PLAINES RIVER  ILLINOIS SPECIAL BRIDGE PROGRAM PROJECT.  AT DES PLAINES RIVER  ILLINOIS SPECIAL BRIDGE PROGRAM PROJECT.	AT DES PLAINES RIVER  BRIDGE SUPERSTRUCTURE REPLACE  BRIDGE SUPERSTRUCTURE REPLACE  REHABILITATION - BRIDGES  AT DES PLAINES RIVER  CONSTRUCTION ENGINEERING  BRIDGE SUPERSTRUCTURE REPLACE  CONSTRUCTION ENGINEERING  BRIDGE SUPERSTRUCTURE REPLACE  ADA IMPROVEMENTS  BRIDGE SUPERSTRUCTURE REPLACE  ADA IMPROVEMENTS  BRIDGE SUPERSTRUCTURE REPLACE  ADA IMPROVEMENTS  CONSTRUCTION - BRIDGES  AT DES PLAINES RIVER  CONSTRUCTION ENGINEERING  BRIDGE SUPERSTRUCTURE REPLACE  ADA IMPROVEMENTS  CONSTRUCTION ENGINEERING	AT DES PLAINES RIVER  BRIDGE SUPERSTRUCTURE REPLACE \$12,000,000  ILLINOIS SPECIAL BRIDGE PROGRAM PROJECT.  REHABILITATION - BRIDGES  AT DES PLAINES RIVER  CONSTRUCTION ENGINEERING \$1,800,000  ILLINOIS SPECIAL BRIDGE PROGRAM PROJECT.  BRIDGE SUPERSTRUCTURE REPLACE ADA IMPROVEMENTS  AT DES PLAINES RIVER  BRIDGE SUPERSTRUCTURE REPLACE ADA IMPROVEMENTS  AT DES PLAINES RIVER  CONSTRUCTION ENGINEERING \$11,400,000  ILLINOIS SPECIAL BRIDGE PROGRAM PROJECT.  CONSTRUCTION ENGINEERING \$1,500,000  ILLINOIS SPECIAL BRIDGE PROGRAM PROJECT.	AT DES PLAINES RIVER  BRIDGE SUPERSTRUCTURE REPLACE  Structure Information Str Number AADT 0990166 1,510  AT DES PLAINES RIVER  CONSTRUCTION ENGINEERING  AT DES PLAINES RIVER  CONSTRUCTION ENGINEERING  BRIDGE SUPERSTRUCTURE REPLACE ADA IMPROVEMENTS  Structure Information Str Number AADT 0990160 1,510  AT DES PLAINES RIVER  BRIDGE SUPERSTRUCTURE REPLACE ADA IMPROVEMENTS  Structure Information Str Number AADT 0990101 11,910  AT DES PLAINES RIVER  CONSTRUCTION ENGINEERING  STRUCTURE REPLACE ADA IMPROVEMENTS  STructure Information Str Number AADT 0990101 11,910  AT DES PLAINES RIVER  CONSTRUCTION ENGINEERING  \$1,500,000 JOLIET	AT DES PLAINES RIVER  BRIDGE SUPERSTRUCTURE REPLACE  \$12,000,000  JOLIET  6 20  **ILLINOIS SPECIAL BRIDGE PROGRAM PROJECT.**  REHABILITATION - BRIDGES  **Structure Information**  Str Number AADT Truck Pet 0990166 1,510 6  **AT DES PLAINES RIVER  CONSTRUCTION ENGINEERING  **\$1,800,000  JOLIET  4 20  **ILLINOIS SPECIAL BRIDGE PROGRAM PROJECT.**  REHABILITATION - BRIDGES  ***AT DES PLAINES RIVER  BRIDGE SUPERSTRUCTURE REPLACE ADA IMPROVEMENTS  ***ILLINOIS SPECIAL BRIDGE PROGRAM PROJECT.**  REHABILITATION - BRIDGES  ***Structure Information**  Str Number AADT Truck Pet 0990101 11,910 2  ***AT DES PLAINES RIVER  CONSTRUCTION ENGINEERING  ***STR Number AADT Truck Pet 0990101 11,910 2  ***AT DES PLAINES RIVER  CONSTRUCTION ENGINEERING  ***STR Number AADT Truck Pet 0990101 11,910 2

#### District 1

## **State Highways**

Route / Street	Location	Improvements	Est. Cost	City	MYP Years
		TAMP Category			Past Current
US 45 96TH AVE LAGRANGE RD	AT HICKORY CREEK 0.2 MI S OF ST FRANCIS RD	BRIDGE DECK OVERLAY BRIDGE JOINT REPLACE/REPAIR	\$647,000	FRANKFORT	2 2025-2029
		PRESERVATION - BRIDGES			
US 52 TROY RD	AT COUNTY LINE RD	P.E. (PHASE II)	\$950,000		1 2024
		SAFETY			
US 52 TROY RD	AT COUNTY LINE RD	LAND ACQUISITION	\$100,000		1 <b>2024</b>
		SAFETY			
US 52 JEFFERSON ST	RIVER RD TO HOUBOLT RD Miles = 2.50	RECONSTRUCTION WIDENING EXISTING PAVEMENT BRIDGE WIDENING CULVERT EXTENSION TURNING LANES BRIDGE REPAIR ADA IMPROVEMENTS	\$30,400,000	SHOREWOOD JOLIET	5 2025-2029
Roadway Information Miles AADT Tr	n ruck Pot <u>NHS</u>	REHABILITATION - BRIDGES		Structure Information Str Number AADT	Truck Pct NHS
1.00 19,247	6.3 N			0990276 12,450	4 Y
1.50 25,035	5.7 Y			0990294 23,000 0990139 25,100	4 Y 6 Y

### District 1

## **State Highways**

Route / Street	Location	Improvements	Est. Cost	City	MYP Years
110 50	RIVER RD TO HOUBOLT RD	TAMP Category  ADDITIONAL LANES	¢45 600 000	SHOREWOOD	Past   Current   4 2025-2029
US 52 JEFFERSON ST	Miles = 0.01	ADDITIONAL LANES	\$45,600,000	SHOREWOOD JOLIET	4 2025-2029
		INITIAL CONSTRUCTION - PAVEMENTS			
US 52 JEFFERSON ST	RIVER RD TO HOUBOLT RD	UTILITY ADJUSTMENT	\$4,000,000	SHOREWOOD JOLIET	5 2025-2029
		INITIAL CONSTRUCTION - PAVEMENTS			
US 52 JEFFERSON ST	RIVER RD TO HOUBOLT RD	CONSTRUCTION ENGINEERING	\$9,880,000	SHOREWOOD JOLIET	5 2025-2029
		INITIAL CONSTRUCTION - PAVEMENTS			
US 52 JEFFERSON ST	RIVER RD TO HOUBOLT RD	MISCELLANEOUS	\$500,000	SHOREWOOD JOLIET	1 2025-2029
		REHABILITATION - BRIDGES			
ILL 7 ILL 53 BROADWAY ST	S OF CATON FARM RD	RETAINING WALL	\$1,000,000	CREST HILL	1 2025-2029
		MISCELLANEOUS IMPROVEMENTS			

### District 1

## **State Highways**

Route / Street	Location	Improvements	Est. Cost	City	MYP Years
		TAMP Category			Past Current
ILL 7 RENWICK RD	AT ILL 53 (INDEPENDENCE BLVD)	TRAF SIGNAL INSTALLATION SHOULDER RECONSTRUCTION RAISED PAVEMENT MARKERS LEFT TURN LANES DREDGING	\$870,000	LOCKPORT	4 2024
		MISCELLANEOUS IMPROVEMENTS			
ILL 7 RENWICK RD	AT DES PLAINES RIVER & SANITARY & SHIP CANAL	BRIDGE REPLACEMENT	\$27,600,000	LOCKPORT	2 2025-2029
		RECONSTRUCTION - BRIDGES	1	Structure Information	
			1	Str Number AADT	Truck Pct NHS
				0990185 20,800	6 Y
ILL 7 RENWICK RD	AT DES PLAINES RIVER & SANITARY & SHIP CANAL	RR FLAGGER	\$500,000	LOCKPORT	1 2025-2029
		RECONSTRUCTION - BRIDGES	1		
			J		
ILL 7 RENWICK RD	AT DES PLAINES RIVER & SANITARY & SHIP CANAL	P.E. (PHASE I)	\$500,000	LOCKPORT	3 2024
		RECONSTRUCTION - BRIDGES			
ILL 7 RENWICK RD	AT DES PLAINES RIVER & SANITARY & SHIP CANAL	P.E. (PHASE I)	\$1,156,000	LOCKPORT	1 2025-2029
		RECONSTRUCTION - BRIDGES	]		

### District 1

## **State Highways**

	TAMP Category				
				Pas	t Current
AT DES PLAINES RIVER & SANITARY & SHIP CANAL	P.E. (PHASE II)	\$2,800,000	LOCKPORT	2	2025-2029
	RECONSTRUCTION - BRIDGES				
AT DES PLAINES RIVER & SANITARY & SHIP CANAL	LAND ACQUISITION	\$500,000	LOCKPORT	1	2025-2029
	RECONSTRUCTION - BRIDGES				
AT DES PLAINES RIVER & SANITARY & SHIP CANAL	CONSTRUCTION ENGINEERING	\$3,600,000	LOCKPORT	2	2025-2029
	RECONSTRUCTION - BRIDGES				
7TH ST TO ADELMANN DR	SIGNAL TIMING/PROGRESSION	\$527,000	LOCKPORT	2	2025-2029
	MISCELLANEOUS IMPROVEMENTS				
AT GOVERNORS HWY & AT DRALLE RD	TRAF SIGNAL MODERNIZATION CHANNELIZATION TRAF SIGNAL INSTALLATION RR INTERCONNECT MISCELLANEOUS IMPROVEMENTS	\$2,000,000	UNIVERSITY PARK	4	2025-2029
	AT DES PLAINES RIVER & SANITARY & SHIP CANAL  7TH ST TO ADELMANN DR	AT DES PLAINES RIVER & SANITARY & SHIP CANAL  RECONSTRUCTION - BRIDGES  AT DES PLAINES RIVER & SANITARY & SHIP CANAL  CONSTRUCTION ENGINEERING  RECONSTRUCTION - BRIDGES  7TH ST TO ADELMANN DR  SIGNAL TIMING/PROGRESSION  MISCELLANEOUS IMPROVEMENTS  AT GOVERNORS HWY & AT DRALLE RD  TRAF SIGNAL MODERNIZATION CHANNELIZATION TRAF SIGNAL INSTALLATION	AT DES PLAINES RIVER & SANITARY & SHIP CANAL  RECONSTRUCTION - BRIDGES  AT DES PLAINES RIVER & SANITARY & SHIP CANAL  CONSTRUCTION ENGINEERING  RECONSTRUCTION - BRIDGES  7TH ST TO ADELMANN DR  SIGNAL TIMING/PROGRESSION  MISCELLANEOUS IMPROVEMENTS  AT GOVERNORS HWY & AT DRALLE RD  TRAF SIGNAL MODERNIZATION CHANNELIZATION TRAF SIGNAL INSTALLATION RR INTERCONNECT  \$2,000,000	AT DES PLAINES RIVER & SANITARY & SHIP CANAL  RECONSTRUCTION - BRIDGES  AT DES PLAINES RIVER & SANITARY & SHIP CANAL  CONSTRUCTION ENGINEERING  RECONSTRUCTION - BRIDGES  TH ST TO ADELMANN DR  SIGNAL TIMING/PROGRESSION  S527,000  LOCKPORT  MISCELLANEOUS IMPROVEMENTS  AT GOVERNORS HWY & AT DRALLE RD  TRAF SIGNAL MODERNIZATION CHANNELIZATION TRAF SIGNAL INSTALLATION RR INTERCONNECT  VOICE OF THE STORM AND ADDRESSION  \$2,000,000  UNIVERSITY PARK	AT DES PLAINES RIVER & SANITARY & SHIP CANAL RECONSTRUCTION - BRIDGES  AT DES PLAINES RIVER & SANITARY & SHIP CANAL CONSTRUCTION ENGINEERING RECONSTRUCTION - BRIDGES  7TH ST TO ADELMANN DR SIGNAL TIMING/PROGRESSION S527,000 LOCKPORT 2  MISCELLANEOUS IMPROVEMENTS  AT GOVERNORS HWY & AT DRALLE RD TRAF SIGNAL MODERNIZATION TRAF SIGNAL INSTALLATION RR INTERCONNECT  \$2,000,000 UNIVERSITY PARK 4

### District 1

## **State Highways**

Route / Street	Location	Improvements	Est. Cost	City	MYP Years
ILL 53 RUBY ST	AT DES PLAINES RIVER	TAMP Category  BRIDGE SUPERSTRUCTURE REPLACE	\$10,000,000	JOLIET	2 2025-2029
		REHABILITATION - BRIDGES		Structure Information Str Number AADT 0999901 19,700	Truck Pct NHS 6 Y
ILL 53	AT DES PLAINES RIVER	P.E. (PHASE II)	\$975,000	JOLIET	2 2025-2029
		REHABILITATION - BRIDGES			
ILL 53	AT DES PLAINES RIVER	CONSTRUCTION ENGINEERING	\$1,125,000	JOLIET	2 2025-2029
		REHABILITATION - BRIDGES			
ILL 53 US 52 CHICAGO ST	PATTERSON RD TO ARSENAL RD	INTERSECTION IMPROVEMENT CHANNELIZATION ADA IMPROVEMENTS	\$38,500,000	JOLIET ELWOOD WILMINGTON	5 2025-2029
		SAFETY			
ILL 53 US 52 CHICAGO ST	PATTERSON RD TO ARSENAL RD	UTILITY ADJUSTMENT	\$2,000,000	JOLIET ELWOOD WILMINGTON	5 2025-2029
		MISCELLANEOUS IMPROVEMENTS			

## District 1

## **State Highways**

Route / Street	Location	Improvements	Est. Cost	City	MYP Years
		TAMP Category			Past Current
ILL 53 CHICAGO ST	PATTERSON RD TO ARSENAL RD	CONSTRUCTION ENGINEERING	\$5,000,000	JOLIET ELWOOD WILMINGTON	5 2025-2029
		MISCELLANEOUS IMPROVEMENTS			
ILL 53	S OF ARSENAL RD TO HOFF RD	PATCHING	\$4,000,000	WILMINGTON	1 2025-2029
		MAINTENANCE - PAVEMENTS			
ILL 53	GRANT CREEK 0.6 MI S OF W HOFF RD	CULVERT REPLACEMENT	\$4,200,000		7 2025-2029
		RECONSTRUCTION - BRIDGES			
ILL 53 BALTIMORE ST	W OF ILL 102 TO KANKAKEE ST & E OF FORKED CREEK TO WILMINGTON-PEOTONE RD Miles = 0.96	DESIGNED OVERLAY	\$1,000,000	WILMINGTON	1 2024
Roadway Information		REHABILITATION - PAVEMENTS			
	P <u>ct NHS</u> 3 Y				
0.80       7,188       8.         0.16       9,438       5.					

#### District 1

## **State Highways**

Route / Street	Location	Improvements	Est. Cost	City	MYF	<b>Years</b>
	•	TAMP Category			Past	Current
ILL 53 ILL 7 BROADWAY ST	RENWICK RD TO 0.1 MI N OF CATON FARM RD	CRACK & JOINT SEALING	\$160,000	LOCKPORT CREST HILL	2	2024
		PRESERVATION - PAVEMENTS				
ILL 59 COTTAGE ST	AT DUPAGE RIVER	BRIDGE DECK OVERLAY BRIDGE JOINT REPLACE/REPAIR	\$1,281,000	SHOREWOOD	2	2024
		PRESERVATION - BRIDGES				
ILL 113 COAL CITY RD	I-55 TO ILL 53 Miles = 2.72	SMART OVERLAY	\$500,000	WILMINGTON BRAIDWOOD	2	2024
		PRESERVATION - PAVEMENTS				
ILL 126 LOCKPORT ST	AT DUPAGE RIVER	BRIDGE DECK OVERLAY BRIDGE JOINT REPLACE/REPAIR	\$699,000	PLAINFIELD	2	2024
		PRESERVATION - BRIDGES				

#### District 1

## **State Highways**

Route / Street	Location	Improvements	Est. Cost	City	MY	P Years
	•	TAMP Category			Pas	t Current
ILL 171 ARCHER AVE	BOULA AVE TO 0.1 MI SW OF I-355 (VETERANS MEMORIAL TOLLWAY) Miles = 0.83	STANDARD OVERLAY ADA IMPROVEMENTS	\$700,000		7	2025-2029
Roadway Information		REHABILITATION - PAVEMENTS				
	<u>: Pct NHS</u> 6.4 Y					
ILL 171 STATE ST	AT FIDDYMENT CREEK 0.3 MI N OF THORNTON ST	BRIDGE DECK OVERLAY BRIDGE JOINT REPLACE/REPAIR	\$550,000	LOCKPORT	2	2025-2029
		PRESERVATION - BRIDGES				
BRANDON RD CH 42	AT DES PLAINES RIVER	BRIDGE REPAIR	\$125,000	JOLIET	2	2025-2029
		MAINTENANCE - BRIDGES				
GOVERNORS HWY	AT UNIVERSITY PKWY	INTERSECTION RECONSTN	\$9,000,000	UNIVERSITY PARK	2	2025-2029
		SAFETY				
GOVERNORS HWY	AT UNIVERSITY PKWY	RR FLAGGER	\$1,500,000	UNIVERSITY PARK	2	2025-2029
		MISCELLANEOUS IMPROVEMENTS				

### District 1

## **State Highways**

Route / Street	Location	Improvements	Est. Cost	City	MYP Years
		TAMP Category			Past Current
GOVERNORS HWY	AT UNIVERSITY PKWY	LAND ACQUISITION	\$250,000	UNIVERSITY PARK	2 <b>2024</b>
		MISCELLANEOUS IMPROVEMENTS			
GOVERNORS HWY	AT UNIVERSITY PKWY	UTILITY ADJUSTMENT	\$200,000	UNIVERSITY PARK	2 2025-2029
		MISCELLANEOUS IMPROVEMENTS			
GOVERNORS HWY	AT UNIVERSITY PKWY	CONSTRUCTION ENGINEERING	\$1,350,000	UNIVERSITY PARK	2 2025-2029
		MISCELLANEOUS IMPROVEMENTS			
I 55 E FR RD I 55 W FR RD	KAVANAUGH RD TO LORENZO RD Miles = 5.69	RECONSTRUCTION	\$15,000,000		17 2025-2029
Roadway Information Miles AADT Tru 2.32	uck Pct NHS 0.0 N	RECONSTRUCTION - PAVEMENTS			
I 55 E FR RD I 55 W FR RD	ILL 129 TO LORENZO RD	UTILITY ADJUSTMENT	\$500,000		12 2025-2029
		RECONSTRUCTION - PAVEMENTS			

## District 1

## **State Highways**

Route / Street	Location	Improvements	Est. Cost	City	MY	P Years
		TAMP Category			Pas	t Current
JACKSON ST	AT DES PLAINES RIVER	BRIDGE SUPERSTRUCTURE REHAB	\$12,000,000	JOLIET	6	2025-2029
		REHABILITATION - BRIDGES	]	Structure Information Str Number AADT 0990239 1,500	Truck 12	Pct NHS N
JACKSON ST	AT DES PLAINES RIVER	CONSTRUCTION ENGINEERING	\$1,800,000	JOLIET	2	2025-2029
		REHABILITATION - BRIDGES				
NEW AVE	ILL 171 (STATE ST) TO LONG RUN CREEK Miles = 1.68	DESIGNED OVERLAY NEW SHOULDERS	\$1,075,000	LOCKPORT	3	2024
Roadway Information		REHABILITATION - PAVEMENTS	1			
	ck Pct NHS 6.0 N					
OLD CHICAGO RD	AT FORKED CREEK 0.5 MI N OF MANTENO RD	BRIDGE DECK OVERLAY BRIDGE JOINT REPLACE/REPAIR	\$550,000		2	2024
		PRESERVATION - BRIDGES	]			

### District 1

# State Highways

Route / Street	Location	Improvements	Est. Cost	City	MYP Years
		TAMP Category			Past Current
RICHARDS ST	AT HICKORY CREEK N OF I-80	BRIDGE SUPERSTRUCTURE REHAB BRIDGE WIDENING PIER REPAIR	\$14,220,000	JOLIET	19 2025-2029
		REHABILITATION - BRIDGES		Structure Information Str Number AADT 0990123 7,950	Truck Pct NHS 8 N
VARIOUS	MOVABLE BRIDGES IN JOLIET AREA	CONSTRUCTION ENGINEERING	\$1,600,000	JOLIET	1 2024
		MISCELLANEOUS IMPROVEMENTS			
VETERANS PKWY	AT I-55	BRIDGE DECK OVERLAY BRIDGE JOINT REPLACE/REPAIR	\$849,000	BOLINGBROOK	2 2025-2029
		PRESERVATION - BRIDGES			

## DISTRICT-WIDE

#### FY 2024-2029

#### PROPOSED HIGHWAY IMPROVEMENT PROGRAM

## District 1

## State Highways

Route / Street	Location	Improvements	Est. Cost	City	MYP Years
	•	TAMP Category			Past Current
VARIOUS	BUREAU OF CONSTRUCTION - VARIOUS CONSTRUCTION ENGINEERING - PLAN REVIEW	CONSTRUCTION ENGINEERING	\$500,000		1 2024
		MISCELLANEOUS IMPROVEMENTS			
VARIOUS	BUREAU OF CONSTRUCTION - VARIOUS CONSTRUCTION ENGINEERING - PLAN REVIEW	CONSTRUCTION ENGINEERING	\$500,000		1 2025-2029
		MISCELLANEOUS IMPROVEMENTS			
VARIOUS	VARIOUS PLAN PREPARATION	P.E. (PHASE II)	\$4,600,000		2 2025-2029
		MISCELLANEOUS IMPROVEMENTS			
VARIOUS	VARIOUS LOCATIONS	DRAINAGE	\$4,800,000		1 2025-2029
		MISCELLANEOUS IMPROVEMENTS			
VARIOUS	VARIOUS EXPRESSWAY LOCATIONS	IMPACT ATTENUATORS MISC TRAFFIC CONTROL	\$7,825,000		5 2025-2029
		SAFETY			

### District 1

## **State Highways**

Route / Street	Location	Improvements	Est. Cost	City	MYP Years
		TAMP Category			Past Current
VARIOUS	VARIOUS DISTRICT WIDE PAVEMENT & BRIDGE PRESERVATION	SMART OVERLAY BRIDGE DECK OVERLAY BRIDGE JOINT REPLACE/REPAIR	\$19,023,000		5 <b>2024</b>
		PRESERVATION - PAVEMENTS			
VARIOUS	VARIOUS DISTRICT WIDE PAVEMENT & BRIDGE PRESERVATION	P.E. (PHASE II)	\$10,387,000		5 2024
		PRESERVATION - PAVEMENTS			
VARIOUS	VARIOUS DISTRICT WIDE PAVEMENT & BRIDGE PRESERVATION	CONSTRUCTION ENGINEERING	\$13,500,000		5 2024
		PRESERVATION - PAVEMENTS			
VARIOUS	VARIOUS DISTRICT WIDE PAVEMENT & BRIDGE PRESERVATION	SMART OVERLAY BRIDGE DECK OVERLAY BRIDGE JOINT REPLACE/REPAIR	\$19,107,000		5 2025-2029
		PRESERVATION - PAVEMENTS			

## District 1

## **State Highways**

Route / Street	Location	Improvements	Est. Cost	City	MYP Years
		TAMP Category			Past Current
VARIOUS	VARIOUS DISTRICT WIDE PAVEMENT & BRIDGE PRESERVATION	P.E. (PHASE II)	\$10,387,000		5 2025-2029
		PRESERVATION - PAVEMENTS			
VARIOUS	VARIOUS DISTRICT WIDE PAVEMENT & BRIDGE PRESERVATION	CONSTRUCTION ENGINEERING	\$13,500,000		5 2025-2029
		PRESERVATION - PAVEMENTS			
VARIOUS	UNRESTRICTED VARIOUS DISTRICT WIDE PAVEMENT & BRIDGE PRESERVATION	SMART OVERLAY BRIDGE DECK OVERLAY BRIDGE JOINT REPLACE/REPAIR	\$161,280,000		1 2025-2029
		PRESERVATION - PAVEMENTS			
VARIOUS	UNRESTRICTED VARIOUS DISTRICT WIDE PAVEMENT & BRIDGE PRESERVATION	P.E. (PHASE II) CONSTRUCTION ENGINEERING	\$50,435,000		1 2025-2029
	TAVEMENT & BARBOL TRESERVINION	PRESERVATION - PAVEMENTS			
VARIOUS	VARIOUS CONSTRUCTION DISTRICT WIDE	STANDARD OVERLAY BRIDGE JOINT REPLACE/REPAIR BRIDGE DECK OVERLAY	\$56,663,000		1 2025-2029
		PRESERVATION - PAVEMENTS	]		

### District 1

## **State Highways**

Location	Improvements	Est. Cost	City	MYP Years
•	TAMP Category			Past Current
VARIOUS CONSTRUCTION DISTRICT WIDE	CONSTRUCTION ENGINEERING	\$34,270,000		1 2025-2029
	PRESERVATION - PAVEMENTS			
HIGHWAY SAFETY IMPROVEMENT PROGRAM PROJECTS	SAFETY IMPROVEMENTS	\$29,764,000		1 2025-2029
	SAFETY			
VARIOUS LOCATIONS	RR FLAGGER UTILITY ADJUSTMENT	\$1,148,000		2 2024
	MISCELLANEOUS IMPROVEMENTS			
VARIOUS LOCATIONS	RR FLAGGER UTILITY ADJUSTMENT	\$2,189,000		2 2025-2029
	MISCELLANEOUS IMPROVEMENTS			
VARIOUS LOCATIONS	TREE REMOVAL	\$1,000,000		1 2024
	MISCELLANEOUS IMPROVEMENTS			
VARIOUS LOCATIONS	TREE REMOVAL	\$2,063,000		1 2025-2029
	MISCELLANEOUS IMPROVEMENTS			
	VARIOUS CONSTRUCTION DISTRICT WIDE  HIGHWAY SAFETY IMPROVEMENT PROGRAM PROJECTS  VARIOUS LOCATIONS  VARIOUS LOCATIONS  VARIOUS LOCATIONS	VARIOUS LOCATIONS  TAMP Category  CONSTRUCTION ENGINEERING  PRESERVATION - PAVEMENTS  SAFETY IMPROVEMENT PROGRAM PROJECTS  RR FLAGGER UTILITY ADJUSTMENT  MISCELLANEOUS IMPROVEMENTS  VARIOUS LOCATIONS  RR FLAGGER UTILITY ADJUSTMENT  MISCELLANEOUS IMPROVEMENTS  VARIOUS LOCATIONS  TREE REMOVAL  MISCELLANEOUS IMPROVEMENTS  VARIOUS LOCATIONS  TREE REMOVAL  MISCELLANEOUS IMPROVEMENTS	VARIOUS LOCATIONS  TAMP Category  CONSTRUCTION ENGINEERING \$34,270,000  PRESERVATION - PAVEMENTS  SAFETY IMPROVEMENT PROGRAM PROJECTS  SAFETY  VARIOUS LOCATIONS  RR FLAGGER UTILITY ADJUSTMENT MISCELLANEOUS IMPROVEMENTS  VARIOUS LOCATIONS  TREE REMOVAL \$1,000,000  MISCELLANEOUS IMPROVEMENTS  VARIOUS LOCATIONS  TREE REMOVAL \$1,000,000  MISCELLANEOUS IMPROVEMENTS	VARIOUS CONSTRUCTION DISTRICT WIDE  CONSTRUCTION ENGINEERING  PRESERVATION - PAVEMENTS  HIGHWAY SAFETY IMPROVEMENT PROGRAM PROJECTS  SAFETY  VARIOUS LOCATIONS  RR FLAGGER UTILITY ADJUSTMENT  MISCELLANEOUS IMPROVEMENTS  VARIOUS LOCATIONS  RR FLAGGER UTILITY ADJUSTMENT  MISCELLANEOUS IMPROVEMENTS  VARIOUS LOCATIONS  TREE REMOVAL  \$1,000,000  MISCELLANEOUS IMPROVEMENTS  VARIOUS LOCATIONS  TREE REMOVAL  \$2,063,000

### District 1

## **State Highways**

Route / Street	Location	Improvements	Est. Cost	City	MYP Years
		TAMP Category			Past Current
VARIOUS	BUREAU OF MATERIALS - VARIOUS GEOTECHNICAL	CE QA/MATERIALS TESTING	\$1,000,000		1 <b>2024</b>
		MISCELLANEOUS IMPROVEMENTS			
VARIOUS	BUREAU OF MATERIALS - VARIOUS GEOTECHNICAL	CE QA/MATERIALS TESTING	\$500,000		1 2025-2029
		MISCELLANEOUS IMPROVEMENTS			
VARIOUS	BUREAU OF MATERIALS - VARIOUS QUALITY ASSURANCE TESTING	CONSTRUCTION ENGINEERING	\$750,000		3 2024
		MISCELLANEOUS IMPROVEMENTS			
VARIOUS	BUREAU OF MATERIALS - VARIOUS QUALITY ASSURANCE TESTING	CE QA/MATERIALS TESTING	\$2,500,000		2 2024
		MISCELLANEOUS IMPROVEMENTS			
VARIOUS	BUREAU OF MATERIALS - VARIOUS QUALITY ASSURANCE TESTING	CE QA/MATERIALS TESTING	\$2,250,000		1 2025-2029
		MISCELLANEOUS IMPROVEMENTS			
VARIOUS	BUREAU OF MATERIALS - VARIOUS MATERIAL TESTING	CE QA/MATERIALS TESTING	\$1,750,000		1 2024
		MISCELLANEOUS IMPROVEMENTS			

### District 1

## State Highways

Route / Street	Location	Improvements	Est. Cost	City	MYP Years
		TAMP Category			Past Current
VARIOUS	BUREAU OF MATERIALS - VARIOUS MATERIAL TESTING	CE QA/MATERIALS TESTING	\$2,250,000		1 2025-2029
		MISCELLANEOUS IMPROVEMENTS			
VARIOUS	BUREAU OF MATERIALS - VARIOUS MATERIALS DOCUMENTATION	CE QA/MATERIALS TESTING	\$500,000		2 2024
		MISCELLANEOUS IMPROVEMENTS			
VARIOUS	BUREAU OF CONSTRUCTION - VARIOUS CONSTRUCTION ENGINEERING- VARIOUS ADA IMPROVEMENTS	CONSTRUCTION ENGINEERING	\$800,000		1 2024
		MISCELLANEOUS IMPROVEMENTS			
VARIOUS	BUREAU OF CONSTRUCTION - VARIOUS CONSTRUCTION ENGINEERING - VARIOUS INSPECTORS	CONSTRUCTION ENGINEERING	\$800,000		1 2024
		MISCELLANEOUS IMPROVEMENTS			
VARIOUS	BUREAU OF CONSTRUCTION - VARIOUS CONSTRUCTION ENGINEERING - VARIOUS INSPECTORS	CONSTRUCTION ENGINEERING	\$500,000		1 2025-2029
		MISCELLANEOUS IMPROVEMENTS	]		

## District 1

## State Highways

Route / Street	Location	Improvements	Est. Cost	City	M,	YP Years
		TAMP Category			Pa	st Current
VARIOUS	BUREAU OF CONSTRUCTION - VARIOUS CONSTRUCTION ENGINEERING	CONSTRUCTION ENGINEERING	\$6,875,000		1	2024
		MISCELLANEOUS IMPROVEMENTS				
VARIOUS	BUREAU OF CONSTRUCTION - VARIOUS CONSTRUCTION ENGINEERING	CONSTRUCTION ENGINEERING	\$3,723,000		1	2025-2029
		MISCELLANEOUS IMPROVEMENTS				
VARIOUS	BUREAU OF CONSTRUCTION - VARIOUS CONSTRUCTION ENGINEERING - VARIOUS INSPECTOR	CONSTRUCTION ENGINEERING	\$500,000		1	2024
		MISCELLANEOUS IMPROVEMENTS				
VARIOUS	BUREAU OF CONSTRUCTION - VARIOUS CONSTRUCTION ENGINEERING - HYBRID CONTRACT	CONSTRUCTION ENGINEERING	\$1,250,000		1	2024
		MISCELLANEOUS IMPROVEMENTS				
VARIOUS	BUREAU OF CONSTRUCTION - VARIOUS CONSTRUCTION ENGINEERING - HYBRID CONTRACT	CONSTRUCTION ENGINEERING	\$750,000		1	2025-2029
		MISCELLANEOUS IMPROVEMENTS				

### District 1

## **State Highways**

Route / Street	Location	Improvements	Est. Cost	City	MYP	Years
	•	TAMP Category			Past C	Current
VARIOUS	BUREAU OF CONSTRUCTION - VARIOUS CONSTRUCTION ENGINEERING INSPECTIONS	CONSTRUCTION ENGINEERING	\$500,000		2	2024
		MISCELLANEOUS IMPROVEMENTS				
VARIOUS	BUREAU OF CONSTRUCTION - VARIOUS CONSTRUCTION ENGINEERING - BRIDGE PAINTING	CONSTRUCTION ENGINEERING	\$1,250,000		1	2024
		MISCELLANEOUS IMPROVEMENTS				
			1			
VARIOUS	BUREAU OF CONSTRUCTION - VARIOUS CONSTRUCTION ENGINEERING - BRIDGE PAINTING	CONSTRUCTION ENGINEERING	\$500,000		1 20	)25-2029
		MISCELLANEOUS IMPROVEMENTS				
VARIOUS	BUREAU OF CONSTRUCTION - VARIOUS CONSTRUCTION ENGINEERING - PCM	CONSTRUCTION ENGINEERING	\$250,000		2	2024
		MISCELLANEOUS IMPROVEMENTS				
VARIOUS	BUREAU OF MAINTENANCE - VARIOUS BRIDGE INSPECTIONS	P.E. (PHASE II)	\$400,000		2	2024
		MISCELLANEOUS IMPROVEMENTS				
			ı			
VARIOUS	BUREAU OF MAINTENANCE - VARIOUS BRIDGE INSPECTIONS	P.E. (PHASE II)	\$1,500,000		2 20	)25-2029
		MISCELLANEOUS IMPROVEMENTS				

### District 1

## **State Highways**

Route / Street	Location	Improvements	Est. Cost	City	MY	P Years
		TAMP Category			Pas	t Current
VARIOUS	VARIOUS LOCATIONS - CONTRACT MAINTENANCE	MISCELLANEOUS	\$1,000,000		2	2024
		MAINTENANCE - PAVEMENTS				
VARIOUS	VARIOUS LOCATIONS - CONTRACT MAINTENANCE	MISCELLANEOUS	\$7,100,000		2	2025-2029
		MAINTENANCE - PAVEMENTS				
VARIOUS	BUREAU OF MAINTENANCE - VARIOUS CONTRACT MAINTENANCE CE	CONSTRUCTION ENGINEERING	\$1,750,000		2	2024
		MISCELLANEOUS IMPROVEMENTS				
VARIOUS	BUREAU OF MAINTENANCE - VARIOUS CONTRACT MAINTENANCE CE	CONSTRUCTION ENGINEERING	\$4,750,000		2	2025-2029
		MISCELLANEOUS IMPROVEMENTS				
VARIOUS	BUREAU OF MAINTENANCE - VARIOUS LANDSCAPE ARCHITECTURAL SERVICES/ ROADSIDE	CONSTRUCTION ENGINEERING P.E. (PHASE I) P.E. (PHASE II)  MISCELLANEOUS IMPROVEMENTS	\$2,500,000		1	2024

### District 1

## State Highways

Route / Street	Location	Improvements	Est. Cost	City	M	YP Years
	•	TAMP Category			Pas	st Current
VARIOUS	BUREAU OF MAINTENANCE - VARIOUS LANDSCAPE ARCHITECTURAL SERVICES/ ROADSIDE	P.E. (PHASE I) P.E. (PHASE II) CONSTRUCTION ENGINEERING	\$7,500,000		1	2025-2029
		MISCELLANEOUS IMPROVEMENTS	]			
VARIOUS	BUREAU OF PROGRAMMING - VARIOUS DRAINAGE STUDIES & HYDRAULIC REPORTS - PROJECT MNGT	P.E. (PHASE I) P.E. PROJECT MANAGERS	\$327,000		4	2024
		MISCELLANEOUS IMPROVEMENTS				
VARIOUS	BUREAU OF PROGRAMMING - VARIOUS DRAINAGE	P.E. (PHASE I)	\$400,000		2	2025-2029
	STUDIES & HYDRAULIC REPORTS - PROJECT MNGT	P.E. PROJECT MANAGERS				
		MISCELLANEOUS IMPROVEMENTS				
VARIOUS	BUREAU OF PROGRAMMING - TRAFFIC COUNTS/CRASH ANALYSIS	P.E. (PHASE I)	\$1,000,000		1	2024
		MISCELLANEOUS IMPROVEMENTS				
VARIOUS	BUREAU OF PROGRAMMING - TRAFFIC COUNTS/CRASH ANALYSIS	P.E. (PHASE I)	\$2,000,000		1	2025-2029
		MISCELLANEOUS IMPROVEMENTS				

### District 1

# State Highways

Route / Street	Location	Improvements	Est. Cost	City	MY	P Years
	•	TAMP Category			Pas	t Current
VARIOUS	BUREAU OF PROGRAMMING - DATA BANK - ROADWAY INVENTORY, FUNCTIONAL CLASSIFICATION, STRUCTURES, & PAVEMENT PRESERVATION	P.E. (PHASE I)	\$1,000,000		2	2024
		MISCELLANEOUS IMPROVEMENTS				
VARIOUS	BUREAU OF PROGRAMMING - DATA BANK - ROADWAY INVENTORY, FUNCTIONAL CLASSIFICATION, STRUCTURES, & PAVEMENT PRESERVATION	P.E. (PHASE I)	\$1,000,000		2	2025-2029
		MISCELLANEOUS IMPROVEMENTS				
VARIOUS	BUREAU OF PROGRAMMING - PROJECT STUDIES/ IN-HOUSE UNIT /PROGRAM MNGT	P.E. (PHASE I) P.E. PROJECT MANAGERS	\$2,500,000		3	2024
		MISCELLANEOUS IMPROVEMENTS				
VARIOUS	BUREAU OF PROGRAMMING - PROJECT STUDIES/ IN-HOUSE UNIT /PROGRAM MNGT	P.E. (PHASE I) P.E. PROJECT MANAGERS	\$4,500,000		3	2025-2029
		MISCELLANEOUS IMPROVEMENTS				
VARIOUS	BUREAU OF PROGRAMMING - PROJECT STUDIES - CONSULTANT STUDIES UNIT/ PROGRAM MNGT	P.E. (PHASE I)	\$1,500,000		2	2024
		MISCELLANEOUS IMPROVEMENTS				
		MISCELLANEOUS IMPROVEMENTS				

### District 1

### **State Highways**

Route / Street	Location	Improvements	Est. Cost	City	MYP Years
		TAMP Category			Past Current
VARIOUS	BUREAU OF PROGRAMMING - PROJECT STUDIES - CONSULTANT STUDIES UNIT/ PROGRAM MNGT	P.E. (PHASE I)	\$2,500,000		2 2025-2029
		MISCELLANEOUS IMPROVEMENTS			
VARIOUS	BUREAU OF PROGRAMMING - PROJECT STUDIES - CONSULTANT STUDIES UNIT/ PROGRAM MNGT	P.E. (PHASE I) P.E. PROJECT MANAGERS	\$1,500,000		4 2024
		MISCELLANEOUS IMPROVEMENTS			
VARIOUS	BUREAU OF PROGRAMMING - PROJECT STUDIES - CONSULTANT STUDIES UNIT/ PROGRAM MNGT	P.E. (PHASE I) P.E. PROJECT MANAGERS	\$3,500,000		1 2025-2029
		MISCELLANEOUS IMPROVEMENTS			
VARIOUS	BUREAU OF PROGRAMMING - VARIOUS ENVIRONMENTAL STUDIES PROJECT MNGT	P.E. (PHASE I) P.E. PROJECT MANAGERS	\$1,250,000		3 2024
		MISCELLANEOUS IMPROVEMENTS			
VARIOUS	BUREAU OF PROGRAMMING - VARIOUS ENVIRONMENTAL STUDIES PROJECT MNGT	P.E. (PHASE I) P.E. PROJECT MANAGERS	\$1,500,000		3 2025-2029
		MISCELLANEOUS IMPROVEMENTS			
VARIOUS	VARIOUS LOCATIONS - USACOE PERMIT REVIEW SERVICES	MISCELLANEOUS	\$120,000		3 2024
		MISCELLANEOUS IMPROVEMENTS			

### District 1

### **State Highways**

Route / Street	Location	Improvements	Est. Cost	City	MYP Yea	ırs
		TAMP Category			Past Curr	rent
VARIOUS	VARIOUS LOCATIONS - USACOE PERMIT REVIEW SERVICES	MISCELLANEOUS	\$360,000		3 2025-2	2029
		MISCELLANEOUS IMPROVEMENTS				
VARIOUS	BUREAU OF PROGRAMMING - VARIOUS GEOMETRIC PROGRAM MNGT	P.E. (PHASE I) P.E. PROJECT MANAGERS	\$1,750,000		4 202	24
		MISCELLANEOUS IMPROVEMENTS				
VARIOUS	DUDEAU OF DOODAMAINO VARIOUS SECUETOS	D.E. (DUAGE I)	ΦΩ <b>Γ</b> ΩΩ ΩΩΩ		0 0005	
VARIOUS	BUREAU OF PROGRAMMING - VARIOUS GEOMETRIC PROGRAM MNGT	P.E. (PHASE I) P.E. PROJECT MANAGERS	\$2,500,000		2 2025-2	2029
		MISCELLANEOUS IMPROVEMENTS				
			-			
VARIOUS	BUREAU OF PROGRAMMING - PROJECT STUDIES - PROJECT MNGT	P.E. (PHASE I)	\$3,500,000		2 2025-2	2029
		MISCELLANEOUS IMPROVEMENTS				
VARIOUS	VARIOUS LOCATIONS	WETLAND MITIGATION	\$2,000,000		2 202	24
		MISCELLANEOUS IMPROVEMENTS				
VARIOUS	VARIOUS LOCATIONS	WETLAND MITIGATION	\$10,000,000		2 2025-2	2029
		MISCELLANEOUS IMPROVEMENTS				

### District 1

### **State Highways**

Route / Street	Location	Improvements	Est. Cost	City	MYP Years
	•	TAMP Category			Past Current
VARIOUS	BUREAU OF TRAFFIC - TRAFFIC STUDIES	P.E. (PHASE I)	\$400,000		2 <b>2024</b>
		MISCELLANEOUS IMPROVEMENTS			
VARIOUS	BUREAU OF TRAFFIC - TRAFFIC STUDIES	P.E. (PHASE II)	\$800,000		1 2024
		MISCELLANEOUS IMPROVEMENTS			
VARIOUS	BUREAU OF TRAFFIC - TRAFFIC STUDIES	P.E. (PHASE II)	\$800,000		1 2025-2029
		MISCELLANEOUS IMPROVEMENTS			
VARIOUS	BUREAU OF TRAFFIC - SCAT TIMING	P.E. (PHASE II)	\$1,000,000		2 2024
		MISCELLANEOUS IMPROVEMENTS			
VARIOUS	BUREAU OF TRAFFIC - SCAT TIMING	P.E. (PHASE II)	\$400,000		1 2025-2029
		MISCELLANEOUS IMPROVEMENTS			
VARIOUS	BUREAU OF TRAFFIC - TRAFFIC PROGRAM MNGT	P.E. (PHASE II)	\$3,000,000		2 2024
		MISCELLANEOUS IMPROVEMENTS			

### District 1

### **State Highways**

Route / Street	Location	Improvements	Est. Cost	City	MYP Years
		TAMP Category			Past Current
VARIOUS	BUREAU OF TRAFFIC - TRAFFIC PROGRAM MNGT	P.E. (PHASE II)	\$2,500,000		1 2025-2029
		MISCELLANEOUS IMPROVEMENTS			
VARIOUS	BUREAU OF TRAFFIC - TRAFFIC SIGNAL DESIGN	P.E. (PHASE II)	\$2,300,000		1 2024
		MISCELLANEOUS IMPROVEMENTS			
VARIOUS	BUREAU OF TRAFFIC - TRAFFIC SIGNAL DESIGN	P.E. (PHASE II)	\$700,000		1 2025-2029
		MISCELLANEOUS IMPROVEMENTS			
VARIOUS	BUREAU OF TRAFFIC - STUDIES PROGRAM MNGT	P.E. (PHASE II)	\$500,000		1 2024
		MISCELLANEOUS IMPROVEMENTS			
VARIOUS	BUREAU OF TRAFFIC - STUDIES PROGRAM MNGT	P.E. (PHASE II)	\$7,500,000		1 2025-2029
		MISCELLANEOUS IMPROVEMENTS			
VARIOUS	BUREAU OF ELECTRICAL - VARIOUS ITS	P.E. (PHASE II)	\$250,000		1 2024
		MISCELLANEOUS IMPROVEMENTS			
					_

### District 1

# State Highways

Route / Street	Location	Improvements	Est. Cost	City	M	P Years
	•	TAMP Category			Pas	st Current
VARIOUS	BUREAU OF ELECTRICAL - VARIOUS ITS	P.E. (PHASE II)	\$250,000		1	2025-2029
		MISCELLANEOUS IMPROVEMENTS				
VARIOUS	BUREAU OF TRAFFIC/ELECTRICAL - VARIOUS ITS	CONSTRUCTION ENGINEERING	\$600,000		2	2024
		MISCELLANEOUS IMPROVEMENTS				
VARIOUS	BUREAU OF ELECTRICAL - VARIOUS PUMP STATIONS	P.E. (PHASE II)	\$1,350,000		2	2024
		MISCELLANEOUS IMPROVEMENTS				
VARIOUS	BUREAU OF TRAFFIC - OPERATIONS PAVEMENT MARKING OTHER TRAFFIC CONTROL	CONSTRUCTION ENGINEERING	\$1,200,000		2	2024
		MISCELLANEOUS IMPROVEMENTS				
VARIOUS	BUREAU OF TRAFFIC - OPERATIONS PAVEMENT MARKING OTHER TRAFFIC CONTROL	CONSTRUCTION ENGINEERING	\$1,000,000		1	2025-2029
		MISCELLANEOUS IMPROVEMENTS				

### District 1

### **State Highways**

Route / Street	Location	Improvements	Est. Cost	City	MYP Years
		TAMP Category			Past Current
VARIOUS	BUREAU OF TRAFFIC - OVERHEAD SIGN STRUCTURE & HIGH MAST TOWER STRUCTURAL INSPECTIONS	P.E. (PHASE II)	\$750,000		1 2025-2029
		MISCELLANEOUS IMPROVEMENTS			
VARIOUS	BUREAU OF TRAFFIC - OVERHEAD SIGN	P.E. (PHASE II)	\$1,000,000		2 2024
	STRUCTURE & HIGH MAST TOWER STRUCTURAL INSPECTIONS	CONSTRUCTION ENGINEERING	, ,,		
		MISCELLANEOUS IMPROVEMENTS			
VARIOUS	BUREAU OF DESIGN - VARIOUS PLAN PREPARATION	P.E. (PHASE II)	\$3,500,000		4 2024
	- STRUCTURES	,	, .,,		
		MISCELLANEOUS IMPROVEMENTS			
VARIOUS	BUREAU OF DESIGN - VARIOUS PLAN PREPARATION - STRUCTURES	P.E. (PHASE II)	\$5,450,000		2 2025-2029
		MISCELLANEOUS IMPROVEMENTS			
VARIOUS	BUREAU OF DESIGN - VARIOUS PLAN PREPARATION - ROADWAYS	P.E. (PHASE II)	\$3,550,000		2 2024
		MISCELLANEOUS IMPROVEMENTS			

### District 1

### **State Highways**

Route / Street	Location	Improvements	Est. Cost	City	MYP Years
		TAMP Category			Past Current
VARIOUS	BUREAU OF DESIGN - VARIOUS PLAN PREPARATION - ROADWAYS	P.E. (PHASE II)	\$4,500,000		2 2025-2029
		MISCELLANEOUS IMPROVEMENTS			
VARIOUS	BUREAU OF DESIGN - VARIOUS ROADWAY AND STRUCTURES	P.E. (PHASE II)	\$750,000		3 2024
		MISCELLANEOUS IMPROVEMENTS			
VARIOUS	BUREAU OF DESIGN - VARIOUS PLAN PREPARATION	P.E. (PHASE II)	\$2,000,000		1 2024
		MISCELLANEOUS IMPROVEMENTS			
VARIOUS	BUREAU OF DESIGN - VARIOUS PLAN PREPARATION	P.E. (PHASE II)	\$1,000,000		1 2025-2029
		MISCELLANEOUS IMPROVEMENTS			
VARIOUS	BUREAU OF DESIGN - VARIOUS PLAN PREPARATION - ROADWAYS & VALUE ENGINEERING	P.E. (PHASE II)	\$1,000,000		2 2024
		MISCELLANEOUS IMPROVEMENTS			
VARIOUS	BUREAU OF DESIGN - VARIOUS HAZARDOUS WASTE ASSESSMENT	P.E. (PHASE II)	\$6,500,000		4 2024
		MISCELLANEOUS IMPROVEMENTS			
					_

### District 1

# State Highways

Route / Street	Location	Improvements	Est. Cost	City	MYP Y	ears/
		TAMP Category			Past C	urrent
VARIOUS	BUREAU OF DESIGN - VARIOUS HAZARDOUS WASTE ASSESSMENT	P.E. (PHASE II)	\$7,000,000		3 202	25-2029
		MISCELLANEOUS IMPROVEMENTS				
VARIOUS	BUREAU OF DESIGN - VARIOUS SUBSURFACE UTILITY ENGINEERING (SUE)	P.E. (PHASE II)	\$16,250,000		2 2	2024
		MISCELLANEOUS IMPROVEMENTS				
VARIOUS	BUREAU OF DESIGN - VARIOUS SUBSURFACE UTILITY ENGINEERING (SUE)	P.E. (PHASE II)	\$9,500,000		2 202	25-2029
		MISCELLANEOUS IMPROVEMENTS				
VARIOUS	BUREAU OF DESIGN - PROGRAM MNGT	P.E. (PHASE II)	\$4,900,000		4 :	2024
		MISCELLANEOUS IMPROVEMENTS				
VARIOUS	BUREAU OF DESIGN - PROGRAM MNGT	P.E. (PHASE II)	\$6,000,000		4 202	25-2029
		MISCELLANEOUS IMPROVEMENTS				
VARIOUS	BUREAU OF LAND ACQUISITION - VARIOUS PE ROW (LAND SURVEYING)	P.E. (ROW)	\$2,700,000		1 :	2024
		MISCELLANEOUS IMPROVEMENTS				

### District 1

### **State Highways**

Route / Street	Location	Improvements	Est. Cost	City	MYP Years
	•	TAMP Category			Past Current
VARIOUS	BUREAU OF LAND ACQUISITION - PROJECT MANAGERS CONSULTANT	P.E. PROJECT MANAGERS	\$400,000		3 2024
		MISCELLANEOUS IMPROVEMENTS			
VARIOUS	BUREAU OF LAND ACQUISITION - PROJECT MANAGERS CONSULTANT	P.E. PROJECT MANAGERS	\$400,000		2 2025-2029
		MISCELLANEOUS IMPROVEMENTS			
VARIOUS	VARIOUS PH I ENGINEERING - SURVEYS	P.E. SURVEYS (PHASE I)	\$500,000		1 2024
		MISCELLANEOUS IMPROVEMENTS			
VARIOUS	VARIOUS PH I ENGINEERING - SURVEYS	P.E. SURVEYS (PHASE I)	\$500,000		1 2025-2029
		MISCELLANEOUS IMPROVEMENTS			
VARIOUS	LOCAL ROADS CONSULTANT	P.E. PROJECT MANAGERS	\$1,750,000		2 2024
		MISCELLANEOUS IMPROVEMENTS			
VARIOUS	LOCAL ROADS CONSULTANT	P.E. PROJECT MANAGERS	\$6,526,000		2 2025-2029
		MISCELLANEOUS IMPROVEMENTS			

### District 1

### **State Highways**

Route / Street	Location	Improvements	Est. Cost	City	MYP Years
		TAMP Category			Past Current
VARIOUS	BUREAU OF PROGRAMMING - VARIOUS DRAINAGE STUDIES & HYDRAULIC REPORTS - PROJECT MNGT	P.E. (PHASE I)	\$400,000		1 2024
		MISCELLANEOUS IMPROVEMENTS			
VARIOUS	BUREAU OF PROGRAMMING - VARIOUS DRAINAGE STUDIES & HYDRAULIC REPORTS - PROJECT MNGT	P.E. (PHASE I)	\$400,000		1 2025-2029
		MISCELLANEOUS IMPROVEMENTS			
VARIOUS	BUREAU OF PROGRAMMING - ROADWAY, STREAM & NPDES/SURVEY	P.E. (PHASE I)	\$300,000		1 2024
		MISCELLANEOUS IMPROVEMENTS			
VARIOUS	BUREAU OF PROGRAMMING - ROADWAY, STREAM & NPDES/SURVEY	P.E. (PHASE I)	\$300,000		1 2025-2029
		MISCELLANEOUS IMPROVEMENTS			
VARIOUS	DISTRICT MISCELLANEOUS	MISCELLANEOUS PROJECTS	\$1,000,000		2 2024
		MISCELLANEOUS IMPROVEMENTS			
VARIOUS	DISTRICT MISCELLANEOUS	MISCELLANEOUS PROJECTS	\$4,000,000		2 2025-2029
		MISCELLANEOUS IMPROVEMENTS			

### District 1

# State Highways

Route / Street	Location	Improvements	Est. Cost	City	MY	P Years
		TAMP Category			Past	Current
VARIOUS	BUREAU OF DESIGN - WASTE ASSESSMENT	P.E. (PHASE II)	\$1,000,000		1	2024
		MISCELLANEOUS IMPROVEMENTS				
VARIOUS	BUREAU OF DESIGN - WASTE ASSESSMENT	P.E. (PHASE II)	\$5,000,000		1	2025-2029
		MISCELLANEOUS IMPROVEMENTS				

### **DISTRICT 1**

FY 2024-2027

**PROPOSED LOCAL PROJECTS** 

# Local Highways

Route / Street	Location	Improvements	Est. Cost	City	MYP Year
		TAMP Category			Past Curre
US 30 LINCOLN HWY	RIDGELAND AVE TO CENTRAL AVE	LIGHTING	\$906,000	MATTESON	11 2024
		MISCELLANEOUS IMPROVEMENTS			
US 34 OGDEN AVE	EBERLY AVE TO CUSTER AVE	P.E. (PHASE II)	\$941,000	BROOKFIELD LYONS	1 2025-20
		REHABILITATION - PAVEMENTS			
US 41	AT LAKE AVE	TRAF SIGNAL MODERNIZATION INTERSECTION IMPROVEMENT	\$1,228,000	WILMETTE	4 2024
		MISCELLANEOUS IMPROVEMENTS			
US 41	AT LAKE AVE	CONSTRUCTION ENGINEERING	\$157,000	WILMETTE	4 2024
		MISCELLANEOUS IMPROVEMENTS			
US 41 JEFFREY DR MARQUETTE DR SOUTH SHORE DR	JEFFREY DR: MARQUETTE DR TO 67TH ST; MARQUETTE DR: S COMMODORE WHALEN DR TO 67TH ST; S SHORE DR: 67TH ST TO 68TH ST	P.E. (PHASE II)	\$8,000,000	CHICAGO	2 <b>2024</b>
		MISCELLANEOUS IMPROVEMENTS			

### District 1

# **Local Highways**

Route / Street	Location	Improvements	Est. Cost	City	MYP Years
		TAMP Category			Past Current
US 41 JEFFREY DR MARQUETTE DR SOUTH SHORE DR	JEFFREY DR: MARQUETTE DR TO 67TH ST; MARQUETTE DR: S COMMODORE WHALEN DR TO 67TH ST; S SHORE DR: 67TH ST TO 68TH ST	MISCELLANEOUS	\$52,000,000	CHICAGO	4 2025-2029
		MISCELLANEOUS IMPROVEMENTS			
US 41 JEFFREY DR MARQUETTE DR SOUTH SHORE DR	JEFFREY DR: MARQUETTE DR TO 67TH ST; MARQUETTE DR: S COMMODORE WHALEN DR TO 67TH ST; S SHORE DR: 67TH ST TO 68TH ST	CONSTRUCTION ENGINEERING	\$8,000,000	CHICAGO	4 2025-2029
		MISCELLANEOUS IMPROVEMENTS			
ILL 19 IRVING PARK RD	SCHAUMBURG RD TO ILL 59	WIDENING EXISTING PAVEMENT	\$5,304,000	STREAMWOOD	2 2024
		MISCELLANEOUS IMPROVEMENTS			
ILL 19 IRVING PARK RD	SCHAUMBURG RD TO ILL 59	CONSTRUCTION ENGINEERING	\$358,000	STREAMWOOD	2 <b>2024</b>
		MISCELLANEOUS IMPROVEMENTS			
ILL 43 HARLEM AVE	AT 91ST ST	INTERSECTION IMPROVEMENT	\$1,429,000	BRIDGEVIEW	14 2025-2029
		SAFETY			

### District 1

# **Local Highways**

Location	Improvements	Est. Cost	City		P Years
		***			Current
AT 91ST ST	CONSTRUCTION ENGINEERING	\$169,000	BRIDGEVIEW	5	2025-2029
	SAFETY				
AT SANITARY & SHIP CANAL	BRIDGE REPLACEMENT	\$18,800,000	CHICAGO	1	2024
	RECONSTRUCTION - BRIDGES				
WOLF RD TO MANNHEIM RD	P.E. (PHASE II)	\$1,500,000	HILLSIDE	1	2024
	RECONSTRUCTION - PAVEMENTS				
WOLF RD TO MANNHEIM RD	LAND ACQUISITION	\$500,000	HILLSIDE	1	2024
	RECONSTRUCTION - PAVEMENTS				
AT SILVER CREEK S OF ILL 64	BRIDGE REPLACEMENT	\$1,750,000	MELROSE PARK	7	2024
	RECONSTRUCTION - BRIDGES				
AT SILVER CREEK S OF ILL 64	CONSTRUCTION ENGINEERING	\$140,000	MELROSE PARK	7	2024
	RECONSTRUCTION - BRIDGES				
	AT SANITARY & SHIP CANAL  WOLF RD TO MANNHEIM RD  WOLF RD TO MANNHEIM RD  AT SILVER CREEK S OF ILL 64	AT 91ST ST  CONSTRUCTION ENGINEERING  SAFETY  AT SANITARY & SHIP CANAL  BRIDGE REPLACEMENT  RECONSTRUCTION - BRIDGES  WOLF RD TO MANNHEIM RD  P.E. (PHASE II)  RECONSTRUCTION - PAVEMENTS  WOLF RD TO MANNHEIM RD  LAND ACQUISITION  RECONSTRUCTION - PAVEMENTS  AT SILVER CREEK S OF ILL 64  BRIDGE REPLACEMENT  RECONSTRUCTION - BRIDGES  AT SILVER CREEK S OF ILL 64  CONSTRUCTION - BRIDGES	AT 91ST ST  CONSTRUCTION ENGINEERING \$169,000  SAFETY  AT SANITARY & SHIP CANAL  BRIDGE REPLACEMENT  RECONSTRUCTION - BRIDGES  WOLF RD TO MANNHEIM RD  P.E. (PHASE II)  RECONSTRUCTION - PAVEMENTS  WOLF RD TO MANNHEIM RD  LAND ACQUISITION  RECONSTRUCTION - PAVEMENTS  AT SILVER CREEK S OF ILL 64  BRIDGE REPLACEMENT  \$1,750,000  RECONSTRUCTION - BRIDGES  AT SILVER CREEK S OF ILL 64  CONSTRUCTION - BRIDGES  AT SILVER CREEK S OF ILL 64  CONSTRUCTION - BRIDGES	AT 91ST ST  CONSTRUCTION ENGINEERING SAFETY  AT SANITARY & SHIP CANAL BRIDGE REPLACEMENT RECONSTRUCTION - BRIDGES  WOLF RD TO MANNHEIM RD P.E. (PHASE II) RECONSTRUCTION - PAVEMENTS  WOLF RD TO MANNHEIM RD LAND ACQUISITION RECONSTRUCTION - PAVEMENTS  AT SILVER CREEK S OF ILL 64 BRIDGE REPLACEMENT \$1,750,000 MELROSE PARK  RECONSTRUCTION - BRIDGES	TAMP Category

# Local Highways

Route / Street	Location	Improvements	Est. Cost	City	MYP Years
		TAMP Category			Past Current
19TH AVE	OAK ST TO MADISON ST Miles = 0.45	RECONSTRUCTION	\$2,714,000	MAYWOOD	2 2025-2029
		RECONSTRUCTION - PAVEMENTS			
19TH AVE	OAK ST TO MADISON ST	CONSTRUCTION ENGINEERING	\$262,000	MAYWOOD	2 2025-2029
		RECONSTRUCTION - PAVEMENTS			
21ST ST	AT ADDISON CREEK W OF 19TH AVE	P.E. (PHASE II)	\$145,000	BROADVIEW	1 2025-2029
	ILLINOIS SPECIAL BRIDGE PROGRAM LOCAL PROJEC	CT; CONTINGENT UPON LOCAL AGENCY PROVIDING M	IATCHING FUNDS.		
		RECONSTRUCTION - BRIDGES			
21ST ST	AT ADDISON CREEK W OF 19TH AVE	BRIDGE REPLACEMENT	\$2,207,000	BROADVIEW	3 2025-2029
	ILLINOIS SPECIAL BRIDGE PROGRAM LOCAL PROJEC	CT; CONTINGENT UPON LOCAL AGENCY PROVIDING M	ATCHING FUNDS.		
		RECONSTRUCTION - BRIDGES			
21ST ST	AT ADDISON CREEK W OF 19TH AVE	CONSTRUCTION ENGINEERING	\$184,000	BROADVIEW	3 2025-2029
	ILLINOIS SPECIAL BRIDGE PROGRAM LOCAL PROJEC	CT; CONTINGENT UPON LOCAL AGENCY PROVIDING M	ATCHING FUNDS.		
		RECONSTRUCTION - BRIDGES			

# Local Highways

Location	Improvements	Est. Cost	City	MY	P Years
	TAMP Category			Pas	t Current
LAWRENCE AVE TO WAVELAND AVE Miles = 1.52	STANDARD OVERLAY	\$940,000	SCHILLER PARK	5	2025-2029
	REHABILITATION - PAVEMENTS				
LAWRENCE AVE TO WAVELAND AVE	CONSTRUCTION ENGINEERING	\$88,000	SCHILLER PARK	5	2025-2029
	REHABILITATION - PAVEMENTS				
159TH ST TO 171ST ST Miles = 1.52	DESIGNED OVERLAY	\$980,000	TINLEY PARK	12	2024
	REHABILITATION - PAVEMENTS				
159TH ST TO 171ST ST	CONSTRUCTION ENGINEERING	\$67,000	TINLEY PARK	9	2024
	REHABILITATION - PAVEMENTS				
AT CALUMET RIVER 0.1 M E OF S CHICAGO AVE	BRIDGE REPLACEMENT	\$36,000,000	CHICAGO	3	2024
	RECONSTRUCTION - BRIDGES				
AT CALUMET RIVER 0.4 MI E OF COMMERCIAL AVE	BRIDGE SUPERSTRUCTURE REPLACE	\$45,120,000	CHICAGO	3	2025-2029
	REHABILITATION - BRIDGES				
	LAWRENCE AVE TO WAVELAND AVE  Miles = 1.52  LAWRENCE AVE TO WAVELAND AVE  159TH ST TO 171ST ST  Miles = 1.52  AT CALUMET RIVER 0.1 M E OF S CHICAGO AVE	LAWRENCE AVE TO WAVELAND AVE  Miles = 1.52  REHABILITATION - PAVEMENTS  LAWRENCE AVE TO WAVELAND AVE  CONSTRUCTION ENGINEERING  REHABILITATION - PAVEMENTS  159TH ST TO 171ST ST  Miles = 1.52  DESIGNED OVERLAY  REHABILITATION - PAVEMENTS  159TH ST TO 171ST ST  CONSTRUCTION ENGINEERING  REHABILITATION - PAVEMENTS  159TH ST TO 171ST ST  CONSTRUCTION ENGINEERING  REHABILITATION - PAVEMENTS  AT CALUMET RIVER 0.1 M E OF S CHICAGO AVE  BRIDGE REPLACEMENT  RECONSTRUCTION - BRIDGES  AT CALUMET RIVER 0.4 MI E OF COMMERCIAL AVE  BRIDGE SUPERSTRUCTURE REPLACE	LAWRENCE AVE TO WAVELAND AVE  BEHABILITATION - PAVEMENTS  LAWRENCE AVE TO WAVELAND AVE  CONSTRUCTION ENGINEERING  REHABILITATION - PAVEMENTS  159TH ST TO 171ST ST  DESIGNED OVERLAY  \$980,000  REHABILITATION - PAVEMENTS  159TH ST TO 171ST ST  CONSTRUCTION ENGINEERING  REHABILITATION - PAVEMENTS  159TH ST TO 171ST ST  CONSTRUCTION ENGINEERING  REHABILITATION - PAVEMENTS  AT CALUMET RIVER 0.1 M E OF S CHICAGO AVE  BRIDGE REPLACEMENT  \$36,000,000  RECONSTRUCTION - BRIDGES  AT CALUMET RIVER 0.4 MI E OF COMMERCIAL AVE  BRIDGE SUPERSTRUCTURE REPLACE  \$45,120,000	LAWRENCE AVE TO WAVELAND AVE  STANDARD OVERLAY  SP40,000 SCHILLER PARK  REHABILITATION - PAVEMENTS  LAWRENCE AVE TO WAVELAND AVE  CONSTRUCTION ENGINEERING  REHABILITATION - PAVEMENTS  159TH ST TO 171ST ST  DESIGNED OVERLAY  REHABILITATION - PAVEMENTS  TINLEY PARK  REHABILITATION - PAVEMENTS  159TH ST TO 171ST ST  CONSTRUCTION ENGINEERING  REHABILITATION - PAVEMENTS  159TH ST TO 171ST ST  CONSTRUCTION ENGINEERING  REHABILITATION - PAVEMENTS  AT CALUMET RIVER 0.1 M E OF S CHICAGO AVE  BRIDGE REPLACEMENT  S36,000,000 CHICAGO  RECONSTRUCTION - BRIDGES  AT CALUMET RIVER 0.4 MI E OF COMMERCIAL AVE  BRIDGE SUPERSTRUCTURE REPLACE  \$45,120,000 CHICAGO	LAWRENCE AVE TO WAVELAND AVE  STANDARD OVERLAY  SP40,000  SCHILLER PARK  SREHABILITATION - PAVEMENTS  LAWRENCE AVE TO WAVELAND AVE  CONSTRUCTION ENGINEERING  REHABILITATION - PAVEMENTS  159TH ST TO 171ST ST  DESIGNED OVERLAY  SP80,000  TINLEY PARK  12  REHABILITATION - PAVEMENTS  159TH ST TO 171ST ST  CONSTRUCTION ENGINEERING  REHABILITATION - PAVEMENTS  159TH ST TO 171ST ST  CONSTRUCTION ENGINEERING  REHABILITATION - PAVEMENTS  AT CALUMET RIVER 0.1 M E OF S CHICAGO AVE  BRIDGE REPLACEMENT  SR6,000,000  CHICAGO  3  AT CALUMET RIVER 0.4 MI E OF COMMERCIAL AVE  BRIDGE SUPERSTRUCTURE REPLACE  \$45,120,000  CHICAGO  3

# Local Highways

Route / Street	Location	Improvements	Est. Cost	City	MYI	P Years
		TAMP Category		•	Past	Current
106TH ST	AT CALUMET RIVER 0.5 MI E OF MUSKEGON AVE	BRIDGE SUPERSTRUCTURE REPLACE	\$57,600,000	CHICAGO	2	2025-2029
		REHABILITATION - BRIDGES				
124TH ST	ASHLAND AVE TO HALSTED ST	LIGHTING	\$240,000	CALUMET PARK	9	2024
		MISCELLANEOUS IMPROVEMENTS				
124TH ST	ASHLAND AVE TO HALSTED ST	CONSTRUCTION ENGINEERING	\$12,000	CALUMET PARK	9	2024
		MISCELLANEOUS IMPROVEMENTS				
131ST ST	PULASKI RD TO KEDZIE AVE Miles = 0.99	RECONSTRUCTION	\$4,656,000	ALSIP	8	2024
		RECONSTRUCTION - PAVEMENTS				
131ST ST	PULASKI RD TO KEDZIE AVE	CONSTRUCTION ENGINEERING	\$240,000	ALSIP	8	2024
		RECONSTRUCTION - PAVEMENTS				
135TH ST	CENTRAL AVE TO KOSTNER AVE / CAL SAG RD	BIKEWAY	\$1,175,000	CRESTWOOD	7	2024
		MISCELLANEOUS IMPROVEMENTS				

# **Local Highways**

Route / Street	Location	Improvements	Est. Cost	City	MY	P Years
	•	TAMP Category			Pas	t Current
135TH ST	CENTRAL AVE TO KOSTNER AVE / CAL SAG RD	CONSTRUCTION ENGINEERING	\$132,000	CRESTWOOD	7	2024
		MISCELLANEOUS IMPROVEMENTS				
143RD ST	WILL-COOK RD TO WOLF RD Miles = 1.00	ADDITIONAL LANES	\$3,000,000	ORLAND PARK	12	2024
		INITIAL CONSTRUCTION - PAVEMENTS				
143RD ST	WILL-COOK RD TO WOLF RD Miles = 0.01	STANDARD OVERLAY	\$1,265,000	ORLAND PARK	4	2024
		REHABILITATION - PAVEMENTS				
143RD ST	WILL-COOK RD TO WOLF RD	CONSTRUCTION ENGINEERING	\$462,000	ORLAND PARK	12	2024
		INITIAL CONSTRUCTION - PAVEMENTS				
167TH ST MULTI USE PATH	STEEPLECHASE PKWY TO 104TH AVE	BIKEWAY	\$2,500,000	ORLAND PARK	2	2025-2029
		MISCELLANEOUS IMPROVEMENTS				
167TH ST MULTI USE PATH	STEEPLECHASE PKWY TO 104TH AVE	CONSTRUCTION ENGINEERING	\$200,000	ORLAND PARK	2	2025-2029
		MISCELLANEOUS IMPROVEMENTS				

# Local Highways

Route / Street	Location	Improvements	Est. Cost	City		P Years
		TAMP Category			Pas	st Current
187TH ST	AT CHICAGO HEIGHTS-GLENWOOD RD	INTERSECTION IMPROVEMENT	\$4,000,000	GLENWOOD	12	2024
		SAFETY				
187TH ST	AT CHICAGO HEIGHTS-GLENWOOD RD	CONSTRUCTION ENGINEERING	\$240,000	GLENWOOD	12	2024
		SAFETY				
ALGONQUIN RD	AT NEW WILKE RD	INTERSECTION IMPROVEMENT	\$3,800,000	ROLLING MEADOWS ARLINGTON HEIGHTS	2	2024
		SAFETY				
ALGONQUIN RD	AT NEW WILKE RD	CONSTRUCTION ENGINEERING	\$273,000	ROLLING MEADOWS ARLINGTON HEIGHTS	2	2024
		SAFETY				
AUSTIN BLVD	CERMAK RD TO 29TH ST Miles = 0.80	STANDARD OVERLAY	\$1,651,000	CICERO	7	2025-2029
		REHABILITATION - PAVEMENTS				
AUSTIN BLVD	CERMAK RD TO 29TH ST	CONSTRUCTION ENGINEERING	\$149,000	CICERO	7	2025-2029
		REHABILITATION - PAVEMENTS				

### District 1

# **Local Highways**

Location	Improvements	Est. Cost	City	M	YP Years
•	TAMP Category			Pa	st Current
ROOSEVELT RD TO CANTERBURY ST Miles = 0.50	RECONSTRUCTION	\$2,840,000	WESTCHESTER	6	2024
	RECONSTRUCTION - PAVEMENTS				
ROOSEVELT RD TO CANTERBURY ST	CONSTRUCTION ENGINEERING	\$127,000	WESTCHESTER	1	2024
	RECONSTRUCTION - PAVEMENTS				
PRAIRIE STONE PKWY TO BEACON POINTE DR	BIKEWAY	\$2,167,000	HOFFMAN ESTATES	1	2024
	MISCELLANEOUS IMPROVEMENTS				
PRAIRIE STONE PKWY TO BEACON POINTE DR	CONSTRUCTION ENGINEERING	\$248,000	HOFFMAN ESTATES	1	2024
	MISCELLANEOUS IMPROVEMENTS				
NCL OF LAGRANGE TO 47TH ST Miles = 1.01	STANDARD OVERLAY	\$1,389,000	LA GRANGE LA GRANGE PARK	2	2025-2029
	REHABILITATION - PAVEMENTS				
NCL OF LAGRANGE TO 47TH ST	CONSTRUCTION ENGINEERING	\$117,000	LA GRANGE LA GRANGE PARK	2	2025-2029
	REHABILITATION - PAVEMENTS				
	ROOSEVELT RD TO CANTERBURY ST Miles = 0.50  ROOSEVELT RD TO CANTERBURY ST  PRAIRIE STONE PKWY TO BEACON POINTE DR  PRAIRIE STONE PKWY TO BEACON POINTE DR  NCL OF LAGRANGE TO 47TH ST Miles = 1.01	ROOSEVELT RD TO CANTERBURY ST  RECONSTRUCTION  RECONSTRUCTION - PAVEMENTS  ROOSEVELT RD TO CANTERBURY ST  CONSTRUCTION ENGINEERING  RECONSTRUCTION - PAVEMENTS  PRAIRIE STONE PKWY TO BEACON POINTE DR  BIKEWAY  MISCELLANEOUS IMPROVEMENTS  PRAIRIE STONE PKWY TO BEACON POINTE DR  CONSTRUCTION ENGINEERING  MISCELLANEOUS IMPROVEMENTS  NCL OF LAGRANGE TO 47TH ST  MIlles = 1.01  REHABILITATION - PAVEMENTS  NCL OF LAGRANGE TO 47TH ST  CONSTRUCTION ENGINEERING  CONSTRUCTION ENGINEERING  CONSTRUCTION ENGINEERING  CONSTRUCTION ENGINEERING	ROOSEVELT RD TO CANTERBURY ST RECONSTRUCTION RECONSTRUCTION \$2,840,000  RECONSTRUCTION - PAVEMENTS  ROOSEVELT RD TO CANTERBURY ST CONSTRUCTION ENGINEERING RECONSTRUCTION - PAVEMENTS  PRAIRIE STONE PKWY TO BEACON POINTE DR BIKEWAY S2,167,000  MISCELLANEOUS IMPROVEMENTS  PRAIRIE STONE PKWY TO BEACON POINTE DR CONSTRUCTION ENGINEERING S248,000  MISCELLANEOUS IMPROVEMENTS  NCL OF LAGRANGE TO 47TH ST Miles = 1.01  REHABILITATION - PAVEMENTS  NCL OF LAGRANGE TO 47TH ST CONSTRUCTION ENGINEERING \$1,389,000  REHABILITATION - PAVEMENTS	ROOSEVELT RD TO CANTERBURY ST  RECONSTRUCTION \$2,840,000 WESTCHESTER  RECONSTRUCTION - PAVEMENTS  PRAIRIE STONE PKWY TO BEACON POINTE DR  BIKEWAY  PRAIRIE STONE PKWY TO BEACON POINTE DR  CONSTRUCTION ENGINEERING  MISCELLANEOUS IMPROVEMENTS  PRAIRIE STONE PKWY TO BEACON POINTE DR  CONSTRUCTION ENGINEERING  MISCELLANEOUS IMPROVEMENTS  NCL OF LAGRANGE TO 47TH ST  STANDARD OVERLAY  REHABILITATION - PAVEMENTS  NCL OF LAGRANGE TO 47TH ST  CONSTRUCTION ENGINEERING  S1,389,000 LA GRANGE LA GRANGE PARK  REHABILITATION - PAVEMENTS  NCL OF LAGRANGE TO 47TH ST  CONSTRUCTION ENGINEERING  \$117,000 LA GRANGE LA GRANGE PARK	ROOSEVELT RD TO CANTERBURY ST RECONSTRUCTION \$2,840,000 WESTCHESTER 6  RECONSTRUCTION - PAVEMENTS  ROOSEVELT RD TO CANTERBURY ST CONSTRUCTION ENGINEERING \$127,000 WESTCHESTER 1  RECONSTRUCTION - PAVEMENTS  PRAIRIE STONE PKWY TO BEACON POINTE DR BIKEWAY \$2,167,000 HOFFMAN ESTATES 1  MISCELLANEOUS IMPROVEMENTS  PRAIRIE STONE PKWY TO BEACON POINTE DR CONSTRUCTION ENGINEERING \$248,000 HOFFMAN ESTATES 1  MISCELLANEOUS IMPROVEMENTS  NCL OF LAGRANGE TO 47TH ST STANDARD OVERLAY \$1,389,000 LA GRANGE PARK 2  NCL OF LAGRANGE TO 47TH ST REHABILITATION - PAVEMENTS  NCL OF LAGRANGE TO 47TH ST CONSTRUCTION ENGINEERING \$117,000 LA GRANGE PARK 2  LA GRANGE PARK 2

### District 1

# **Local Highways**

Route / Street	Location	Improvements	Est. Cost	City	MYP Ye	ears
		TAMP Category			Past Cu	urrent
BURNHAM AVE	SIBLEY BLVD TO E 154TH ST	LIGHTING	\$546,000	CALUMET CITY BURNHAM	11 2025	5-2029
		MISCELLANEOUS IMPROVEMENTS	]			
BURNHAM AVE	SIBLEY BLVD TO E 154TH ST	CONSTRUCTION ENGINEERING	\$38,000	CALUMET CITY BURNHAM	11 2025	5-2029
		MISCELLANEOUS IMPROVEMENTS	]			
CALIFORNIA AVE	AT SANITARY & SHIP CANAL N OF I-55 (STEVENSON EXPWY)	BRIDGE REHABILITATION	\$9,292,000	CHICAGO	1 2025	5-2029
	ILLINOIS SPECIAL BRIDGE PROGRAM LOCAL PROJECT; C	ONTINGENT UPON LOCAL AGENCY PROVIDING M	ATCHING FUNDS.			
		REHABILITATION - BRIDGES				
CALIFORNIA AVE	AT SANITARY & SHIP CANAL N OF I-55 (STEVENSON EXPWY)	CONSTRUCTION ENGINEERING	\$117,000	CHICAGO	1 2025	5-2029
	ILLINOIS SPECIAL BRIDGE PROGRAM LOCAL PROJECT; C	ONTINGENT UPON LOCAL AGENCY PROVIDING M	NATCHING FUNDS.			
		REHABILITATION - BRIDGES	]			
CENTRAL AVE	US 30 (LINCOLN HWY) TO CN RR Miles = 1.00	RECONSTRUCTION	\$2,300,000	MATTESON	12 <b>2</b>	2024
		RECONSTRUCTION - PAVEMENTS				

# **Local Highways**

Route / Street	Location	Improvements	Est. Cost	City	MYP	Years
		TAMP Category			Past	Current
CORNELL DR STONY ISLAND AVE MARQUETTE DR	CORNELL DR & STONY ISLAND AVE: 64TH ST TO 68TH ST; MARQUETTE DR: STONY ISLAND AVE TO RICHARDS DR Miles = 0.94	RECONSTRUCTION	\$20,000,000	CHICAGO	3	2024
		RECONSTRUCTION - PAVEMENTS				
CORNELL DR STONY ISLAND AVE MARQUETTE DR	CORNELL DR & STONY ISLAND AVE: 64TH ST TO 68TH ST; MARQUETTE DR: STONY ISLAND AVE TO RICHARDS DR	CONSTRUCTION ENGINEERING	\$2,000,000	CHICAGO	3	2024
		RECONSTRUCTION - PAVEMENTS				
DIVISION ST	VERMONT ST TO BROADWAY ST Miles = 0.34	STANDARD OVERLAY	\$636,000	BLUE ISLAND	6 2	2025-2029
		REHABILITATION - PAVEMENTS				
DIVISION ST	VERMONT ST TO BROADWAY ST	CONSTRUCTION ENGINEERING	\$76,000	BLUE ISLAND	6 2	2025-2029
		REHABILITATION - PAVEMENTS				
DOLTON AVE STATE ST	I-94 (BISHOP FORD EXPWY) TO BURNHAM AVE Miles = 2.13	STANDARD OVERLAY	\$1,500,000	CALUMET CITY	5 2	2025-2029
		REHABILITATION - PAVEMENTS				
			-			

### District 1

# **Local Highways**

Route / Street	Location	Improvements	Est. Cost	City	MY	P Years
		TAMP Category			Pas	t Current
DUBOIS BLVD BURLINGTON AVE	DUBOIS BLVD: BURLINGTON AVE TO OGDEN AVE; BURLINGTON AVE: DUBOIS BLVD TO SALT CREEK	CURB AND GUTTER	\$4,914,000	BROOKFIELD	1	2024
		MISCELLANEOUS IMPROVEMENTS	]			
			-			
DUBOIS BLVD BURLINGTON AVE	DUBOIS BLVD: BURLINGTON AVE TO OGDEN AVE; BURLINGTON AVE: DUBOIS BLVD TO SALT CREEK	CONSTRUCTION ENGINEERING	\$250,000	BROOKFIELD	1	2024
		MISCELLANEOUS IMPROVEMENTS	1			
			1			
E LAKE AVE	AT N BRANCH CHICAGO RIVER 0.1 MI E OF WAGNER RD	BRIDGE REPLACEMENT	\$4,300,000	WILMETTE GLENVIEW	5	2025-2029
	ILLINOIS SPECIAL BRIDGE PROGRAM LOCAL PROJECT; CO	ONTINGENT UPON LOCAL AGENCY PROVIDING M	NATCHING FUNDS.			
		RECONSTRUCTION - BRIDGES	]			
			1			
E LAKE AVE	AT N BRANCH CHICAGO RIVER 0.1 MI E OF WAGNER RD	CONSTRUCTION ENGINEERING	\$336,000	WILMETTE GLENVIEW	5	2025-2029
	ILLINOIS SPECIAL BRIDGE PROGRAM LOCAL PROJECT; CO	ONTINGENT UPON LOCAL AGENCY PROVIDING M	NATCHING FUNDS.			
		RECONSTRUCTION - BRIDGES	1			
			-			
E SAUK TRAIL COTTAGE GROVE AVE	E SAUK TRAIL: STATE ST TO COTTAGE GROVE AVE; COTTAGE GROVE AVE: E SAUK TRAIL TO STEGER RD	STANDARD OVERLAY	\$1,668,000	STEGER SOUTH CHICAGO HTS SAUK VILLAGE	1	2025-2029
	Miles = 2.27	REHABILITATION - PAVEMENTS	1			
		INCHABILITATION - PAVEMENTS	J			

### District 1

# **Local Highways**

Route / Street	Location	Improvements	Est. Cost	City	MYP Years
		TAMP Category			Past Current
E SAUK TRAIL COTTAGE GROVE AVE	E SAUK TRAIL: STATE ST TO COTTAGE GROVE AVE; COTTAGE GROVE AVE: E SAUK TRAIL TO STEGER RD	CONSTRUCTION ENGINEERING	\$133,000	STEGER SOUTH CHICAGO HTS SAUK VILLAGE	1 2025-2029
		REHABILITATION - PAVEMENTS			
ENGLEWOOD MULTI-USE TRAIL	HOYNE AVE TO LOWE AVE	BIKEWAY	\$20,000,000	CHICAGO	1 2025-2029
		MISCELLANEOUS IMPROVEMENTS			
EWING AVE	AT CALUMET RIVER 0.1 MI S OF LAKE SHORE DR	BRIDGE REPLACEMENT	\$51,920,000	CHICAGO	3 2024
		RECONSTRUCTION - BRIDGES			
GRAND AVE	PULASKI RD TO CALIFORNIA AVE Miles = 1.74	RECONSTRUCTION	\$10,560,000	CHICAGO	2 2025-2029
		RECONSTRUCTION - PAVEMENTS			
GRAND AVE	AT N BRANCH CHICAGO RIVER E OF N KINGSBURY ST	BRIDGE REHABILITATION	\$35,200,000	CHICAGO	3 2025-2029
		REHABILITATION - BRIDGES			

### District 1

# **Local Highways**

Route / Street	Location	Improvements	Est. Cost	City	MY	P Years
		TAMP Category			Pas	st Current
GREEN BAY RD	ISABELL ST TO MCCORMICK BLVD Miles = 0.75	STANDARD OVERLAY	\$4,087,000	EVANSTON WILMETTE	2	2024
		REHABILITATION - PAVEMENTS				
GREEN BAY RD	ISABELL ST TO MCCORMICK BLVD	CONSTRUCTION ENGINEERING	\$343,000	EVANSTON WILMETTE	2	2024
		REHABILITATION - PAVEMENTS				
JOE ORR RD	BURNHAM AVE TO INDIANA STATE LINE Miles = 0.26	NEW CONSTRUCTION	\$2,042,000	LYNWOOD	21	2024
		INITIAL CONSTRUCTION - PAVEMENTS				
JOLIET RD	WOLF RD TO EAST AVE	P.E. (PHASE II)	\$182,000	COUNTRYSIDE HODGKINS	1	2024
		MISCELLANEOUS IMPROVEMENTS				
JOLIET RD	WOLF RD TO EAST AVE	BIKEWAY	\$571,000	COUNTRYSIDE HODGKINS	1	2025-2029
		MISCELLANEOUS IMPROVEMENTS				
KEMMAN AVE SHAWMUT AVE	CHAMMIT AVE, HID DD TO EACT AVE	STANDARD OVERLAY	\$588,000	LA GRANGE BROOKFIELD	2	2024
		REHABILITATION - PAVEMENTS				

### District 1

# **Local Highways**

Route / Street	Location	Improvements	Est. Cost	City	M)	YP Years
		TAMP Category			Pas	st Current
KEMMAN AVE SHAWMUT AVE	KEMMAN AVE: BREWSTER AVE TO SHAWMUT AVE; SHAWMUT AVE: IHB RR TO EAST AVE	CONSTRUCTION ENGINEERING	\$44,000	LA GRANGE BROOKFIELD	2	2024
		REHABILITATION - PAVEMENTS				
LAKE ST	AT BROADWAY AVE (N 19TH AVE)	TRAF SIGNAL REPLACEMENT	\$140,000	MELROSE PARK NORTHLAKE	9	2024
		MISCELLANEOUS IMPROVEMENTS				
	'					
LAKE ST	AT BROADWAY AVE (N 19TH AVE)	CONSTRUCTION ENGINEERING	\$13,000	MELROSE PARK NORTHLAKE	9	2024
		MISCELLANEOUS IMPROVEMENTS				
	'					
LASALLE ST	AT MAIN BRANCH CHICAGO RIVER N OF WACKER DR	BRIDGE REPLACEMENT	\$44,000,000	CHICAGO	3	2024
		RECONSTRUCTION - BRIDGES				
	· ·					
MAIN ST WALKER RD EXT	MAIN ST: W OF WALKER RD TO E OF BOYER ST; WALKER RD EXT: N OF ICRR TO S OF MAIN ST	P.E. (PHASE II)	\$228,000	LEMONT	2	2025-2029
		RECONSTRUCTION - PAVEMENTS				
	'					
MATTESON AVE	AT ILL 50 (CICERO AVE)	TRAF SIGNAL INSTALLATION	\$364,000	MATTESON	12	2024
		MISCELLANEOUS IMPROVEMENTS				

# **Local Highways**

Route / Street	Location	Improvements	Est. Cost	City	M	P Years
		TAMP Category			Pas	st Current
MEADOWBROOK INDUSTRIAL CT	AT SALT CREEK N OF MEADOWBROOK CT	BRIDGE SUPERSTRUCTURE REPLACE	\$830,000	ROLLING MEADOWS	2	2024
		REHABILITATION - BRIDGES				
MEADOWBROOK INDUSTRIAL CT	AT SALT CREEK N OF MEADOWBROOK CT	CONSTRUCTION ENGINEERING	\$66,000	ROLLING MEADOWS	2	2024
		REHABILITATION - BRIDGES				
MILWAUKEE AVE	LOGAN BLVD TO ARMITAGE AVE Miles = 1.18	STANDARD OVERLAY	\$9,440,000	CHICAGO	2	2025-2029
		REHABILITATION - PAVEMENTS				
MONTROSE AVE	SAYRE AVE TO FOREST PRESERVE DR Miles = 0.48	STANDARD OVERLAY	\$563,000	HARWOOD HEIGHTS	1	2025-2029
		REHABILITATION - PAVEMENTS				
MONTROSE AVE	SAYRE AVE TO FOREST PRESERVE DR	CONSTRUCTION ENGINEERING	\$45,000	HARWOOD HEIGHTS	1	2025-2029
		REHABILITATION - PAVEMENTS				
N BALDWIN RD	AT BUFFALO CREEK 0.4 MI N OF DUNDEE RD	CULVERT REPLACEMENT	\$940,000	PALATINE	4	2024
		RECONSTRUCTION - BRIDGES				

# Local Highways

Route / Street	Location	Improvements	Est. Cost	City		P Years
		TAMP Category			Pas	t Current
N BALDWIN RD	AT BUFFALO CREEK 0.4 MI N OF DUNDEE RD	CONSTRUCTION ENGINEERING	\$75,000	PALATINE	4	2024
		RECONSTRUCTION - BRIDGES				
NORTH AVE	CICERO AVE TO CENTRAL PARK AVE Miles = 1.51	RECONSTRUCTION	\$5,400,000	CHICAGO	1	2025-2029
		RECONSTRUCTION - PAVEMENTS				
OGDEN AVE	PULASKI RD TO WESTERN AVE Miles = 2.25	RECONSTRUCTION	\$19,858,000	CHICAGO	1	2025-2029
		RECONSTRUCTION - PAVEMENTS				
OLD RIVER RD	AT ILL 19 (IRVING PARK RD)	INTERSECTION IMPROVEMENT	\$827,000	SCHILLER PARK	8	2024
		SAFETY				
OLD RIVER RD	AT ILL 19 (IRVING PARK RD)	CONSTRUCTION ENGINEERING	\$79,000	SCHILLER PARK	8	2024
		SAFETY				
PALATINE RD	QUENTIN RD TO SMITH ST	LAND ACQUISITION	\$253,000	PALATINE	2	2024
		RECONSTRUCTION - PAVEMENTS				

### **Local Highways**

Location	Improvements	Est. Cost	City	MYF	P Years
	TAMP Category			Past	Current
QUENTIN RD TO SMITH ST Miles = 0.73	RECONSTRUCTION	\$9,087,000	PALATINE	2	2025-2029
	RECONSTRUCTION - PAVEMENTS				
QUENTIN RD TO SMITH ST	CONSTRUCTION ENGINEERING	\$287,000	PALATINE	2	2025-2029
	RECONSTRUCTION - PAVEMENTS				
NORTH AVE TO LAKE ST Miles = 0.13	RECONSTRUCTION	\$1,000,000	NORTHLAKE	1	2024
	RECONSTRUCTION - PAVEMENTS				
NORTH AVE TO LAKE ST	CONSTRUCTION ENGINEERING	\$80,000	NORTHLAKE	1	2024
	RECONSTRUCTION - PAVEMENTS				
67TH ST TO 75TH ST	P.E. (PHASE II)	\$76,000	HODGKINS	2	2024
	REHABILITATION - PAVEMENTS				
67TH ST TO 75TH ST Miles = 1.34	STANDARD OVERLAY	\$906,000	HODGKINS	2	2024
	REHABILITATION - PAVEMENTS				
	QUENTIN RD TO SMITH ST  Miles = 0.73  QUENTIN RD TO SMITH ST  NORTH AVE TO LAKE ST  Miles = 0.13  NORTH AVE TO LAKE ST  67TH ST TO 75TH ST	QUENTIN RD TO SMITH ST  CONSTRUCTION - PAVEMENTS  RECONSTRUCTION - PAVEMENTS  NORTH AVE TO LAKE ST  Miles = 0.13  RECONSTRUCTION - PAVEMENTS  CONSTRUCTION - PAVEMENTS  NORTH AVE TO LAKE ST  CONSTRUCTION - PAVEMENTS  RECONSTRUCTION - PAVEMENTS  P.E. (PHASE II)  REHABILITATION - PAVEMENTS  67TH ST TO 75TH ST  Miles = 1.34  STANDARD OVERLAY	TAMP Category           QUENTIN RD TO SMITH ST         RECONSTRUCTION - PAVEMENTS           QUENTIN RD TO SMITH ST         CONSTRUCTION ENGINEERING S287,000           RECONSTRUCTION - PAVEMENTS         ***1,000,000           NORTH AVE TO LAKE ST MIGHTS         RECONSTRUCTION - PAVEMENTS           NORTH AVE TO LAKE ST CONSTRUCTION - PAVEMENTS         ***80,000           RECONSTRUCTION - PAVEMENTS         ***80,000           RECONSTRUCTION - PAVEMENTS         ***80,000           RECONSTRUCTION - PAVEMENTS         ***80,000           REHABILITATION - PAVEMENTS         ***76,000           67TH ST TO 75TH ST MIGHS = 1.34         ***\$STANDARD OVERLAY         \$**906,000	QUENTIN RD TO SMITH ST  RECONSTRUCTION \$9,087,000 PALATINE  RECONSTRUCTION - PAVEMENTS  QUENTIN RD TO SMITH ST  CONSTRUCTION ENGINEERING \$287,000 PALATINE  RECONSTRUCTION - PAVEMENTS  NORTH AVE TO LAKE ST  RECONSTRUCTION - PAVEMENTS  NORTH AVE TO LAKE ST  RECONSTRUCTION - PAVEMENTS  NORTH AVE TO LAKE ST  CONSTRUCTION - PAVEMENTS  NORTH AVE TO LAKE ST  RECONSTRUCTION - PAVEMENTS  P.E. (PHASE II) \$76,000 HODGKINS  REHABILITATION - PAVEMENTS  67TH ST TO 75TH ST  Miles = 1.34  STANDARD OVERLAY \$906,000 HODGKINS	TAMP Category         Past           QUENTIN RD TO SMITH ST Miles = 0.73         RECONSTRUCTION PAVEMENTS         \$9,087,000 PALATINE         2           QUENTIN RD TO SMITH ST CONSTRUCTION - PAVEMENTS         CONSTRUCTION - PAVEMENTS         \$287,000 PALATINE         2           NORTH AVE TO LAKE ST Miles = 0.13         RECONSTRUCTION PAVEMENTS         \$1,000,000 NORTHLAKE         1           NORTH AVE TO LAKE ST CONSTRUCTION - PAVEMENTS         CONSTRUCTION - PAVEMENTS         \$80,000 NORTHLAKE         1           NORTH AVE TO LAKE ST P.E. (PHASE II)         \$76,000 HODGKINS         2           67TH ST TO 75TH ST REHABILITATION - PAVEMENTS         \$906,000 HODGKINS         2           67TH ST TO 75TH ST Miles = 1.34         STANDARD OVERLAY         \$906,000 HODGKINS         2

# Local Highways

Route / Street	Location	Improvements	Est. Cost	City	MY	P Years
		TAMP Category			Past	Current
SANTA FE DR	67TH ST TO 75TH ST	CONSTRUCTION ENGINEERING	\$95,000	HODGKINS	2	2024
		REHABILITATION - PAVEMENTS				
UNION AVE	E 30TH ST TO E 34TH ST Miles = 0.52	STANDARD OVERLAY	\$560,000	STEGER	5	2024
		REHABILITATION - PAVEMENTS				
UNION AVE	E 30TH ST TO E 34TH ST	CONSTRUCTION ENGINEERING	\$45,000	STEGER	5	2024
		REHABILITATION - PAVEMENTS				
VARIOUS	PEDESTRIAN WALKWAYS & STREETSCAPING IN WESTERN SPRINGS	BIKEWAY	\$1,079,000	WESTERN SPRINGS	3	2024
		MISCELLANEOUS IMPROVEMENTS				
VARIOUS	PEDESTRIAN WALKWAYS & STREETSCAPING IN WESTERN SPRINGS	CONSTRUCTION ENGINEERING	\$203,000	WESTERN SPRINGS	2	2024
		MISCELLANEOUS IMPROVEMENTS				
VARIOUS	ARTERIAL ST RESURFACING (#103 NORTH)	STANDARD OVERLAY	\$8,000,000	CHICAGO	4	2024
		REHABILITATION - PAVEMENTS				

# **Local Highways**

Route / Street	Location	Improvements	Est. Cost	City	MYP Years
		TAMP Category			Past Current
VARIOUS	ARTERIAL ST RESURFACING (#104 CENTRAL)	STANDARD OVERLAY	\$8,000,000	CHICAGO	4 2024
		REHABILITATION - PAVEMENTS			
VARIOUS	ARTERIAL ST RESURFACING (#105 SOUTH)	STANDARD OVERLAY	\$8,000,000	CHICAGO	4 2024
		REHABILITATION - PAVEMENTS			
VARIOUS	ARTERIAL ST RESURFACING (#106 FAR SOUTH)	STANDARD OVERLAY	\$8,000,000	CHICAGO	4 2024
		REHABILITATION - PAVEMENTS			
VARIOUS	ARTERIAL ST RESURFACING (#107 NORTH)	STANDARD OVERLAY	\$8,000,000	CHICAGO	3 2025-2029
		REHABILITATION - PAVEMENTS			
VARIOUS	ARTERIAL ST RESURFACING (#108 CENTRAL)	STANDARD OVERLAY	\$8,000,000	CHICAGO	3 2025-2029
		REHABILITATION - PAVEMENTS			
VARIOUS	ARTERIAL ST RESURFACING (#109 SOUTH)	STANDARD OVERLAY	\$8,000,000	CHICAGO	3 2025-2029
		REHABILITATION - PAVEMENTS			

# **Local Highways**

Route / Street	Location	Improvements	Est. Cost	City	MYP Years
		TAMP Category			Past Current
VARIOUS	ARTERIAL ST RESURFACING (#110 FAR SOUTH)	STANDARD OVERLAY	\$8,000,000	CHICAGO	3 2025-2029
		REHABILITATION - PAVEMENTS			
VARIOUS	ARTERIAL ST RESURFACING (#111 NORTH)	STANDARD OVERLAY	\$8,000,000	CHICAGO	2 2025-2029
		REHABILITATION - PAVEMENTS			
VARIOUS	ARTERIAL ST RESURFACING (#112 CENTRAL)	STANDARD OVERLAY	\$8,000,000	CHICAGO	2 2025-2029
		REHABILITATION - PAVEMENTS			
VARIOUS	ARTERIAL ST RESURFACING (#113 SOUTH)	STANDARD OVERLAY	\$8,000,000	CHICAGO	2 2025-2029
		REHABILITATION - PAVEMENTS			
VARIOUS	ARTERIAL ST RESURFACING (#114 FAR SOUTH)	STANDARD OVERLAY	\$8,000,000	CHICAGO	2 2025-2029
		REHABILITATION - PAVEMENTS			
VARIOUS	ARTERIAL ST RESURFACING (#115 NORTH)	RECONSTRUCTION	\$8,000,000	CHICAGO	1 2025-2029
		RECONSTRUCTION - PAVEMENTS			
VARIOUS	ARTERIAL ST RESURFACING (#114 FAR SOUTH)	REHABILITATION - PAVEMENTS  STANDARD OVERLAY  REHABILITATION - PAVEMENTS  RECONSTRUCTION	\$8,000,000	CHICAG	0

# **Local Highways**

	CHICAGO		Current 2025-2029
	CHICAGO	1 2	2025-2029
0.000.000			
0.000.000			
8,000,000 C	CHICAGO	1 2	2025-2029
8,000,000 C	CHICAGO	1 2	2025-2029
7,200,000 C	CHICAGO	1	2024
7,200,000 C	CHICAGO	6 2	2025-2029
1,200,000 C	CHICAGO	8	2024
7,	200,000	200,000 CHICAGO	200,000 CHICAGO 6 2

### District 1

# **Local Highways**

BRIDGE / VIADUCT PAINTING - PROJECT #12	TAMP Category			Daa	_
PRIDGE / VIADLICT DAINTING PROJECT #42				Pas	t Current
BRIDGE / VIADUCT PAINTING - PROJECT #12	BRIDGE PAINTING	\$1,200,000	CHICAGO	8	2024
	PRESERVATION - BRIDGES				
BRIDGE / VIADUCT PAINTING - PROJECT #13	BRIDGE PAINTING	\$1,080,000	CHICAGO	8	2024
	PRESERVATION - BRIDGES				
BRIDGE / VIADUCT PAINTING - PROJECT #14	BRIDGE PAINTING	\$1,080,000	CHICAGO	8	2024
	PRESERVATION - BRIDGES				
BRIDGE / VIADUCT PAINTING - PROJECT #15	BRIDGE PAINTING	\$1,200,000	CHICAGO	7	2025-2029
	PRESERVATION - BRIDGES				
BRIDGE / VIADUCT PAINTING - PROJECT #16	BRIDGE PAINTING	\$1,200,000	CHICAGO	7	2025-2029
	PRESERVATION - BRIDGES				
BRIDGE / VIADUCT PAINTING - PROJECT #17	BRIDGE PAINTING	\$1,200,000	CHICAGO	6	2025-2029
	PRESERVATION - BRIDGES				
	BRIDGE / VIADUCT PAINTING - PROJECT #14  BRIDGE / VIADUCT PAINTING - PROJECT #15  BRIDGE / VIADUCT PAINTING - PROJECT #16	BRIDGE / VIADUCT PAINTING - PROJECT #13  BRIDGE PAINTING  PRESERVATION - BRIDGES  BRIDGE / VIADUCT PAINTING - PROJECT #14  BRIDGE PAINTING  PRESERVATION - BRIDGES  BRIDGE / VIADUCT PAINTING - PROJECT #15  BRIDGE PAINTING  PRESERVATION - BRIDGES  BRIDGE / VIADUCT PAINTING - PROJECT #16  BRIDGE PAINTING  PRESERVATION - BRIDGES  BRIDGE / VIADUCT PAINTING - PROJECT #17  BRIDGE PAINTING	BRIDGE / VIADUCT PAINTING - PROJECT #13  BRIDGE PAINTING  PRESERVATION - BRIDGES  BRIDGE / VIADUCT PAINTING - PROJECT #14  BRIDGE PAINTING  PRESERVATION - BRIDGES  BRIDGE / VIADUCT PAINTING - PROJECT #15  BRIDGE PAINTING  PRESERVATION - BRIDGES  BRIDGE / VIADUCT PAINTING - PROJECT #16  BRIDGE PAINTING  \$1,200,000  PRESERVATION - BRIDGES  BRIDGE PAINTING  \$1,200,000  \$1,200,000  \$1,200,000  \$1,200,000	BRIDGE / VIADUCT PAINTING - PROJECT #13  BRIDGE PAINTING  PRESERVATION - BRIDGES  BRIDGE / VIADUCT PAINTING - PROJECT #14  BRIDGE PAINTING  PRESERVATION - BRIDGES  BRIDGE / VIADUCT PAINTING - PROJECT #15  BRIDGE PAINTING  PRESERVATION - BRIDGES  BRIDGE / VIADUCT PAINTING - PROJECT #16  BRIDGE PAINTING  \$1,200,000  CHICAGO  PRESERVATION - BRIDGES  BRIDGE / VIADUCT PAINTING - PROJECT #16  BRIDGE PAINTING  \$1,200,000  CHICAGO  CHICAGO  CHICAGO	BRIDGE / VIADUCT PAINTING - PROJECT #13  BRIDGE PAINTING  PRESERVATION - BRIDGES  BRIDGE / VIADUCT PAINTING - PROJECT #14  BRIDGE PAINTING  PRESERVATION - BRIDGES  BRIDGE PAINTING  PRESERVATION - BRIDGES  BRIDGE / VIADUCT PAINTING - PROJECT #15  BRIDGE PAINTING  PRESERVATION - BRIDGES  BRIDGE PAINTING  \$1,200,000  CHICAGO  7  PRESERVATION - BRIDGES  BRIDGE PAINTING  \$1,200,000  CHICAGO  6  BRIDGE / VIADUCT PAINTING - PROJECT #17  BRIDGE PAINTING  \$1,200,000  CHICAGO  6

#### District 1

#### **Local Highways**

TAMP Category  BRIDGE PAINTING  PRESERVATION - BRIDGES  BRIDGE PAINTING	\$1,200,000	CHICAGO		2025-2029
PRESERVATION - BRIDGES	\$1,200,000	CHICAGO	6	2025-2029
BRIDGE PAINTING				
	\$1,200,000	CHICAGO	3	2025-2029
PRESERVATION - BRIDGES				
BRIDGE PAINTING	\$1,200,000	CHICAGO	3	2025-2029
PRESERVATION - BRIDGES				
TRAF SIGNAL MODERNIZATION	\$4,000,000	CHICAGO	1	2024
MISCELLANEOUS IMPROVEMENTS				
TRAF SIGNAL MODERNIZATION	\$4,000,000	CHICAGO	1	2025-2029
MISCELLANEOUS IMPROVEMENTS				
TRAF SIGNAL MODERNIZATION	\$4,000,000	CHICAGO	1	2025-2029
MISCELLANEOUS IMPROVEMENTS				
	BRIDGE PAINTING  PRESERVATION - BRIDGES  TRAF SIGNAL MODERNIZATION  MISCELLANEOUS IMPROVEMENTS  TRAF SIGNAL MODERNIZATION  MISCELLANEOUS IMPROVEMENTS  TRAF SIGNAL MODERNIZATION	BRIDGE PAINTING \$1,200,000  PRESERVATION - BRIDGES  TRAF SIGNAL MODERNIZATION \$4,000,000  MISCELLANEOUS IMPROVEMENTS  TRAF SIGNAL MODERNIZATION \$4,000,000  MISCELLANEOUS IMPROVEMENTS	BRIDGE PAINTING \$1,200,000 CHICAGO  PRESERVATION - BRIDGES  TRAF SIGNAL MODERNIZATION \$4,000,000 CHICAGO  MISCELLANEOUS IMPROVEMENTS  TRAF SIGNAL MODERNIZATION \$4,000,000 CHICAGO  MISCELLANEOUS IMPROVEMENTS  TRAF SIGNAL MODERNIZATION \$4,000,000 CHICAGO	BRIDGE PAINTING \$1,200,000 CHICAGO 3  PRESERVATION - BRIDGES  TRAF SIGNAL MODERNIZATION \$4,000,000 CHICAGO 1  MISCELLANEOUS IMPROVEMENTS  TRAF SIGNAL MODERNIZATION \$4,000,000 CHICAGO 1  MISCELLANEOUS IMPROVEMENTS

## **Local Highways**

Route / Street	Location	Improvements	Est. Cost	City	MYP Years
		TAMP Category			Past Current
VARIOUS	TRAFFIC SIGNAL MODERNIZATION #1B	TRAF SIGNAL REPLACEMENT	\$6,400,000	CHICAGO	3 <b>2024</b>
		MISCELLANEOUS IMPROVEMENTS			
VARIOUS	SIGNAL CONTROLLER MODERNIZATION #4	TRAF SIGNAL MODERNIZATION	\$4,000,000	CHICAGO	1 2025-2029
		MISCELLANEOUS IMPROVEMENTS			
VARIOUS	TRAFFIC SIGNAL MODERNIZATION #2A	TRAF SIGNAL REPLACEMENT	\$6,400,000	CHICAGO	3 2025-2029
		MISCELLANEOUS IMPROVEMENTS			
VARIOUS	TRAFFIC SIGNAL MODERNIZATION #2B	TRAF SIGNAL REPLACEMENT	\$6,400,000	CHICAGO	3 2025-2029
		MISCELLANEOUS IMPROVEMENTS			
VARIOUS	TRAFFIC SIGNAL MODERNIZATION #3A	TRAF SIGNAL MODERNIZATION	\$6,400,000	CHICAGO	1 2025-2029
		MISCELLANEOUS IMPROVEMENTS			
VARIOUS	TRAFFIC SIGNAL MODERNIZATION #4	P.E. (PHASE I)	\$2,400,000	CHICAGO	1 2025-2029
		MISCELLANEOUS IMPROVEMENTS			

### **Local Highways**

Route / Street	Location	Improvements	Est. Cost	City	MY	P Years
		TAMP Category			Pas	t Current
VARIOUS	VARIOUS LOCATIONS IN BURNHAM	STANDARD OVERLAY	\$450,000	BURNHAM	1	2025-2029
		REHABILITATION - PAVEMENTS				
VARIOUS	VARIOUS LOCATIONS IN BURNHAM	CONSTRUCTION ENGINEERING	\$32,000	BURNHAM	1	2025-2029
		REHABILITATION - PAVEMENTS				
WEBER DR	CENTRAL RD TO ALGONQUIN RD Miles = 0.51	RECONSTRUCTION	\$2,010,000	ROLLING MEADOWS	1	2025-2029
		RECONSTRUCTION - PAVEMENTS				
WEBER DR	CENTRAL RD TO ALGONQUIN RD	CONSTRUCTION ENGINEERING	\$115,000	ROLLING MEADOWS	1	2025-2029
		RECONSTRUCTION - PAVEMENTS				
WEDGWOOD DR	AT ADDISON CREEK E OF SUFFOLK AVE	P.E. (PHASE II)	\$124,000	WESTCHESTER	2	2024
		RECONSTRUCTION - BRIDGES				
WEDGWOOD DR	AT ADDISON CREEK E OF SUFFOLK AVE	BRIDGE REPLACEMENT	\$1,900,000	WESTCHESTER	2	2024
		RECONSTRUCTION - BRIDGES				

# Local Highways

Route / Street	Location	Improvements	Est. Cost	City		P Years
		TAMP Category			Past	Current
WEDGWOOD DR	AT ADDISON CREEK E OF SUFFOLK AVE	CONSTRUCTION ENGINEERING	\$152,000	WESTCHESTER	2	2024
		RECONSTRUCTION - BRIDGES				
WILKE RD	S OF US 14 TO ILL 62 Miles = 2.53	STANDARD OVERLAY	\$4,535,000	ARLINGTON HEIGHTS ROLLING MEADOWS	1	2024
		REHABILITATION - PAVEMENTS				
WILKE RD	S OF US 14 TO ILL 62	CONSTRUCTION ENGINEERING	\$240,000	ARLINGTON HEIGHTS ROLLING MEADOWS	1	2024
		REHABILITATION - PAVEMENTS				
WILLOW RD	FOREST WAY DR TO PROVIDENT AVE IN WINNETKA Miles = 0.87	RECONSTRUCTION	\$3,527,000	WINNETKA	14	2024
		RECONSTRUCTION - PAVEMENTS				
WOLF RD	143RD ST TO 167TH ST Miles = 3.00	RECONSTRUCTION	\$625,000	ORLAND PARK	7	2024
		RECONSTRUCTION - PAVEMENTS				
WOLF RD	143RD ST TO 167TH ST Miles = 0.01	ADDITIONAL LANES	\$17,875,000	ORLAND PARK	4	2024
		INITIAL CONSTRUCTION - PAVEMENTS				

# Local Highways

Route / Street	Location	Improvements	Est. Cost	City	MY	P Years
		TAMP Category			Past	t Current
WOLF RD	143RD ST TO 167TH ST	CONSTRUCTION ENGINEERING	\$1,000,000	ORLAND PARK	7	2024
		INITIAL CONSTRUCTION - PAVEMENTS				
WOLF RD	AT 183RD ST	TRAF SIGNAL MODERNIZATION	\$200,000	ORLAND PARK	9	2024
		MISCELLANEOUS IMPROVEMENTS				
WOLF RD	AT 183RD ST	CONSTRUCTION ENGINEERING	\$6,000	ORLAND PARK	9	2024
		MISCELLANEOUS IMPROVEMENTS				
WOODFIELD RD	PLUM GROVE RD TO MEACHAM RD Miles = 0.76	STANDARD OVERLAY	\$3,480,000	SCHAUMBURG	2	2025-2029
		REHABILITATION - PAVEMENTS				
WOODFIELD RD	PLUM GROVE RD TO MEACHAM RD	CONSTRUCTION ENGINEERING	\$390,000	SCHAUMBURG	2	2025-2029
		REHABILITATION - PAVEMENTS				

#### **Local Highways**

Route / Street	Location	Improvements	Est. Cost	City	M	P Years
ILL 19	E OF EICKLEMANN DR TO RUSH ST	TAMP Category  INTERSECTION IMPROVEMENT	\$611,000	ITASCA		2025-2029
IRVING PARK RD		TRAF SIGNAL MODERNIZATION				
		SAFETY				
ILL 53 STATE ST	83RD ST TO JUSTAMERE RD	SIDEWALKS	\$919,000	WOODRIDGE	2	2025-2029
		MISCELLANEOUS IMPROVEMENTS				
ILL 59 BIKE PATH	BATAVIA RD TO CONTINENTAL DR	BIKEWAY	\$935,000	WARRENVILLE	1	2024
		MISCELLANEOUS IMPROVEMENTS				
ILL 59 BIKE PATH	BATAVIA RD TO CONTINENTAL DR	CONSTRUCTION ENGINEERING	\$70,000	WARRENVILLE	1	2024
		MISCELLANEOUS IMPROVEMENTS				
ILL 64 BIKE PATH	SALT CREEK GREENWAY TRAIL TO WEST AVE	BIKEWAY	\$2,591,000	ELMHURST VILLA PARK	2	2025-2029
		MISCELLANEOUS IMPROVEMENTS				
31ST ST	HIGHLAND AVE TO MEYERS RD	BIKEWAY	\$1,640,000	DOWNERS GROVE OAK BROOK	11	2024
		MISCELLANEOUS IMPROVEMENTS				

#### District 1

### **Local Highways**

Route / Street	Location	Improvements	Est. Cost	City	MYF	Years
		TAMP Category			Past	Current
CENTRAL AVE	THORNDALE AVE TO FOSTER AVE Miles = 0.96	STANDARD OVERLAY	\$807,000	WOOD DALE	2	2024
		REHABILITATION - PAVEMENTS				
CENTRAL AVE	THORNDALE AVE TO FOSTER AVE	CONSTRUCTION ENGINEERING	\$62,000	WOOD DALE	2	2024
		REHABILITATION - PAVEMENTS				
CHURCH RD COUNTY FARM RD GREENBROOK BLVD	CHURCH RD: ONTARIOVILLE RD TO COUNTY FARM RD; COUNTY FARM RD: CHURCH RD TO GREENBROOK BLVD; GREENBROOK BLVD: COUNTY FARM RD TO E OF RIDGE CROSSING	BIKEWAY	\$1,521,000	HANOVER PARK	1	2024
		MISCELLANEOUS IMPROVEMENTS				
CONDE ST	JOLIET ST TO ILL 59 Miles = 0.52	STANDARD OVERLAY	\$630,000	WEST CHICAGO	1	2024
		REHABILITATION - PAVEMENTS				
CONDE ST	JOLIET ST TO ILL 59	CONSTRUCTION ENGINEERING	\$50,000	WEST CHICAGO	1	2024
		REHABILITATION - PAVEMENTS				

## District 1

## Local Highways

Route / Street	Location	Improvements	Est. Cost	City	MYP	Years
		TAMP Category			Past C	Current
E BRANCH DUPAGE RIVER TRAIL	BENEDICTINE CONNECTOR	BIKEWAY	\$2,410,000		11 20	25-2029
		MISCELLANEOUS IMPROVEMENTS				
ELIZABETH DR	AT SALT CREEK 0.1 MI E OF CH 22	P.E. (PHASE II)	\$208,000	WOOD DALE	3	2024
	ILLINOIS SPECIAL BRIDGE PROGRAM LOCAL PROJECT; CO	ONTINGENT UPON LOCAL AGENCY PROVIDING N	NATCHING FUNDS.			
		RECONSTRUCTION - BRIDGES				
ELIZABETH DR	AT SALT CREEK 0.1 MI E OF CH 22	LAND ACQUISITION	\$100,000	WOOD DALE	3	2024
	ILLINOIS SPECIAL BRIDGE PROGRAM LOCAL PROJECT; CO	ONTINGENT UPON LOCAL AGENCY PROVIDING N	NATCHING FUNDS.			
		RECONSTRUCTION - BRIDGES	]			
ELIZABETH DR	AT SALT CREEK 0.1 MI E OF CH 22	BRIDGE REPLACEMENT	\$2,594,000	WOOD DALE	4	2024
	ILLINOIS SPECIAL BRIDGE PROGRAM LOCAL PROJECT; CO	ONTINGENT UPON LOCAL AGENCY PROVIDING N	NATCHING FUNDS.			
		RECONSTRUCTION - BRIDGES	]			
ELIZABETH DR	AT SALT CREEK 0.1 MI E OF CH 22	CONSTRUCTION ENGINEERING	\$208,000	WOOD DALE	4	2024
	ILLINOIS SPECIAL BRIDGE PROGRAM LOCAL PROJECT; CO	ONTINGENT UPON LOCAL AGENCY PROVIDING N	NATCHING FUNDS.			
		RECONSTRUCTION - BRIDGES				

#### District 1

### **Local Highways**

Route / Street	Location	Improvements	Est. Cost	City	MY	P Years
		TAMP Category			Pas	t Current
GENEVA RD	AT W BRANCH DUPAGE RIVER 0.1 MI W OF WINFIELD RD	BRIDGE SUPERSTRUCTURE REPLACE	\$3,960,000		6	2025-2029
	ILLINOIS SPECIAL BRIDGE PROGRAM LOCAL PROJECT; CO	ONTINGENT UPON LOCAL AGENCY PROVIDING M	ATCHING FUNDS.			
		REHABILITATION - BRIDGES				
GENEVA RD	AT W BRANCH DUPAGE RIVER 0.1 MI W OF WINFIELD RD	CONSTRUCTION ENGINEERING	\$146,000		6	2025-2029
	ILLINOIS SPECIAL BRIDGE PROGRAM LOCAL PROJECT; CO	ONTINGENT UPON LOCAL AGENCY PROVIDING M.	ATCHING FUNDS.			
		REHABILITATION - BRIDGES				
JANES AVE	75TH ST TO SPRING ST Miles = 0.73	RECONSTRUCTION	\$2,173,000	WOODRIDGE	1	2025-2029
		RECONSTRUCTION - PAVEMENTS				
N AURORA RD	UNDER EJ&E RR 1.3 MI E OF ILL 59	BRIDGE REPLACEMENT	\$13,667,000	NAPERVILLE	2	2024
		RECONSTRUCTION - BRIDGES				
N AURORA RD	UNDER EJ&E RR 1.3 MI E OF ILL 59	CONSTRUCTION ENGINEERING	\$1,824,000	NAPERVILLE	1	2024
		RECONSTRUCTION - BRIDGES				

#### District 1

### **Local Highways**

Route / Street	Location	Improvements	Est. Cost	City	MYF	P Years
	•	TAMP Category		•	Past	Current
S SCHMALE RD GUNDERSEN DR S PRESIDENT ST	S SCHMALE RD: GUNDERSEN DR TO GENEVA RD; GUNDERSEN DR: S SCHMALE RD TO S PRESIDENT ST; S PRESIDENT ST: GREAT WESTERN TRAIL TO GUNDERSEN DR & COMMUNITY PARK TO GENEVA RD	BIKEWAY	\$1,542,000	CAROL STREAM	7	2024
		MISCELLANEOUS IMPROVEMENTS				
S VILLA AVE	AT SUGAR CREEK 0.8 MI N OF ROOSEVELT RD	BRIDGE REPLACEMENT	\$590,000	VILLA PARK	2	2024
		RECONSTRUCTION - BRIDGES				
S VILLA AVE	AT SUGAR CREEK 0.8 MI N OF ROOSEVELT RD	CONSTRUCTION ENGINEERING	\$72,000	VILLA PARK	2	2024
		RECONSTRUCTION - BRIDGES				
SPRINGFIELD DR	LAKE ST TO SCHICK RD Miles = 1.13	STANDARD OVERLAY	\$535,000	BLOOMINGDALE	7	2024
		REHABILITATION - PAVEMENTS				
ST CHARLES RD	ILL 53 TO GRACE ST Miles = 1.48	STANDARD OVERLAY	\$1,790,000	LOMBARD	1	2024
		REHABILITATION - PAVEMENTS				

#### District 1

#### **Local Highways**

Route / Street	Location	Improvements	Est. Cost	City	MY	P Years
		TAMP Category			Past	Current
ST CHARLES RD	ILL 53 TO GRACE ST	CONSTRUCTION ENGINEERING	\$127,000	LOMBARD	1	2024
		REHABILITATION - PAVEMENTS				
SUNSET AVE	OVER UP RR S OF HIGHLAKE RD	RR CROSSING IMPROVEMENT	\$1,667,000		1	2024
		MISCELLANEOUS IMPROVEMENTS				
SUNSET AVE	OVER UP RR S OF HIGHLAKE RD	CONSTRUCTION ENGINEERING	\$174,000		1	2024
		MISCELLANEOUS IMPROVEMENTS				
TOWN RD	WASHINGTON ST TO ILL 38 Miles = 0.83	RECONSTRUCTION	\$2,220,000	WEST CHICAGO	3	2024
		RECONSTRUCTION - PAVEMENTS				
TOWN RD	WASHINGTON ST TO ILL 38	CONSTRUCTION ENGINEERING	\$155,000	WEST CHICAGO	3	2024
		RECONSTRUCTION - PAVEMENTS				
W FULLERTON AVE	SCHMALE RD TO BLOOMINGDALE RD Miles = 1.00	STANDARD OVERLAY	\$1,496,000	GLENDALE HEIGHTS	2	2024
		REHABILITATION - PAVEMENTS				

#### District 1

### **Local Highways**

Route / Street	Location	Improvements	Est. Cost	City	MYP Years
		TAMP Category		_	Past Current
WOODRIDGE DR	HOBSON RD TO CENTER DR Miles = 0.67	RECONSTRUCTION	\$2,093,000	WOODRIDGE	1 2025-2029
		RECONSTRUCTION - PAVEMENTS			
YORK ST	I-290 RAMPS (WB) / CRESTVIEW AVE TO LAKE ST	SIDEWALKS	\$1,820,000	ELMHURST	4 2024
		MISCELLANEOUS IMPROVEMENTS			
YORK ST	I-290 RAMPS (WB) / CRESTVIEW AVE TO LAKE ST	CONSTRUCTION ENGINEERING	\$164,000	ELMHURST	2 2024
		MISCELLANEOUS IMPROVEMENTS			

#### District 1

#### **Local Highways**

Route / Street	Location	Improvements	Est. Cost	City	MYP Years
		TAMP Category			Past Current
CHICAGO ST	AT FOX RIVER E OF US 31	P.E. (PHASE II)	\$720,000	ELGIN	1 2025-2029
		REHABILITATION - BRIDGES			
DUNDEE AVE	PAGE AVE TO ENTERPRISE ST Miles = 0.54	RECONSTRUCTION	\$8,448,000	ELGIN	1 2024
		RECONSTRUCTION - PAVEMENTS			
E STATE ST	FOX RIVER TO KIRK RD Miles = 1.31	RECONSTRUCTION	\$9,846,000	GENEVA	5 <b>2024</b>
		RECONSTRUCTION - PAVEMENTS			
FARNSWORTH AVE	BILTER RD TO SHEFFER RD	TRAF SIGNAL REPLACEMENT	\$4,351,000	AURORA	1 2025-2029
		MISCELLANEOUS IMPROVEMENTS			
GALENA BLVD	CONSTITUTION DR TO LOCUST ST	TRAF SIGNAL MODERNIZATION	\$3,571,000	AURORA	2 2025-2029
		MISCELLANEOUS IMPROVEMENTS			
INDIAN TRAIL RD	W OF EDGELAWN DR TO E OF HIGHLAND AVE Miles = 1.66	STANDARD OVERLAY	\$3,427,000	AURORA	2 2024
		REHABILITATION - PAVEMENTS			

#### District 1

#### **Local Highways**

Location	Improvements	Est. Cost	City	MYP Years
	TAMP Category			Past Current
OHIO ST TO PENNSBURY LN	TRAF SIGNAL REPLACEMENT	\$2,964,000	AURORA	1 2025-2029
	MISCELLANEOUS IMPROVEMENTS			
OHIO ST TO PENNSBURY LN	CONSTRUCTION ENGINEERING	\$129,000	AURORA	1 2025-2029
	MISCELLANEOUS IMPROVEMENTS			
AT FOX RIVER / ILL 31	P.E. (PHASE II)	\$1,232,000	ELGIN	1 2025-2029
	RECONSTRUCTION - BRIDGES			
AT FOX RIVER / ILL 31	BRIDGE REPLACEMENT	\$20,000,000	ELGIN	1 2025-2029
	RECONSTRUCTION - BRIDGES			
AT FOX RIVER / ILL 31	CONSTRUCTION ENGINEERING	\$1,600,000	ELGIN	1 2025-2029
	RECONSTRUCTION - BRIDGES			
OVER UP RR 0.3 MI S OF ILL 38 (ROOSEVELT RD)	BRIDGE REPLACEMENT	\$19,000,000		8 2024
	RECONSTRUCTION - BRIDGES			
	OHIO ST TO PENNSBURY LN  OHIO ST TO PENNSBURY LN  AT FOX RIVER / ILL 31  AT FOX RIVER / ILL 31	OHIO ST TO PENNSBURY LN  TAMP Category  TRAF SIGNAL REPLACEMENT  MISCELLANEOUS IMPROVEMENTS  OHIO ST TO PENNSBURY LN  CONSTRUCTION ENGINEERING  MISCELLANEOUS IMPROVEMENTS  AT FOX RIVER / ILL 31  P.E. (PHASE II)  RECONSTRUCTION - BRIDGES  AT FOX RIVER / ILL 31  BRIDGE REPLACEMENT  RECONSTRUCTION - BRIDGES  AT FOX RIVER / ILL 31  CONSTRUCTION ENGINEERING  RECONSTRUCTION - BRIDGES  OVER UP RR 0.3 MI S OF ILL 38 (ROOSEVELT RD)  BRIDGE REPLACEMENT	OHIO ST TO PENNSBURY LN  TRAF SIGNAL REPLACEMENT \$2,964,000  MISCELLANEOUS IMPROVEMENTS  OHIO ST TO PENNSBURY LN  CONSTRUCTION ENGINEERING \$129,000  MISCELLANEOUS IMPROVEMENTS  AT FOX RIVER / ILL 31  P.E. (PHASE II)  RECONSTRUCTION - BRIDGES  AT FOX RIVER / ILL 31  BRIDGE REPLACEMENT \$20,000,000  RECONSTRUCTION - BRIDGES  AT FOX RIVER / ILL 31  CONSTRUCTION ENGINEERING \$1,600,000  RECONSTRUCTION - BRIDGES  OVER UP RR 0.3 MI S OF ILL 38 (ROOSEVELT RD)  BRIDGE REPLACEMENT \$19,000,000	OHIO ST TO PENNSBURY LN  TRAF SIGNAL REPLACEMENT  MISCELLANEOUS IMPROVEMENTS  OHIO ST TO PENNSBURY LN  CONSTRUCTION ENGINEERING  MISCELLANEOUS IMPROVEMENTS  AT FOX RIVER / ILL 31  P.E. (PHASE II)  RECONSTRUCTION - BRIDGES  AT FOX RIVER / ILL 31  BRIDGE REPLACEMENT  S20,000,000  ELGIN  RECONSTRUCTION - BRIDGES  AT FOX RIVER / ILL 31  CONSTRUCTION - BRIDGES  AT FOX RIVER / ILL 31  CONSTRUCTION - BRIDGES  OVER UP RR 0.3 MI S OF ILL 38 (ROOSEVELT RD)  BRIDGE REPLACEMENT  \$19,000,000

#### District 1

### **Local Highways**

			City		P Years
	TAMP Category			Pas	st Current
OVER UP RR 0.3 MI S OF ILL 38 (ROOSEVELT RD)	CONSTRUCTION ENGINEERING	\$608,000		8	2024
	RECONSTRUCTION - BRIDGES				
LAKE MARIAN RD TO ILL 25 Miles = 0.75	RECONSTRUCTION	\$2,360,000	CARPENTERSVILLE	1	2025-2029
	RECONSTRUCTION - PAVEMENTS				
LAKE MARIAN RD TO ILL 25	CONSTRUCTION ENGINEERING	\$140,000	CARPENTERSVILLE	1	2025-2029
	RECONSTRUCTION - PAVEMENTS				
CRANE ST TO DUPAGE CO LINE Miles = 0.49	RECONSTRUCTION	\$962,000	AURORA	1	2025-2029
	RECONSTRUCTION - PAVEMENTS				
CRANE ST TO DUPAGE CO LINE	CONSTRUCTION ENGINEERING	\$116,000	AURORA	1	2025-2029
	RECONSTRUCTION - PAVEMENTS				
RANDALL RD TO VAN NORTWICK AVE Miles = 0.95	RECONSTRUCTION	\$2,831,000	BATAVIA	2	2025-2029
	RECONSTRUCTION - PAVEMENTS				
	LAKE MARIAN RD TO ILL 25 Miles = 0.75  LAKE MARIAN RD TO ILL 25  CRANE ST TO DUPAGE CO LINE Miles = 0.49  CRANE ST TO DUPAGE CO LINE  RANDALL RD TO VAN NORTWICK AVE	LAKE MARIAN RD TO ILL 25 Miles = 0.75  RECONSTRUCTION  RECONSTRUCTION - PAVEMENTS  LAKE MARIAN RD TO ILL 25  CONSTRUCTION ENGINEERING  RECONSTRUCTION - PAVEMENTS  CRANE ST TO DUPAGE CO LINE Miles = 0.49  RECONSTRUCTION - PAVEMENTS  CRANE ST TO DUPAGE CO LINE  CONSTRUCTION - PAVEMENTS  CRANE ST TO DUPAGE CO LINE  RECONSTRUCTION ENGINEERING  RECONSTRUCTION - PAVEMENTS  RECONSTRUCTION - PAVEMENTS  RECONSTRUCTION - PAVEMENTS	LAKE MARIAN RD TO ILL 25 RECONSTRUCTION \$2,360,000  RECONSTRUCTION - PAVEMENTS  LAKE MARIAN RD TO ILL 25 CONSTRUCTION ENGINEERING \$140,000  RECONSTRUCTION - PAVEMENTS  CRANE ST TO DUPAGE CO LINE RECONSTRUCTION - PAVEMENTS  CRANE ST TO DUPAGE CO LINE RECONSTRUCTION - PAVEMENTS  CRANE ST TO DUPAGE CO LINE RECONSTRUCTION - PAVEMENTS  CRANE ST TO DUPAGE CO LINE RECONSTRUCTION ENGINEERING \$116,000  RECONSTRUCTION - PAVEMENTS  RANDALL RD TO VAN NORTWICK AVE Miles = 0.95	LAKE MARIAN RD TO ILL 25  RECONSTRUCTION \$2,360,000 CARPENTERSVILLE  RECONSTRUCTION - PAVEMENTS  LAKE MARIAN RD TO ILL 25  CONSTRUCTION ENGINEERING \$140,000 CARPENTERSVILLE  RECONSTRUCTION - PAVEMENTS  CRANE ST TO DUPAGE CO LINE  RECONSTRUCTION - PAVEMENTS  RECONSTRUCTION - PAVEMENTS  CRANE ST TO DUPAGE CO LINE  CONSTRUCTION - PAVEMENTS  CRANE ST TO DUPAGE CO LINE  RECONSTRUCTION - PAVEMENTS  RANDALL RD TO VAN NORTWICK AVE  RECONSTRUCTION - \$2,831,000 BATAVIA	LAKE MARIAN RD TO ILL 25  RECONSTRUCTION - PAVEMENTS  LAKE MARIAN RD TO ILL 25  RECONSTRUCTION - PAVEMENTS  LAKE MARIAN RD TO ILL 25  CONSTRUCTION ENGINEERING S140,000 CARPENTERSVILLE 1  RECONSTRUCTION - PAVEMENTS  CRANE ST TO DUPAGE CO LINE  RECONSTRUCTION - PAVEMENTS  CRANE ST TO DUPAGE CO LINE  RECONSTRUCTION - PAVEMENTS  CRANE ST TO DUPAGE CO LINE  CRANE ST TO DUPAGE CO LINE  CONSTRUCTION - PAVEMENTS  CRANE ST TO DUPAGE CO LINE  RECONSTRUCTION - PAVEMENTS  1  RECONSTRUCTION - PAVEMENTS  2  RANDALL RD TO VAN NORTWICK AVE  RECONSTRUCTION S2,831,000 BATAVIA 2

### **Local Highways**

Route / Street	Location	Improvements	Est. Cost	City	MY	P Years
	•	TAMP Category			Pas	t Current
MAIN ST	RANDALL RD TO VAN NORTWICK AVE	CONSTRUCTION ENGINEERING	\$218,000	BATAVIA	2	2025-2029
		RECONSTRUCTION - PAVEMENTS				
MUIRHEAD RD	OVER CC&P RR 0.5 MI N OF BOWES RD	P.E. (PHASE II)	\$83,000		2	2024
		RECONSTRUCTION - BRIDGES				
NEW YORK ST	AT FOX RIVER E OF US 31	BRIDGE SUPERSTRUCTURE REPLACE	\$5,000,000	AURORA	1	2025-2029
		REHABILITATION - BRIDGES				
NEW YORK ST	AT FOX RIVER E OF US 31	CONSTRUCTION ENGINEERING	\$400,000	AURORA	1	2025-2029
		REHABILITATION - BRIDGES				
ORCHARD GATEWAY BLVD	ORCHARD RD TO RANDALL RD	TRAF SIGNAL INSTALLATION	\$3,706,000	NORTH AURORA	2	2024
		MISCELLANEOUS IMPROVEMENTS				
SLEEPY HOLLOW RD	HUNTLEY RD TO ILL 72 Miles = 0.80	STANDARD OVERLAY	\$1,350,000	WEST DUNDEE	3	2024
		REHABILITATION - PAVEMENTS				

#### District 1

### **Local Highways**

Route / Street	Location	Improvements	Est. Cost	City	MY	P Years
	•	TAMP Category			Pas	t Current
SLEEPY HOLLOW RD	HUNTLEY RD TO ILL 72	CONSTRUCTION ENGINEERING	\$100,000	WEST DUNDEE	3	2024
		REHABILITATION - PAVEMENTS				
SULLIVAN RD	EDGELAWN DR TO GOLDEN OAKS PKWY Miles = 0.67	ADDITIONAL LANES	\$1,760,000	AURORA	2	2024
		INITIAL CONSTRUCTION - PAVEMENTS				
SULLIVAN RD MITCHELL RD	SULLIVAN RD: W OF MITCHELL RD TO MITCHELL RD; MITCHELL RD: N OF SULLIVAN RD TO INDIAN TRAIL RD	TRAF SIGNAL INSTALLATION	\$1,900,000	AURORA	1	2025-2029
		MISCELLANEOUS IMPROVEMENTS				

#### District 1

#### **Local Highways**

Route / Street	Location	Improvements	Est. Cost	City	MYF	P Years
		TAMP Category			Past	Current
US 14 NORTHWEST HWY	ILL 59 TO VALENCIA AVE	RR GRADE SEPARATION	\$42,635,000	BARRINGTON	2	2024
		INITIAL CONSTRUCTION - BRIDGES				
US 14 NORTHWEST HWY	ILL 59 TO VALENCIA AVE	CONSTRUCTION ENGINEERING	\$4,666,000	BARRINGTON	2	2024
		INITIAL CONSTRUCTION - BRIDGES				
BEECH ST	AT RAVINE N OF BEECH LN	BRIDGE REPLACEMENT	\$2,252,000	HIGHLAND PARK	5	2024
		RECONSTRUCTION - BRIDGES				
BEECH ST	AT RAVINE N OF BEECH LN	CONSTRUCTION ENGINEERING	\$174,000	HIGHLAND PARK	5	2024
		RECONSTRUCTION - BRIDGES				
BELVIDERE ST	OVER CNW RR & ILL 137	BRIDGE REPLACEMENT	\$2,700,000	WAUKEGAN	15	2024
		RECONSTRUCTION - BRIDGES				
BELVIDERE ST	OVER CNW RR & ILL 137	CONSTRUCTION ENGINEERING	\$216,000	WAUKEGAN	15	2024
		RECONSTRUCTION - BRIDGES				

#### District 1

#### **Local Highways**

Route / Street	Location	Improvements	Est. Cost	City	M	P Years
	•	TAMP Category			Pas	st Current
CASEY RD	US 45 TO ILL 21 (MILWAUKEE AVE) Miles = 2.25	RECONSTRUCTION	\$1,110,000	LIBERTYVILLE	7	2024
		RECONSTRUCTION - PAVEMENTS				
CASEY RD	US 45 TO ILL 21 (MILWAUKEE AVE)	CONSTRUCTION ENGINEERING	\$88,000	LIBERTYVILLE	7	2024
		RECONSTRUCTION - PAVEMENTS				
DEERFIELD RD	MILWAUKEE AVE TO SAUNDERS RD Miles = 2.00	ADDITIONAL LANES	\$18,093,000	RIVERWOODS	8	2024
		INITIAL CONSTRUCTION - PAVEMENTS				
DUGDALE RD	14TH ST TO ARGONNE DR Miles = 0.61	RECONSTRUCTION	\$945,000	NORTH CHICAGO	11	2025-2029
		RECONSTRUCTION - PAVEMENTS				
DUGDALE RD	14TH ST TO ARGONNE DR	CONSTRUCTION ENGINEERING	\$95,000	NORTH CHICAGO	11	2025-2029
		RECONSTRUCTION - PAVEMENTS				
EVERETT RD	AT ILL 43 (WAUKEGAN RD)	CHANNELIZATION	\$2,519,000	LAKE FOREST	6	2024
		SAFETY				

#### District 1

## **Local Highways**

Route / Street	Location	Improvements	Est. Cost	City	MY	P Years
	•	TAMP Category			Pas	t Current
FISH LAKE RD	NIPPERSINK RD TO ILL 120 Miles = 1.73	RECONSTRUCTION	\$1,364,000	VOLO	8	2024
		RECONSTRUCTION - PAVEMENTS				
FISH LAKE RD	NIPPERSINK RD TO ILL 120	CONSTRUCTION ENGINEERING	\$96,000	VOLO	8	2024
		RECONSTRUCTION - PAVEMENTS				
GREEN BAY RD	OVER UP RR 0.6 MI S OF ILL 176	BRIDGE REPLACEMENT	\$1,800,000	LAKE BLUFF	4	2025-2029
		RECONSTRUCTION - BRIDGES				
GREEN BAY RD	OVER UP RR 0.6 MI S OF ILL 176	CONSTRUCTION ENGINEERING	\$144,000	LAKE BLUFF	4	2025-2029
		RECONSTRUCTION - BRIDGES				
GREEN BAY RD	CENTRAL AVE TO CROFTRIDGE LN Miles = 0.79	RECONSTRUCTION	\$6,481,000	HIGHLAND PARK	1	2025-2029
		RECONSTRUCTION - PAVEMENTS				
GREEN BAY RD	CENTRAL AVE TO CROFTRIDGE LN	CONSTRUCTION ENGINEERING	\$660,000	HIGHLAND PARK	1	2025-2029
		RECONSTRUCTION - PAVEMENTS				

#### District 1

## **Local Highways**

Route / Street	Location	Improvements	Est. Cost	City	MYF	Years
	·	TAMP Category			Past	Current
GREEN BAY RD	CROFTRIDGE LN TO CLAVEY RD Miles = 1.20	RECONSTRUCTION	\$11,000,000	HIGHLAND PARK	7	2024
		RECONSTRUCTION - PAVEMENTS				
GREEN BAY RD	CROFTRIDGE LN TO CLAVEY RD	CONSTRUCTION ENGINEERING	\$560,000	HIGHLAND PARK	7	2024
		RECONSTRUCTION - PAVEMENTS				
GREENWOOD AVE	OVER UP RR W OF PERSHING RD	BRIDGE REPLACEMENT	\$5,800,000	WAUKEGAN	3	2024
		RECONSTRUCTION - BRIDGES				
GREENWOOD AVE	OVER UP RR W OF PERSHING RD	CONSTRUCTION ENGINEERING	\$400,000	WAUKEGAN	3	2024
		RECONSTRUCTION - BRIDGES				
LAKE RD	AT UNNAMED RAVINE N OF WOODBINE LN	BRIDGE REPLACEMENT	\$2,231,000	LAKE FOREST	11	2024
	ILLINOIS SPECIAL BRIDGE PROGRAM LOCAL PROJEC	RECONSTRUCTION - BRIDGES	ATCHING FUNDS.			

## **Local Highways**

Route / Street	Location	Improvements	Est. Cost	City	MYP Years
		TAMP Category			Past Current
LAKE RD	AT UNNAMED RAVINE N OF WOODBINE LN	CONSTRUCTION ENGINEERING	\$160,000	LAKE FOREST	11 <b>2024</b>
	ILLINOIS SPECIAL BRIDGE PROGRAM LOCAL PROJECT; (	CONTINGENT UPON LOCAL AGENCY PROVIDING N	NATCHING FUNDS.		
		RECONSTRUCTION - BRIDGES			
LAKE ST	ST PETER ST TO ILL 83 (MAIN ST) Miles = 0.37	STANDARD OVERLAY	\$300,000	ANTIOCH	21 <b>2024</b>
		REHABILITATION - PAVEMENTS			
LAKE ST	ST PETER ST TO ILL 83 (MAIN ST)	CONSTRUCTION ENGINEERING	\$22,000	ANTIOCH	3 2024
		REHABILITATION - PAVEMENTS			
ROCKLAND RD	AT DES PLAINES RIVER 1.5 MI W OF I-94	BRIDGE REPLACEMENT	\$2,890,000	LIBERTYVILLE	7 2024
		RECONSTRUCTION - BRIDGES			
ROCKLAND RD	AT DES PLAINES RIVER 1.5 MI W OF I-94	CONSTRUCTION ENGINEERING	\$347,000	LIBERTYVILLE	7 2024
		RECONSTRUCTION - BRIDGES			

#### District 1

### **Local Highways**

Route / Street	Location	Improvements	Est. Cost	City	MYP	Years
		TAMP Category			Past	Current
S GENESEE ST	AT WAUKEGAN RIVER S OF W WATER ST	P.E. (PHASE II)	\$680,000	WAUKEGAN	2	2024
		REHABILITATION - BRIDGES				
SAYTON RD	US 12 TO ROLLINS RD Miles = 0.43	STANDARD OVERLAY	\$560,000	FOX LAKE	8	2024
		REHABILITATION - PAVEMENTS				
SAYTON RD	US 12 TO ROLLINS RD	CONSTRUCTION ENGINEERING	\$27,000	FOX LAKE	8	2024
		REHABILITATION - PAVEMENTS				
SPRUCEWOOD LN LAKE SHORE DR	SPRUCEWOOD LN: ROLLING RIDGE LN TO LAKE SHORE DR; LAKE SHORE DR: SPRUCEWOOD LN TO BECK RD Miles = 0.64	RECONSTRUCTION	\$4,000,000	LINDENHURST	1	2024
		RECONSTRUCTION - PAVEMENTS				
SPRUCEWOOD LN LAKE SHORE DR	SPRUCEWOOD LN: ROLLING RIDGE LN TO LAKE SHORE DR; LAKE SHORE DR: SPRUCEWOOD LN TO BECK RD	CONSTRUCTION ENGINEERING	\$207,000	LINDENHURST	1	2024
		RECONSTRUCTION - PAVEMENTS				

#### District 1

#### **Local Highways**

AT RAVINE 0.1 MI S OF BLOOM ST	P.E. (PHASE II)  RECONSTRUCTION - BRIDGES	\$248,000	HIGHLAND PARK	<b>Pas</b>	Current
AT RAVINE 0.1 MI S OF BLOOM ST		\$248,000	HIGHLAND PARK	3	2024
	DECONSTRUCTION PRINCES				2024
	RECONSTRUCTION - BRIDGES				
AT RAVINE 0.1 MI S OF BLOOM ST	BRIDGE REPLACEMENT	\$2,520,000	HIGHLAND PARK	3	2024
	RECONSTRUCTION - BRIDGES				
AT RAVINE 0.1 MI S OF BLOOM ST	CONSTRUCTION ENGINEERING	\$251,000	HIGHLAND PARK	3	2024
	RECONSTRUCTION - BRIDGES				
WESTERN AVE TO SHERIDAN RD Miles = 0.31	STANDARD OVERLAY	\$390,000	HIGHWOOD	2	2025-2029
	REHABILITATION - PAVEMENTS				
WESTERN AVE TO SHERIDAN RD	CONSTRUCTION ENGINEERING	\$12,000	HIGHWOOD	2	2025-2029
	REHABILITATION - PAVEMENTS				
	AT RAVINE 0.1 MI S OF BLOOM ST  WESTERN AVE TO SHERIDAN RD Miles = 0.31	AT RAVINE 0.1 MI S OF BLOOM ST  CONSTRUCTION ENGINEERING  RECONSTRUCTION - BRIDGES  WESTERN AVE TO SHERIDAN RD Miles = 0.31  REHABILITATION - PAVEMENTS  WESTERN AVE TO SHERIDAN RD CONSTRUCTION ENGINEERING	RECONSTRUCTION - BRIDGES  AT RAVINE 0.1 MI S OF BLOOM ST  CONSTRUCTION ENGINEERING \$251,000  RECONSTRUCTION - BRIDGES  WESTERN AVE TO SHERIDAN RD  STANDARD OVERLAY \$390,000  REHABILITATION - PAVEMENTS  WESTERN AVE TO SHERIDAN RD  CONSTRUCTION ENGINEERING \$12,000	RECONSTRUCTION - BRIDGES  AT RAVINE 0.1 MI S OF BLOOM ST  CONSTRUCTION ENGINEERING \$251,000 HIGHLAND PARK  RECONSTRUCTION - BRIDGES  WESTERN AVE TO SHERIDAN RD  STANDARD OVERLAY \$390,000 HIGHWOOD  REHABILITATION - PAVEMENTS  WESTERN AVE TO SHERIDAN RD  CONSTRUCTION ENGINEERING \$12,000 HIGHWOOD	AT RAVINE 0.1 MI S OF BLOOM ST  CONSTRUCTION ENGINEERING  RECONSTRUCTION - BRIDGES  WESTERN AVE TO SHERIDAN RD  STANDARD OVERLAY  REHABILITATION - PAVEMENTS  WESTERN AVE TO SHERIDAN RD  CONSTRUCTION ENGINEERING  \$12,000 HIGHWOOD 2

## Local Highways

Route / Street	Location	Improvements	Est. Cost	City	M)	P Years
		TAMP Category			Pas	st Current
ALLENDALE RD	AT NIPPERSINK CREEK 0.4 MI E OF ILL 47	BRIDGE REPLACEMENT	\$2,000,000	GREENWOOD	4	2024
		RECONSTRUCTION - BRIDGES				
BULL VALLEY RD	CURRAN RD TO CRYSTAL LAKE RD Miles = 0.71	STANDARD OVERLAY	\$302,000	MC HENRY	1	2024
		REHABILITATION - PAVEMENTS				
BULL VALLEY RD	CURRAN RD TO CRYSTAL LAKE RD	CONSTRUCTION ENGINEERING	\$20,000	MC HENRY	1	2024
		REHABILITATION - PAVEMENTS				
BUNKER HILL RD	AT DRAINAGE DITCH 1.8 MI W OF ILL 23 & RUSH CREEK 0.8 MI W OF ILL 23	P.E. (PHASE II)	\$240,000		2	2024
		RECONSTRUCTION - BRIDGES				
BUNKER HILL RD	AT DRAINAGE DITCH 1.8 MI W OF ILL 23 & RUSH CREEK 0.8 MI W OF ILL 23	BRIDGE REPLACEMENT	\$4,000,000		2	2025-2029
		RECONSTRUCTION - BRIDGES				
CENTER ST	STREAM N OF CIRCLE AVE	BRIDGE SUPERSTRUCTURE REPLACE	\$390,000	PORT BARRINGTON	1	2025-2029
		REHABILITATION - BRIDGES				

## Local Highways

Route / Street	Location	Improvements	Est. Cost	City	MYF	P Years
		TAMP Category			Past	Current
CENTER ST	STREAM N OF CIRCLE AVE	CONSTRUCTION ENGINEERING	\$56,000	PORT BARRINGTON	1	2025-2029
		REHABILITATION - BRIDGES				
DIGGINS ST	LAWRENCE RD TO FRONT ST Miles = 1.07	STANDARD OVERLAY	\$475,000	HARVARD	2	2025-2029
		REHABILITATION - PAVEMENTS				
DIGGINS ST	LAWRENCE RD TO FRONT ST	CONSTRUCTION ENGINEERING	\$43,000	HARVARD	2	2025-2029
		REHABILITATION - PAVEMENTS				
FLAT IRON RD	AT MOKELER CREEK 0.4 MI S OF ILL 173	BRIDGE REPLACEMENT	\$1,000,000	HARVARD	4	2024
		RECONSTRUCTION - BRIDGES				
HARMONY RD	AT COON CREEK 0.3 MI E OF PAYNE RD	BRIDGE SUPERSTRUCTURE REPLACE	\$2,500,000		4	2024
		REHABILITATION - BRIDGES				

#### District 1

## Local Highways

Route / Street	Location	Improvements	Est. Cost	City	MY	P Years
		TAMP Category			Past	Current
HOWE RD WONDER LAKE RD	HOWE RD: WCL OF GREENWOOD TO ECL OF GREENWOOD; WONDER LAKE RD: HOWE RD TO WHITE OAKS RD	P.E. (PHASE II)	\$21,000	GREENWOOD	1	2024
		RECONSTRUCTION - PAVEMENTS				
HOWE RD WONDER LAKE RD	HOWE RD: WCL OF GREENWOOD TO ECL OF GREENWOOD; WONDER LAKE RD: HOWE RD TO WHITE OAKS RD Miles = 1.29	RECONSTRUCTION	\$380,000	GREENWOOD	1	2024
		RECONSTRUCTION - PAVEMENTS				
HOWE RD WONDER LAKE RD	HOWE RD: WCL OF GREENWOOD TO ECL OF GREENWOOD; WONDER LAKE RD: HOWE RD TO WHITE OAKS RD	CONSTRUCTION ENGINEERING	\$21,000	GREENWOOD	1	2024
		RECONSTRUCTION - PAVEMENTS				
JOHNSBURG RD	AT DUTCH CREEK E OF RIVERSIDE DR	P.E. (PHASE II)	\$160,000	JOHNSBURG	2	2024
		REHABILITATION - BRIDGES				
JOHNSON RD THAYER RD	JOHNSON RD: AT NIPPERSINK CREEK 0.1 MI S OF O'BRIEN RD; THAYER RD: AT NIPPERSINK CREEK 0.2 MI W OF ILL 47	BRIDGE REPLACEMENT	\$2,400,000		5	2025-2029
		RECONSTRUCTION - BRIDGES				

## Local Highways

Route / Street	Location	Improvements	Est. Cost	City		P Years
		TAMP Category			Pas	t Current
LAKEVIEW DR	AT ISLAND LAKE N OF ILL 176	BRIDGE REPLACEMENT	\$1,300,000	ISLAND LAKE	12	2024
		RECONSTRUCTION - BRIDGES				
LAKEVIEW DR	AT ISLAND LAKE N OF ILL 176	CONSTRUCTION ENGINEERING	\$40,000	ISLAND LAKE	12	2024
		RECONSTRUCTION - BRIDGES				
MARENGO RD	AIRPORT RD TO ILL 23	P.E. (PHASE II)	\$90,000	HARVARD	1	2025-2029
		REHABILITATION - PAVEMENTS				
MARENGO RD	AIRPORT RD TO ILL 23 Miles = 1.01	STANDARD OVERLAY	\$1,500,000	HARVARD	1	2025-2029
		REHABILITATION - PAVEMENTS				
MARENGO RD	AIRPORT RD TO ILL 23	CONSTRUCTION ENGINEERING	\$120,000	HARVARD	1	2025-2029
		REHABILITATION - PAVEMENTS				
MELODY LN	AT SILVER CREEK 0.1 MI W OF ILL 47	BRIDGE REPLACEMENT	\$1,000,000	WOODSTOCK	4	2024
		RECONSTRUCTION - BRIDGES				

## Local Highways

Route / Street	Location	Improvements	Est. Cost	City		P Years
		TAMP Category			Pas	t Current
MELODY LN	AT SILVER CREEK 0.1 MI W OF ILL 47	CONSTRUCTION ENGINEERING	\$124,000	WOODSTOCK	4	2024
		RECONSTRUCTION - BRIDGES				
PAULSON RD	AT N BRANCH KISHWAUKEE RIVER 0.6 MI N OF US 14	P.E. (PHASE II)	\$120,000		2	2024
		RECONSTRUCTION - BRIDGES				
PAULSON RD	AT N BRANCH KISHWAUKEE RIVER 0.6 MI N OF US 14	BRIDGE REPLACEMENT	\$1,500,000		2	2025-2029
		RECONSTRUCTION - BRIDGES				
PROSPECT ST	ILL 176 TO US 20 Miles = 0.77	RECONSTRUCTION	\$2,000,000	MARENGO	2	2024
		RECONSTRUCTION - PAVEMENTS				
PROSPECT ST	ILL 176 TO US 20	CONSTRUCTION ENGINEERING	\$160,000	MARENGO	2	2024
		RECONSTRUCTION - PAVEMENTS				
RIVERSIDE DR	JOHNSBURG RD TO RUNNING BROOK FARM BLVD Miles = 0.88	STANDARD OVERLAY	\$2,249,000	JOHNSBURG	2	2024
		REHABILITATION - PAVEMENTS				

# Local Highways

Route / Street	Location	Improvements	Est. Cost	City	MY	P Years
		TAMP Category			Pas	t Current
RIVERSIDE DR	JOHNSBURG RD TO RUNNING BROOK FARM BLVD	CONSTRUCTION ENGINEERING	\$101,000	JOHNSBURG	2	2024
		REHABILITATION - PAVEMENTS				
W SOLON RD	AT N BRANCH NIPPERSINK CREEK 0.5 MI E OF ILL 31	BRIDGE SUPERSTRUCTURE REPLACE	\$4,270,000		4	2025-2029
		REHABILITATION - BRIDGES				
WINN RD	ILL 173 TO MAIN ST	PEDESTRIAN UNDERPASS	\$1,513,000	SPRING GROVE	2	2024
		MISCELLANEOUS IMPROVEMENTS				
WINN RD	ILL 173 TO MAIN ST	CONSTRUCTION ENGINEERING	\$120,000	SPRING GROVE	2	2024
		MISCELLANEOUS IMPROVEMENTS				

#### District 1

#### **Local Highways**

Route / Street	Location	Improvements	Est. Cost	City	MY	P Years
•		TAMP Category			Pas	st Current
ILL 7	LINCOLN ST TO SUMMIT DR	WIDENING EXISTING PAVEMENT	\$7,100,000	LOCKPORT	3	2024
		MISCELLANEOUS IMPROVEMENTS				
ILL 7	LINCOLN ST TO SUMMIT DR	CONSTRUCTION ENGINEERING	\$368,000	LOCKPORT	3	2024
		MISCELLANEOUS IMPROVEMENTS				
ILL 50 CICERO AVE	UNIVERSITY PKWY TO MONEE NCL	LIGHTING	\$1,000,000	UNIVERSITY PARK	9	2025-2029
		MISCELLANEOUS IMPROVEMENTS				
ILL 50 CICERO AVE	UNIVERSITY PKWY TO MONEE NCL	CONSTRUCTION ENGINEERING	\$50,000	UNIVERSITY PARK	9	2025-2029
		MISCELLANEOUS IMPROVEMENTS				
		IMIGGEED WEGGG IMI NOVEMENTO				
87TH ST	AT SPRINGBROOK CREEK E OF SPRINGBROOK DR	P.E. (PHASE II)	\$114,000	NAPERVILLE	3	2024
		RECONSTRUCTION - BRIDGES				
		321121112211211 21112 020				
87TH ST	AT SPRINGBROOK CREEK E OF SPRINGBROOK DR	BRIDGE REPLACEMENT	\$1,720,000	NAPERVILLE	3	2025-2029
		RECONSTRUCTION - BRIDGES				

## **Local Highways**

Route / Street	Location	Improvements	Est. Cost	City	MYP Years
		TAMP Category			Past Current
87TH ST	AT SPRINGBROOK CREEK E OF SPRINGBROOK DR	CONSTRUCTION ENGINEERING	\$138,000	NAPERVILLE	3 2025-2029
		RECONSTRUCTION - BRIDGES			
143RD ST	ILL 59 TO ILL 126 Miles = 0.96	NEW CONSTRUCTION	\$43,898,000	PLAINFIELD	12 <b>2024</b>
	ILLINOIS COMPETITIVE FREIGHT PROGRAM PROJECT.	INITIAL CONSTRUCTION - PAVEMENTS			
143RD ST	ILL 59 TO ILL 126	CONSTRUCTION ENGINEERING	\$3,729,000	PLAINFIELD	2 2024
		INITIAL CONSTRUCTION - PAVEMENTS			
151ST ST	CEDAR RD TO BELL RD	P.E. (PHASE II)	\$387,000	HOMER GLEN	2 2024
		RECONSTRUCTION - PAVEMENTS			
151ST ST	CEDAR RD TO BELL RD Miles = 2.51	RECONSTRUCTION	\$9,483,000	HOMER GLEN	1 2025-2029
		RECONSTRUCTION - PAVEMENTS			

## **Local Highways**

Route / Street	Location	Improvements	Est. Cost	City	MYF	P Years
		TAMP Category			Past	Current
151ST ST	CEDAR RD TO BELL RD	CONSTRUCTION ENGINEERING	\$760,000	HOMER GLEN	1	2025-2029
		RECONSTRUCTION - PAVEMENTS				
ABE ST	AT SPRING CREEK 0.3 MI N OF JACKSON ST	BRIDGE REPLACEMENT	\$2,500,000	JOLIET	9	2024
		RECONSTRUCTION - BRIDGES				
ABE ST	AT SPRING CREEK 0.3 MI N OF JACKSON ST	CONSTRUCTION ENGINEERING	\$200,000	JOLIET	9	2024
		RECONSTRUCTION - BRIDGES				
BOUGHTON RD	SCHMIDT RD TO ASPEN DR Miles = 0.83	RECONSTRUCTION	\$7,040,000	BOLINGBROOK	1	2024
		RECONSTRUCTION - PAVEMENTS				
EASTERN AVE	BAKER RD TO NORTH ST Miles = 2.00	ADDITIONAL LANES	\$5,300,000	MANHATTAN	1	2025-2029
		INITIAL CONSTRUCTION - PAVEMENTS				
EASTERN AVE	BAKER RD TO NORTH ST	CONSTRUCTION ENGINEERING	\$344,000	MANHATTAN	1	2025-2029
		INITIAL CONSTRUCTION - PAVEMENTS				

## **Local Highways**

Route / Street	Location	Improvements	Est. Cost	City	MYP Years
		TAMP Category			Past Current
ESSINGTON RD	BLACK RD TO US 52 Miles = 1.00	DESIGNED OVERLAY	\$3,761,000	JOLIET	3 2025-2029
		REHABILITATION - PAVEMENTS			
ESSINGTON RD	BLACK RD TO US 52	CONSTRUCTION ENGINEERING	\$451,000	JOLIET	3 2025-2029
		REHABILITATION - PAVEMENTS			
EXCHANGE ST	CRETE RD TO ILL 394	P.E. (PHASE II)	\$25,000	CRETE	12 <b>2024</b>
		RECONSTRUCTION - PAVEMENTS			
EXCHANGE ST	CRETE RD TO ILL 394 Miles = 1.60	RECONSTRUCTION	\$883,000	CRETE	12 2025-2029
		RECONSTRUCTION - PAVEMENTS			
EXCHANGE ST	CRETE RD TO ILL 394	CONSTRUCTION ENGINEERING	\$37,000	CRETE	12 2025-2029
		RECONSTRUCTION - PAVEMENTS			

#### District 1

### **Local Highways**

Route / Street	Location	Improvements	Est. Cost	City	MYP	Years
		TAMP Category			Past	Current
FARRELL RD	AT SPRING CREEK	BRIDGE REPLACEMENT	\$1,018,000	JOLIET LOCKPORT	7	2024
	ILLINOIS SPECIAL BRIDGE PROGRAM LOCAL PROJECT; CO	ONTINGENT UPON LOCAL AGENCY PROVIDING M	ATCHING FUNDS.			
		RECONSTRUCTION - BRIDGES				
FARRELL RD	AT SPRING CREEK	CONSTRUCTION ENGINEERING	\$58,000	JOLIET LOCKPORT	7	2024
	ILLINOIS SPECIAL BRIDGE PROGRAM LOCAL PROJECT; CO	ONTINGENT UPON LOCAL AGENCY PROVIDING M	IATCHING FUNDS.			
		RECONSTRUCTION - BRIDGES	]			
GOULD ST	PENFIELD ST TO INDIANA AVE Miles = 0.12	STANDARD OVERLAY	\$200,000	BEECHER	3	2024
		REHABILITATION - PAVEMENTS				
GOULD ST	PENFIELD ST TO INDIANA AVE	CONSTRUCTION ENGINEERING	\$16,000	BEECHER	3	2024
		REHABILITATION - PAVEMENTS				
KANKAKEE ST	AT FORKED CREEK 0.3 MI N OF ILL 53	BRIDGE REPLACEMENT	\$994,000	WILMINGTON	12	2024
		RECONSTRUCTION - BRIDGES				

### **Local Highways**

Route / Street	Location	Improvements	Est. Cost	City		P Years
		TAMP Category			Pas	t Current
KANKAKEE ST	AT FORKED CREEK 0.3 MI N OF ILL 53	CONSTRUCTION ENGINEERING	\$48,000	WILMINGTON	11	2024
		RECONSTRUCTION - BRIDGES				
MONEE-MANHATTAN RD	HAMILTON AVE TO CLEVELAND AVE	CHANNELIZATION	\$2,490,000	MONEE	8	2024
		SAFETY				
MONEE-MANHATTAN RD	HAMILTON AVE TO CLEVELAND AVE	CONSTRUCTION ENGINEERING	\$210,000	MONEE	8	2024
		SAFETY				
SEIL RD	RAVEN RD TO FR RD Miles = 0.40	RECONSTRUCTION BRIDGE REPLACEMENT	\$9,400,000	SHOREWOOD	2	2024
		RECONSTRUCTION - PAVEMENTS				
SEIL RD	RAVEN RD TO FR RD	CONSTRUCTION ENGINEERING	\$528,000	SHOREWOOD	2	2024
		RECONSTRUCTION - PAVEMENTS				
SHEPLEY RD	AT DUPAGE RIVER 0.5 MI SE OF RIVER RD	P.E. (PHASE II)	\$170,000		2	2025-2029
		RECONSTRUCTION - BRIDGES				

## **Local Highways**

#### **WILL COUNTY**

Route / Street	Location	Improvements	Est. Cost	City	MYP Years
		TAMP Category			Past Current
SHEPLEY RD	AT DUPAGE RIVER 0.5 MI SE OF RIVER RD	BRIDGE REPLACEMENT	\$2,000,000		4 2025-2029
		RECONSTRUCTION - BRIDGES			
SHEPLEY RD	AT DUPAGE RIVER 0.5 MI SE OF RIVER RD	CONSTRUCTION ENGINEERING	\$140,000		4 2025-2029
		RECONSTRUCTION - BRIDGES	]		
SMITH RD	AT LONG RUN CREEK 0.3 MI S OF 135TH ST	BRIDGE REPLACEMENT	\$2,106,000		8 <b>2024</b>
	ILLINOIS SPECIAL BRIDGE PROGRAM LOCAL PROJECT,	RECONSTRUCTION - BRIDGES	NATCHING FUNDS.		
THEODORE ST	AT ROCK RUN CREEK 1.5 MI E OF I-55	BRIDGE REPLACEMENT	\$2,000,000	JOLIET	4 2024
		RECONSTRUCTION - BRIDGES	]		
THEODORE ST	AT ROCK RUN CREEK 1.5 MI E OF I-55	CONSTRUCTION ENGINEERING	\$160,000	JOLIET	4 2024
		RECONSTRUCTION - BRIDGES	]		

#### District 1

## **Local Highways**

#### **DISTRICT-WIDE**

Route / Street	Location	Improvements	Est. Cost	City	MYP Years
		TAMP Category			Past Current
VARIOUS	DISTRICTWIDE CMAQ PROJECTS	MISCELLANEOUS PROJECTS	\$136,654,000		6 2024
		MISCELLANEOUS IMPROVEMENTS			
VARIOUS	DISTRICTWIDE CMAQ PROJECTS	MISCELLANEOUS PROJECTS	\$409,311,000		5 2025-2029
		MISCELLANEOUS IMPROVEMENTS			

# **DISTRICT OVERVIEW** FY 2024-2029



## **DISTRICT 2**

**1,606** MILES OF HIGHWAYS



836 BRIDGES



**10.1 MILLION** 

MILES OF TRAVEL DAILY



\$1.7 BILLION

FOR IMPROVEMENTS DURING FY 2024-2029

## **MAJOR DISTRICT HIGHWAY** PROJECTS BY COUNTY

#### **CARROLL**

Illinois 84: \$4.6 million for resurfacing on 10.4 miles from 0.2 mile north of Doty Road south of Savanna to the Whiteside County line.

#### **HENRY**

I-80: \$20.6 million for resurfacing 3 miles, a new bridge deck and other bridge work from Rock River to U.S. 6, as well as a bridge deck overlay and other bridge work over the Rock River and the Iowa Interstate Railroad north of U.S. 6.

#### JO DAVIESS

- U.S. 20: \$28.9 million for reconstruction of 4.1 miles, bridge replacement, horizontal and vertical realignment, culvert replacement, culvert removal, new culvert, truck-climbing lane, land acquisition and construction engineering from 0.2 mile west of Logemann Road to Rush Street in Stockton.
- **U.S. 20:** \$15.2 million for reconstruction of 2.7 miles, engineering for contract plans, land acquisition, utility adjustments and construction engineering from 0.1 mile east of Illinois 78(N) to 0.2 mile west of the Stephenson County line.

#### LEE

**U.S. 30:** \$3.4 million for resurfacing and patching on 7.4 miles from Illinois 251 to the DeKalb County line.

#### **ROCK ISLAND**

- I-80: \$287.5 million to replace bridge over the Mississippi River. Illinois will lead the project, with Iowa sharing equally in the costs.
- 27th Street: \$57.7 million for bridge replacement at the Rock River, a bridge rehabilitation over I-280, reconstruction of 0.7 mile and other improvements from 52nd Avenue to Airport Road in Moline.
- Illinois 84/92: \$13.5 million for reconstruction of 1.4 miles, ADA improvements, traffic signal replacement and other improvements from Illinois 84(N) to Illinois 5.

#### **STEPHENSON**

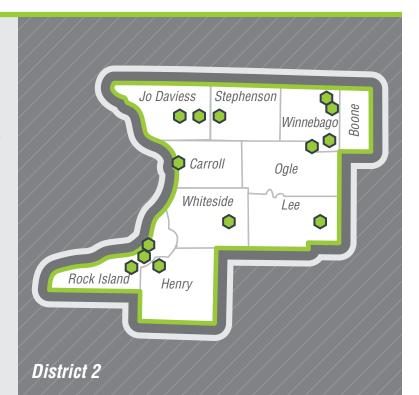
U.S. 20/Illinois 73: \$11 million for reconstruction of 1.9 miles, intersection reconstruction, turning lanes, traffic signal installation, new culvert, culvert replacement, utility adjustments and construction engineering from 0.4 mile west of Illinois 73 to 1 mile east (Rees Road) and from 0.4 mile north to 0.2 mile south of U.S. 20.

#### WHITESIDE

I-88: \$18.2 million for resurfacing and patching on 8 miles and construction engineering from Elkhorn Creek 0.1 mile west of U.S. 30 Spur to U.S. 30 0.4 mile west of the Lee County line.

#### WINNEBAGO

- I-39/U.S. 20/Harrison Avenue: \$286 million for bridge replacement, reconstruction and additional lanes on 6.4 miles from Blackhawk Road to I-90, I-39 to Kishwaukee River and Bell School Road to I-39.
- Illinois 2: \$92.1 million for reconstruction of 10.6 miles, bridge replacement and culvert replacement from Illinois 72 in Byron to Beltline Road south of Rockford.
- Illinois 2: \$30.3 million to replace the Illinois 2 bridge over the Rock River in Rockton.
- Illinois 251: \$13.8 million to replace bridges over the Union Pacific Railroad and Rockton Road in Roscoe.





Route / Street	Location	Improvements	Est. Cost	County	MYP Years
	•	TAMP Category			Past Current
I 39 US 51	LEE CO LINE TO 0.4 MI N OF BAXTER RD Miles = 19.51	ULTRA-THIN BND WR COURSE	\$7,000,000	OGLE WINNEBAGO	1 2025-2029
		PRESERVATION - PAVEMENTS			
I 39 US 51	OVER I-88 IN ROCHELLE	BRIDGE NEW DECK BRIDGE REHABILITATION	\$4,000,000	OGLE	2 2025-2029
		REHABILITATION - BRIDGES	]	Structure Information	
			*	Str Number         AADT           0710062         10,250           0710063         10,250	Truck Pct NHS 36 Y 36 Y
I 39 US 51	OVER I-88 IN ROCHELLE	P.E. (PHASE II)	\$400,000	OGLE	2 2025-2029
		REHABILITATION - BRIDGES			
I 39	UP RR 0.7 MI S OF ILL 38	BRIDGE DECK OVERLAY BRIDGE DECK REPAIRS BRIDGE REPAIR BRIDGE JOINT REPLACE/REPAIR	\$1,200,000	OGLE	3 2025-2029
		PRESERVATION - BRIDGES			
I 39	UP RR 0.7 MI S OF ILL 38	SLOPE STABILIZATION	\$1,200,000	OGLE	3 2025-2029
		MAINTENANCE - PAVEMENTS			

#### Otata III albumana

State	Hig	hways
-------	-----	-------

Route / Street	Location	Improvements	Est. Cost	County	MYP Years
	•	TAMP Category		•	Past Current
I 39	UP RR 0.7 MI S OF ILL 38	RR ENGINEERING	\$25,000	OGLE	3 2025-2029
		PRESERVATION - BRIDGES			
I 39	UP RR 0.7 MI S OF ILL 38	P.E. (PHASE II)	\$300,000	OGLE	3 2025-2029
		PRESERVATION - BRIDGES			
I 39	UP RR 0.7 MI S OF ILL 38	LAND ACQUISITION	\$100,000	OGLE	3 2025-2029
		PRESERVATION - BRIDGES			
I 39	ILL 38 INTCHG E OF ROCHELLE	BRIDGE NEW DECK INTERCHANGE RECONSTRUCTION	\$7,200,000	OGLE	5 2025-2029
		REHABILITATION - BRIDGES		Structure Information Str Number AADT 0710058 8,500	Truck Pct NHS 24 Y
I 39 US 51	UP RR & ILL 72	BRIDGE DECK REPAIRS BRIDGE REPAIR BRIDGE JOINT REPLACE/REPAIR BRIDGE DECK OVERLAY PRESERVATION - BRIDGES	\$2,500,000	OGLE	2 2025-2029

Route / Street	Location	Improvements	Est. Cost	County		Years
		TAMP Category			Past	Current
I 39	AT BAXTER RD (OVERHEAD) 1 MI N OF OGLE CO LINE	BRIDGE DECK OVERLAY BRIDGE DECK REPAIRS BRIDGE REPAIR BRIDGE JOINT REPLACE/REPAIR	\$1,450,000	WINNEBAGO	2 2	025-2029
		PRESERVATION - BRIDGES				
I 39	KISHWAUKEE RIVER 0.8 MI S OF BLACKHAWK RD	BRIDGE CLEANING	\$16,000	WINNEBAGO	2	2024
	[	PRESERVATION - BRIDGES				
I 39 US 20 ROCKFORD BYP	I-39: 0.8 MI N OF BLACKHAWK RD TO 0.3 MI E OF MULFORD RD & US 20: 0.6 MI W OF MULFORD RD TO I-39 Miles = 1.97	RECONSTRUCTION BRIDGE REPLACEMENT INTERCHANGE RECONSTRUCTION	\$41,872,000	WINNEBAGO	4	2024
Roadway Information		RECONSTRUCTION - PAVEMENTS		Structure Information		
	ck Pct NHS 32.8 Y			<u>Str Number AADT</u> 1010131 5,400	Truck Po	t NHS N
1.97 31,300 3	02.0 I			1010131 5,400 1010139 12,050	36	Y
				1010139 12,000	20	Y
I 39 US 20 ROCKFORD BYP	I-39: 0.8 MI N OF BLACKHAWK RD TO 0.3 MI E OF MULFORD RD & US 20: 0.6 MI W OF MULFORD RD TO I-39 Miles = 0.01	ADDITIONAL LANES	\$27,804,000	WINNEBAGO	2	2024
		INITIAL CONSTRUCTION - PAVEMENTS				

Route / Street	Location	Improvements	Est. Cost	County	MYP	
		TAMP Category			Past C	Current
I 39 US 20 ROCKFORD BYP	I-39: 0.8 MI N OF BLACKHAWK RD TO 0.3 MI E OF MULFORD RD & US 20: 0.6 MI W OF MULFORD RD TO I-39	BRIDGE REPLACEMENT	\$19,055,000	WINNEBAGO	2	2024
		RECONSTRUCTION - BRIDGES		Structure Information		
				<u>Str Number AADT</u> 1010136 12,050	Truck Pct 36	NHS Y
				1010136 12,050	36	Ϋ́
I 39 US 20 ROCKFORD BYP	I-39: 0.8 MI N OF BLACKHAWK RD TO I-90 & US 20: I-39 TO 0.3 MI E OF KISHWAUKEE RIVER & HARRISON AVE: BELL SCHOOL RD TO I-39	UTILITY ADJUSTMENT	\$4,000,000	WINNEBAGO	4	2024
		RECONSTRUCTION - PAVEMENTS				
I 39 US 20 ROCKFORD BYP	I-39: 0.8 MI N OF BLACKHAWK RD TO 0.3 MI E OF MULFORD RD & US 20: 0.6 MI W OF MULFORD RD TO I-39	CONSTRUCTION ENGINEERING	\$7,825,000	WINNEBAGO	2	2024
		RECONSTRUCTION - PAVEMENTS				
I 39 US 20 ROCKFORD BYP	I-39: 0.8 MI N OF BLACKHAWK RD TO 0.3 MI E OF MULFORD RD & US 20: 0.6 MI W OF MULFORD RD TO I-39	CONSTRUCTION ENGINEERING	\$2,425,000	WINNEBAGO	2 20	25-2029
		RECONSTRUCTION - PAVEMENTS				

Location	Improvements	Est. Cost	County	MYP Years
•	TAMP Category		•	Past Current
I-39: 0.8 MI N OF BLACKHAWK RD TO I-90 & US 20: I-39 TO 0.3 MI E OF KISHWAUKEE RIVER & HARRISON AVE: BELL SCHOOL RD TO I-39	P.E. PROJECT MANAGERS	\$1,250,000	WINNEBAGO	2 <b>2024</b>
	RECONSTRUCTION - BRIDGES			
I-39: 0.8 MI N OF BLACKHAWK RD TO I-90 & US 20: I-39 TO 0.3 MI E OF KISHWAUKEE RIVER & HARRISON AVE: BELL SCHOOL RD TO I-39	P.E. PROJECT MANAGERS	\$2,000,000	WINNEBAGO	2 2025-2029
	RECONSTRUCTION - BRIDGES			
I-39 RAMP (NB) TO US 20 (WB)	BRIDGE DECK OVERLAY BRIDGE DECK REPAIRS BRIDGE REPAIR BRIDGE JOINT REPLACE/REPAIR PRESERVATION - BRIDGES	\$950,000	WINNEBAGO	2 2025-2029
0.3 MI E OF MULFORD RD TO 0.2 MI N OF HARRISON AVE	BRIDGE REPLACEMENT	\$41,250,000	WINNEBAGO	4 2025-2029
	RECONSTRUCTION - BRIDGES		Structure Information           Str Number         AADT           1010067         26,100           1010068         26,100           1010069         26,100           1010070         26,100	Truck Pct NHS 25 Y
	I-39: 0.8 MI N OF BLACKHAWK RD TO I-90 & US 20: I-39 TO 0.3 MI E OF KISHWAUKEE RIVER & HARRISON AVE: BELL SCHOOL RD TO I-39  I-39: 0.8 MI N OF BLACKHAWK RD TO I-90 & US 20: I-39 TO 0.3 MI E OF KISHWAUKEE RIVER & HARRISON AVE: BELL SCHOOL RD TO I-39  I-39 RAMP (NB) TO US 20 (WB)	I-39: 0.8 MI N OF BLACKHAWK RD TO I-90 & US 20: I-39 TO 0.3 MI E OF KISHWAUKEE RIVER & HARRISON AVE: BELL SCHOOL RD TO I-39  RECONSTRUCTION - BRIDGES  I-39: 0.8 MI N OF BLACKHAWK RD TO I-90 & US 20: I-39 TO 0.3 MI E OF KISHWAUKEE RIVER & HARRISON AVE: BELL SCHOOL RD TO I-39  RECONSTRUCTION - BRIDGES  P.E. PROJECT MANAGERS  P.E. PROJECT MANAGERS  P.E. PROJECT MANAGERS  BRIDGE DECK OVERLAY BRIDGE DECK OVERLAY BRIDGE DECK REPAIRS BRIDGE DECK REPAIRS BRIDGE JOINT REPLACE/REPAIR PRESERVATION - BRIDGES  0.3 MI E OF MULFORD RD TO 0.2 MI N OF HARRISON AVE  BRIDGE REPLACEMENT  BRIDGE REPLACEMENT	I-39: 0.8 MI N OF BLACKHAWK RD TO I-90 & US 20: I-39 TO 0.3 MI E OF KISHWAUKEE RIVER & HARRISON AVE: BELL SCHOOL RD TO I-39  RECONSTRUCTION - BRIDGES  P.E. PROJECT MANAGERS \$1,250,000  RECONSTRUCTION - BRIDGES  P.E. PROJECT MANAGERS \$2,000,000  P.E. PROJECT MANAGERS \$2,000,000  RECONSTRUCTION - BRIDGES  P.E. PROJECT MANAGERS \$2,000,000  RECONSTRUCTION - BRIDGES  P.E. PROJECT MANAGERS \$2,000,000  RECONSTRUCTION - BRIDGES  PRESERVATION - BRIDGES  0.3 MI E OF MULFORD RD TO 0.2 MI N OF HARRISON BRIDGE REPAIR PRESERVATION - BRIDGES  0.3 MI E OF MULFORD RD TO 0.2 MI N OF HARRISON BRIDGE REPLACEMENT \$41,250,000	I-39: 0.8 MIN OF BLACKHAWK RD TO I-90 & US 20: I-39 TO 0.3 MIE OF KISHWAUKEE RIVER & HARRISON AVE: BELL SCHOOL RD TO I-39  RECONSTRUCTION - BRIDGES  FROM I-39  RECONSTRUCTION - BR

Route / Street	Location	Improvements	Est. Cost	County	MYP Years
	•	TAMP Category			Past Current
US 20	0.3 MI E OF MULFORD RD TO 0.2 MI N OF HARRISON AVE Miles = 2.12	RECONSTRUCTION NOISE BARRIERS BRIDGE REPLACEMENT SIGNING (NEW) LIGHTING	\$37,840,000	WINNEBAGO	2 2025-2029
Roadway Information	Det. NUS	RECONSTRUCTION - PAVEMENTS		Structure Information Str Number AADT	Truck Pct NHS
Miles AADT Truck F 2.12 50,179 26.8	Pct NHS 8 Y			1010071 14,200	42 Y
I 39 US 20 ROCKFORD BYP	0.3 MI E OF MULFORD RD TO 0.2 MI N OF HARRISON AVE Miles = 0.01	ADDITIONAL LANES ADD AUXILIARY LANES	\$13,200,000	WINNEBAGO	2 2025-2029
		INITIAL CONSTRUCTION - PAVEMENTS			
I 39 US 20 ROCKFORD BYP	0.3 MI E OF MULFORD RD TO 0.2 MI N OF HARRISON AVE	CONSTRUCTION ENGINEERING	\$13,800,000	WINNEBAGO	2 2025-2029
		RECONSTRUCTION - BRIDGES			
	I-39: HARRISON AVE TO 0.4 MI N OF HARRISON (INCLUDING INTCHG RAMPS) & US 20: I-39 TO MILL RD & HARRISON AVE: BELL SCHOOL RD TO I-39 Miles = 0.26	RECONSTRUCTION RAMP MODIFICATIONS CULVERT REPLACEMENT TRAF SIGNAL INSTALLATION	\$13,000,000	WINNEBAGO	4 2024
Roadway Information Miles AADT Truck F 0.26 28,700 41.2	Pct NHS 2 Y	RECONSTRUCTION - PAVEMENTS			

Route / Street	Location	Improvements	Est. Cost	County	MYP Years
	<del>-</del>	TAMP Category		•	Past Current
I 39	I-39: HARRISON AVE TO 0.4 MI N OF HARRISON (INCLUDING INTCHG RAMPS) & US 20: I-39 TO MILL RD & HARRISON AVE: BELL SCHOOL RD TO I-39 Miles = 0.01	ADDITIONAL LANES	\$200,000	WINNEBAGO	2 2024
		INITIAL CONSTRUCTION - PAVEMENTS			
I 39	I-39: HARRISON AVE TO 0.4 MI N OF HARRISON (INCLUDING INTCHG RAMPS) & US 20: I-39 TO MILL RD & HARRISON AVE: BELL SCHOOL RD TO I-39	CONSTRUCTION ENGINEERING	\$3,840,000	WINNEBAGO	2 2024
		RECONSTRUCTION - PAVEMENTS			
I 74 US 6	MISSISSIPPI RIVER BRIDGE	SUPER/SUBSTRUCTURE SEALING	\$700,000	ROCK ISLAND	2 <b>2024</b>
	IOWA LEAD AGENCY; ILLINOIS' SHARE OF THE COST.				
		PRESERVATION - BRIDGES			
I 74 US 6	AT 23RD AVE (OVERHEAD) IN MOLINE	BRIDGE NEW DECK	\$3,000,000	ROCK ISLAND	2 2025-2029
		REHABILITATION - BRIDGES		Structure Information	
				<u>Str Number AADT</u> 0810105 9,000	Truck Pct NHS 3 N
I 74 US 6	AT 23RD AVE (OVERHEAD) IN MOLINE	P.E. (PHASE II)	\$240,000	ROCK ISLAND	2 2025-2029
		REHABILITATION - BRIDGES			

Rout	te / Street	Location	Improvements	Est. Cost	County	M	P Years
			TAMP Category			Pas	t Current
I 74 US 6		I-74 / US 6: 0.9 MI S OF 23RD AVE (AVE OF THE CITIES) TO 0.4 MI S OF ILL 5; ILL 5: W OF 16TH ST TO 0.2 MI W OF 38TH ST; 27TH ST: 0.1 MI N OF 36TH AVE TO ILL 5 IN MOLINE	P.E. (PHASE II)	\$4,000,000	ROCK ISLAND	2	2024
		DATA DRIVEN DECISIONS PROJECT	DECONOTRUCTION DAVEMENTO	1			
			RECONSTRUCTION - PAVEMENTS				
I 74 I 280		I-74: I-280 / US 6 INTCHG TO HENRY CO LINE & I-280: MILAN BELTWAY TO I-74 / US 6 INTCHG Miles = 5.43	DESIGNED OVERLAY PATCHING COLD MILLING	\$20,000,000	ROCK ISLAND	3	2025-2029
Roadwa	y Information		REHABILITATION - PAVEMENTS				
Miles 3.33 2.10	AADT Truck F 16,300 30.8 20,800 26.1						
I 74 I 280		I-74: I-280 / US 6 INTCHG TO HENRY CO LINE & I-280: MILAN BELTWAY TO I-74 / US 6 INTCHG	CONSTRUCTION ENGINEERING	\$2,000,000	ROCK ISLAND	1	2025-2029
			REHABILITATION - PAVEMENTS	]			
I 74 I 280		OVER US 6, BN RR & TR 38 (BRIAR BLUFF RD) 1 MI SW OF GREEN ROCK	BRIDGE DECK OVERLAY BRIDGE DECK REPAIRS BRIDGE REPAIR BRIDGE JOINT REPLACE/REPAIR	\$1,100,000	HENRY	1	2025-2029
			PRESERVATION - BRIDGES	]			
I 74		DRAINAGE DITCH 2.5 MI N OF ILL 81	CULVERT REPLACEMENT	\$3,400,000	HENRY	2	2025-2029
			RECONSTRUCTION - BRIDGES	]	Structure Information Str Number AADT		Pct NHS Y
					0371162 16,200	31	Y

Route / Street	Location	Improvements	Est. Cost	County	MYP Years
		TAMP Category			Past Current
I 74	CAMP CREEK 2 MI N OF ILL 81	BRIDGE REPLACEMENT	\$3,600,000	HENRY	4 2025-2029
		RECONSTRUCTION - BRIDGES	1	Structure Information	
		REGORD TROUTION - BRIDGES		Str Number AADT	Truck Pct NHS
				0370012 8,100	31 Y
				0370011 8,100	31 Y
I 80	MISSISSIPPI RIVER, ILL 84 & RR	BRIDGE DECK REPAIRS	\$800,000	ROCK ISLAND	1 2024
	ILLINOIS LEAD AGENCY; IOWA AND ILLINOIS WILL SHARE (	COST EQUALLY.			
		MAINTENANCE - BRIDGES	]		
I 80	MISSISSIPPI RIVER, ILL 84 & RR	BRIDGE REPLACEMENT	\$245,000,000	ROCK ISLAND	5 2025-2029
	ILLINOIS LEAD AGENCY; IOWA AND ILLINOIS WILL SHARE (	COST EQUALLY.			
		RECONSTRUCTION - BRIDGES	]	Structure Information	
			1	<u>Str Number AADT</u> 0810011 32,700	Truck Pct NHS 35 Y
I 80	MISSISSIPPI RIVER, ILL 84 & RR	RR ENGINEERING	\$500,000	ROCK ISLAND	5 2025-2029
		RECONSTRUCTION - BRIDGES			

Route / Street	Location	Improvements	Est. Cost	County	MYP Years
•		TAMP Category		•	Past Current
I 80	MISSISSIPPI RIVER, ILL 84 & RR	P.E. (PHASE II)	\$17,000,000	ROCK ISLAND	5 <b>2024</b>
	ILLINOIS LEAD AGENCY; IOWA AND ILLINOIS WILL SHARE	COST EQUALLY.			
		RECONSTRUCTION - BRIDGES			
I 80	MISSISSIPPI RIVER, ILL 84 & RR	LAND ACQUISITION	\$500,000	ROCK ISLAND	5 2025-2029
		RECONSTRUCTION - BRIDGES	]		
I 80	MISSISSIPPI RIVER, ILL 84 & RR	UTILITY ADJUSTMENT	\$500,000	ROCK ISLAND	5 2025-2029
		RECONSTRUCTION - BRIDGES			
I 80	MISSISSIPPI RIVER, ILL 84 & RR	CONSTRUCTION ENGINEERING	\$24,000,000	ROCK ISLAND	5 2025-2029
	ILLINOIS LEAD AGENCY; IOWA AND ILLINOIS WILL SHARE	COST EQUALLY.			
		RECONSTRUCTION - BRIDGES			

Route / Str	eet Location	Improvements TAMP Category	Est. Cost	County	MYP Years Past Current
I 80	ROCK RIVER	BRIDGE DECK OVERLAY BRIDGE DECK REPAIRS BRIDGE REPAIR BRIDGE JOINT REPLACE/REPAIR BRIDGE PAINTING	\$4,400,000	HENRY	4 2025-2029
		MAINTENANCE - BRIDGES			
I 80	ROCK RIVER TO 0.1 MI N OF US 6 Miles = 3.04	DESIGNED OVERLAY PATCHING COLD MILLING BRIDGE NEW DECK BRIDGE REPAIR BRIDGE JOINT REPLACE/REPAIR	\$13,200,000	HENRY	8 2025-2029
Roadway Inform		REHABILITATION - PAVEMENTS		Structure Information Str Number AADT	Truck Pct NHS
1.77 23,00				0370023 10,200	37 Y
1.27 20,40	0 37.6 Y			0370024 10,200	37 Y
I 80	ROCK RIVER TO 0.1 MI N OF US 6	CONSTRUCTION ENGINEERING	\$1,834,000	HENRY	1 2025-2029
		REHABILITATION - PAVEMENTS			
I 80	IAIS RR 1.7 MI N OF JCT US 6	BRIDGE DECK OVERLAY BRIDGE DECK REPAIRS BRIDGE REPAIR BRIDGE PAINTING BRIDGE JOINT REPLACE/REPAIR	\$1,200,000	HENRY	4 2025-2029
		PRESERVATION - BRIDGES			

Rou	te / Street	Location	Improvements	Est. Cost	County	MYP Years
I 80 I 74		AT INTCHG I-74/80/280 Miles = 0.51	TAMP Category  BRIDGE REPLACEMENT  RECONSTRUCTION	\$15,300,000	HENRY	9 2025-2029
Roadwa Miles 0.26 0.25	ay Information AADT Truck P 21,700 38.3 16,204 31.3		RECONSTRUCTION - BRIDGES		Structure Information           Str Number         AADT           0370031         10,850           0370032         10,850	Truck Pct NHS 38 Y 38 Y
I 80 I 74 I 280		AT INTCHG I-74/80/280	CONSTRUCTION ENGINEERING	\$1,550,000	HENRY	1 2025-2029
			RECONSTRUCTION - BRIDGES			
I 80	I	MINERAL CREEK 2.9 MI E OF I-74	BRIDGE REPLACEMENT	\$4,000,000	HENRY	11 2025-2029
			RECONSTRUCTION - BRIDGES		Structure Information           Str Number         AADT           0370107         10,200           0370108         10,200	Truck Pct NHS 44 Y 44 Y
I 80	;	GENESEO CREEK 0.1 MI W OF ILL 82, SPRING CREEK 3.7 MI E OF ILL 82, TR 276 (1900E) 2.8 MI W OF ATKINSON RD, US 6 & IAIS RR 3.5 MI W OF ILL 78 & MUD CREEK 0.7 MI W OF ILL 78	BRIDGE DECK OVERLAY BRIDGE DECK REPAIRS BRIDGE REPAIR BRIDGE JOINT REPLACE/REPAIR	\$3,540,000	HENRY	1 2025-2029
			PRESERVATION - BRIDGES			

Route / Street	Location	Improvements	Est. Cost	County	MYP Years
		TAMP Category			Past Current
I 80	CREEK 0.6 MI SE OF ILL 78 IN ANNAWAN	CULVERT (NEW)	\$1,500,000	HENRY	2 2025-2029
		INITIAL CONSTRUCTION - BRIDGES		Structure Information Str Number AADT 0371138 17,900	Truck Pct NHS
				0371136 17,900	12 1
I 80	CREEK 0.6 MI SE OF ILL 78 IN ANNAWAN	P.E. (PHASE II)	\$150,000	HENRY	2 2025-2029
		INITIAL CONSTRUCTION - BRIDGES			
I 80	1.6 MI E OF ILL 78	CULVERT REPLACEMENT	\$2,000,000	HENRY	2 2025-2029
		RECONSTRUCTION - BRIDGES		Structure Information Str Number AADT	Truck Pct NHS
				0372005 17,900	12 Y
I 80	1.6 MI E OF ILL 78	P.E. (PHASE II)	\$200,000	HENRY	2 2025-2029
		RECONSTRUCTION - BRIDGES			
I 88	0.2 MI NE OF 122ND AVE N / FARGO RD TO 0.1 MI E OF SAND RD Miles = 3.10	STANDARD OVERLAY PATCHING	\$6,200,000	WHITESIDE	5 2025-2029
Roadway Information		REHABILITATION - PAVEMENTS			
	<u>k Pct NHS</u> 10.1 Y				

Route / Street	Location	•	Est. Cost	County	MYP Years	
		TAMP Category		•	Pas	t Current
I 88	AT CORDOVA RD (OVERHEAD) 1.7 MI N OF ROCK ISLAND CO LINE	BRIDGE DECK OVERLAY BRIDGE DECK REPAIRS BRIDGE REPAIR BRIDGE JOINT REPLACE/REPAIR	\$1,300,000	WHITESIDE	2	2025-2029
		PRESERVATION - BRIDGES				
I 88	AT ROCK CREEK 3.2 MI W OF ILL 78, BN RR 1.7 MI W OF ILL 78 & TR 136A / HENRY RD 1.5 MI W OF ILL 78 & DEER CREEK 4.6 MI E OF LYNDON RD INTCHG	BRIDGE DECK OVERLAY BRIDGE DECK REPAIRS BRIDGE REPAIR BRIDGE JOINT REPLACE/REPAIR	\$4,000,000	WHITESIDE	2	2025-2029
		PRESERVATION - BRIDGES	]			
I 88	AT ILL 78 (OVERHEAD) 2 MI W OF LYNDON	BRIDGE NEW DECK BRIDGE PAINTING	\$3,000,000	WHITESIDE	4	2025-2029
		REHABILITATION - BRIDGES	]	Structure Information	Tours	D-4 NUIC
				Str Number         AADT           0980065         2,450	13	Pct NHS N
I 88	AT ILL 78 (OVERHEAD) 2 MI W OF LYNDON	BRIDGE REPAIR BRIDGE JOINT REPLACE/REPAIR	\$1,000,000	WHITESIDE	1	2024
		MAINTENANCE - BRIDGES				
	AT MOUNT DD & ANIM OF US AS INTO IS FLICHODY		40.000.000	WUITEODE		
I 88	AT MOLINE RD 0.4 MI W OF US 30 INTCHG, ELKHORN CREEK 0.1 MI W OF US 30 INTCHG & POLO RD 2 MI E OF ILL 40	BRIDGE DECK OVERLAY BRIDGE DECK REPAIRS BRIDGE REPAIR	\$2,690,000	000 WHITESIDE	4	2025-2029
		BRIDGE JOINT REPLACE/REPAIR				
	Γ	PRESERVATION - BRIDGES	1			

Route / Street	Location	Improvements	Est. Cost	County	MYP Years
		TAMP Category			Past Current
I 88	ELKHORN CREEK 0.1 MI W OF US 30 SPUR TO US 30 0.4 MI W OF LEE CO LINE Miles = 7.95	STANDARD OVERLAY PATCHING COLD MILLING	\$16,000,000	WHITESIDE	4 2025-2029
Roadway Information		REHABILITATION - PAVEMENTS			
Miles AADT Truck I 7.95 12,885 36.	Pct NHS 4 Y				
I 88	ELKHORN CREEK 0.1 MI W OF US 30 SPUR TO US 30 0.4 MI W OF LEE CO LINE	CONSTRUCTION ENGINEERING	\$2,200,000	WHITESIDE	1 2025-2029
		REHABILITATION - PAVEMENTS			
I 88	AT US 30 SPUR (OVERHEAD) 3.5 MI W OF ROCK FALLS	BRIDGE DECK OVERLAY BRIDGE DECK REPAIRS BRIDGE REPAIR BRIDGE JOINT REPLACE/REPAIR	\$1,100,000	WHITESIDE	2 2024
		PRESERVATION - BRIDGES			
I 88	AT ILL 40 (OVERHEAD) 1 MI S OF US 30	BRIDGE DECK OVERLAY BRIDGE DECK REPAIRS BRIDGE REPAIR BRIDGE JOINT REPLACE/REPAIR	\$1,600,000	WHITESIDE	1 2024
		PRESERVATION - BRIDGES			
I 88	OVER BN RR 0.5 MI S OF US 30	BRIDGE REMOVAL/DEMOLITION	\$2,400,000	WHITESIDE	4 2025-2029
		MISCELLANEOUS IMPROVEMENTS			

Route / Street	Location	Improvements	Est. Cost	County	MYP Years
		TAMP Category			Past Current
I 88	AT US 30 (OVERHEAD)	BRIDGE DECK OVERLAY BRIDGE DECK REPAIRS BRIDGE REPAIR BRIDGE JOINT REPLACE/REPAIR	\$620,000	WHITESIDE	1 2024
		PRESERVATION - BRIDGES			
I 90	0.4 MI W OF WHEELER RD TO 0.1 MI E OF IPSEN RD	BRIDGE REPLACEMENT	\$2,500,000	BOONE	5 2025-2029
		RECONSTRUCTION - BRIDGES		Structure Information Str Number AADT	Truck Pct NHS
				0049900 6,900	14 Y
				0040004 6,900	14 Y
US 6	TURNER CREEK 0.4 MI W OF ILL 84 (N)	BRIDGE REPLACEMENT	\$1,300,000	HENRY	4 2025-2029
		RECONSTRUCTION - BRIDGES		Structure Information Str Number AADT	Truck Pct NHS
				0370077 4,550	10 N
US 6	TURNER CREEK 0.4 MI W OF ILL 84 (N)	LAND ACQUISITION	\$20,000	HENRY	4 2024
		RECONSTRUCTION - BRIDGES			
US 6	0.3 MI W TO 0.5 MI E OF OSCO RD	INTERSECTION IMPROVEMENT CULVERT REPLACEMENT	\$2,600,000	HENRY	3 2024
		SAFETY			
			-		

Route / Street	Location	Improvements	Est. Cost	County	MYP Years
		TAMP Category			Past Current
US 6	AT 1050E & 0.1 MI W	CULVERT REPLACEMENT	\$400,000	HENRY	4 2025-2029
		MISCELLANEOUS IMPROVEMENTS			
US 6	AT 1050E & 0.1 MI W	LAND ACQUISITION	\$20,000	HENRY	4 2024
		MISCELLANEOUS IMPROVEMENTS			
US 6 ILL 82	VARIOUS LOCATIONS IN GENESEO	ADA IMPROVEMENTS	\$3,500,000	HENRY	1 2025-2029
		MISCELLANEOUS IMPROVEMENTS			
US 6	ILL 82 (S) IN GENESEO TO STATE ST (ATKINSON RD) IN ATKINSON Miles = 7.52	STANDARD OVERLAY PATCHING COLD MILLING ADA IMPROVEMENTS	\$3,400,000	HENRY	2 2025-2029
Roadway Information		REHABILITATION - PAVEMENTS			
Miles         AADT         Tru           1.63         3,885           5.89         2,700	<u>ck Pct NHS</u> 9.0 N 9.3 N		'		
US 20 JULIEN DUBUQUE BRIDGE	MISSISSIPPI RIVER IN EAST DUBUQUE	BRIDGE PAINTING BRIDGE DECK OVERLAY	\$7,500,000	JO DAVIESS	3 2025-2029
DIVIDGE	IOWA LEAD AGENCY; ILLINOIS' SHARE OF THE COST.				
		PRESERVATION - BRIDGES			

Route / Stree	et		Location	Improvements	Est. Cost	County		P Years
				TAMP Category			Pas	t Current
US 20 NEW US 20 BRIDG		MISSISSIP	PI RIVER IN EAST DUBUQUE	P.E. (PHASE I)	\$4,500,000	JO DAVIESS	1	2025-2029
		IOWA LE	EAD AGENCY; ILLINOIS' SHARE OF THE COST.					
				RECONSTRUCTION - BRIDGES				
US 20 ILL 35				SAFETY IMPROVEMENTS MISCELLANEOUS STANDARD OVERLAY COLD MILLING ADA IMPROVEMENTS	\$550,000	JO DAVIESS	1	2025-2029
Roadway Informa				SAFETY	]			
Miles AADT 0.36 13,925		oct NHS Y			-			
0.27 2,491	7.8							
US 20		MI W TO 0.	I: 0.1 MI W TO FRENTRESS LAKE RD & 0.2 6 MI E OF BARGE TERMINAL RD & US 20 MI W TO 0.1 MI E OF BARGE TERMINAL RD 2	STANDARD OVERLAY INTERSECTION RECONSTN	\$8,534,000	JO DAVIESS	5	2024
Roadway Informa	ation			REHABILITATION - PAVEMENTS	]			
Miles AADT 0.12 13,400	Truck F				1			
0.23 10,900	14.0	) Y						
0.35 10,900	14.0	) Y						
0.52 10,900	14.0	) Y						
US 20		MI W TO 0.	: 0.1 MI W TO FRENTRESS LAKE RD & 0.2 6 MI E OF BARGE TERMINAL RD & US 20 MI W TO 0.1 MI E OF BARGE TERMINAL RD	CONSTRUCTION ENGINEERING	\$960,000	JO DAVIESS	2	2024
				REHABILITATION - PAVEMENTS				

Route / Street	Location	Improvements	Est. Cost	County	MYP Years
	•	TAMP Category			Past Current
US 20 ILL 84	0.1 MI N OF GOLF VIEW DR TO N OF INDUSTRIAL DR IN GALENA	P.E. (PHASE I)	\$700,000	JO DAVIESS	2 2025-2029
		RECONSTRUCTION - PAVEMENTS			
US 20 ILL 84	0.1 MI N OF GOLF VIEW DR TO N OF INDUSTRIAL DR IN GALENA	P.E. (PHASE II)	\$700,000	JO DAVIESS	1 2025-2029
		RECONSTRUCTION - PAVEMENTS			
US 20 ILL 84	0.1 MI N OF GOLF VIEW DR TO N OF INDUSTRIAL DR IN GALENA	LAND ACQUISITION	\$600,000	JO DAVIESS	1 2025-2029
		RECONSTRUCTION - PAVEMENTS			
US 20 ILL 84	0.1 MI N OF GOLF VIEW DR TO N OF INDUSTRIAL DR IN GALENA	UTILITY ADJUSTMENT	\$100,000	JO DAVIESS	1 2025-2029
		RECONSTRUCTION - PAVEMENTS			
US 20 ILL 84	0.1 MI N OF GOLF VIEW DR TO N OF INDUSTRIAL DR IN GALENA	P.E. (ROW)	\$200,000	JO DAVIESS	1 2025-2029
		RECONSTRUCTION - PAVEMENTS			
US 20 ILL 84	SMALLPOX CREEK AT GLEN HOLLOW RD 3.8 MI SE OF GALENA Miles = 0.48	BRIDGE REPLACEMENT HORIZONTAL REALIGNMENT VERTICAL REALIGNMENT	\$6,000,000	JO DAVIESS	4 2025-2029
		RECONSTRUCTION - BRIDGES		Structure Information Str Number AADT	Truck Pct NHS
				0430035 5,750	16 Y

Location	Improvements	Est. Cost	County	MYP Years
	TAMP Category			Past Current
SMALLPOX CREEK AT GLEN HOLLOW RD 3.8 MI SE OF GALENA	LAND ACQUISITION	\$150,000	JO DAVIESS	4 2025-2029
	RECONSTRUCTION - BRIDGES			
DRAINAGE 0.4 MI E OF GALENA RIDGE DR	EROSION CONTROL CULVERT REPAIR	\$175,000	JO DAVIESS	2 2025-2029
	MAINTENANCE - PAVEMENTS			
DRAINAGE 0.4 MI E OF GALENA RIDGE DR	LAND ACQUISITION	\$21,000	JO DAVIESS	1 2024
	MAINTENANCE - PAVEMENTS			
0.2 MI W OF LOGEMANN RD TO RUSH ST IN STOCKTON Miles = 4.07	RECONSTRUCTION BRIDGE REPLACEMENT HORIZONTAL REALIGNMENT VERTICAL REALIGNMENT CULVERT REPLACEMENT CULVERT REMOVAL CULVERT (NEW) TRUCK CLIMBING LANE	\$26,000,000	JO DAVIESS	19 2025-2029
on Truck Pot NHS	RECONSTRUCTION - PAVEMENTS		Structure Information Str Number AADT	Truck Pct NHS
20.9 Y			0430036 3,600	21 Y
0.2 MI W OF LOGEMANN RD TO RUSH ST IN STOCKTON	LAND ACQUISITION	\$280,000	JO DAVIESS	3 2024
	RECONSTRUCTION - PAVEMENTS			
	SMALLPOX CREEK AT GLEN HOLLOW RD 3.8 MI SE OF GALENA  DRAINAGE 0.4 MI E OF GALENA RIDGE DR  DRAINAGE 0.4 MI E OF GALENA RIDGE DR  0.2 MI W OF LOGEMANN RD TO RUSH ST IN STOCKTON Miles = 4.07  DRAINAGE 0.4 MI E OF GALENA RIDGE DR  0.2 MI W OF LOGEMANN RD TO RUSH ST IN STOCKTON MILES = 4.07	SMALLPOX CREEK AT GLEN HOLLOW RD 3.8 MI SE OF GALENA  DRAINAGE 0.4 MI E OF GALENA RIDGE DR  EROSION CONTROL CULVERT REPAIR  MAINTENANCE - PAVEMENTS  DRAINAGE 0.4 MI E OF GALENA RIDGE DR  LAND ACQUISITION  MAINTENANCE - PAVEMENTS  0.2 MI W OF LOGEMANN RD TO RUSH ST IN STOCKTON Miles = 4.07  RECONSTRUCTION BRIDGE REPLACEMENT HORIZONTAL REALIGNMENT CULVERT REPLACEMENT CULVERT REPLACEMENT CULVERT REPLACEMENT CULVERT REPLACEMENT CULVERT REPLACEMENT CULVERT REMOVAL CULVERT REMOVAL CULVERT (NEW) TRUCK CLIMBING LANE RECONSTRUCTION - PAVEMENTS  20.9 Y  0.2 MI W OF LOGEMANN RD TO RUSH ST IN STOCKTON  LAND ACQUISITION	SMALLPOX CREEK AT GLEN HOLLOW RD 3.8 MI SE  LAND ACQUISITION  RECONSTRUCTION - BRIDGES  DRAINAGE 0.4 MI E OF GALENA RIDGE DR  BRAINAGE 0.4 MI E OF GALENA RIDGE DR  DRAINAGE 0.4 MI E OF GALENA RIDGE DR  BRAINAGE 0.4 MI E OF GALENA RIDGE DR  LAND ACQUISITION  S21,000  MAINTENANCE - PAVEMENTS  DRAINAGE 0.4 MI E OF GALENA RIDGE DR  LAND ACQUISITION  \$26,000,000  BRIDGE REPLACEMENT  HORIZONTAL REALIGNMENT  VERTICAL REALIGNMENT  CULVERT REPLACEMENT  CU	TAMP Category  SMALLPOX CREEK AT GLEN HOLLOW RD 3.8 MI SE OF GALENA  RECONSTRUCTION - BRIDGES  DRAINAGE 0.4 MI E OF GALENA RIDGE DR  EROSION CONTROL CULVERT REPAIR MAINTENANCE - PAVEMENTS  DRAINAGE 0.4 MI E OF GALENA RIDGE DR  LAND ACQUISITION  S175,000  JO DAVIESS  DRAINAGE 0.4 MI E OF GALENA RIDGE DR  LAND ACQUISITION  \$21,000  JO DAVIESS  MAINTENANCE - PAVEMENTS   O.2 MI W OF LOGEMANN RD TO RUSH ST IN STOCKTON Miles = 4.07  RECONSTRUCTION BRIDGE REPLACEMENT HORIZONTAL REALIGNMENT VERTICAL REALIGNMENT CULVERT REPLACEMENT CULVERT REPLACEMENT CULVERT REPLACEMENT CULVERT REPLACEMENT CULVERT (REW) TRUCK CLIMBING LANE  RECONSTRUCTION - PAVEMENTS  STRUCTURE INFORMATION SIT Number AADT 0430036 3,600  O.2 MI W OF LOGEMANN RD TO RUSH ST IN LAND ACQUISITION \$280,000  JO DAVIESS

Route / Street	Location	Improvements	Est. Cost	County	MYP Years
		TAMP Category			Past Current
US 20	0.2 MI W OF LOGEMANN RD TO RUSH ST IN STOCKTON	CONSTRUCTION ENGINEERING	\$2,600,000	JO DAVIESS	2 2025-2029
		RECONSTRUCTION - PAVEMENTS			
US 20	0.1 MI E OF ILL 78 (N) TO 0.2 MI W OF STEPHENSON CO LINE Miles = 2.65	RECONSTRUCTION	\$12,000,000	JO DAVIESS	2 2025-2029
Roadway Information		RECONSTRUCTION - PAVEMENTS			
	<u>ck Pct NHS</u> 16.3 Y				
US 20	0.1 MI E OF ILL 78 (N) TO 0.2 MI W OF STEPHENSON CO LINE	P.E. (PHASE II)	\$1,200,000	JO DAVIESS	5 2025-2029
		RECONSTRUCTION - PAVEMENTS			
US 20	0.1 MI E OF ILL 78 (N) TO 0.2 MI W OF STEPHENSON	LAND ACQUISITION	\$675,000	JO DAVIESS	2 2025-2029
	CO LINE				
		RECONSTRUCTION - PAVEMENTS			
US 20	0.1 MI E OF ILL 78 (N) TO 0.2 MI W OF STEPHENSON CO LINE	UTILITY ADJUSTMENT	\$100,000	JO DAVIESS	2 2025-2029
		RECONSTRUCTION - PAVEMENTS			
US 20	0.1 MI E OF ILL 78 (N) TO 0.2 MI W OF STEPHENSON CO LINE	CONSTRUCTION ENGINEERING	\$1,200,000	JO DAVIESS	2 2025-2029
		RECONSTRUCTION - PAVEMENTS			

Route / Street	Location	Improvements	Est. Cost	County	MYP Years
	•	TAMP Category		•	Past Current
US 20	YELLOW CREEK 1.5 MI W OF ILL 73	BRIDGE REPLACEMENT	\$1,200,000	STEPHENSON	2 2025-2029
		RECONSTRUCTION - BRIDGES	]	Structure Information           Str Number         AADT           0890002         6,350	Truck Pct NHS
US 20	YELLOW CREEK 1.5 MI W OF ILL 73	P.E. (PHASE II)	\$100,000	STEPHENSON	2 2025-2029
		RECONSTRUCTION - BRIDGES	]		
US 20	YELLOW CREEK 1.5 MI W OF ILL 73	LAND ACQUISITION	\$25,000	STEPHENSON	2 2025-2029
		RECONSTRUCTION - BRIDGES			
US 20	YELLOW CREEK 1.5 MI W OF ILL 73	UTILITY ADJUSTMENT	\$25,000	STEPHENSON	2 2025-2029
		RECONSTRUCTION - BRIDGES			
US 20 ILL 73	US 20: 0.4 MI W OF ILL 73 TO 1 MI E (REES RD) & ILL 73: 0.4 MI N TO 0.2 MI S OF US 20 Miles = 1.93	INTERSECTION RECONSTN RECONSTRUCTION TURNING LANES TRAF SIGNAL INSTALLATION CULVERT (NEW) CULVERT REPLACEMENT	\$7,000,000	STEPHENSON	14 2025-2029
Roadway Informatio		SAFETY			
Miles AADT 1 1.38 6,424	<u>Ггиск Pct NHS</u> 17.1 Y				
0.39 3,300	7.6 N				
0.16 2,300	15.7 N				

Route / Street	Location	Improvements	Est. Cost	County	MYP Years
		TAMP Category			Past Current
US 20 ILL 73	US 20: 0.4 MI W OF ILL 73 TO 1 MI E (REES RD) & ILL 73: 0.4 MI N TO 0.2 MI S OF US 20	UTILITY ADJUSTMENT	\$3,000,000	STEPHENSON	8 <b>2024</b>
		SAFETY			
US 20 ILL 73	US 20: 0.4 MI W OF ILL 73 TO 1 MI E (REES RD) & ILL 73: 0.4 MI N TO 0.2 MI S OF US 20	CONSTRUCTION ENGINEERING	\$1,000,000	STEPHENSON	1 2025-2029
		SAFETY			
US 20	REES RD TO 0.4 MI W OF FLANSBURG RD Miles = 4.63	RECONSTRUCTION DESIGNED OVERLAY	\$10,000,000	STEPHENSON	6 2025-2029
Roadway Information		RECONSTRUCTION - PAVEMENTS			
	ick Pct NHS 15.5 Y				
US 20	REES RD TO 0.4 MI W OF FLANSBURG RD	P.E. (PHASE II)	\$1,000,000	STEPHENSON	6 2025-2029
		RECONSTRUCTION - PAVEMENTS			
US 20	REES RD TO 0.4 MI W OF FLANSBURG RD	LAND ACQUISITION	\$1,200,000	STEPHENSON	5 2025-2029
		RECONSTRUCTION - PAVEMENTS			
US 20	REES RD TO 0.4 MI W OF FLANSBURG RD	UTILITY ADJUSTMENT	\$500,000	STEPHENSON	5 2025-2029
		RECONSTRUCTION - PAVEMENTS			

Route / Street	Location	Improvements	Est. Cost	County	MYP Years
		TAMP Category			Past Current
US 20	REES RD TO 0.4 MI W OF FLANSBURG RD	CONSTRUCTION ENGINEERING	\$1,200,000	STEPHENSON	2 2025-2029
		RECONSTRUCTION - PAVEMENTS			
US 20 FREEPORT BYP	PECATONICA RIVER 2.5 MI W OF ILL 26	BRIDGE DECK OVERLAY BRIDGE DECK REPAIRS BRIDGE REPAIR BRIDGE JOINT REPLACE/REPAIR	\$2,750,000	STEPHENSON	2 2025-2029
		PRESERVATION - BRIDGES			
US 20 FREEPORT BYP	BIKE TRAIL 1.8 MI W OF ILL 26, ILL 75, RIVER RD (OVERHEAD), SPRINGFIELD RD (OVERHEAD) & US BUS 20 WB (OVERHEAD)	BRIDGE DECK OVERLAY BRIDGE DECK REPAIRS BRIDGE REPAIR BRIDGE JOINT REPLACE/REPAIR	\$1,975,000	STEPHENSON	1 2025-2029
		PRESERVATION - BRIDGES			
			'		
US 20	TRIB SUMNER CREEK 0.6 MI W OF WINNEBAGO CO LINE	CULVERT (NEW)	\$1,500,000	STEPHENSON	2 2025-2029
		INITIAL CONSTRUCTION - BRIDGES		Structure Information	
			1	<u>Str Number AADT</u> 0892014 13,900	Truck Pct NHS 14 Y
US 20	TRIB SUMNER CREEK 0.6 MI W OF WINNEBAGO CO LINE	P.E. (PHASE II)	\$150,000	STEPHENSON	2 2025-2029
		INITIAL CONSTRUCTION - BRIDGES			

Route / Street	Location	Improvements	Est. Cost	County	MYP Years
•		TAMP Category			Past Current
US 20	TRIB SUMNER CREEK 0.6 MI W OF WINNEBAGO CO LINE	LAND ACQUISITION	\$20,000	STEPHENSON	2 2025-2029
		INITIAL CONSTRUCTION - BRIDGES			
US 20	0.2 MI W OF PECATONICA RD TO 0.2 MI W OF FALCONER RD Miles = 7.54	RUBBLIZATION RECONSTRUCTION CULVERT REHABILITATION	\$20,000,000	WINNEBAGO	7 2025-2029
Roadway Information		RECONSTRUCTION - PAVEMENTS		Structure Information	
	k Pct NHS 3.1 Y			<u>Str Number AADT</u> 1011006 15,900	Truck Pct NHS 13 Y
US 20	0.2 MI W OF PECATONICA RD TO 0.2 MI W OF FALCONER RD	P.E. (PHASE I)	\$1,000,000	WINNEBAGO	1 2024
		RECONSTRUCTION - PAVEMENTS			
US 20	0.2 MI W OF PECATONICA RD TO 0.2 MI W OF FALCONER RD	P.E. (PHASE II)	\$2,000,000	WINNEBAGO	1 2025-2029
		RECONSTRUCTION - PAVEMENTS			
US 20	0.2 MI W OF PECATONICA RD TO 0.2 MI W OF FALCONER RD	LAND ACQUISITION	\$100,000	WINNEBAGO	1 2025-2029
		RECONSTRUCTION - PAVEMENTS			
US 20	0.2 MI W OF PECATONICA RD TO 0.2 MI W OF FALCONER RD	UTILITY ADJUSTMENT	\$100,000	WINNEBAGO	1 2025-2029
		RECONSTRUCTION - PAVEMENTS			

Route / Street	Location	Improvements	Est. Cost	County	MYP Years
		TAMP Category			Past Current
US 20	0.2 MI W OF PECATONICA RD TO 0.2 MI W OF FALCONER RD	CONSTRUCTION ENGINEERING	\$2,400,000	WINNEBAGO	2 2025-2029
		RECONSTRUCTION - PAVEMENTS			
US 20	AT HOISINGTON RD & AT CONGER RD	INTERSECTION IMPROVEMENT	\$4,090,000	WINNEBAGO	1 2025-2029
		SAFETY			
US 20 ROCKFORD BYP	AT MONTAGUE RD (OVERHEAD) 1.5 MI E OF MERIDIAN RD IN ROCKFORD	BRIDGE NEW DECK	\$850,000	WINNEBAGO	2 2025-2029
		REHABILITATION - BRIDGES		Structure Information	
				<u>Str Number AADT</u> 1010094 5.750	Truck Pct NHS 9 N
-				1010094 5,750	9 N
US 20 ROCKFORD BYP	AT MONTAGUE RD (OVERHEAD) 1.5 MI E OF MERIDIAN RD IN ROCKFORD	P.E. (PHASE II)	\$85,000	WINNEBAGO	2 2025-2029
		REHABILITATION - BRIDGES			
US 20 ROCKFORD BYP	I-39: 0.8 MI N OF BLACKHAWK RD TO 0.3 MI E OF MULFORD RD & US 20: 0.6 MI W OF MULFORD RD TO I-39 Miles = 0.60	RECONSTRUCTION INTERCHANGE RECONSTRUCTION	\$10,670,000	WINNEBAGO	2 2024
Roadway Information		RECONSTRUCTION - PAVEMENTS			
Miles AADT True	ck Pct NHS 18.7 Y				

Route / Street	Location	Improvements	Est. Cost	County		Years
		TAMP Category			Past	Current
US 20 ROCKFORD BYP	I-39: 0.8 MI N OF BLACKHAWK RD TO 0.3 MI E OF MULFORD RD & US 20: 0.6 MI W OF MULFORD RD TO I-39 Miles = 0.01	ADDITIONAL LANES	\$599,000	WINNEBAGO	2	2024
		INITIAL CONSTRUCTION - PAVEMENTS				
US 20 HARRISON AVE ROCKFORD BYP	I-39: HARRISON AVE TO 0.4 MI N (INCLUDING INTCHG RAMPS) & US 20: I-39 TO MILL RD & HARRISON AVE: BELL SCHOOL RD TO I-39 Miles = 1.02	RECONSTRUCTION LIGHTING TRAF SIGNAL REPLACEMENT CULVERT REPLACEMENT	\$11,000,000	WINNEBAGO	4	2024
	ick Pct NHS 10.8 Y	RECONSTRUCTION - PAVEMENTS				
US 20 HARRISON AVE ROCKFORD BYP	I-39: HARRISON AVE TO 0.4 MI N (INCLUDING INTCHG RAMPS) & US 20: I-39 TO MILL RD & HARRISON AVE: BELL SCHOOL RD TO I-39 Miles = 0.01	ADDITIONAL LANES	\$10,800,000	WINNEBAGO	2	2024
		INITIAL CONSTRUCTION - PAVEMENTS				
US 20 HARRISON AVE	MILL RD TO 0.3 MI E OF KISHWAUKEE RIVER	BRIDGE REPLACEMENT	\$14,740,000	WINNEBAGO	4 2	2025-2029
		RECONSTRUCTION - BRIDGES		Structure Information           Str Number         AADT           1010073         7,300	Truck Po	ct NHS Y
				1010074 7,300	15	Y

Route / Street	Location	Improvements	Est. Cost	County	MYP Years
		TAMP Category			Past Current
US 20 HARRISON AVE	MILL RD TO 0.3 MI E OF KISHWAUKEE RIVER Miles = 0.44	RECONSTRUCTION LIGHTING SIGNING (NEW) TRAF SIGNAL REPLACEMENT	\$3,850,000	WINNEBAGO	2 2025-2029
Roadway Information Miles AADT Truck F 0.44 14,845 15.	Pct NHS 3 Y	RECONSTRUCTION - PAVEMENTS			
	MILL RD TO 0.3 MI E OF KISHWAUKEE RIVER Miles = 0.01	ADDITIONAL LANES	\$2,860,000	WINNEBAGO	2 2025-2029
		INITIAL CONSTRUCTION - PAVEMENTS			
US 20 HARRISON AVE	MILL RD TO 0.3 MI E OF KISHWAUKEE RIVER	CONSTRUCTION ENGINEERING	\$2,145,000	WINNEBAGO	4 2025-2029
		RECONSTRUCTION - BRIDGES			
US 20 HARRISON AVE	0.3 MI E OF KISHWAUKEE RIVER TO 0.4 MI W OF WHEELER RD Miles = 1.05	SMART OVERLAY	\$1,440,000	WINNEBAGO BOONE	3 2025-2029
		PRESERVATION - PAVEMENTS			

Route / Street	Location	Improvements	Est. Cost	County	MYP Years
		TAMP Category			Past Current
	0.4 MI W OF WHEELER RD TO 0.1 MI E OF IPSEN RD Miles = 0.82	RECONSTRUCTION	\$20,000,000	BOONE	5 2025-2029
Roadway Information Miles AADT Truck P	oct NHS	RECONSTRUCTION - PAVEMENTS			
0.82 14,180 14.8					
	PARK BLVD TO CLARK ST IN FREEPORT Miles = 1.33	STANDARD OVERLAY PATCHING COLD MILLING ADA IMPROVEMENTS TRAF SIGNAL MODERNIZATION	\$4,500,000	STEPHENSON	7 2025-2029
Roadway Information		REHABILITATION - PAVEMENTS			
Miles         AADT         Truck P           1.33         9,705         4.0	r <u>ct NHS</u> N		•		
	KENT CREEK 0.1 MI W OF KILBURN AVE IN ROCKFORD	BRIDGE REPLACEMENT	\$2,020,000	WINNEBAGO	2 2025-2029
		RECONSTRUCTION - BRIDGES		Structure Information	
	'		1	<u>Str Number AADT</u> 1016127 2,475	Truck Pct NHS 6 Y
				1010127 2,473	<u> </u>
	KENT CREEK 0.1 MI W OF KILBURN AVE IN ROCKFORD	P.E. (PHASE II)	\$200,000	WINNEBAGO	2 2025-2029
		RECONSTRUCTION - BRIDGES			
					_
	KENT CREEK 0.1 MI W OF KILBURN AVE IN ROCKFORD	LAND ACQUISITION	\$200,000	WINNEBAGO	2 2025-2029
		RECONSTRUCTION - BRIDGES			

Route / Street	Location	Improvements	Est. Cost	County	MYP Years
		TAMP Category			Past Current
US 20 BUS W STATE ST	KENT CREEK 0.1 MI W OF KILBURN AVE IN ROCKFORD	UTILITY ADJUSTMENT	\$125,000	WINNEBAGO	2 2025-2029
		RECONSTRUCTION - BRIDGES			
US 20 BUS E STATE ST	3RD ST TO FAIRVIEW BLVD IN ROCKFORD Miles = 2.20	STANDARD OVERLAY ADA IMPROVEMENTS	\$5,000,000	WINNEBAGO	4 2025-2029
Roadway Information		REHABILITATION - PAVEMENTS			
Miles AADT Tru 1.91 16,979 0.29 7,438	ick Pct         NHS           2.7         Y           3.1         Y				
US 20 BUS E STATE ST	FAIRVIEW AVE TO ROCKFORD COLLEGE DR IN ROCKFORD	ADA IMPROVEMENTS	\$700,000	WINNEBAGO	2 2025-2029
		MISCELLANEOUS IMPROVEMENTS			
US 20 BUS	SHAW RD E OF WINNEBAGO CO LINE TO 0.1 MI NE OF STATE ST IN BELVIDERE Miles = 0.01	ADDITIONAL LANES	\$22,200,000	BOONE	5 2025-2029
		INITIAL CONSTRUCTION - PAVEMENTS			
US 20 BUS	SHAW RD E OF WINNEBAGO CO LINE TO 0.1 MI NE OF STATE ST IN BELVIDERE Miles = 3.96	RECONSTRUCTION BRIDGE REPLACEMENT CULVERT REPLACEMENT INTERSECTION IMPROVEMENT	\$19,800,000	BOONE	5 2025-2029
Roadway Information	iek Det - NUC	RECONSTRUCTION - PAVEMENTS		Structure Information Str Number AADT	Truck Pct NHS
Miles AADT Tru 3.96 12,080	ick Pct NHS 4.9 Y			0040001 12,300	3 Y

Route / Street	Location	Improvements	Est. Cost	County	MYP Years
		TAMP Category			Past Current
US 20 BUS	SHAW RD E OF WINNEBAGO CO LINE TO 0.1 MI NE OF STATE ST IN BELVIDERE	P.E. (PHASE II)	\$4,200,000	BOONE	5 <b>2024</b>
		INITIAL CONSTRUCTION - PAVEMENTS			
US 20 BUS	SHAW RD E OF WINNEBAGO CO LINE TO 0.1 MI NE OF STATE ST IN BELVIDERE	LAND ACQUISITION	\$4,000,000	BOONE	5 <b>2024</b>
		INITIAL CONSTRUCTION - PAVEMENTS			
US 20 BUS	SHAW RD E OF WINNEBAGO CO LINE TO 0.1 MI NE OF STATE ST IN BELVIDERE	UTILITY ADJUSTMENT	\$250,000	BOONE	5 2025-2029
		INITIAL CONSTRUCTION - PAVEMENTS			
US 20 BUS	SHAW RD E OF WINNEBAGO CO LINE TO 0.1 MI NE OF STATE ST IN BELVIDERE	CONSTRUCTION ENGINEERING	\$5,040,000	BOONE	5 2025-2029
		INITIAL CONSTRUCTION - PAVEMENTS			

Route / Street	Location	Improvements	Est. Cost	County	MYP Years
		TAMP Category			Past Current
US 20 BUS	BELVIDERE BYP: ILL 76 TO US 20 IN BELVIDERE Miles = 0.01	ADDITIONAL LANES	\$12,000,000	BOONE	5 2025-2029
		INITIAL CONSTRUCTION - PAVEMENTS			
US 20 BUS	BELVIDERE BYP: LAWRENCEVILLE RD TO US 20 IN BELVIDERE Miles = 1.55	RECONSTRUCTION BRIDGE REPLACEMENT CULVERT REPLACEMENT	\$17,250,000	BOONE	5 2025-2029
Roadway Information		RECONSTRUCTION - PAVEMENTS		Structure Information	
Miles AADT Truck	<u>Pct NHS</u> 7.7 Y			<u>Str Number AADT</u> 0040013 12,100	Truck Pct NHS 8 Y
1.55 11,945 7	.1 1			0040013 12,100	<u> </u>
US 20 BUS	BELVIDERE BYP: STATE ST TO LAWRENCEVILLE RD Miles = 2.96	DESIGNED OVERLAY	\$3,500,000	BOONE	5 2025-2029
	<u>Pct NHS</u> 9.0 Y	REHABILITATION - PAVEMENTS			
US 20 BUS	BELVIDERE BYP: AT POPLAR GROVE RD (OVERHEAD)	BRIDGE REPLACEMENT	\$3,000,000	BOONE	5 2025-2029
		RECONSTRUCTION - BRIDGES		Structure Information	
				Str Number AADT	Truck Pct NHS
				0040015 4,900	4 N

Route / Street	Location	Improvements	Est. Cost	County	MYP Years
		TAMP Category			Past Current
US 20 BUS	BELVIDERE BYP: STATE ST TO US 20 IN BELVIDERE	P.E. (PHASE II)	\$3,600,000	BOONE	5 <b>2024</b>
		RECONSTRUCTION - PAVEMENTS			
US 20 BUS	BELVIDERE BYP: STATE ST TO US 20 IN BELVIDERE	LAND ACQUISITION	\$5,000,000	BOONE	5 2025-2029
		RECONSTRUCTION - PAVEMENTS			
US 20 BUS	BELVIDERE BYP: STATE ST TO US 20 IN BELVIDERE	UTILITY ADJUSTMENT	\$500,000	BOONE	5 2025-2029
		RECONSTRUCTION - PAVEMENTS			
US 20 BUS	BELVIDERE BYP: STATE ST TO US 20 IN BELVIDERE	CONSTRUCTION ENGINEERING	\$5,400,000	BOONE	5 2025-2029
		RECONSTRUCTION - PAVEMENTS			
US 30 ILL 78	0.1 MI W OF ILL 78 (N) TO 0.2 MI E OF JACKSON ST IN MORRISON	P.E. (PHASE I)	\$1,300,000	WHITESIDE	1 2025-2029
		RECONSTRUCTION - PAVEMENTS			

Route / Street	Location	Improvements	Est. Cost	County	MYP Years
		TAMP Category			Past Current
US 30 US 30 SPUR	ELKHORN CREEK 0.3 MI S OF MOLINE RD & US 30 TO I-88 (WB) RAMP	BRIDGE DECK OVERLAY BRIDGE DECK REPAIRS BRIDGE REPAIR BRIDGE JOINT REPLACE/REPAIR	\$2,550,000	WHITESIDE	2 <b>2024</b>
		PRESERVATION - BRIDGES			
US 30	GALT RD TO 0.1 MI E OF PROPHET RD W OF ROCK FALLS Miles = 2.33	STANDARD OVERLAY	\$1,500,000	WHITESIDE	2 2025-2029
Roadway Information		REHABILITATION - PAVEMENTS	]		
Miles AADT 1.42 4,389	Truck Pct NHS 13.0 N				
0.91 5,187	14.9 N				
US 30	UP RR (SW QUADRANT) 0.9 MI E OF WHITESIDE CO LINE	SHOULDER RECONSTRUCTION SLOPE STABILIZATION	\$200,000	LEE	1 2025-2029
		MISCELLANEOUS IMPROVEMENTS			
US 30	0.1 MI W OF ATKINSON RD	CULVERT REPLACEMENT	\$725,000	LEE	7 2025-2029
			1		
		MISCELLANEOUS IMPROVEMENTS			
US 30	0.6 & 0.4 MI E OF ROCK RD; 0.1 MI E OF CLAYTON RD; 0.5 MI E OF INLET RD & 0.1 MI W OF PIN OAK RD	CULVERT REPLACEMENT	\$1,450,000	LEE	11 2025-2029
		MISCELLANEOUS IMPROVEMENTS			
	,		_		

Route / Street	Location	Improvements	Est. Cost	County	M	P Years
		TAMP Category			Pas	st Current
US 30	0.6 & 0.4 MI E OF ROCK RD; 0.1 MI E OF CLAYTON RD; 0.5 MI E OF INLET RD & 0.1 MI W OF PIN OAK RD	LAND ACQUISITION	\$80,000	LEE	11	2025-2029
		MISCELLANEOUS IMPROVEMENTS				
	ILL 251 TO DEKALB CO LINE Miles = 7.35	STANDARD OVERLAY PATCHING COLD MILLING	\$3,400,000	LEE	2	2025-2029
Roadway Information		REHABILITATION - PAVEMENTS				
Miles AADT Truck F 7.35 1,776 25.8						
DIVISION ST	1ST AVE IN GALVA TO INDIAN CREEK 0.3 MI W OF ILL 78 (S) Miles = 5.78	STANDARD OVERLAY COLD MILLING ADA IMPROVEMENTS	\$2,530,000	HENRY	2	2025-2029
Roadway Information		REHABILITATION - PAVEMENTS				
Miles AADT Truck F 5.78 3,164 13.7	Pot NHS 7 N		'			
	US 52: RIVER ST TO 7TH ST & ILL 26 TO DEMENT AVE; ILL 26: 7TH ST TO KEUL RD IN DIXON	ADA IMPROVEMENTS	\$1,500,000	LEE	2	2025-2029
	[	MISCELLANEOUS IMPROVEMENTS				
	HENDERSON AVE IN DIXON TO ELDENA RD Miles = 1.42	STANDARD OVERLAY COLD MILLING ADA IMPROVEMENTS	\$800,000	LEE	2	2025-2029
Roadway Information		REHABILITATION - PAVEMENTS				
Miles AADT Truck F 1.42 4,028 5.5	Pot NHS 5 N					

Route / S	treet	Location	Improvements	Est. Cost	County	M	P Years
			TAMP Category			Pas	st Current
US 52		US 30 TO WATER ST IN AMBOY Miles = 3.30	STANDARD OVERLAY COLD MILLING	\$1,800,000	LEE	1	2025-2029
Roadway Info	ormation		REHABILITATION - PAVEMENTS				
Miles AAE 3.30 4,0		ct <u>NHS</u> N					
US 52		0.3 MI S OF US 30 N OF AMBOY	CULVERT REPLACEMENT	\$675,000	LEE	7	2025-2029
			MISCELLANEOUS IMPROVEMENTS				
US 52	(	D.3 MI S OF US 30 N OF AMBOY	LAND ACQUISITION	\$20,000	LEE	1	2024
			MISCELLANEOUS IMPROVEMENTS				
US 67		ILL 92, RR & MISSISSIPPI RIVER IN ROCK ISLAND	P.E. (PHASE I) P.E. (CONSULTANT TSL)	\$9,000,000	ROCK ISLAND	2	2024
		ILLINOIS LEAD AGENCY; IOWA AND ILLINOIS WILL SHARE	COST EQUALLY.				
			RECONSTRUCTION - BRIDGES				
US 67		ILL 92, RR & MISSISSIPPI RIVER IN ROCK ISLAND	P.E. (PHASE I) P.E. (CONSULTANT TSL)	\$9,000,000	ROCK ISLAND	2	2025-2029
		ILLINOIS LEAD AGENCY; IOWA AND ILLINOIS WILL SHARE	COST EQUALLY.				
			RECONSTRUCTION - BRIDGES				

Route / Street	Location	Improvements	Est. Cost	County	MYP Years
		TAMP Category			Past Current
	19TH AVE TO ILL 40 IN STERLING Miles = 1.22	STANDARD OVERLAY COLD MILLING ADA IMPROVEMENTS TRAF SIGNAL MODERNIZATION	\$1,500,000	WHITESIDE	1 2025-2029
Roadway Information		REHABILITATION - PAVEMENTS			
Miles AADT Truck F 1.08 6,739 3.6					
0.14 3,157 2.4					
	0.2 MI W OF PLOCK RD TO 0.3 MI E OF RIVER RD W OF DIXON Miles = 3.40	STANDARD OVERLAY PATCHING	\$3,895,000	LEE	2 2025-2029
Roadway Information		REHABILITATION - PAVEMENTS			
Miles         AADT         Truck F           3.40         12,265         3.7	P <u>ct NHS</u> 7 Y				
	ILL 2: MARKET ST TO LINCOLN ST & ILL 72: ILL 2 TO DIAMOND ST IN BYRON	ADA IMPROVEMENTS	\$1,450,000	OGLE	2 2025-2029
		MISCELLANEOUS IMPROVEMENTS			
	ILL 2: MARKET ST TO LINCOLN ST & ILL 72: ILL 2 TO DIAMOND ST IN BYRON	LAND ACQUISITION	\$50,000	OGLE	2 2025-2029
		MISCELLANEOUS IMPROVEMENTS			

Route	e / Street	Location	Improvements	Est. Cost	County	MYF	Years
			TAMP Category			Past	Current
ILL 2		ILL 72 (E) IN BYRON TO BELTLINE RD S OF ROCKFORD Miles = 10.60	RECONSTRUCTION BRIDGE REPLACEMENT CULVERT REPLACEMENT BRIDGE DECK OVERLAY BRIDGE REPAIR	\$77,000,000	OGLE WINNEBAGO	5 2	2025-2029
Roadway Miles 6.64 3.96	<b>/ Information</b> AADT Truck P 6,736 6.7 6,047 7.6		RECONSTRUCTION - PAVEMENTS				
ILL 2		ILL 72 (E) IN BYRON TO BELTLINE RD S OF ROCKFORD	LAND ACQUISITION	\$1,500,000	OGLE WINNEBAGO	3	2024
			RECONSTRUCTION - PAVEMENTS				
ILL 2		ILL 72 (E) IN BYRON TO BELTLINE RD S OF ROCKFORD	LAND ACQUISITION	\$4,050,000	OGLE WINNEBAGO	4 2	2025-2029
			RECONSTRUCTION - PAVEMENTS				
ILL 2		ILL 72 (E) IN BYRON TO BELTLINE RD S OF ROCKFORD	UTILITY ADJUSTMENT	\$500,000	OGLE WINNEBAGO	5 2	2025-2029
			RECONSTRUCTION - PAVEMENTS				

Route / Street	Location	Improvements	Est. Cost	County	MYP Years
	•	TAMP Category			Past Current
ILL 2	ILL 72 (E) IN BYRON TO BELTLINE RD S OF ROCKFORD	CONSTRUCTION ENGINEERING	\$9,000,000	OGLE WINNEBAGO	5 2025-2029
		RECONSTRUCTION - PAVEMENTS			
ILL 2	0.2 MI S OF CLIFTON AVE TO POND ST IN ROCKFORD	SMART OVERLAY PATCHING COLD MILLING ADA IMPROVEMENTS PRESERVATION - PAVEMENTS	\$480,000	WINNEBAGO	2 2024
ILL 2 N MAIN ST	0.4 MI N OF LATHAM RD TO 0.8 MI N OF ROSCOE RD Miles = 0.01	ADDITIONAL LANES CULVERT (NEW) CULVERT REPLACEMENT CULVERT EXTENSION	\$14,000,000	WINNEBAGO	5 2025-2029
		INITIAL CONSTRUCTION - PAVEMENTS		Structure Information Str Number AADT 1012032 9,250	Truck Pct NHS 8 Y
ILL 2 N MAIN ST	0.4 MI N OF LATHAM RD TO 0.8 MI N OF ROSCOE RD Miles = 3.08	RECONSTRUCTION INTERSECTION IMPROVEMENT	\$6,000,000	WINNEBAGO	5 2025-2029
	<u>r Pct NHS</u> 7.7 Y	RECONSTRUCTION - PAVEMENTS			

Route / Street	Location	Improvements	Est. Cost	County	MYP Years
		TAMP Category			Past Current
ILL 2 N MAIN ST	0.4 MI N OF LATHAM RD TO 0.8 MI N OF ROSCOE RD	UTILITY ADJUSTMENT	\$700,000	WINNEBAGO	5 2025-2029
		INITIAL CONSTRUCTION - PAVEMENTS			
ILL 2 N MAIN ST	0.4 MI N OF LATHAM RD TO 0.8 MI N OF ROSCOE RD	CONSTRUCTION ENGINEERING	\$2,000,000	WINNEBAGO	4 2025-2029
		INITIAL CONSTRUCTION - PAVEMENTS			
ILL 2 ILL 75	0.8 MI N OF ROSCOE RD TO PRAIRIE HILL RD IN SOUTH BELOIT Miles = 4.96	RUBBLIZATION COLD MILLING	\$13,000,000	WINNEBAGO	7 2025-2029
Roadway Information Miles AADT True 3.81 7,855	ck Pct NHS 6.2 Y	RECONSTRUCTION - PAVEMENTS			
1.15 350	0.0 N				
ILL 2 ILL 75	0.8 MI N OF ROSCOE RD TO PRAIRIE HILL RD IN SOUTH BELOIT	CONSTRUCTION ENGINEERING	\$2,000,000	WINNEBAGO	2 2025-2029
		RECONSTRUCTION - PAVEMENTS			

ocation	Improvements	Est. Cost	County	MY	P Years
	TAMP Category		•	Pas	t Current
CKTON	BRIDGE REPLACEMENT MEDIAN CROSSOVER	\$28,000,000	WINNEBAGO	9	2024
RIDGE PROGRAM PROJECT.					
	RECONSTRUCTION - BRIDGES		Structure Information		
			<u>Str Number AADT</u> 1010125 3,975	1ruck 6	Pct NHS Y
			1010126 3,975	6	Y
CKTON	CONSTRUCTION ENGINEERING	\$2,280,000	WINNEBAGO	9	2024
RIDGE PROGRAM PROJECT.					
	RECONSTRUCTION - BRIDGES				
WISCONSIN STATE LINE IN	P.E. (PHASE II)	\$1,000,000	WINNEBAGO	2	2025-2029
	REHABILITATION - PAVEMENTS				
OF 34TH ST IN ROCK ISLAND	SMART OVERLAY COLD MILLING ADA IMPROVEMENTS	\$1,000,000	ROCK ISLAND	1	2025-2029
	PRESERVATION - PAVEMENTS				
0.4 MI E OF WOODHULL RD	CULVERT REPLACEMENT	\$1,100,000	HENRY	6	2025-2029
	MISCELLANEOUS IMPROVEMENTS				
0.4 M	I E OF WOODHULL RD				

Rout	e / Street	Location	Improvements	Est. Cost	County		P Years
			TAMP Category			Pas	st Current
ILL 17		0.4 MI W OF 780 E & 0.4 MI E OF WOODHULL RD	LAND ACQUISITION	\$30,000	HENRY	6	2025-2029
			MISCELLANEOUS IMPROVEMENTS				
ILL 26		WISCONSIN STATE LINE TO 0.5 MI N OF BRUSH CREEK RD Miles = 4.16	DESIGNED OVERLAY COLD MILLING	\$2,700,000	STEPHENSON	2	2025-2029
	y Information		REHABILITATION - PAVEMENTS				
<u>Miles</u> 4.16	AADT Truck F 4,394 11.8	Pot NHS B Y		•			
ILL 26		DRAINAGE DITCH 2.5 MI N OF CEDARVILLE NCL	BRIDGE DECK OVERLAY BRIDGE DECK REPAIRS BRIDGE REPAIR BRIDGE JOINT REPLACE/REPAIR	\$250,000	STEPHENSON	1	2025-2029
			PRESERVATION - BRIDGES				
ILL 26		0.4 MI S OF RUDY RD S OF FREEPORT TO ILL 72 (W)	P.E. (PHASE I)	\$2,000,000	STEPHENSON	4	2025-2029
			,	<del>+=</del> ,,	OGLE		
			RECONSTRUCTION - PAVEMENTS				
ILL 26 ILL 72		0.4 MI S OF RUDY RD S OF FREEPORT TO ILL 72 (W)	P.E. (PHASE II)	\$1,800,000	STEPHENSON OGLE	3	2025-2029
			RECONSTRUCTION - PAVEMENTS				

Route /	Street	Location	Improvements	Est. Cost	County		P Years
			TAMP Category			Pas	st Current
ILL 26 ILL 72		0.4 MI S OF RUDY RD S OF FREEPORT TO ILL 72 (W)	LAND ACQUISITION	\$750,000	STEPHENSON OGLE	3	2025-2029
			RECONSTRUCTION - PAVEMENTS				
ILL 26 ILL 72		0.4 MI S OF RUDY RD S OF FREEPORT TO ILL 72 (W)	UTILITY ADJUSTMENT	\$100,000	STEPHENSON OGLE	3	2025-2029
			RECONSTRUCTION - PAVEMENTS				
ILL 26 ILL 72		S OF ILL 72 (W) TO S OF WILLOW ST IN FORRESTON Miles = 4.51	STANDARD OVERLAY PATCHING ADA IMPROVEMENTS DRAINAGE	\$3,000,000	OGLE	5	2025-2029
Roadway In	formation		REHABILITATION - PAVEMENTS	ı			
Miles AA	ADT Truck P	ct NHS	REHABIEHATION - LAVEWIEW TO				
4.51 2	2,602 8.5	5 Y					
ILL 26		UP RR AT SCL OF DIXON	BRIDGE DECK OVERLAY BRIDGE DECK REPAIRS BRIDGE REPAIR BRIDGE JOINT REPLACE/REPAIR	\$800,000	LEE	2	2025-2029
			PRESERVATION - BRIDGES				
ILL 26		UP RR AT SCL OF DIXON	RR ENGINEERING	\$30,000	LEE	2	2024
			PRESERVATION - BRIDGES				

Route / Street	Location	Improvements	Est. Cost	County	MYP Years
		TAMP Category			Past Current
ILL 26	US 30 TO BUREAU CO LINE Miles = 11.97	STANDARD OVERLAY	\$4,500,000	LEE	2 2025-2029
Roadway Information Miles AADT Truck	Pct NHS	REHABILITATION - PAVEMENTS			
11.97 1,716 23					
ILL 26	COON CREEK 3.2 MI S OF AMBOY RD	BRIDGE DECK OVERLAY BRIDGE DECK REPAIRS BRIDGE REPAIR BRIDGE JOINT REPLACE/REPAIR	\$300,000	LEE	2 2025-2029
		PRESERVATION - BRIDGES			
ILL 38	DEMENT RD E OF ROCHELLE TO 0.5 MI W OF MULFORD RD Miles = 1.24	RECONSTRUCTION	\$10,000,000	OGLE	5 2025-2029
Roadway Information Miles AADT Truck	Pct NHS	RECONSTRUCTION - PAVEMENTS			
0.57 10,268 24 0.67 5,600 11					
ILL 38	DEMENT RD E OF ROCHELLE TO 0.5 MI W OF MULFORD RD	UTILITY ADJUSTMENT	\$500,000	OGLE	5 2024
		RECONSTRUCTION - PAVEMENTS			

Rout	te / Street	Location	Improvements	Est. Cost	County	MYP Years
		•	TAMP Category		•	Past Current
ILL 40		ILL 78 TO 1ST ST IN CHADWICK (INCLUDING ADA RAMPS IN CHADWICK) Miles = 7.90	STANDARD OVERLAY COLD MILLING ADA IMPROVEMENTS	\$3,250,000	CARROLL	17 2025-2029
	y Information		REHABILITATION - PAVEMENTS			
Miles 7.90	AADT Truck 859 1	<u>k Pct NHS</u> 1.6 N				
ILL 40		ILL 78 TO 0.3 MI W OF MARION AVE IN CHADWICK (VARIOUS CULVERTS)	CULVERT REPLACEMENT	\$1,575,000	CARROLL	10 2025-2029
			MISCELLANEOUS IMPROVEMENTS			
ILL 40		STOVER AVE TO OLD MILL ST IN MILLEDGEVILLE	ADA IMPROVEMENTS	\$400,000	CARROLL	1 2025-2029
			MISCELLANEOUS IMPROVEMENTS			
ILL 40		0.4 MI N OF I-88 TO ILL 92 Miles = 13.47	STANDARD OVERLAY PATCHING COLD MILLING	\$8,200,000	WHITESIDE BUREAU	5 2024
Roadwa Miles 1.57	y Information AADT Truck 2,500 23	<u>k Pct NHS</u> 3.8 N	REHABILITATION - PAVEMENTS			
0.54		0.4 Y				
2.40	, -	6.4 N				
8.96	2,930 2	1.1 N				

Route / Street	Location	Improvements	Est. Cost	County	MYP Years
	•	TAMP Category		•	Past Current
ILL 64	ELKHORN CREEK TRIB 0.4 MI E OF JCT US 52	BRIDGE DECK OVERLAY BRIDGE DECK REPAIRS BRIDGE REPAIR BRIDGE JOINT REPLACE/REPAIR	\$300,000	OGLE	2 2025-2029
		PRESERVATION - BRIDGES			
ILL 64	PINE CREEK 4.1 MI E OF ILL 26	CREEK 4.1 MI E OF ILL 26  BRIDGE DECK OVERLAY  BRIDGE DECK REPAIRS  BRIDGE REPAIR  BRIDGE JOINT REPLACE/REPAIR	\$400,000	OGLE	1 2025-2029
		PRESERVATION - BRIDGES			
ILL 64	DRAINAGE DITCH 5.7 MI E OF JCT ILL 26	BRIDGE DECK OVERLAY BRIDGE DECK REPAIRS BRIDGE REPAIR BRIDGE JOINT REPLACE/REPAIR	\$200,000	OGLE	1 2025-2029
		PRESERVATION - BRIDGES			
ILL 64 ILL 72 ILL 73	VARIOUS LOCATIONS IN LANARK, MT MORRIS & SHANNON	ADA IMPROVEMENTS	\$2,300,000	CARROLL OGLE	1 2025-2029
		MISCELLANEOUS IMPROVEMENTS			
ILL 64	ILLINOIS RAILWAY IN MT MORRIS TO W OF ILLINOIS ST IN OREGON Miles = 4.56	DESIGNED OVERLAY PATCHING	\$2,300,000	OGLE	3 2025-2029
Roadway Information	n	REHABILITATION - PAVEMENTS			
Miles AADT Tr 4.56 4,782	ruck Pct NHS 7.7 N				

Route / Street	Location	Improvements	Est. Cost	County	MY	P Years
		TAMP Category			Pas	t Current
	W OF ILLINOIS ST TO 1ST ST IN OREGON Miles = 1.04	STANDARD OVERLAY PATCHING COLD MILLING	\$1,000,000	OGLE	4	2024
Roadway Information		REHABILITATION - PAVEMENTS				
Miles         AADT         Truck F           1.04         6,408         5.8	P <u>ct NHS</u> 3 N					
	ILL 251 TO DEKALB CO LINE Miles = 6.35	DESIGNED OVERLAY PATCHING	\$4,800,000	OGLE	4	2025-2029
Roadway Information		REHABILITATION - PAVEMENTS				
Miles         AADT         Truck F           6.35         4,251         17.5	P <u>ct NHS</u> 5 N					
	0.6 MI W OF CHANA RD TO 0.4 MI W OF CHAMBERLAIN RD (VARIOUS CULVERTS)	CULVERT REPLACEMENT DITCH CLEANING	\$3,600,000	OGLE	5	2025-2029
		RECONSTRUCTION - BRIDGES		Structure Information		
				<u>Str Number AADT</u> 0712006 3,650	Truck 11	Pct NHS N
				0712007 3,250	12	N
	0.6 MI W OF CHANA RD TO 0.4 MI W OF CHAMBERLAIN RD (VARIOUS CULVERTS)	P.E. (PHASE II)	\$370,000	OGLE	2	2025-2029
		RECONSTRUCTION - BRIDGES				
	0.6 MI W OF CHANA RD TO 0.4 MI W OF CHAMBERLAIN RD (VARIOUS CULVERTS)	LAND ACQUISITION	\$100,000	OGLE	2	2025-2029
		RECONSTRUCTION - BRIDGES				

Route / Street	Location	Improvements	Est. Cost	County	MYP Years
		TAMP Category			Past Current
ILL 64	0.6 MI W OF CHANA RD TO 0.4 MI W OF CHAMBERLAIN RD (VARIOUS CULVERTS)	UTILITY ADJUSTMENT	\$20,000	OGLE	1 2025-2029
		RECONSTRUCTION - BRIDGES			
ILL 70 KILBURN AVE	0.1 MI W OF SAFFORD RD TO GLENWOOD AVE IN ROCKFORD Miles = 0.78	STANDARD OVERLAY PATCHING COLD MILLING ADA IMPROVEMENTS TRAF SIGNAL MODERNIZATION BRIDGE REPAIR	\$1,577,000	WINNEBAGO	5 2025-2029
Roadway Information Miles AADT Tru 0.78 4,599	uck Pct NHS 5.4 N	REHABILITATION - PAVEMENTS			
ILL 70	0.1 MI N OF SUMMERDALE AVE IN ROCKFORD	BRIDGE REPLACEMENT	\$1,200,000	WINNEBAGO	1 2025-2029
		RECONSTRUCTION - BRIDGES		Structure Information Str Number AADT 1010090 5,100	Truck Pct NHS 5 N
ILL 70	0.1 MI N OF SUMMERDALE AVE IN ROCKFORD	P.E. (PHASE I) P.E. (CONSULTANT TSL)	\$100,000	WINNEBAGO	1 2025-2029
		RECONSTRUCTION - BRIDGES			
ILL 70	0.1 MI N OF SUMMERDALE AVE IN ROCKFORD	P.E. (PHASE II)	\$100,000	WINNEBAGO	1 2025-2029
		RECONSTRUCTION - BRIDGES			

Route / Street	Location	Improvements	Est. Cost	County	MYP Years
		TAMP Category			Past Current
ILL 72	SHANNON ROUTE TO STANTON ST IN SHANNON	CULVERT REPLACEMENT ADA IMPROVEMENTS	\$770,000	CARROLL	1 2025-2029
		MISCELLANEOUS IMPROVEMENTS			
ILL 72	ILL 26 TO MASTERSON AVE IN FORRESTON	ADA IMPROVEMENTS	\$480,000	OGLE	4 2025-2029
		MISCELLANEOUS IMPROVEMENTS			
ILL 72	DRAINAGE DITCH 3.5 MI W & LEAF RIVER 0.3 MI E OF MT MORRIS RD	BRIDGE DECK OVERLAY BRIDGE DECK REPAIRS BRIDGE REPAIR BRIDGE JOINT REPLACE/REPAIR PRESERVATION - BRIDGES	\$400,000	OGLE	2 2025-2029
ILL 72	MUD CREEK 1.2 MI E OF MAIN ST IN LEAF RIVER	BRIDGE REPLACEMENT	\$1,000,000	OGLE	2 2025-2029
		RECONSTRUCTION - BRIDGES		Structure Information Str Number AADT 0710068 1,900	Truck Pct NHS
ILL 72	MUD CREEK 1.2 MI E OF MAIN ST IN LEAF RIVER	P.E. (PHASE II)	\$100,000	OGLE	2 2025-2029
		RECONSTRUCTION - BRIDGES			

LEAF RIVER	TAMP Category  LAND ACQUISITION  RECONSTRUCTION - BRIDGES	\$20,000	OGLE	Pas 2	t   Current   2025-2029
LEAF RIVER		\$20,000	OGLE	2	2025-2029
	RECONSTRUCTION - BRIDGES				
ST IN WINSLOW	BRIDGE DECK OVERLAY BRIDGE DECK REPAIRS BRIDGE REPAIR BRIDGE JOINT REPLACE/REPAIR	\$300,000	STEPHENSON	2	2025-2029
	PRESERVATION - BRIDGES				
3 20	BRIDGE DECK OVERLAY BRIDGE DECK REPAIRS BRIDGE REPAIR BRIDGE JOINT REPLACE/REPAIR	\$250,000	STEPHENSON	1	2025-2029
	PRESERVATION - BRIDGES				
	CULVERT (NEW) CULVERT REPLACEMENT	\$2,000,000	CARROLL	11	2025-2029
	INITIAL CONSTRUCTION - BRIDGES				
	LAND ACQUISITION	\$40,000	CARROLL	11	2025-2029
	INITIAL CONSTRUCTION - BRIDGES				
	ST IN WINSLOW  S 20  L 72 N OF E RD  L 72 N OF E RD	BRIDGE DECK REPAIRS BRIDGE REPAIR BRIDGE JOINT REPLACE/REPAIR  PRESERVATION - BRIDGES  BRIDGE DECK OVERLAY BRIDGE DECK REPAIRS BRIDGE REPAIR BRIDGE JOINT REPLACE/REPAIR PRESERVATION - BRIDGES  L72 N OF ERD  CULVERT (NEW) CULVERT REPLACEMENT  INITIAL CONSTRUCTION - BRIDGES  L72 N OF ERD  LAND ACQUISITION	BRIDGE DECK REPAIRS BRIDGE REPAIR BRIDGE JOINT REPLACE/REPAIR  PRESERVATION - BRIDGES  BRIDGE DECK OVERLAY BRIDGE DECK REPAIRS BRIDGE REPAIR BRIDGE JOINT REPLACE/REPAIR PRESERVATION - BRIDGES  L 72 N OF CULVERT (NEW) CULVERT REPLACEMENT  INITIAL CONSTRUCTION - BRIDGES  L 72 N OF ERD  L 72 N OF L AND ACQUISITION \$40,000	BRIDGE DECK REPAIRS BRIDGE REPAIR BRIDGE JOINT REPLACE/REPAIR  PRESERVATION - BRIDGES  BRIDGE DECK OVERLAY BRIDGE DECK REPAIRS BRIDGE DECK REPAIRS BRIDGE REPAIR BRIDGE JOINT REPLACE/REPAIR PRESERVATION - BRIDGES  L72 N OF CULVERT (NEW) CULVERT REPLACEMENT  INITIAL CONSTRUCTION - BRIDGES  L72 N OF LAND ACQUISITION \$40,000 CARROLL ERD	BRIDGE DECK REPAIRS BRIDGE APAIR BRIDGE JOINT REPLACE/REPAIR  PRESERVATION - BRIDGES   BRIDGE DECK OVERLAY BRIDGE DECK OVERLAY BRIDGE DECK REPAIRS BRIDGE REPAIR BRIDGE REPAIR BRIDGE REPAIR PRESERVATION - BRIDGES  L72 N OF CULVERT (NEW) CULVERT REPLACEMENT  INITIAL CONSTRUCTION - BRIDGES  L72 N OF ERD  LAND ACQUISITION \$40,000 CARROLL 11

Route / Street	Location	Improvements	Est. Cost	County	MYP Ye	ars
		TAMP Category			Past Cui	rrent
ILL 75	PECATONICA RIVER IN FREEPORT	BRIDGE DECK OVERLAY BRIDGE DECK REPAIRS BRIDGE REPAIR BRIDGE JOINT REPLACE/REPAIR	\$500,000	STEPHENSON	1 2025	5-2029
		PRESERVATION - BRIDGES				
		07117177 01771 11	*******	0777117110011		
ILL 75	HOWARD AVE TO 0.3 MI N OF E RIVER RD NE OF FREEPORT Miles = 1.97	STANDARD OVERLAY ADA IMPROVEMENTS	\$1,200,000	STEPHENSON	2 2025	5-2029
Roadway Informati	ion	REHABILITATION - PAVEMENTS	]			
Miles AADT 1.97 2,475	Truck Pct NHS 10.8 N		1			
ILL 75	AT CHURCH RD 1 MI W OF DAVIS WCL	INTERSECTION RECONSTN	\$2,800,000	STEPHENSON	2 2025	5-2029
		SAFETY				
ILL 75	AT CHURCH RD 1 MI W OF DAVIS WCL	LAND ACQUISITION	\$300,000	STEPHENSON	2 2025	5-2029
		SAFETY	]			
ILL 75	AT CHURCH RD 1 MI W OF DAVIS WCL	UTILITY ADJUSTMENT	\$20,000	STEPHENSON	2 2025	5-2029
		SAFETY	]			

Route / Street	Location	Improvements	Est. Cost	County	MYP Years
		TAMP Category			Past Current
ILL 75	ROCK RIVER IN ROCKTON	BRIDGE REPLACEMENT	\$12,500,000	WINNEBAGO	5 2025-2029
		RECONSTRUCTION - BRIDGES		Structure Information Str Number AADT 1010109 7,750	Truck Pct NHS 7 N
ILL 75	ROCK RIVER IN ROCKTON	P.E. (PHASE II)	\$1,250,000	WINNEBAGO	5 <b>2024</b>
		RECONSTRUCTION - BRIDGES			
ILL 75	ROCK RIVER IN ROCKTON	LAND ACQUISITION	\$100,000	WINNEBAGO	5 <b>2024</b>
		RECONSTRUCTION - BRIDGES			
ILL 75	ROCK RIVER IN ROCKTON	UTILITY ADJUSTMENT	\$100,000	WINNEBAGO	5 2025-2029
		RECONSTRUCTION - BRIDGES			

Route / Street	Location	Improvements	Est. Cost	County	MYP Yea	ars
		TAMP Category			Past Curi	rent
ILL 75	ROCK RIVER IN ROCKTON	CONSTRUCTION ENGINEERING	\$1,500,000	WINNEBAGO	5 2025-2	2029
		RECONSTRUCTION - BRIDGES				
ILL 76	0.1 MI N OF WOODSTOCK RD TO 0.2 MI S OF SPRING CREEK RD	INTERSECTION RECONSTN	\$5,100,000	BOONE	2 2025-2	2029
		SAFETY				
ILL 76	0.1 MI N OF WOODSTOCK RD TO 0.2 MI S OF SPRING CREEK RD	LAND ACQUISITION	\$100,000	BOONE	2 <b>202</b>	24
		SAFETY				
ILL 76	0.1 MI N OF WOODSTOCK RD TO 0.2 MI S OF SPRING CREEK RD	UTILITY ADJUSTMENT	\$100,000	BOONE	1 202	24
		SAFETY				
ILL 78	GRANDVIEW AVE IN STOCKTON TO CARROLL CO LINE (VARIOUS CULVERTS)	CULVERT REPLACEMENT CULVERT REHABILITATION	\$2,600,000	JO DAVIESS	11 2025-2	2029
		MISCELLANEOUS IMPROVEMENTS				

Route / Street	Location	Improvements	Est. Cost	County	MYP Years
		TAMP Category			Past Current
ILL 78	GRANDVIEW AVE IN STOCKTON TO CARROLL CO LINE (VARIOUS CULVERTS)	LAND ACQUISITION	\$100,000	JO DAVIESS	11 2024
		MISCELLANEOUS IMPROVEMENTS			
ILL 78	MUDDY PLUM RIVER 2.5 MI N OF CARROLL CO LINE	BRIDGE REPLACEMENT	\$3,400,000	JO DAVIESS	2 2025-2029
		RECONSTRUCTION - BRIDGES	]	Structure Information Str Number AADT	Truck Pct NHS
				0430041 550	20 N
ILL 78	MUDDY PLUM RIVER 2.5 MI N OF CARROLL CO LINE	P.E. (PHASE II)	\$340,000	JO DAVIESS	2 2025-2029
		RECONSTRUCTION - BRIDGES	1		
			1		
ILL 78	MUDDY PLUM RIVER 2.5 MI N OF CARROLL CO LINE	LAND ACQUISITION	\$20,000	JO DAVIESS	2 2025-2029
		RECONSTRUCTION - BRIDGES	1		
		1,200,101,1001,101,121,1202	J		
ILL 78	DAVIS CREEK 0.5 MI N OF CARROLL CO LINE	BRIDGE REPLACEMENT	\$2,750,000	JO DAVIESS	2 2025-2029
		RECONSTRUCTION - BRIDGES	]	Structure Information	Truck Det MUC
				<u>Str Number AADT</u> 0430042 550	Truck Pct NHS 20 N
ILL 78	DAVIS CREEK 0.5 MI N OF CARROLL CO LINE	P.E. (PHASE II)	\$275,000	JO DAVIESS	2 2025-2029
		RECONSTRUCTION - BRIDGES	]		

Route / Street	Location	Improvements	Est. Cost	County	MYP Years
	•	TAMP Category		•	Past Current
ILL 78	DAVIS CREEK 0.5 MI N OF CARROLL CO LINE	LAND ACQUISITION	\$20,000	JO DAVIESS	2 2025-2029
		RECONSTRUCTION - BRIDGES	]		
ILL 78	CARROLL CREEK IN MT CARROLL TO US 52 / ILL 64	SMART OVERLAY PATCHING COLD MILLING ADA IMPROVEMENTS RETAINING WALL	\$2,900,000	CARROLL	4 2024
		MAINTENANCE - PAVEMENTS			
ILL 78	CARROLL CREEK IN MT CARROLL TO US 52 / ILL 64	LAND ACQUISITION	\$57,000	CARROLL	1 2024
		MAINTENANCE - PAVEMENTS	]		
ILL 78	CARROLL CREEK IN MT CARROLL TO US 52 / ILL 64	UTILITY ADJUSTMENT	\$100,000	CARROLL	3 2024
		MAINTENANCE - PAVEMENTS	]		
ILL 78	COON CREEK 1.8 MI S OF PROPHETSTOWN SCL	BRIDGE DECK OVERLAY BRIDGE DECK REPAIRS BRIDGE REPAIR BRIDGE JOINT REPLACE/REPAIR	\$200,000	WHITESIDE	1 2025-2029
		PRESERVATION - BRIDGES			

Route / Street	Location	Improvements	Est. Cost	County	MYP Years
	·	TAMP Category		•	Past Current
ILL 78	COAL CREEK 1.8 MI N OF ANNAWAN NCL	BRIDGE REPLACEMENT	\$1,949,000	HENRY	2 2025-2029
		RECONSTRUCTION - BRIDGES		Structure Information Str Number AADT	Truck Pct NHS
				0370130 1,450	26 N
ILL 78	COAL CREEK 1.8 MI N OF ANNAWAN NCL	P.E. (PHASE II)	\$200,000	HENRY	2 2025-2029
		RECONSTRUCTION - BRIDGES			
ILL 78	COAL CREEK 1.8 MI N OF ANNAWAN NCL	LAND ACQUISITION	\$50,000	HENRY	2 2025-2029
		RECONSTRUCTION - BRIDGES			
ILL 81 ILL 82 CENTER ST WEST ST	1ST ST IN CAMBRIDGE TO 0.2 MI E OF ILL 82 (N) Miles = 2.33	STANDARD OVERLAY PATCHING COLD MILLING	\$1,300,000	HENRY	4 2025-2029
Roadway Information	on	REHABILITATION - PAVEMENTS			
	Truck Pct NHS 7.6 N				
ILL 81	0.1 MI W OF UNION ST TO 0.3 MI W OF ILL 78 IN KEWANEE Miles = 0.85	RECONSTRUCTION ADA IMPROVEMENTS	\$4,000,000	HENRY	5 2025-2029
Roadway Information Miles AADT 0.85 1,784	on <u>Truck Pct NHS</u> 8.7 N	RECONSTRUCTION - PAVEMENTS			

Route / Street	Location	Improvements	Est. Cost	County	MYP Years
		TAMP Category			Past Current
ILL 81	0.1 MI W OF UNION ST TO 0.3 MI W OF ILL 78 IN KEWANEE	UTILITY ADJUSTMENT	\$200,000	HENRY	5 <b>2024</b>
		RECONSTRUCTION - PAVEMENTS			
ILL 82	AT WOLF RD 1.3 MI N OF GENESEO NCL	INTERSECTION RECONSTN SAFETY IMPROVEMENTS	\$1,956,000	HENRY	1 2025-2029
		SAFETY			
ILL 82	I-80 TO ILL 81 Miles = 9.20	DESIGNED OVERLAY PATCHING	\$13,800,000	HENRY	4 2025-2029
Roadway Information Miles AADT T 9.20 2,040	on <u>Fruck Pct NHS</u> 8.7 N	REHABILITATION - PAVEMENTS			
ILL 82	DITCH 0.3 MI N OF 1700 N	CULVERT REPLACEMENT	\$350,000	HENRY	5 2025-2029
		MISCELLANEOUS IMPROVEMENTS			
ILL 82	DITCH 0.3 MI N OF 1700 N	LAND ACQUISITION	\$20,000	HENRY	5 2025-2029
		MISCELLANEOUS IMPROVEMENTS			

Route / Street	Location	Improvements	Est. Cost	County	MYP Years
		TAMP Category			Past Current
ILL 82	0.5 MI N OF 1200N TO ILL 81 (VARIOUS CULVERTS)	CULVERT REPLACEMENT CULVERT REPAIR	\$900,000	HENRY	4 2025-2029
		MISCELLANEOUS IMPROVEMENTS			
ILL 82	0.5 MI N OF 1200N TO ILL 81 (VARIOUS CULVERTS)	LAND ACQUISITION	\$100,000	HENRY	4 2025-2029
		MISCELLANEOUS IMPROVEMENTS			
ILL 82	ILL 81 IN CAMBRIDGE TO N 700TH AVE Miles = 3.42	STANDARD OVERLAY	\$3,270,000	HENRY	1 2025-2029
Roadway Information	1	REHABILITATION - PAVEMENTS			
	ruck Pct NHS 6.4 N				
ILL 84	0.8 MI S OF FURLONG RD TO US 20 (VARIOUS CULVERTS)	CULVERT REPLACEMENT CULVERT EXTENSION	\$700,000	JO DAVIESS	1 2025-2029
		MISCELLANEOUS IMPROVEMENTS			
ILL 84	0.8 MI S OF FURLONG RD TO US 20 (VARIOUS CULVERTS)	LAND ACQUISITION	\$30,000	JO DAVIESS	1 2025-2029
		MISCELLANEOUS IMPROVEMENTS			

Route / Street	Location	Improvements	Est. Cost	County	MYP Years
		TAMP Category			Past Current
	DUKE CREEK N OF HANOVER NCL TO SE OF GARFIELD ST IN HANOVER Miles = 0.79	DESIGNED OVERLAY PATCHING ADA IMPROVEMENTS COLD MILLING RETAINING WALL	\$2,000,000	JO DAVIESS	5 <b>2024</b>
Roadway Information Miles AADT Truck F 0.79 2,134 10.1	P <u>ct_NHS</u> IY	REHABILITATION - PAVEMENTS			
	0.2 MI N OF DOTY RD S OF SAVANNA TO WHITESIDE CO LINE Miles = 10.40	STANDARD OVERLAY	\$4,640,000	CARROLL	2 2025-2029
Roadway Information		REHABILITATION - PAVEMENTS	]		
Miles AADT Truck P 10.40 4,553 12.9					
	CARROLL CO LINE TO US 30 Miles = 6.69	STANDARD OVERLAY	\$3,000,000	WHITESIDE	2 2025-2029
Roadway Information		REHABILITATION - PAVEMENTS	1		
Miles AADT Truck P 6.69 6,210 13.5			J		
ILL 84	US 30 TO 0.2 MI N OF 10TH AVE N (RIVERVIEW DR) N OF ALBANY	NEW SHOULDERS GUARDRAIL GRADING DRAINAGE MAINTENANCE - PAVEMENTS	\$2,000,000	WHITESIDE	1 2025-2029

Rou	te / Street	Location	Improvements	Est. Cost	County		P Years
			TAMP Category			Past	t Current
ILL 84 ILL 92	! !	LL 84 (N) TO ILL 5 IN SILVIS Miles = 1.43	RECONSTRUCTION TRAF SIGNAL REPLACEMENT ADA IMPROVEMENTS	\$10,000,000	ROCK ISLAND	2	2025-2029
	y Information		RECONSTRUCTION - PAVEMENTS				
Miles 1.35	8,340 5.6						
0.08	10,400 3.2						
ILL 84 ILL 92	1	LL 84 (N) TO ILL 5 IN SILVIS	P.E. (PHASE II)	\$1,500,000	ROCK ISLAND	4	2025-2029
			RECONSTRUCTION - PAVEMENTS				
ILL 84 ILL 92	ı	LL 84 (N) TO ILL 5 IN SILVIS	LAND ACQUISITION	\$800,000	ROCK ISLAND	2	2025-2029
			RECONSTRUCTION - PAVEMENTS				
ILL 84 ILL 92	ı	LL 84 (N) TO ILL 5 IN SILVIS	UTILITY ADJUSTMENT	\$200,000	ROCK ISLAND	2	2025-2029
			RECONSTRUCTION - PAVEMENTS				
ILL 84 ILL 92	ı	LL 84 (N) TO ILL 5 IN SILVIS	CONSTRUCTION ENGINEERING	\$1,000,000	ROCK ISLAND	2	2025-2029
			RECONSTRUCTION - PAVEMENTS				

Route / Street	Location	Improvements	Est. Cost	County	MYP Years
•	•	TAMP Category			Past Current
ILL 84	ROCK RIVER AT ROCK ISLAND CO LINE	BRIDGE NEW DECK	\$15,000,000	HENRY	2 2025-2029
	ILLINOIS SPECIAL BRIDGE PROGRAM PROJECT.				
		REHABILITATION - BRIDGES	]	Structure Information	
				Str Number         AADT           0370128         12,000	Truck Pct NHS 2 Y
ILL 84	ROCK RIVER AT ROCK ISLAND CO LINE	P.E. (PHASE I)	\$1,200,000	HENRY	2 <b>2024</b>
	ILLINOIS SPECIAL BRIDGE PROGRAM PROJECT.				
		REHABILITATION - BRIDGES			
ILL 84	ROCK RIVER AT ROCK ISLAND CO LINE	P.E. (PHASE II) P.E. (CONSULTANT PLANS)	\$1,200,000	HENRY	2 2025-2029
	ILLINOIS SPECIAL BRIDGE PROGRAM PROJECT.				
		REHABILITATION - BRIDGES			
ILL 84	ROCK RIVER AT ROCK ISLAND CO LINE	CONSTRUCTION ENGINEERING	\$1,500,000	HENRY	2 2025-2029
	ILLINOIS SPECIAL BRIDGE PROGRAM PROJECT.				
		REHABILITATION - BRIDGES	]		

Route / Street	Location	Improvements	Est. Cost	County	MYP Years
	•	TAMP Category		•	Past Current
ILL 84 CLEVELAND RD	ILL 84: ROCK RIVER AT ROCK ISLAND CO LINE TO 0.2 MI N OF US 6 & CLEVELAND RD: ILL 84 TO 0.2 MI E Miles = 2.43	RECONSTRUCTION DRAINAGE BI-DIRECT LEFT TURN LANE TRAF SIGNAL INSTALLATION	\$10,000,000	HENRY	5 2025-2029
Roadway Information Miles AADT Truc	ok Dot NIJS	RECONSTRUCTION - PAVEMENTS			
0.72 11,474	6.3 N				
ILL 84 CLEVELAND RD	ILL 84: ROCK RIVER AT ROCK ISLAND CO LINE TO 0.2 MI N OF US 6 & CLEVELAND RD: ILL 84 TO 0.2 MI E	LAND ACQUISITION	\$1,000,000	HENRY	3 2024
		RECONSTRUCTION - PAVEMENTS			
ILL 84 CLEVELAND RD	ILL 84: ROCK RIVER AT ROCK ISLAND CO LINE TO 0.2 MI N OF US 6 & CLEVELAND RD: ILL 84 TO 0.2 MI E	RR CROSSING IMPROVEMENT	\$1,000,000	HENRY	2 2025-2029
		RECONSTRUCTION - PAVEMENTS			
ILL 84 CLEVELAND RD	ILL 84: ROCK RIVER AT ROCK ISLAND CO LINE TO 0.2 MI N OF US 6 & CLEVELAND RD: ILL 84 TO 0.2 MI E	UTILITY ADJUSTMENT	\$250,000	HENRY	5 2025-2029
		RECONSTRUCTION - PAVEMENTS			

Route / Stre	et Location	Improvements	Est. Cost	County	MYP Years
		TAMP Category			Past Current
ILL 84 CLEVELAND RD	ILL 84: ROCK RIVER AT ROCK ISLAND CO LINE TO 0.2 MI N OF US 6 & CLEVELAND RD: ILL 84 TO 0.2 MI E	CONSTRUCTION ENGINEERING	\$1,100,000	HENRY	5 2025-2029
	[	RECONSTRUCTION - PAVEMENTS			
ILL 92	ILL 92 MISSISSIPPI RIVER  IOWA LEAD AGENCY; ILLINOIS' SHARE OF THE COST.	BRIDGE DECK OVERLAY BRIDGE JOINT REPLACE/REPAIR BRIDGE REPAIR	\$2,500,000	ROCK ISLAND	2 2025-2029
		PRESERVATION - BRIDGES			
ILL 92	MISSISSIPPI RIVER	BRIDGE REPAIR	\$200,000	ROCK ISLAND	5 <b>2024</b>
	IOWA LEAD AGENCY; ILLINOIS' SHARE OF THE COST.				
		MAINTENANCE - BRIDGES			
ILL 92	238TH ST IN ILLINOIS CITY TO ILL 192 Miles = 4.59	STANDARD OVERLAY PATCHING	\$1,608,000	ROCK ISLAND	1 2025-2029
Roadway Inform Miles AADT 4.59 1,246	Truck Pct NHS	REHABILITATION - PAVEMENTS			
ILL 92	0.2 MI N OF ILL 192 TO 0.4 MI N OF BRIGHTS CT W OF ANDALUSIA Miles = 2.52	RECONSTRUCTION WIDENING EXISTING PAVEMENT CULVERT REPLACEMENT	\$10,000,000	ROCK ISLAND	19 2025-2029
Roadway Inform Miles AADT 2.52 725	nation Truck Pct NHS 5.5 N	RECONSTRUCTION - PAVEMENTS			

Route / Street	Location	Improvements	Est. Cost	County	MYP Years
		TAMP Category			Past Current
ILL 92	0.2 MI N OF ILL 192 TO 0.4 MI N OF BRIGHTS CT W OF ANDALUSIA	P.E. (PHASE I) P.E. (CONSULTANT TSL)	\$1,150,000	ROCK ISLAND	2 2025-2029
	[	RECONSTRUCTION - PAVEMENTS			
ILL 92	0.2 MI N OF ILL 192 TO 0.4 MI N OF BRIGHTS CT W OF ANDALUSIA	P.E. (PHASE II)	\$1,000,000	ROCK ISLAND	2 2025-2029
		RECONSTRUCTION - PAVEMENTS			
ILL 92	0.2 MI N OF ILL 192 TO 0.4 MI N OF BRIGHTS CT W OF ANDALUSIA	LAND ACQUISITION	\$300,000	ROCK ISLAND	15 2025-2029
		RECONSTRUCTION - PAVEMENTS			
ILL 92	0.2 MI N OF ILL 192 TO 0.4 MI N OF BRIGHTS CT W OF ANDALUSIA	UTILITY ADJUSTMENT	\$50,000	ROCK ISLAND	8 2025-2029
		RECONSTRUCTION - PAVEMENTS			
ILL 92	115TH ST (W) IN ANDALUSIA TO 0.4 MI E OF ILL 92 (N) Miles = 6.00	STANDARD OVERLAY PATCHING	\$3,509,000	ROCK ISLAND	5 2025-2029
Roadway Information Miles AADT True 6.00 5,828	ck Pct NHS 8.3 N	REHABILITATION - PAVEMENTS			

Route / Street	Location	Improvements	Est. Cost	County	MYP Years
	•	TAMP Category		•	Past Current
ILL 92	115TH ST (W) IN ANDALUSIA TO 0.4 MI E OF ILL 92 (N)	CULVERT REPLACEMENT NEW SHOULDERS GUARDRAIL	\$8,000,000	ROCK ISLAND	3 2025-2029
		MISCELLANEOUS IMPROVEMENTS			
ILL 92	115TH ST (W) IN ANDALUSIA TO 0.4 MI E OF ILL 92 (N)	P.E. (PHASE I) P.E. (CONSULTANT TSL)	\$1,000,000	ROCK ISLAND	2 <b>2024</b>
		MISCELLANEOUS IMPROVEMENTS	1		
			4		
ILL 92	115TH ST (W) IN ANDALUSIA TO 0.4 MI E OF ILL 92 (N)	P.E. (PHASE II)	\$600,000	ROCK ISLAND	2 2025-2029
		P.E. (CONSULTANT PLANS)			
		MISCELLANEOUS IMPROVEMENTS	1		
			1		
ILL 92	115TH ST (W) IN ANDALUSIA TO 0.4 MI E OF ILL 92 (N)	LAND ACQUISITION	\$400,000	ROCK ISLAND	3 2025-2029
	· ,				
		MISCELLANEOUS IMPROVEMENTS	1		
			-		
ILL 92	FANCY CREEK 0.5 MI E OF ANDALUSIA	BRIDGE REPLACEMENT	\$1,500,000	ROCK ISLAND	3 2025-2029
		RECONSTRUCTION - BRIDGES	]	Structure Information	Truck Det NUIC
				<u>Str Number AADT</u> 0810076 5,000	Truck Pct NHS 6 N

Route / Street	Location	Improvements	Est. Cost	County	MYP Years
		TAMP Category			Past   Current
ILL 92	FANCY CREEK 0.5 MI E OF ANDALUSIA	P.E. (PHASE II)	\$150,000	ROCK ISLAND	3 2025-2029
		RECONSTRUCTION - BRIDGES			
ILL 92	FANCY CREEK 0.5 MI E OF ANDALUSIA	LAND ACQUISITION	\$40,000	ROCK ISLAND	3 2025-2029
		RECONSTRUCTION - BRIDGES			
ILL 92	FANCY CREEK 0.5 MI E OF ANDALUSIA	UTILITY ADJUSTMENT	\$20,000	ROCK ISLAND	3 2025-2029
		RECONSTRUCTION - BRIDGES			
ILL 92	ILL 84 (N) IN SILVIS TO 48TH ST IN MOLINE Miles = 3.70	RECONSTRUCTION TRAF SIGNAL REPLACEMENT ADA IMPROVEMENTS	\$40,000,000	ROCK ISLAND	2 2025-2029
Roadway Information		RECONSTRUCTION - PAVEMENTS			
Miles AADT T 2.40 8,235	Truck Pct NHS 5.5 Y				
1.30 6,162	6.8 Y				
ILL 92	ILL 84 (N) IN SILVIS TO 48TH ST IN MOLINE	P.E. (PHASE I)	\$3,000,000	ROCK ISLAND	3 2025-2029
		RECONSTRUCTION - PAVEMENTS			

Route / Street	Location	Improvements	Est. Cost	County	MYP Years
		TAMP Category			Past Current
ILL 92	ILL 84 (N) IN SILVIS TO 48TH ST IN MOLINE	P.E. (PHASE II)	\$4,000,000	ROCK ISLAND	2 2025-2029
		RECONSTRUCTION - PAVEMENTS			
ILL 136	MISSISSIPPI RIVER IN FULTON	BRIDGE DECK OVERLAY	\$1,700,000	WHITESIDE	4 2025-2029
	IOWA LEAD AGENCY; ILLINOIS' SHARE OF THE COST.				
		PRESERVATION - BRIDGES			
ILL 173	0.4 MI E OF LYFORD RD TO 0.1 MI W OF WINNEBAGO CO LINE Miles = 0.52	STANDARD OVERLAY PATCHING COLD MILLING	\$1,000,000	WINNEBAGO	5 2025-2029
	ick Pct NHS	REHABILITATION - PAVEMENTS			
0.52 7,831	7.2 Y				
ILL 173	CALEDONIA RD	INTERSECTION IMPROVEMENT SAFETY IMPROVEMENTS	\$2,633,000	BOONE	1 2025-2029
		SAFETY			
ILL 173	0.4 MI E OF ILL 76 TO MCHENRY CO LINE Miles = 7.40	DESIGNED OVERLAY CULVERT REPLACEMENT PATCHING	\$14,000,000	BOONE	8 2025-2029
Roadway Information		REHABILITATION - PAVEMENTS			
	<u>lck Pct NHS</u> 12.5 Y				
•	12.5 Y				

Route / Street	Location	Improvements	Est. Cost	County	MYP Years
		TAMP Category			Past Current
ILL 173	0.3 MI E OF CENTERVILLE RD TO 0.3 MI E OF EAST ST IN CAPRON Miles = 0.57	RECONSTRUCTION ADA IMPROVEMENTS	\$4,000,000	BOONE	4 2025-2029
Roadway Information		RECONSTRUCTION - PAVEMENTS			
Miles AADT Truc 0.57 5,169 1	ek Pct NHS 2.5 Y		•		
ILL 173	0.4 MI E OF ILL 76 TO MCHENRY CO LINE	P.E. (PHASE II)	\$1,467,000	BOONE	1 2024
		REHABILITATION - PAVEMENTS			
ILL 173	0.4 MI E OF ILL 76 TO MCHENRY CO LINE	LAND ACQUISITION	\$2,650,000	BOONE	3 2025-2029
		REHABILITATION - PAVEMENTS			
ILL 173	0.4 MI E OF ILL 76 TO MCHENRY CO LINE	UTILITY ADJUSTMENT	\$600,000	BOONE	8 2025-2029
		REHABILITATION - PAVEMENTS			
ILL 173	0.4 MI E OF ILL 76 TO MCHENRY CO LINE	CONSTRUCTION ENGINEERING	\$2,160,000	BOONE	2 2025-2029
		REHABILITATION - PAVEMENTS			

Location Improvements		Est. Cost	Cost County		MYP Years		
·	TAMP Category		•	Past	Current		
UP RR 2.5 MI S OF ILL 75 & ROCKTON RD 2.6 MI S OF ILL 75	BRIDGE REPLACEMENT	\$12,000,000	WINNEBAGO	8	2025-2029		
	RECONSTRUCTION - BRIDGES		Structure Information	Truck P	ct NHS		
			-	7	Υ		
			1010030 6,700	7	Y		
			1010031 8,550	6	Υ		
			1010032 8,550	6	Υ		
UP RR 2.5 MI S OF ILL 75 & ROCKTON RD 2.6 MI S OF ILL 75	RR ENGINEERING	\$500,000	WINNEBAGO	3	2024		
	RECONSTRUCTION - BRIDGES						
UP RR 2.5 MI S OF ILL 75 & ROCKTON RD 2.6 MI S OF ILL 75	LAND ACQUISITION	\$75,000	WINNEBAGO	8	2024		
	RECONSTRUCTION - BRIDGES						
UP RR 2.5 MI S OF ILL 75 & ROCKTON RD 2.6 MI S OF ILL 75	CONSTRUCTION ENGINEERING	\$1,187,000	WINNEBAGO	2	2025-2029		
	RECONSTRUCTION - BRIDGES						
	UP RR 2.5 MI S OF ILL 75 & ROCKTON RD 2.6 MI S OF ILL 75  UP RR 2.5 MI S OF ILL 75 & ROCKTON RD 2.6 MI S OF ILL 75  UP RR 2.5 MI S OF ILL 75 & ROCKTON RD 2.6 MI S OF ILL 75	UP RR 2.5 MI S OF ILL 75 & ROCKTON RD 2.6 MI S OF ILL 75  UP RR 2.5 MI S OF ILL 75 & ROCKTON RD 2.6 MI S OF ILL 75  RECONSTRUCTION - BRIDGES  UP RR 2.5 MI S OF ILL 75 & ROCKTON RD 2.6 MI S OF ILL 75  RECONSTRUCTION - BRIDGES  UP RR 2.5 MI S OF ILL 75 & ROCKTON RD 2.6 MI S OF ILL 75  CONSTRUCTION - BRIDGES  UP RR 2.5 MI S OF ILL 75 & ROCKTON RD 2.6 MI S OF ILL 75  CONSTRUCTION - BRIDGES  UP RR 2.5 MI S OF ILL 75 & ROCKTON RD 2.6 MI S OF ILL 75  CONSTRUCTION ENGINEERING	UP RR 2.5 MI S OF ILL 75 & ROCKTON RD 2.6 MI S OF ILL 75  UP RR 2.5 MI S OF ILL 75 & ROCKTON RD 2.6 MI S OF ILL 75  RECONSTRUCTION - BRIDGES  UP RR 2.5 MI S OF ILL 75 & ROCKTON RD 2.6 MI S OF ILL 75  RECONSTRUCTION - BRIDGES  UP RR 2.5 MI S OF ILL 75 & ROCKTON RD 2.6 MI S OF ILL 75  RECONSTRUCTION - BRIDGES  UP RR 2.5 MI S OF ILL 75 & ROCKTON RD 2.6 MI S OF ILL 75  RECONSTRUCTION - BRIDGES  UP RR 2.5 MI S OF ILL 75 & ROCKTON RD 2.6 MI S OF ILL 75  RECONSTRUCTION - BRIDGES  UP RR 2.5 MI S OF ILL 75 & ROCKTON RD 2.6 MI S OF ILL 75  RECONSTRUCTION - BRIDGES  S1,187,000	TAMP Category   S12,000,000   WINNEBAGO   RECONSTRUCTION - BRIDGES   Structure Information   Str Number   AADT   1010029   6,700   1010030   6,700   1010030   8,550   1010032   8,550   10100	TAMP Category		

Route / Street	Location	Improvements	Est. Cost	County		P Years
	•	TAMP Category			Past	Current
	DRY CREEK 0.3 MI N OF MCCURRY RD; N & S KINNIKINNICK CREEK 0.1 MI & 0.8 MI S OF HONONEGAH RD	BRIDGE REPLACEMENT	\$12,000,000	WINNEBAGO	5	2025-2029
		RECONSTRUCTION - BRIDGES		Structure Information Str Number AADT		Pct NHS
				1010033 8,550	6	Y
				1010034 8,550	6	Υ
				1010035 12,850	3	Υ
				1010036 12,850	3	Υ
				1010037 12,850	3	Υ
	DRY CREEK 0.3 MI N OF MCCURRY RD; N & S KINNIKINNICK CREEK 0.1 MI & 0.8 MI S OF HONONEGAH RD	P.E. (PHASE II)	\$1,200,000	WINNEBAGO	5	2024
		RECONSTRUCTION - BRIDGES				
	DRY CREEK 0.3 MI N OF MCCURRY RD; N & S KINNIKINNICK CREEK 0.1 MI & 0.8 MI S OF HONONEGAH RD	LAND ACQUISITION	\$150,000	WINNEBAGO	5	2024
		RECONSTRUCTION - BRIDGES				
	DRY CREEK 0.3 MI N OF MCCURRY RD; N & S KINNIKINNICK CREEK 0.1 MI & 0.8 MI S OF HONONEGAH RD	CONSTRUCTION ENGINEERING	\$1,435,000	WINNEBAGO	1	2025-2029
		RECONSTRUCTION - BRIDGES				

Route / Street	Location	Improvements	Est. Cost	County	MYF	<b>Years</b>
		TAMP Category			Past	Current
	WINDSOR RD IN LOVES PARK TO 0.3 MI S OF ILL 173 N MACHESNEY PARK Miles = 2.98	STANDARD OVERLAY COLD MILLING PATCHING ADA IMPROVEMENTS	\$4,080,000	WINNEBAGO	1 :	2025-2029
Roadway Information		REHABILITATION - PAVEMENTS				
Miles         AADT         Truck Policy           2.98         18,719         3.4	ct NHS Y					
N 2ND ST	SNOW AVE IN LOVES PARK TO WHITMAN ST IN ROCKFORD & FORREST HILLS RD FROM ANDSTROM RD TO ILL 251 Miles = 2.49	DESIGNED OVERLAY COLD MILLING PATCHING ADA IMPROVEMENTS RETAINING WALL	\$4,010,000	WINNEBAGO	4 :	2025-2029
Roadway Information		REHABILITATION - PAVEMENTS				
Miles AADT Truck Po 2.15 27,892 4.3	<u>ct NHS</u> Y					
0.34 17,500 4.1	Υ					
	KISHWAUKEE ST TO E OF 9TH ST IN ROCKFORD Miles = 0.51	RECONSTRUCTION	\$5,500,000	WINNEBAGO	4	2025-2029
Roadway Information Miles AADT Truck Po 0.51 13,614 9.7	ct NHS Y	RECONSTRUCTION - PAVEMENTS				
ILL 251 HARRISON AVE	KISHWAUKEE ST TO E OF 9TH ST IN ROCKFORD	P.E. (PHASE II)	\$550,000	WINNEBAGO	4	2025-2029
		RECONSTRUCTION - PAVEMENTS				
ILL 251 HARRISON AVE	KISHWAUKEE ST TO E OF 9TH ST IN ROCKFORD	LAND ACQUISITION	\$1,000,000	WINNEBAGO	4	2025-2029
		RECONSTRUCTION - PAVEMENTS				

Route / Street	Location	Improvements	Est. Cost	County	MYP Years
		TAMP Category			Past Current
ILL 251 HARRISON AVE	KISHWAUKEE ST TO E OF 9TH ST IN ROCKFORD	UTILITY ADJUSTMENT	\$200,000	WINNEBAGO	4 2025-2029
		RECONSTRUCTION - PAVEMENTS			
ILL 251 ILL 38	ILL 251: 0.3 MI N OF FLAGG RD TO 0.2 MI S OF ILL 38 (E) & ILL 38: ILL 251 TO 0.1 MI E IN ROCHELLE Miles = 1.08	RECONSTRUCTION BI-DIRECT LEFT TURN LANE STORM SEWER (NEW) BIKEWAY ADA IMPROVEMENTS	\$6,425,000	OGLE	20 2025-2029
Roadway Information		RECONSTRUCTION - PAVEMENTS			
Miles AADT Tru 0.81 8,393	uck Pct NHS 6.7 N				
0.27 8,074	4.6 Y				
ILL 251 ILL 38	ILL 251: 0.3 MI N OF FLAGG RD TO 0.2 MI S OF ILL 38 (E) & ILL 38: ILL 251 TO 0.1 MI E IN ROCHELLE Miles = 0.01	ADDITIONAL LANES	\$2,575,000	OGLE	6 2025-2029
		INITIAL CONSTRUCTION - PAVEMENTS			
ILL 251 ILL 38	ILL 251: 0.3 MI N OF FLAGG RD TO 0.2 MI S OF ILL 38 (E) & ILL 38: ILL 251 TO 0.1 MI E IN ROCHELLE	LAND ACQUISITION	\$1,800,000	OGLE	13 2025-2029
		RECONSTRUCTION - PAVEMENTS			
ILL 251 ILL 38	ILL 251: 0.3 MI N OF FLAGG RD TO 0.2 MI S OF ILL 38 (E) & ILL 38: ILL 251 TO 0.1 MI E IN ROCHELLE	UTILITY ADJUSTMENT	\$100,000	OGLE	20 2025-2029
		RECONSTRUCTION - PAVEMENTS			

Route / Street	Location	Improvements	Est. Cost	County		Years
		TAMP Category			Past	Current
ILL 251 ILL 38	ILL 251: 0.3 MI N OF FLAGG RD TO 0.2 MI S OF ILL 38 (E) & ILL 38: ILL 251 TO 0.1 MI E IN ROCHELLE	CONSTRUCTION ENGINEERING	\$1,350,000	OGLE	2 20	)25-2029
		RECONSTRUCTION - PAVEMENTS				
ILL 251	TOLLWAY RAMP (EB) TO STEWARD RD S OF ROCHELLE Miles = 0.10	STANDARD OVERLAY COLD MILLING PATCHING	\$250,000	OGLE	1	2024
Roadway Information		REHABILITATION - PAVEMENTS				
Miles AADT Truck 0.10 6,850 4	<u>c Pct NHS</u> 1.6 N					
27TH ST	ILL 5 TO 52ND AVE IN MOLINE Miles = 0.37	RECONSTRUCTION ADA IMPROVEMENTS	\$12,000,000	ROCK ISLAND	2 20	)25-2029
Roadway Information		RECONSTRUCTION - PAVEMENTS				
Miles AADT Truck 0.37 9,357	<u>k Pct NHS</u> 4.4 N		1			
27TH ST	ILL 5 TO 52ND AVE IN MOLINE	P.E. (PHASE I)	\$400,000	ROCK ISLAND	2	2024
		RECONSTRUCTION - PAVEMENTS				
27TH ST	ILL 5 TO 52ND AVE IN MOLINE	P.E. (PHASE II)	\$1,200,000	ROCK ISLAND	2 20	)25-2029
		RECONSTRUCTION - PAVEMENTS				

Route / Street	Location	Improvements	Est. Cost	County	MY	P Years
		TAMP Category			Pas	t Current
27TH ST	ILL 5 TO 52ND AVE IN MOLINE	LAND ACQUISITION	\$2,000,000	ROCK ISLAND	2	2025-2029
		RECONSTRUCTION - PAVEMENTS				
27TH ST	ILL 5 TO 52ND AVE IN MOLINE	UTILITY ADJUSTMENT	\$200,000	ROCK ISLAND	2	2025-2029
		RECONSTRUCTION - PAVEMENTS				
27TH ST	ILL 5 TO 52ND AVE IN MOLINE	CONSTRUCTION ENGINEERING	\$1,200,000	ROCK ISLAND	2	2025-2029
		RECONSTRUCTION - PAVEMENTS				
	AT ROCK RIVER & OVER I-280; 52ND AVE TO AIRPORT RD IN MOLINE Miles = 0.65  ILLINOIS SPECIAL BRIDGE PROGRAM PROJECT.	BRIDGE REPLACEMENT RECONSTRUCTION BRIDGE REHABILITATION	\$45,000,000	ROCK ISLAND	2	2025-2029
Roadway Information		RECONSTRUCTION - BRIDGES		Structure Information		
Miles AADT Truck F 0.65 11,275 4.1				<u>Str Number AADT</u> 0810047 11,400	Truck 4	Pct NHS N
0.00 11,273 4.	ı ıv			0810166 11,400	4	N N
	ROCK RIVER & I-280; 52ND AVE TO AIRPORT RD IN MOLINE	P.E. (PHASE I) P.E. (CONSULTANT TSL)	\$3,000,000	ROCK ISLAND	2	2024
	ILLINOIS SPECIAL BRIDGE PROGRAM PROJECT.					
	Γ	RECONSTRUCTION - BRIDGES				

Route / Street	Location	Improvements	Est. Cost	County	MYP Years
	·	TAMP Category		•	Past Current
27TH ST	ROCK RIVER & I-280; 52ND AVE TO AIRPORT RD IN MOLINE	P.E. (PHASE II)	\$4,500,000	ROCK ISLAND	2 2025-2029
	ILLINOIS SPECIAL BRIDGE PROGRAM PROJECT.				
		RECONSTRUCTION - BRIDGES			
27TH ST	ROCK RIVER & I-280; 52ND AVE TO AIRPORT RD IN MOLINE	LAND ACQUISITION	\$500,000	ROCK ISLAND	2 2025-2029
	ILLINOIS SPECIAL BRIDGE PROGRAM PROJECT.				
		RECONSTRUCTION - BRIDGES			
27TH ST	ROCK RIVER & I-280; 52ND AVE TO AIRPORT RD IN	UTILITY ADJUSTMENT	\$200,000	ROCK ISLAND	2 2025-2029
	MOLINE				
	ILLINOIS SPECIAL BRIDGE PROGRAM PROJECT.				
		RECONSTRUCTION - BRIDGES			
27TH ST	ROCK RIVER & I-280; 52ND AVE TO AIRPORT RD IN MOLINE	CONSTRUCTION ENGINEERING	\$4,500,000	ROCK ISLAND	2 2025-2029
	ILLINOIS SPECIAL BRIDGE PROGRAM PROJECT.				
		RECONSTRUCTION - BRIDGES			
ANDALUSIA RD	0.7 MI E OF ILL 92 IN ROCK ISLAND	CULVERT REPLACEMENT	\$1,000,000	ROCK ISLAND	2 2025-2029
	ISOLATED STRUCTURE THAT WILL BE NEGOTIATED FOR T	RANSFER WITH FUTURE ROADWAY IMPROVEMEI	NT.		
		RECONSTRUCTION - BRIDGES		Structure Information Str Number AADT 0812006 6,650	Truck Pct NHS

Route / Street	Location	Improvements	Est. Cost	County	MYP Years
	•	TAMP Category			Past Current
ANDALUSIA RD	0.7 MI E OF ILL 92 IN ROCK ISLAND	RR ENGINEERING	\$50,000	ROCK ISLAND	2 2025-2029
	ISOLATED STRUCTURE THAT WILL BE NEGOTIATED FOR	R TRANSFER WITH FUTURE ROADWAY IMPROVEMENT	:		
		RECONSTRUCTION - BRIDGES			
ANDALUSIA RD	0.7 MI E OF ILL 92 IN ROCK ISLAND	P.E. (PHASE II)	\$70,000	ROCK ISLAND	2 2025-2029
	ISOLATED STRUCTURE THAT WILL BE NEGOTIATED FOR	R TRANSFER WITH FUTURE ROADWAY IMPROVEMENT			
		RECONSTRUCTION - BRIDGES			
ANDALUSIA RD	0.7 MI E OF ILL 92 IN ROCK ISLAND	LAND ACQUISITION	\$60,000	ROCK ISLAND	2 2025-2029
	ISOLATED STRUCTURE THAT WILL BE NEGOTIATED FOR	R TRANSFER WITH FUTURE ROADWAY IMPROVEMENT	<u>.</u>		
		RECONSTRUCTION - BRIDGES			
ANDALUSIA RD	0.7 MI E OF ILL 92 IN ROCK ISLAND	UTILITY ADJUSTMENT	\$20,000	ROCK ISLAND	2 2025-2029
	ISOLATED STRUCTURE THAT WILL BE NEGOTIATED FOR	R TRANSFER WITH FUTURE ROADWAY IMPROVEMENT	:		
		RECONSTRUCTION - BRIDGES			
ARGO FAY RD	ILL 84 TO ILL 78 (VARIOUS CULVERTS)	CULVERT (NEW) CULVERT REPLACEMENT CULVERT REMOVAL MISCELLANEOUS GUARDRAIL	\$3,200,000	CARROLL	4 2025-2029
		INITIAL CONSTRUCTION - BRIDGES		Structure Information Str Number AADT	Truck Pct NHS
				0082005 2,350	17 N

Route / Street	Location	Improvements	Est. Cost	County	MYP Years
		TAMP Category			Past Current
ARGO FAY RD	ILL 84 TO ILL 78 (VARIOUS CULVERTS)	LAND ACQUISITION	\$50,000	CARROLL	4 2025-2029
		INITIAL CONSTRUCTION - BRIDGES			
AVE OF CITIES 19TH ST	AVE OF CITIES: 0.1 MI E OF 54TH ST TO HOSPITAL RD & AT KENNEDY DR; 19TH ST: AVE OF CITIES TO 0.1 MI S OF 35TH AVE IN EAST MOLINE	PRELIMINARY ENGINEERING	\$1,000,000	ROCK ISLAND	1 2025-2029
		SAFETY			
AVE OF CITIES	0.1 MI E OF 54TH ST TO 19TH ST IN EAST MOLINE	P.E. (PHASE I)	\$5,100,000	ROCK ISLAND	1 2025-2029
		RECONSTRUCTION - PAVEMENTS			
AVE OF CITIES 42ND AVE	AT 19TH ST IN EAST MOLINE	P.E. (PHASE I)	\$250,000	ROCK ISLAND	1 2025-2029
		RECONSTRUCTION - PAVEMENTS			
BISHOP HILL RD	W RIVER ST TO W KNOX ST IN BISHOP HILL	ADA IMPROVEMENTS	\$200,000	HENRY	1 2025-2029
		MISCELLANEOUS IMPROVEMENTS			
CANYON RD	CLEAR CREEK 3.4 MI W OF ILL 78	BRIDGE REPLACEMENT	\$3,000,000	JO DAVIESS	1 2025-2029
		RECONSTRUCTION - BRIDGES		Structure Information Str Number AADT 0430030 125	Truck Pct NHS 13 N

Route / Street	Location	Improvements	Est. Cost	County	MYP Years
		TAMP Category			Past Current
FREEPORT RD	STERLING RD TO LYNN BLVD IN STERLING	P.E. (PHASE I)	\$1,400,000	WHITESIDE OGLE	1 2025-2029
		REHABILITATION - PAVEMENTS			
FREEPORT RD	JORDON CREEK 0.4 MI N OF LEE / WHITESIDE CO LINE	CULVERT (NEW)	\$1,150,000	OGLE WHITESIDE	14 <b>2024</b>
	ISOLATED STRUCTURE THAT WILL BE NEGOTIATED FOR	TRANSFER WITH FUTURE ROADWAY IMPROVEMEN	IT.		
		INITIAL CONSTRUCTION - BRIDGES			
FREEPORT RD	JORDON CREEK 6 MI N OF STERLING	BRIDGE REPLACEMENT	\$1,150,000	WHITESIDE	14 <b>2024</b>
	ISOLATED STRUCTURE THAT WILL BE NEGOTIATED FOR	TRANSFER WITH FUTURE ROADWAY IMPROVEMEN	IT.		
		RECONSTRUCTION - BRIDGES		Structure Information Str Number AADT	Truck Pct NHS
				0980049 1,800	8 N
HARRISON RD	0.2 MI N OF WISHOP RD	CULVERT REPLACEMENT	\$750,000	WINNEBAGO	4 2025-2029
	ISOLATED STRUCTURE THAT WILL BE NEGOTIATED FOR	TRANSFER WITH FUTURE ROADWAY IMPROVEMEN	T.		
		MISCELLANEOUS IMPROVEMENTS			
HARRISON RD	0.2 MI N OF WISHOP RD	LAND ACQUISITION	\$20,000	WINNEBAGO	4 2025-2029
	ISOLATED STRUCTURE THAT WILL BE NEGOTIATED FOR	TRANSFER WITH FUTURE ROADWAY IMPROVEMEN MISCELLANEOUS IMPROVEMENTS	TT.		

Route / Street	Location	Improvements	Est. Cost	County	MYP Years
	•	TAMP Category			Past Current
MELUGINS GROVE RD TOWN HALL RD	DITCHES IN US 30 ROW 1 MI & 1.5 MI W OF ILL 251	BRIDGE REPLACEMENT	\$3,000,000	LEE	13 <b>2024</b>
	ISOLATED STRUCTURE THAT WILL BE NEGOTIATED FOR T	RANSFER WITH FUTURE ROADWAY IMPROVEMEN	Т.		
		RECONSTRUCTION - BRIDGES		Structure Information Str Number AADT	Truck Pct NHS
				0520040 25 0520041 10	N/A N N/A N
MOLINE RD	DRAINAGE DITCH 1 MI NE OF LYNDON	BRIDGE DECK OVERLAY BRIDGE DECK REPAIRS BRIDGE REPAIR BRIDGE JOINT REPLACE/REPAIR	\$200,000	WHITESIDE	1 2025-2029
		PRESERVATION - BRIDGES			
MOLINE RD	94TH AVE W OF HILLSDALE	CULVERT REPLACEMENT INTERSECTION IMPROVEMENT	\$1,250,000	ROCK ISLAND	2 2025-2029
	ISOLATED STRUCTURE THAT WILL BE NEGOTIATED FOR T	RANSFER WITH FUTURE ROADWAY IMPROVEMEN	Т.		
		MISCELLANEOUS IMPROVEMENTS			
MOLINE RD	94TH AVE W OF HILLSDALE	LAND ACQUISITION	\$40,000	ROCK ISLAND	2 2025-2029
	ISOLATED STRUCTURE THAT WILL BE NEGOTIATED FOR T	RANSFER WITH FUTURE ROADWAY IMPROVEMEN MISCELLANEOUS IMPROVEMENTS	т.		

Route / Street	Location	Improvements	Est. Cost	County	MYP Years
		TAMP Category			Past Current
OSCO RD	1.6 MI S OF US 6	CULVERT REPLACEMENT	\$450,000	HENRY	2 2025-2029
		MISCELLANEOUS IMPROVEMENTS			
OSCO RD	1.6 MI S OF US 6	LAND ACQUISITION	\$20,000	HENRY	2 2025-2029
		MISCELLANEOUS IMPROVEMENTS			
SPRINGFIELD AVE	N FORK KENT CREEK 0.5 MI S OF ILL 70	BRIDGE REPLACEMENT	\$2,500,000	WINNEBAGO	5 2025-2029
	ISOLATED STRUCTURE THAT WILL BE NEGOTIATED FOR	TRANSFER WITH FUTURE ROADWAY IMPROVEMEI	NT.		
		RECONSTRUCTION - BRIDGES		Structure Information           Str Number         AADT           1010100         7,300	Truck Pct NHS 5 Y
VARIOUS	VARIOUS LOCATIONS (ADA RAMPS)	ADA IMPROVEMENTS	\$7,122,000	DISTRICT-WIDE	8 2025-2029
		MISCELLANEOUS IMPROVEMENTS			
VARIOUS	MISCELLANEOUS LAND ACQUISITION FOR ADA RAMPS	LAND ACQUISITION	\$50,000	DISTRICT-WIDE	6 2024
		MISCELLANEOUS IMPROVEMENTS			

Route / Street	Location	Improvements	Est. Cost	County		<b>Years</b>
		TAMP Category			Past	Current
VARIOUS	MISCELLANEOUS LAND ACQUISITION FOR ADA RAMPS	LAND ACQUISITION	\$250,000	DISTRICT-WIDE	5	2025-2029
		MISCELLANEOUS IMPROVEMENTS				
VARIOUS	VARIOUS LOCATIONS DISTRICTWIDE	BRIDGE CLEANING	\$230,000	HENRY LEE ROCK ISLAND WHITESIDE VARIOUS	2	2024
		PRESERVATION - BRIDGES				
VARIOUS	VARIOUS LOCATIONS DISTRICTWIDE	BRIDGE CLEANING	\$110,000	WINNEBAGO BOONE	2	2024
		PRESERVATION - BRIDGES				
VARIOUS	VARIOUS LOCATIONS DISTRICTWIDE	BRIDGE CLEANING	\$215,000	CARROLL OGLE STEPHENSON WHITESIDE VARIOUS	2	2024
		PRESERVATION - BRIDGES		VARIOUS		
VARIOUS	DISTRICT MISCELLANEOUS	MISCELLANEOUS PROJECTS	\$500,000	DISTRICT-WIDE	5	2024
		MISCELLANEOUS IMPROVEMENTS				

Route / Street	Location	Improvements	Est. Cost	County	MYF	P Years
	•	TAMP Category			Past	Current
VARIOUS	DISTRICT MISCELLANEOUS	MISCELLANEOUS PROJECTS	\$2,500,000	DISTRICT-WIDE	8	2025-2029
		MISCELLANEOUS IMPROVEMENTS				
VARIOUS	BRIDGE DECK SEALING	BRIDGE DECK SEALING	\$670,000	DISTRICT-WIDE	6	2024
		PRESERVATION - BRIDGES				
VARIOUS	BRIDGE DECK SEALING	BRIDGE DECK SEALING	\$3,350,000	DISTRICT-WIDE	5	2025-2029
		PRESERVATION - BRIDGES				
VARIOUS	ENVIRONMENTAL MAINTENANCE & TREE MITIGATION	MISCELLANEOUS	\$50,000	DISTRICT-WIDE	3	2025-2029
		MISCELLANEOUS IMPROVEMENTS				
VARIOUS	HIGHWAY SAFETY IMPROVEMENT PROGRAM PROJECTS	SAFETY IMPROVEMENTS	\$7,947,000	DISTRICT-WIDE	5	2025-2029
		SAFETY				
VARIOUS	SURVEY & RIGHT-OF-WAY DOCUMENTS	P.E. (ROW) P.E. SURVEYS (ROW)	\$1,000,000	DISTRICT-WIDE	2	2024
		MISCELLANEOUS IMPROVEMENTS				

Route / Street	Location	Improvements	Est. Cost	County	MYP Years
	•	TAMP Category		•	Past Current
VARIOUS	SURVEY & RIGHT-OF-WAY DOCUMENTS	P.E. (ROW) P.E. SURVEYS (ROW)	\$1,000,000	DISTRICT-WIDE	2 2025-2029
		MISCELLANEOUS IMPROVEMENTS			
VARIOUS	ON-CALL ENGINEERING	P.E. (PHASE I) P.E. (PHASE II) P.E. (CONSULTANT PLANS)	\$12,000,000	DISTRICT-WIDE	3 2024
		MISCELLANEOUS IMPROVEMENTS			
VARIOUS	ON-CALL ENGINEERING	P.E. (PHASE I) P.E. (PHASE II) P.E. (CONSULTANT PLANS)	\$8,500,000	DISTRICT-WIDE	2 2025-2029
		MISCELLANEOUS IMPROVEMENTS			
VARIOUS	GEOTECHNICAL CONSULTANT	P.E. PROJECT MANAGERS	\$200,000	DISTRICT-WIDE	1 2024
		MISCELLANEOUS IMPROVEMENTS			
VARIOUS	GEOTECHNICAL CONSULTANT	P.E. PROJECT MANAGERS	\$800,000	DISTRICT-WIDE	1 2025-2029
		MISCELLANEOUS IMPROVEMENTS			
VARIOUS	LOCAL ROADS CONSULTANT	P.E. PROJECT MANAGERS	\$500,000	DISTRICT-WIDE	1 2024
		MISCELLANEOUS IMPROVEMENTS			

Route / Street	Location	Improvements	Est. Cost	County	MYP Years
		TAMP Category			Past Current
VARIOUS	LOCAL ROADS CONSULTANT	P.E. PROJECT MANAGERS	\$500,000	DISTRICT-WIDE	1 2025-2029
		MISCELLANEOUS IMPROVEMENTS			
VARIOUS	PROJECT SUPPORT CONSULTANT	P.E. PROJECT MANAGERS	\$200,000	DISTRICT-WIDE	1 2024
		MISCELLANEOUS IMPROVEMENTS			
VARIOUS	PROJECT SUPPORT CONSULTANT	P.E. PROJECT MANAGERS	\$800,000	DISTRICT-WIDE	1 2025-2029
		MISCELLANEOUS IMPROVEMENTS			
VARIOUS	ON-CALL ENGINEERING - STRUCTURES	P.E. (PHASE II)	\$500,000	DISTRICT-WIDE	1 2024
		MISCELLANEOUS IMPROVEMENTS			
VARIOUS	MISCELLANEOUS LAND ACQUISITION	LAND ACQUISITION	\$400,000	DISTRICT-WIDE	4 2025-2029
		MISCELLANEOUS IMPROVEMENTS			
VARIOUS	PRE-LAND ACQUISITION ACTIVITY	PRE-ACQUISITION ACTIVITY	\$50,000	DISTRICT-WIDE	6 2024
		MISCELLANEOUS IMPROVEMENTS			

Route / Street	Location	Improvements	Est. Cost	County	MYP Years
•	•	TAMP Category		•	Past Current
VARIOUS	PRE-LAND ACQUISITION ACTIVITY	PRE-ACQUISITION ACTIVITY	\$50,000	DISTRICT-WIDE	5 2025-2029
		MISCELLANEOUS IMPROVEMENTS			
VARIOUS	POST-LAND ACQUISITION ACTIVITY	POST-ACQUISITION ACTIVITY	\$50,000	DISTRICT-WIDE	6 2024
		MISCELLANEOUS IMPROVEMENTS			
VARIOUS	POST-LAND ACQUISITION ACTIVITY	POST-ACQUISITION ACTIVITY	\$50,000	DISTRICT-WIDE	5 2025-2029
		MISCELLANEOUS IMPROVEMENTS			
VARIOUS	MISCELLANEOUS UTILITY ADJUSTMENTS	UTILITY ADJUSTMENT	\$100,000	DISTRICT-WIDE	5 2024
		MISCELLANEOUS IMPROVEMENTS			
VARIOUS	MISCELLANEOUS UTILITY ADJUSTMENTS	UTILITY ADJUSTMENT	\$500,000	DISTRICT-WIDE	5 2025-2029
		MISCELLANEOUS IMPROVEMENTS			

Route / Street	Location	Improvements	Est. Cost	County	MYP Years
		TAMP Category			Past Current
VARIOUS	CONSTRUCTION ENGINEERING	CONSTRUCTION ENGINEERING	\$10,000,000	DISTRICT-WIDE	2 <b>2024</b>
		MISCELLANEOUS IMPROVEMENTS			
VARIOUS	CONSTRUCTION ENGINEERING	CONSTRUCTION ENGINEERING	\$7,500,000	DISTRICT-WIDE	1 2025-2029
		MISCELLANEOUS IMPROVEMENTS			
VARIOUS	CONSTRUCTION ENGINEERING - MATERIAL TESTING	CONSTRUCTION ENGINEERING CE QA/MATERIALS TESTING	\$500,000	DISTRICT-WIDE	1 2024
		MISCELLANEOUS IMPROVEMENTS			
W LINCOLNWAY	UP RR 1.3 MI N OF US 30	BRIDGE REPLACEMENT	\$1,700,000	WHITESIDE	2 2025-2029
	ISOLATED STRUCTURE THAT WILL BE NEGOTIATED FOR T	RANSFER WITH FUTURE ROADWAY IMPROVEMENT	-		
		RECONSTRUCTION - BRIDGES		Structure Information           Str Number         AADT           0980024         3,850	Truck Pct NHS 21 N
W LINCOLNWAY	UP RR 1.3 MI N OF US 30	RR ENGINEERING	\$30,000	WHITESIDE	2 2025-2029
	ISOLATED STRUCTURE THAT WILL BE NEGOTIATED FOR T	RANSFER WITH FUTURE ROADWAY IMPROVEMENT RECONSTRUCTION - BRIDGES	:		

Route / Street	Location	Improvements	Est. Cost	County	MYP Years
		TAMP Category			Past Current
W LINCOLNWAY	UP RR 1.3 MI N OF US 30	P.E. (PHASE II)	\$170,000	WHITESIDE	2 2025-2029
	ISOLATED STRUCTURE THAT WILL BE NEGOTIATED FOR	R TRANSFER WITH FUTURE ROADWAY IMPROVEME	NT.		
		RECONSTRUCTION - BRIDGES			
W LINCOLNWAY	UP RR 1.3 MI N OF US 30	LAND ACQUISITION	\$50,000	WHITESIDE	2 2025-2029
	ISOLATED STRUCTURE THAT WILL BE NEGOTIATED FOR	R TRANSFER WITH FUTURE ROADWAY IMPROVEME	NT.		
		RECONSTRUCTION - BRIDGES			
W LINCOLNWAY	AT MCCUE RD / EMERSON RD W OF STERLING	INTERSECTION IMPROVEMENT	\$588,000	WHITESIDE	2 2025-2029
		SAFETY			
W LINCOLNWAY	AT MCCUE RD / EMERSON RD W OF STERLING	LAND ACQUISITION	\$30,000	WHITESIDE	2 2024
		SAFETY			

#### **DISTRICT 2**

FY 2024-2027

**PROPOSED LOCAL PROJECTS** 

Route / Street	Location	Improvements	Est. Cost	County		P Years
		TAMP Category			Pas	t Current
ILL 92 1ST AVE	16TH ST TO 24TH ST IN ROCK ISLAND Miles = 0.73	STANDARD OVERLAY	\$3,250,000	ROCK ISLAND	2	2024
		REHABILITATION - PAVEMENTS				
ILL 251 N 2ND ST	E RIVERSIDE BLVD TO RIVER LN IN LOVES PARK	SIDEWALKS	\$411,000	WINNEBAGO	2	2024
		MISCELLANEOUS IMPROVEMENTS				
1ST ST	E 1ST AVE TO US 150 IN COAL VALLEY Miles = 1.66	STANDARD OVERLAY	\$1,054,000	ROCK ISLAND	2	2025-2029
		REHABILITATION - PAVEMENTS				
8TH AVE	AT KEITH CREEK 0.1 MI E OF KISHWAUKEE ST IN ROCKFORD	BRIDGE REPLACEMENT	\$1,000,000	WINNEBAGO	4	2024
		RECONSTRUCTION - BRIDGES				
8TH AVE	AT KEITH CREEK 0.1 MI E OF KISHWAUKEE ST IN ROCKFORD	CONSTRUCTION ENGINEERING	\$100,000	WINNEBAGO	4	2024
		RECONSTRUCTION - BRIDGES				
9TH ST TWO-WAY CON	VARIOUS LOCATIONS IN ROCKFORD	MISCELLANEOUS	\$11,669,000	WINNEBAGO	1	2025-2029
		MISCELLANEOUS IMPROVEMENTS				

Route / Street	Location	Improvements	Est. Cost	County		Years
		TAMP Category			Past	Current
15TH AVE	AT ROCK RIVER E OF MAIN ST IN ROCKFORD	BRIDGE REPLACEMENT	\$3,095,000	WINNEBAGO	1 2	2025-2029
	ILLINOIS SPECIAL BRIDGE PROGRAM LOCAL PROJECT; CO	ONTINGENT UPON LOCAL AGENCY PROVIDING M	ATCHING FUNDS.			
		RECONSTRUCTION - BRIDGES				
15TH AVE	AT ROCK RIVER E OF MAIN ST IN ROCKFORD	CONSTRUCTION ENGINEERING	\$242,000	WINNEBAGO	1 2	2025-2029
	ILLINOIS SPECIAL BRIDGE PROGRAM LOCAL PROJECT; CO	ONTINGENT UPON LOCAL AGENCY PROVIDING M	ATCHING FUNDS.			
		RECONSTRUCTION - BRIDGES				
19TH AVE	ECL OF ROCK ISLAND TO 7TH ST IN MOLINE Miles = 0.50	STANDARD OVERLAY	\$1,265,000	ROCK ISLAND	2	2024
		REHABILITATION - PAVEMENTS				
19TH AVE	7TH ST TO 0.1 MI W OF 16TH AVE IN MOLINE Miles = 0.66	STANDARD OVERLAY	\$1,510,000	ROCK ISLAND	2 2	2025-2029
		REHABILITATION - PAVEMENTS				
30TH ST	5TH AVE (ILL 92) TO 18TH AVE Miles = 0.98	RECONSTRUCTION	\$4,234,000	ROCK ISLAND	4	2024
		RECONSTRUCTION - PAVEMENTS				

Route / Street	Location	Improvements	Est. Cost	County	_	Years
		TAMP Category			Past	Current
31ST AVE	ILL 92 TO US 67 IN ROCK ISLAND Miles = 1.10	STANDARD OVERLAY	\$2,050,000	ROCK ISLAND	4	2024
		REHABILITATION - PAVEMENTS				
ALBANY RD FENTON RD	ALBANY RD: DIAMOND RD TO SAND RD; FENTON RD: 0.8 MI S OF GARDEN PLAIN RD TO BLACK RD	COLD IN-PLACE RECYCLING	\$2,425,000	WHITESIDE	1	2024
		REHABILITATION - PAVEMENTS				
ALPINE RD	CHARLES ST TO LINDEN RD IN ROCKFORD	P.E. (PHASE I)	\$4,500,000	WINNEBAGO	1	2024
		RECONSTRUCTION - PAVEMENTS				
BIG CUT RD	OVER BNSF RR 3 MI SW OF MT CARROLL	BRIDGE REPLACEMENT	\$1,279,000	CARROLL	5	2024
	ILLINOIS SPECIAL BRIDGE PROGRAM LOCAL PROJECT; C	ONTINGENT UPON JOINT FUNDING AGREEMENT	BETWEEN IDOT, ICC, RA	AILROAD AND LOCAL AGENCY.		
		RECONSTRUCTION - BRIDGES				
BIG CUT RD	OVER BNSF RR 3 MI SW OF MT CARROLL	CONSTRUCTION ENGINEERING	\$96,000	CARROLL	5	2024
	ILLINOIS SPECIAL BRIDGE PROGRAM LOCAL PROJECT; C	ONTINGENT UPON JOINT FUNDING AGREEMENT	BETWEEN IDOT, ICC, RA	AILROAD AND LOCAL AGENCY.		
		RECONSTRUCTION - BRIDGES				
-						

Route / Street	Location	Improvements	Est. Cost	County	MYP Years
		TAMP Category			Past Current
BROOKLYN RD	AT WILLOW CREEK 0.5 MI N OF US 30	BRIDGE REPLACEMENT	\$650,000	LEE	1 2024
		RECONSTRUCTION - BRIDGES			
CAPRON RD	AT PISCASAW CREEK 2.5 MI S OF CAPRON	BRIDGE REPLACEMENT	\$3,750,000	BOONE	1 2025-2029
		RECONSTRUCTION - BRIDGES			
CAPRON RD	AT PISCASAW CREEK 2.5 MI S OF CAPRON	CONSTRUCTION ENGINEERING	\$120,000	BOONE	1 2025-2029
		RECONSTRUCTION - BRIDGES			
CARON RD CRESTON RD	CARON RD: 7TH AVE TO 0.1 MI S OF CRESTON RD; CRESTON RD: 0.1 MI W OF CARON RD TO I-39 OVERPASS Miles = 2.13	STANDARD OVERLAY	\$1,600,000	OGLE	3 2024
	Willes – 2.13	REHABILITATION - PAVEMENTS			
CH 2 GERMAN CHURCH RD	ILL 72 TO DEER PATH RD Miles = 4.60	STANDARD OVERLAY	\$925,000	OGLE	2 2025-2029
		REHABILITATION - PAVEMENTS			
CH 5 MASSBACH RD	AT SCRUB CREEK 6 MI SE OF DERINDA CENTER	BRIDGE REPLACEMENT	\$600,000	JO DAVIESS	11 2025-2029
		RECONSTRUCTION - BRIDGES			

Route / Street	Location	Improvements	Est. Cost	County	MY	P Years
		TAMP Category			Pas	t Current
CH 6 WILLOW RD	AT MUDDY PLUM RIVER 5.5 MI SE OF STOCKTON	BRIDGE REPLACEMENT	\$600,000	JO DAVIESS	11	2024
		RECONSTRUCTION - BRIDGES				
CH 8 IDEAL RD	MORRISON RD TO DUTCHTOWN RD Miles = 4.43	RECONSTRUCTION	\$4,913,000	CARROLL	4	2024
		RECONSTRUCTION - PAVEMENTS				
CH 8 RIVER RD	ILL 75 TO ROCK CITY RD	COLD IN-PLACE RECYCLING	\$781,000	STEPHENSON	1	2024
		REHABILITATION - PAVEMENTS				
CH 8 RIVER RD	ILL 75 TO ROCK CITY RD Miles = 5.17	CHIP SEAL-A2	\$167,000	STEPHENSON	1	2024
		PRESERVATION - PAVEMENTS				
CH 28 DAKOTA RD	ROCK GROVE RD TO ILL 75	COLD IN-PLACE RECYCLING	\$5,831,000	STEPHENSON	2	2025-2029
		REHABILITATION - PAVEMENTS				
CH 30 BAILEYVILLE RD	MONTAGUE RD TO ILL 26 Miles = 4.54	STANDARD OVERLAY	\$875,000	OGLE	3	2024
		REHABILITATION - PAVEMENTS				

Route / Street	Location	Improvements	Est. Cost	County	MYP Years
	•	TAMP Category		•	Past Current
CH 55 E RIVERSIDE BLVD	MATERIAL AVE TO SAGE DR IN LOVES PARK Miles = 0.78	DESIGNED OVERLAY CURB AND GUTTER	\$11,042,000	WINNEBAGO	2 <b>2024</b>
		REHABILITATION - PAVEMENTS			
CH 55 E RIVERSIDE BLVD	MATERIAL AVE TO SAGE DR IN LOVES PARK	CONSTRUCTION ENGINEERING	\$480,000	WINNEBAGO	1 2024
		REHABILITATION - PAVEMENTS			
CH 63 63RD ST	KNOXVILLE RD TO MERCER CO LINE Miles = 3.05	RECONSTRUCTION	\$2,000,000	ROCK ISLAND	1 2025-2029
		RECONSTRUCTION - PAVEMENTS			
CH 63 63RD ST	KNOXVILLE RD TO MERCER CO LINE	CONSTRUCTION ENGINEERING	\$60,000	ROCK ISLAND	1 2025-2029
		RECONSTRUCTION - PAVEMENTS			
CH 76 PRAIRIE HILL RD	AT ROCK RIVER 0.4 MI W OF ILL 2 N OF ROCKTON	BRIDGE REPLACEMENT	\$5,026,000	WINNEBAGO	7 2025-2029
	ILLINOIS SPECIAL BRIDGE PROGRAM LOCAL PROJECT; (	CONTINGENT UPON LOCAL AGENCY PROVIDING M.	ATCHING FUNDS.		
		RECONSTRUCTION - BRIDGES			

Route / Street	Location	Improvements	Est. Cost	County	MYP Years
		TAMP Category			Past Current
CH 76 PRAIRIE HILL RD	AT ROCK RIVER 0.4 MI W OF ILL 2 N OF ROCKTON	CONSTRUCTION ENGINEERING	\$402,000	WINNEBAGO	7 2025-2029
	ILLINOIS SPECIAL BRIDGE PROGRAM LOCAL PROJECT; CO	ONTINGENT UPON LOCAL AGENCY PROVIDING M	NATCHING FUNDS.		
		RECONSTRUCTION - BRIDGES			
CH 19 N 700 AVE	AT HILLERY CREEK 3 MI S OF CAMBRIDGE	BRIDGE REPLACEMENT	\$431,000	HENRY	1 2024
		RECONSTRUCTION - BRIDGES			
CORDOVA RD BLACK RD	CORDOVA RD: ROCK ISLAND CO LINE TO I-88; BLACK RD: 0.5 MI E OF FENTON RD TO ILL 78	COLD IN-PLACE RECYCLING	\$1,718,000	WHITESIDE	1 2025-2029
		REHABILITATION - PAVEMENTS			
DAGGERT RD	AT E JOHNSON CREEK 3 MI S OF MT CARROLL	BRIDGE REPLACEMENT	\$500,000	CARROLL	3 2025-2029
		RECONSTRUCTION - BRIDGES			
DAGGERT RD	AT E JOHNSON CREEK 3 MI S OF MT CARROLL	CONSTRUCTION ENGINEERING	\$70,000	CARROLL	3 2025-2029
		RECONSTRUCTION - BRIDGES			

Route / Street	Location	Improvements	Est. Cost	County	MYP Years
		TAMP Category			Past Current
E 11TH ST	AT I&M FEEDER CANAL 0.5 MI E OF ILL 40 IN ROCK FALLS	BRIDGE REPLACEMENT	\$2,070,000	WHITESIDE	4 2025-2029
	ILLINOIS SPECIAL BRIDGE PROGRAM LOCAL PROJECT; CO	ONTINGENT UPON LOCAL AGENCY PROVIDING M	ATCHING FUNDS.		
		RECONSTRUCTION - BRIDGES			
E 11TH ST	AT I&M FEEDER CANAL 0.5 MI E OF ILL 40 IN ROCK FALLS	CONSTRUCTION ENGINEERING	\$166,000	WHITESIDE	3 2025-2029
	ILLINOIS SPECIAL BRIDGE PROGRAM LOCAL PROJECT; CO	ONTINGENT UPON LOCAL AGENCY PROVIDING M	IATCHING FUNDS.		
		RECONSTRUCTION - BRIDGES	]		
			4		
E 2ND ST BROADWAY AVE	E 2ND ST: 1ST AVE (ILL 40) TO BROADWAY AVE; BROADWAY AVE: E 3RD ST (ILL 2) TO E 2ND ST IN STERLING	BIKEWAY	\$2,633,000	WHITESIDE	1 2024
		MISCELLANEOUS IMPROVEMENTS			
FREMONT RD	AT ELKHORN CREEK 4 MI NE OF MILLEDGEVILLE	P.E. (PHASE I) P.E. (PHASE II)	\$96,000	CARROLL	1 2024
		RECONSTRUCTION - BRIDGES			
FREMONT RD	AT ELKHORN CREEK 4 MI NE OF MILLEDGEVILLE	BRIDGE REPLACEMENT	\$944,000	CARROLL	1 2025-2029
		RECONSTRUCTION - BRIDGES	]		

Route / Street	Location	Improvements	Est. Cost	County	MYP	Years
		TAMP Category			Past	Current
GENESEE CT	AT ROCK CREEK E OF LISTER RD IN MORRISON	BRIDGE REPLACEMENT	\$3,415,000	WHITESIDE	5 2	025-2029
	ILLINOIS SPECIAL BRIDGE PROGRAM LOCAL PROJECT; C	ONTINGENT UPON LOCAL AGENCY PROVIDING M.	ATCHING FUNDS.			
		RECONSTRUCTION - BRIDGES				
GENESEE CT	AT ROCK CREEK E OF LISTER RD IN MORRISON	CONSTRUCTION ENGINEERING	\$268,000	WHITESIDE	5 2	025-2029
	ILLINOIS SPECIAL BRIDGE PROGRAM LOCAL PROJECT; C	ONTINGENT UPON LOCAL AGENCY PROVIDING M.	ATCHING FUNDS.			
		RECONSTRUCTION - BRIDGES				
HAHNAMAN RD OSAGE RD YORKTOWN RD	HAHNAMAN RD: YORKTOWN RD TO TAMPICO ECL; OSAGE RD: YORKTOWN RD TO 0.3 MI E OF YORKTOWN RD; YORKTOWN RD: HAHNAMAN RD TO OSAGE RD	COLD IN-PLACE RECYCLING	\$2,296,000	WHITESIDE	1 2	025-2029
		REHABILITATION - PAVEMENTS				
HANCOCK AVE	AT PECATONICA RIVER NE OF FREEPORT	BRIDGE SUPERSTRUCTURE REPLACE	\$2,041,000	STEPHENSON	1	2024
		REHABILITATION - BRIDGES				
KNOXVILLE RD	99TH ST TO 190TH AVE	PATCHING	\$300,000	ROCK ISLAND	1	2024
		PRESERVATION - PAVEMENTS				

Route / Street	Location	Improvements	Est. Cost	County	MYP Years
		TAMP Category			Past Current
LYNDON RD	CAPP RD TO US 30	COLD IN-PLACE RECYCLING	\$2,000,000	WHITESIDE	1 2025-2029
		REHABILITATION - PAVEMENTS			
N 700TH AVE	AT TRIB EDWARDS RIVER 2 MI E OF OPHIEM	BRIDGE REPLACEMENT	\$450,000	HENRY	3 2025-2029
		RECONSTRUCTION - BRIDGES			
NEWBURG RD	SHAW RD TO IRENE RD IN BELVIDERE Miles = 1.50	STANDARD OVERLAY	\$418,000	BOONE	1 2024
		REHABILITATION - PAVEMENTS			
PARK CT	AT YELLOW CREEK AT KRAPE PARK IN FREEPORT	BRIDGE REPLACEMENT	\$2,200,000	STEPHENSON	6 2025-2029
		RECONSTRUCTION - BRIDGES			
ROSCOE RD	AT ROCK RIVER 0.2 MI W OF ILL 251	BRIDGE REHABILITATION	\$2,240,000	WINNEBAGO	3 2025-2029
	ILLINOIS SPECIAL BRIDGE PROGRAM LOCAL PROJECT; CO	ONTINGENT UPON LOCAL AGENCY PROVIDING MA	ATCHING FUNDS.		
		REHABILITATION - BRIDGES			

Route / Street	Location	Improvements	Est. Cost	County	MYP	Years
	•	TAMP Category		•	Past	Current
ROSCOE RD	AT ROCK RIVER 0.2 MI W OF ILL 251	CONSTRUCTION ENGINEERING	\$148,000	WINNEBAGO	3 2	2025-2029
	ILLINOIS SPECIAL BRIDGE PROGRAM LOCAL PROJEC	CT; CONTINGENT UPON LOCAL AGENCY PROVIDING M	NATCHING FUNDS.			
		REHABILITATION - BRIDGES				
SCHAPVILLE RD	AT MILL CREEK 6 MI N OF ELIZABETH	BRIDGE REPLACEMENT	\$400,000	JO DAVIESS	11 2	2025-2029
		RECONSTRUCTION - BRIDGES				
STAGECOACH TRAIL RD	AT CLEAR CREEK 1 MI W OF WARREN	BRIDGE REPLACEMENT	\$600,000	JO DAVIESS	9 2	2025-2029
		RECONSTRUCTION - BRIDGES				
TOWER RD	MONTAGUE RD TO WATER RD Miles = 3.75	STANDARD OVERLAY	\$800,000	OGLE	3 2	2025-2029
		REHABILITATION - PAVEMENTS				
US BUS 20	AVON ST TO E STATE ST IN ROCKFORD	P.E. (PHASE II)	\$1,378,000	WINNEBAGO	1	2024
		RECONSTRUCTION - PAVEMENTS				
US BUS 20	AVON ST TO E STATE ST IN ROCKFORD Miles = 1.74	RECONSTRUCTION MISCELLANEOUS BRIDGE APPROACH ROADWAY	\$17,571,000	WINNEBAGO	1	2024
		RECONSTRUCTION - PAVEMENTS				

Route / Street	Location	Improvements	Est. Cost	County	MY	P Years
	•	TAMP Category			Pas	t Current
US BUS 20	AVON ST TO E STATE ST IN ROCKFORD	CONSTRUCTION ENGINEERING	\$1,364,000	WINNEBAGO	1	2024
		RECONSTRUCTION - PAVEMENTS				
VARIOUS	GREATER DOWNTOWN REVITALIZATION PROJECT IN EAST MOLINE	NEW CONSTRUCTION RECONSTRUCTION BIKEWAY	\$24,299,000	ROCK ISLAND	1	2025-2029
		INITIAL CONSTRUCTION - PAVEMENTS				
VARIOUS	GREATER DOWNTOWN REVITALIZATION PROJECT IN EAST MOLINE	CONSTRUCTION ENGINEERING	\$1,944,000	ROCK ISLAND	1	2025-2029
		INITIAL CONSTRUCTION - PAVEMENTS				
VARIOUS	PROJECT ROCK - ROCK RIVER RECREATIONAL PATH IN DIXON	BIKEWAY	\$10,449,000	LEE	1	2024
		MISCELLANEOUS IMPROVEMENTS				
VARIOUS	PROJECT ROCK - ROCK RIVER RECREATIONAL PATH IN DIXON	CONSTRUCTION ENGINEERING	\$774,000	LEE	1	2024
		MISCELLANEOUS IMPROVEMENTS				
VARIOUS	VARIOUS LOCATIONS IN WINNEBAGO CO Miles = 3.78	DESIGNED OVERLAY WIDENING EXISTING PAVEMENT	\$2,500,000	WINNEBAGO	1	2025-2029
		REHABILITATION - PAVEMENTS				

Route / Street	Location	Improvements	Est. Cost	County	MYP Years
	•	TAMP Category			Past Current
W LE FEVRE RD	AVE L TO ILL 40 IN STERLING Miles = 0.69	RECONSTRUCTION	\$2,500,000	WHITESIDE	7 <b>2024</b>
		RECONSTRUCTION - PAVEMENTS			
WOODSTOCK RD	AT PISCASAW CREEK 0.6 MI E OF POPLAR GROVE RD	BRIDGE REPLACEMENT	\$2,051,000	BOONE	2 2025-2029
	ILLINOIS SPECIAL BRIDGE PROGRAM LOCAL PROJECT; C	ONTINGENT UPON LOCAL AGENCY PROVIDING M	IATCHING FUNDS.		
		RECONSTRUCTION - BRIDGES			
WOODSTOCK RD	AT PISCASAW CREEK 0.6 MI E OF POPLAR GROVE RD	CONSTRUCTION ENGINEERING	\$131,000	BOONE	2 2025-2029
	ILLINOIS SPECIAL BRIDGE PROGRAM LOCAL PROJECT; C	ONTINGENT UPON LOCAL AGENCY PROVIDING M	IATCHING FUNDS.		
		RECONSTRUCTION - BRIDGES	]		
			-		

# **DISTRICT OVERVIEW** FY 2024-2029



## **DISTRICT 3**

1,6

**1,687** MILES OF HIGHWAYS



787 BRIDGES



10.8 MILLION

MILES OF TRAVEL DAILY



# MAJOR DISTRICT HIGHWAY PROJECTS BY COUNTY

#### **GRUNDY**

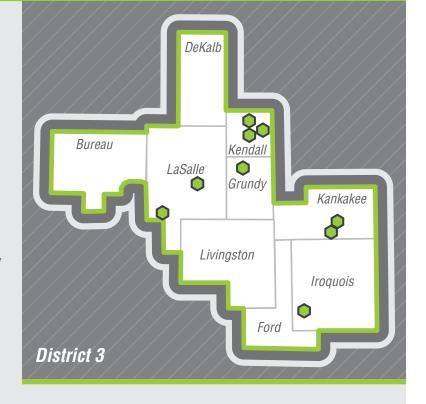
• I-80: \$54.6 million for reconstruction of 6.5 miles, preliminary engineering, utility adjustments and other improvements from east of the Seneca interchange to west of Illinois 47.

#### **IROQUOIS**

• I-57: \$47.9 million for resurfacing 15.3 miles, bridge repairs, bridge deck overlay and additional improvements from the Ford County line to Buckley interchange and from Illinois 54 to U.S. 24.

#### **KANKAKEE**

• I-57 Interchange: \$98.5 million for a bridge replacement, interchange reconstruction, reconstruction of 2.2 miles, railroad separation replacement and other improvements at Illinois 17 and I-57.



• **I-57:** \$57.5 million for resurfacing 4.2 miles, bridge repairs, bridge deck overlay, bridge replacement and other improvements from Clifton to the Kankakee County line, plus the U.S. 45/52 interchange in Kankakee.

#### **KENDALL**

- **Illinois 47:** \$58.5 million for reconstruction and additional lanes of 2.3 miles, railroad separation replacement, bridge replacement and other improvements between Galena and Kennedy Roads in Yorkville.
- **Illinois 47:** \$42 million for additional lanes and reconstruction of 4.2 miles, as well as other improvements, from Illinois 71 to Caton Farm Road.
- Illinois 126: \$27.8 million for reconstruction of 9.2 miles, preliminary engineering, utility adjustments and other improvements from Illinois 71 to the Will County line.

#### **LASALLE**

- I-39/U.S. 51: \$35 million for reconstruction of 0.6 mile from north of Illinois 18 to Sandy Creek, bridge deck overlay, bridge joint replacement/repair and other improvements. Also includes resurfacing on 14.7 miles from the Marshall County line to the Lincoln Memorial Bridge.
- Illinois 23: \$26 million for a new bridge deck over the Illinois River, bridge replacement, utility adjustments and other improvements in Ottawa.



Route / Street	Location	Improvements	Est. Cost	County	MYP Years
	•	TAMP Category			Past Current
I 39 US 51	MARSHALL CO LINE TO 0.5 MI N OF CH 54 W OF TONICA Miles = 8.56	DESIGNED OVERLAY BRIDGE DECK OVERLAY BRIDGE JOINT REPLACE/REPAIR BRIDGE REPAIR BRIDGE DECK REPAIRS CULVERT REPAIR	\$16,000,000	LASALLE	4 2025-2029
Roadway Information	D	REHABILITATION - PAVEMENTS			
	Pct NHS 3.6 Y				
I 39 US 51	0.6 MI N OF ILL 18 TO SANDY CREEK Miles = 0.59	RECONSTRUCTION	\$6,000,000	LASALLE	2 2025-2029
Roadway Information		RECONSTRUCTION - PAVEMENTS			
	Pct NHS 3.2 Y				
I 39 US 51	0.5 MI N OF CH 54 W OF TONICA TO LINCOLN MEMORIAL BRIDGE Miles = 6.10	DESIGNED OVERLAY	\$13,000,000	LASALLE	1 2025-2029
Roadway Information		REHABILITATION - PAVEMENTS			
	Pct NHS 0.8 Y				
I 39	AT I-80 INTCHG (OUTER RAMPS ONLY)	SHOULDER RECONSTRUCTION PATCHING	\$2,000,000	LASALLE	1 2025-2029
		MAINTENANCE - PAVEMENTS			
I 39 US 51 (SOUTHBOUND)	OVER I-80 2.6 MI W OF ILL 178	BRIDGE DECK OVERLAY BRIDGE JOINT REPLACE/REPAIR BRIDGE DECK REPAIRS  PRESERVATION - BRIDGES	\$1,400,000	LASALLE	1 2025-2029

Route	e / Street	Location	Improvements	Est. Cost	County	MYP Years
		•	TAMP Category			Past Current
I 39 US 51 (NORTHB	OUND)	OVER I-80 2.6 MI W OF ILL 178	BRIDGE DECK OVERLAY BRIDGE JOINT REPLACE/REPAIR BRIDGE DECK REPAIRS	\$1,400,000	LASALLE	1 2025-2029
			PRESERVATION - BRIDGES			
I 39		C&NW RR 0.2 MI N OF US 52	BRIDGE REPLACEMENT	\$4,200,000	LASALLE	1 2025-2029
US 51 (SOUTHBO	OUND)					
			RECONSTRUCTION - BRIDGES	1	Structure Information	
		·		1	Str Number         AADT           0500167         9,200	Truck Pct NHS 22 Y
I 39 US 51		C&NW RR 0.2 MI N OF US 52	RR FLAGGER MISCELLANEOUS	\$200,000	LASALLE	1 2025-2029
			RECONSTRUCTION - BRIDGES	]		
I 39 US 51		C&NW RR 0.2 MI N OF US 52	RR ENGINEERING	\$75,000	LASALLE	1 2025-2029
			RECONSTRUCTION - BRIDGES	]		
I 39 US 51		0.3 MI S TO 0.1 MI S OF LITTLE VERMILION RIVER BRIDGE (NB & SB); CH 19 TO 0.2 MI N OF CH 19 (SB); 0.4 MI N TO 0.5 MI N OF CH 19 (SB) Miles = 0.59	RECONSTRUCTION	\$4,000,000	LASALLE	2 2025-2029
	y Information		RECONSTRUCTION - PAVEMENTS	]		
Miles 0.09	18,400 Tru	<u>uck Pct NHS</u> 22.2 Y		d		
0.14	18,400	22.2 Y				
0.24	18,400	22.2 Y				
0.12	18,400	22.2 Y				

Route / St	reet Location	Improvements	Est. Cost	County	MYP Years
		TAMP Category			Past Current
I 39 US 51	CH 12 (OVERHEAD) 3 MI N OF US 34	BRIDGE REPLACEMENT	\$4,800,000	LASALLE	1 2025-2029
		RECONSTRUCTION - BRIDGES	]	Structure Information Str Number AADT	Truck Pct NHS
				0500162 325	16 N
I 55	MCLEAN CO LINE TO 1.7 MI S OF ILL 116	MICROSURFACING JOINT REPAIR	\$300,000	LIVINGSTON	1 2024
		PRESERVATION - PAVEMENTS			
I 55	AT ILL 23 (OVERHEAD) 3.9 MI NE OF ILL 116 IN PONTIAC	BRIDGE REPLACEMENT	\$5,000,000	LIVINGSTON	2 2025-2029
		RECONSTRUCTION - BRIDGES	1	Structure Information	
			1	Str Number AADT	Truck Pct NHS
				0530115 3,400	19 Y
I 55	0.8 MI N OF WOLF CREEK TO 1.8 MI S OF ILL 17 Miles = 10.35	DESIGNED OVERLAY WING WALL REPAIR	\$24,650,000	LIVINGSTON	6 2024
Roadway Info		REHABILITATION - PAVEMENTS	]		
Miles AAD 10.35 18,96					
I 55	1 MI S OF CH 1 W OF ODELL TO 2.2 MI S OF ILL 17	BRIDGE DECK OVERLAY BRIDGE JOINT REPLACE/REPAIR	\$1,850,000	LIVINGSTON	1 2024
		PRESERVATION - BRIDGES	]		

Route / Street	Location	Improvements	Est. Cost	County	MYP Years
		TAMP Category			Past Current
I 55	TR 110 (OVERHEAD) 0.3 MI N OF LIVINGSTON CO LINE	BRIDGE DECK OVERLAY BRIDGE JOINT REPLACE/REPAIR	\$1,000,000	GRUNDY	1 2025-2029
		PRESERVATION - BRIDGES			
I 55	1.2 MI N OF ILL 47 TO GARDNER RD IN GARDNER Miles = 5.42	DESIGNED OVERLAY	\$13,500,000	GRUNDY	5 2024
Roadway Information Miles AADT Truck	Pct NHS	REHABILITATION - PAVEMENTS			
5.42 20,600 21.					
I 55	AT TR 155 (OVERHEAD) 2.7 MI SW OF GARDNER RD	BRIDGE JOINT REPLACE/REPAIR BRIDGE DECK OVERLAY	\$500,000	GRUNDY	1 2024
		PRESERVATION - BRIDGES			
I 57 (SOUTHBOUND)	BIG FOUR DITCH 2.4 MI S OF ILL 9	BRIDGE REPLACEMENT	\$5,400,000	FORD	5 2025-2029
		RECONSTRUCTION - BRIDGES		Structure Information	
			•	Str Number         AADT           0270052         10,550	Truck Pct NHS 31 Y
I 57 (NORTHBOUND)	BIG FOUR DITCH 2.4 MI S OF ILL 9	BRIDGE REPLACEMENT	\$5,400,000	FORD	5 2025-2029
		RECONSTRUCTION - BRIDGES		Structure Information           Str Number         AADT           0270053         10,550	Truck Pct NHS

Route / Street	Location	Improvements	Est. Cost	County	MYP Years
		TAMP Category			Past   Current
I 57	FORD CO LINE TO 0.7 MI S OF BUCKLEY INTCHG Miles = 7.94	DESIGNED OVERLAY BRIDGE DECK OVERLAY BRIDGE JOINT REPLACE/REPAIR BRIDGE REPAIR CULVERT REPAIR	\$20,000,000	IROQUOIS	7 2025-2029
Roadway Information		REHABILITATION - PAVEMENTS	]		
Miles AADT Tr 7.94 17,300	ruck Pct NHS 43.2 Y		-		
I 57	AT CH 9 / BUCKLEY INTCHG (OVERHEAD)	BRIDGE NEW DECK	\$3,500,000	IROQUOIS	10 <b>2024</b>
		REHABILITATION - BRIDGES	1	Structure Information	
			J	Str Number         AADT           0380076         1,050	Truck Pct NHS 13 N
I 57 (SOUTHBOUND)	LOUIS CREEK 0.7 MI N OF BUCKLEY INTCHG	BRIDGE REPLACEMENT	\$2,200,000	IROQUOIS	3 2025-2029
		RECONSTRUCTION - BRIDGES	]	Structure Information	
			4	<u>Str Number AADT</u> 0380151 8,700	Truck Pct NHS 42 Y
				0300131 0,700	42 1
I 57 (NORTHBOUND)	LOUIS CREEK 0.7 MI N OF BUCKLEY INTCHG	BRIDGE REPLACEMENT	\$2,200,000	IROQUOIS	2 2025-2029
		RECONSTRUCTION - BRIDGES	]	Structure Information	
				<u>Str Number AADT</u> 0380152 8,700	Truck Pct NHS 42 Y
				0300132 0,700	44 1

Route / Street	Location	Improvements	Est. Cost	County	MYP Years
	•	TAMP Category			Past Current
l 57	2 MI S OF ILL 54 TO 2.4 MI N OF US 24 Miles = 7.31	DESIGNED OVERLAY BRIDGE DECK OVERLAY BRIDGE JOINT REPLACE/REPAIR BRIDGE REPAIR CULVERT REPAIR	\$20,000,000	IROQUOIS	7 2024
Roadway Information		REHABILITATION - PAVEMENTS			
	<u>x Pct NHS</u> 3.0 Y				
I 57	AT ILL 54 INTCHG (OVERHEAD) IN ONARGA	BRIDGE NEW DECK	\$3,500,000	IROQUOIS	6 2025-2029
		REHABILITATION - BRIDGES		Structure Information Str Number AADT	Truck Pct NHS
				0380048 1,250	18 N
I 57 (SOUTHBOUND)	IC RR 0.8 MI N OF US 24	BRIDGE REPLACEMENT	\$3,000,000	IROQUOIS	1 2025-2029
		RECONSTRUCTION - BRIDGES		Structure Information	
				Str Number AADT	Truck Pct NHS
				0380003 8,450	44 Y
I 57 (NORTHBOUND)	IC RR 0.8 MI N OF US 24	BRIDGE REPLACEMENT	\$2,800,000	IROQUOIS	3 2025-2029
		RECONSTRUCTION - BRIDGES		Structure Information	
				Str Number AADT	Truck Pct NHS
				0380004 8,450	44 Y
I 57	IC RR 0.8 MI N OF US 24	RR FLAGGER RR INSURANCE MISCELLANEOUS	\$300,000	IROQUOIS	2 2025-2029
		RECONSTRUCTION - BRIDGES			

Route / Street	Location	Improvements	Est. Cost	County	MYP Years
		TAMP Category			Past Current
I 57	IC RR 0.8 MI N OF US 24	RR ENGINEERING	\$50,000	IROQUOIS	2 <b>2024</b>
		RECONSTRUCTION - BRIDGES			
I 57 (SOUTHBOUND)	W 2ND ST 1.2 MI N OF US 24	BRIDGE NEW DECK	\$1,300,000	IROQUOIS	3 2025-2029
		REHABILITATION - BRIDGES		Structure Information	
				<u>Str Number AADT</u> 0380008 8,450	Truck Pct NHS 44 Y
I 57 (SOUTHBOUND)	PRAIRIE CREEK 6.2 MI S OF ILL 116	BRIDGE REPLACEMENT	\$2,500,000	IROQUOIS	3 2025-2029
		RECONSTRUCTION - BRIDGES		Structure Information Str Number AADT	Truck Pct NHS
				0380010 8,450	44 Y
I 57 (NORTHBOUND)	PRAIRIE CREEK 6.2 MI S OF ILL 116	BRIDGE REPLACEMENT	\$2,500,000	IROQUOIS	3 2025-2029
		RECONSTRUCTION - BRIDGES		Structure Information	
				Str Number AADT	Truck Pct NHS
				0380009 8,450	44 Y
I 57	DANFORTH RD (OVERHEAD) 4.6 MI S OF ILL 16	BRIDGE SUPERSTRUCTURE REPLACE	\$2,300,000	IROQUOIS	3 2025-2029
		REHABILITATION - BRIDGES		Structure Information Str Number AADT	Truck Pct NHS
				0380072 200	32 N

Route	e / Street	Location	Improvements	Est. Cost	County		P Years
			TAMP Category			Pas	st Current
I 57		CH 4 (OVERHEAD) 0.4 MI E OF OLD ILL 45	BRIDGE REPLACEMENT	\$10,000,000	IROQUOIS	1	2025-2029
			RECONSTRUCTION - BRIDGES		Structure Information Str Number AADT		Pct NHS
					0380135 825	6	N
I 57		0.5 MI N OF CLIFTON TO 0.5 MI N OF IROQUOIS CO LINE Miles = 4.22	DESIGNED OVERLAY BRIDGE DECK OVERLAY BRIDGE REPAIR	\$11,000,000	KANKAKEE IROQUOIS	7	2025-2029
	/ Information		REHABILITATION - PAVEMENTS				
	AADT Truck P 17,539 37.8						
0.48	20,500 31.8	Υ					
l 57		CH 29 (OVERHEAD) 3 MI S OF CHEBANSE INTCHG	BRIDGE REPLACEMENT	\$3,400,000	IROQUOIS	4	2025-2029
			RECONSTRUCTION - BRIDGES		Structure Information		
					Str Number AADT		Pct NHS
					0380088 800	4	N
I 57	,	AT US 45/52 INTCHG (OVERHEAD) IN KANKAKEE	BRIDGE REPLACEMENT	\$7,500,000	KANKAKEE	8	2025-2029
		ILLINOIS SPECIAL BRIDGE PROGRAM PROJECT.					
			RECONSTRUCTION - BRIDGES		Structure Information		
					<u>Str Number AADT</u> 0460052 9,550	Truck 21	Pct NHS Y
					0460052 9,550		
I 57	,	AT US 45/52 INTCHG IN KANKAKEE	INTERCHANGE RECONSTRUCTION	\$32,500,000	KANKAKEE	4	2025-2029
			RECONSTRUCTION - PAVEMENTS				

Location	Improvements	Est. Cost	County	MYP Years
	TAMP Category			Past Current
AT US 45/52 INTCHG IN KANKAKEE	UTILITY ADJUSTMENT	\$100,000	KANKAKEE	4 2025-2029
	RECONSTRUCTION - PAVEMENTS			
AT US 45/52 INTCHG IN KANKAKEE	CONSTRUCTION ENGINEERING	\$1,000,000	KANKAKEE	4 2025-2029
ILLINOIS SPECIAL BRIDGE PROGRAM PROJECT.				
	RECONSTRUCTION - BRIDGES			
AT US 45/52 INTCHG IN KANKAKEE	CONSTRUCTION ENGINEERING	\$2,000,000	KANKAKEE	2 2025-2029
	RECONSTRUCTION - PAVEMENTS			
AT ILL 17 INTCHG IN KANKAKEE	BRIDGE REPLACEMENT	\$20,000,000	KANKAKEE	1 2025-2029
ILLINOIS SPECIAL BRIDGE PROGRAM PROJECT				
	RECONSTRUCTION - BRIDGES		Structure Information Str Number AADT	Truck Pct NHS
			0460006 12,300	32 Y
			0460007 14,750	26 Y
0.2 MI S OF WALDRON RD TO 0.5 MI N OF ILL 17 IN KANKAKEE Miles = 1.48 ILLINOIS COMPETITIVE FREIGHT PROGRAM PROJECT.	INTERCHANGE RECONSTRUCTION RECONSTRUCTION	\$40,000,000	KANKAKEE	1 2025-2029
ion <u>Truck Pct NHS</u> 30.1 Y	RECONSTRUCTION - PAVEMENTS			
	AT US 45/52 INTCHG IN KANKAKEE  AT US 45/52 INTCHG IN KANKAKEE  ILLINOIS SPECIAL BRIDGE PROGRAM PROJECT.  AT US 45/52 INTCHG IN KANKAKEE  AT ILL 17 INTCHG IN KANKAKEE  ILLINOIS SPECIAL BRIDGE PROGRAM PROJECT.  0.2 MI S OF WALDRON RD TO 0.5 MI N OF ILL 17 IN KANKAKEE  Miles = 1.48  ILLINOIS COMPETITIVE FREIGHT PROGRAM PROJECT.  on Truck Pct. NHS	AT US 45/52 INTCHG IN KANKAKEE  AT US 45/52 INTCHG IN KANKAKEE  AT US 45/52 INTCHG IN KANKAKEE  CONSTRUCTION ENGINEERING  ILLINOIS SPECIAL BRIDGE PROGRAM PROJECT.  RECONSTRUCTION - BRIDGES  AT US 45/52 INTCHG IN KANKAKEE  CONSTRUCTION ENGINEERING  RECONSTRUCTION - PAVEMENTS  AT ILL 17 INTCHG IN KANKAKEE  BRIDGE REPLACEMENT  ILLINOIS SPECIAL BRIDGE PROGRAM PROJECT.  RECONSTRUCTION - BRIDGES  0.2 MI S OF WALDRON RD TO 0.5 MI N OF ILL 17 IN KANKAKEE  Miles = 1.48  ILLINOIS COMPETITIVE FREIGHT PROGRAM PROJECT.  RECONSTRUCTION - PAVEMENTS  INTERCHANGE RECONSTRUCTION  RECONSTRUCTION - PAVEMENTS  RECONSTRUCTION - PAVEMENTS	AT US 45/52 INTCHG IN KANKAKEE  TAMP Category  UTILITY ADJUSTMENT \$100,000  RECONSTRUCTION - PAVEMENTS  AT US 45/52 INTCHG IN KANKAKEE  CONSTRUCTION ENGINEERING \$1,000,000  ILLINOIS SPECIAL BRIDGE PROGRAM PROJECT.  RECONSTRUCTION - BRIDGES  AT US 45/52 INTCHG IN KANKAKEE  CONSTRUCTION ENGINEERING \$2,000,000  RECONSTRUCTION - PAVEMENTS  AT ILL 17 INTCHG IN KANKAKEE  BRIDGE REPLACEMENT \$20,000,000  ILLINOIS SPECIAL BRIDGE PROGRAM PROJECT.  RECONSTRUCTION - BRIDGES  \$40,000,000  RECONSTRUCTION - BRIDGES  1.LINOIS COMPETITIVE FREIGHT PROGRAM PROJECT.  RECONSTRUCTION - PAVEMENTS  *40,000,000  RECONSTRUCTION - PAVEMENTS	AT US 45/52 INTCHG IN KANKAKEE  RECONSTRUCTION - PAVEMENTS  AT US 45/52 INTCHG IN KANKAKEE  RECONSTRUCTION ENGINEERING  AT US 45/52 INTCHG IN KANKAKEE  RECONSTRUCTION ENGINEERING  RECONSTRUCTION - BRIDGES  AT US 45/52 INTCHG IN KANKAKEE  RECONSTRUCTION ENGINEERING  RECONSTRUCTION - PAVEMENTS  AT ILL 17 INTCHG IN KANKAKEE  RECONSTRUCTION - PAVEMENTS  AT ILL 17 INTCHG IN KANKAKEE  RECONSTRUCTION - BRIDGES  STRUCTURE INFORMATION SET NUMBER AD JUNE 14,750  AT ILL 17 INTCHG IN KANKAKEE  RECONSTRUCTION - BRIDGES  STRUCTURE INFORMATION SET NUMBER AD JUNE 14,750  AGROOG 12,300  AGROOG 12,300

Route / Street	Location	Improvements	Est. Cost	County	MYP Years
		TAMP Category			Past Current
I 57	KB&S RR (OVERHEAD) 0.5 MI S OF ILL 17 IN KANKAKEE	RR SEPARATION REPLACEMENT RETAINING WALL	\$14,000,000	KANKAKEE	1 2025-2029
		RECONSTRUCTION - BRIDGES			
I 57	KB&S RR (OVERHEAD) 0.5 MI S OF ILL 17 IN KANKAKEE	RR INSURANCE RR FLAGGER MISCELLANEOUS	\$2,000,000	KANKAKEE	1 2025-2029
		RECONSTRUCTION - BRIDGES			
I 57	0.2 MI S OF WALDRON RD TO 0.5 MI N OF ILL 17 IN KANKAKEE	LAND ACQUISITION	\$500,000	KANKAKEE	1 2024
		RECONSTRUCTION - PAVEMENTS			
I 57	0.2 MI S OF WALDRON RD TO 0.5 MI N OF ILL 17 IN KANKAKEE	LAND ACQUISITION	\$2,000,000	KANKAKEE	1 2025-2029
		RECONSTRUCTION - PAVEMENTS			
I 57	0.2 MI S OF WALDRON RD TO 0.5 MI N OF ILL 17 IN KANKAKEE	UTILITY ADJUSTMENT	\$2,000,000	KANKAKEE	1 2025-2029
		RECONSTRUCTION - PAVEMENTS			
I 57	0.2 MI S OF WALDRON RD TO 0.5 MI N OF ILL 17 IN KANKAKEE	CONSTRUCTION ENGINEERING	\$3,000,000	KANKAKEE	1 2025-2029
		RECONSTRUCTION - PAVEMENTS			

Location	Improvements	Est. Cost	County	MYP Years
	TAMP Category			Past Current
OVER NS RR, DITCH & GRINNELL RD N OF ILL 17 IN KANKAKEE	RR FLAGGER MISCELLANEOUS	\$100,000	KANKAKEE	1 <b>2024</b>
	RECONSTRUCTION - BRIDGES			
OVER NS RR, DITCH & GRINNELL RD N OF ILL 17 IN KANKAKEE	CONSTRUCTION ENGINEERING	\$500,000	KANKAKEE	1 2024
	RECONSTRUCTION - BRIDGES			
SOLDIER CREEK 1.8 MI N OF ILL 17	BRIDGE REPLACEMENT	\$1,800,000	KANKAKEE	2 2025-2029
	RECONSTRUCTION - BRIDGES		Structure Information	
	1,200,101,100,101,101,100,101		Str Number         AADT           0460012         14,750	Truck Pct NHS 26 Y
SOLDIER CREEK 1.8 MI N OF ILL 17	BRIDGE REPLACEMENT	\$1,800,000	KANKAKEE	2 2025-2029
	RECONSTRUCTION - BRIDGES		Structure Information	
			Str Number AADT	Truck Pct NHS
			0460013 14,750	26 Y
AT MANTENO INTCHG N OF KANKAKEE Miles = 1.74	INTERCHANGE RECONSTRUCTION STANDARD OVERLAY	\$16,000,000	KANKAKEE	5 2025-2029
uck Pct NHS 27.3 Y	RECONSTRUCTION - PAVEMENTS			
Į	OVER NS RR, DITCH & GRINNELL RD N OF ILL 17 IN KANKAKEE  OVER NS RR, DITCH & GRINNELL RD N OF ILL 17 IN KANKAKEE  SOLDIER CREEK 1.8 MI N OF ILL 17  SOLDIER CREEK 1.8 MI N OF ILL 17  AT MANTENO INTCHG N OF KANKAKEE Miles = 1.74	OVER NS RR, DITCH & GRINNELL RD N OF ILL 17 IN KANKAKEE  OVER NS RR, DITCH & GRINNELL RD N OF ILL 17 IN KANKAKEE  OVER NS RR, DITCH & GRINNELL RD N OF ILL 17 IN KANKAKEE  OVER NS RR, DITCH & GRINNELL RD N OF ILL 17 IN KANKAKEE  RECONSTRUCTION - BRIDGES  SOLDIER CREEK 1.8 MI N OF ILL 17  BRIDGE REPLACEMENT  RECONSTRUCTION - BRIDGES  SOLDIER CREEK 1.8 MI N OF ILL 17  BRIDGE REPLACEMENT  RECONSTRUCTION - BRIDGES  AT MANTENO INTCHG N OF KANKAKEE  Miles = 1.74  RECONSTRUCTION - BRIDGES  RECONSTRUCTION - BRIDGES	OVER NS RR, DITCH & GRINNELL RD N OF ILL 17 IN KANKAKEE  RECONSTRUCTION - BRIDGES  OVER NS RR, DITCH & GRINNELL RD N OF ILL 17 IN KANKAKEE  RECONSTRUCTION ENGINEERING RECONSTRUCTION - BRIDGES  SOLDIER CREEK 1.8 MI N OF ILL 17  BRIDGE REPLACEMENT \$1,800,000  RECONSTRUCTION - BRIDGES  SOLDIER CREEK 1.8 MI N OF ILL 17  BRIDGE REPLACEMENT \$1,800,000  RECONSTRUCTION - BRIDGES  AT MANTENO INTCHG N OF KANKAKEE  Miles = 1.74  RECONSTRUCTION - BRIDGES  AT MANTENO INTCHG N OF KANKAKEE  MILES = 1.74  RECONSTRUCTION - PAVEMENTS  \$16,000,000  RECONSTRUCTION - PAVEMENTS	OVER NS RR, DITCH & GRINNELL RD N OF ILL 17 IN KANKAKEE  RECONSTRUCTION - BRIDGES  SOLDIER CREEK 1.8 MI N OF ILL 17  SOLDIER CREEK 1.8 MI N OF ILL 17  BRIDGE REPLACEMENT  SOLDIER CREEK 1.8 MI N OF ILL 17  BRIDGE REPLACEMENT  SOLDIER CREEK 1.8 MI N OF ILL 17  BRIDGE REPLACEMENT  STRUCTION - BRIDGES  STRUCTURE INFORMATION - BRIDGES  STRUCTURE INFORMATION - BRIDGES  STRUCTURE INFORMATION - BRIDGES  AT MANTENO INTCHG N OF KANKAKEE  INTERCHANGE RECONSTRUCTION - \$1,800,000  KANKAKEE  RECONSTRUCTION - BRIDGES  STRUCTURE INFORMATION - BRIDGES  STRUCTURE INFORMATION - BRIDGES  STRUCTURE INFORMATION - BRIDGES  AT MANTENO INTCHG N OF KANKAKEE  INTERCHANGE RECONSTRUCTION - \$16,000,000  KANKAKEE  RECONSTRUCTION - PAVEMENTS  RECONSTRUCTION - PAVEMENTS

Route / Street	Location	Improvements	Est. Cost	County	MYP Years
	•	TAMP Category		•	Past Current
I 57	AT MANTENO INTCHG (OVERHEAD) N OF KANKAKEE	BRIDGE REPLACEMENT RETAINING WALL	\$9,000,000	KANKAKEE	2 2025-2029
		RECONSTRUCTION - BRIDGES		Structure Information Str Number AADT 0460058 9,550	Truck Pct NHS
I 57	AT MANTENO INTCHG N OF KANKAKEE	UTILITY ADJUSTMENT	\$500,000	KANKAKEE	5 2025-2029
		RECONSTRUCTION - PAVEMENTS			
I 57	AT MANTENO INTCHG N OF KANKAKEE	CONSTRUCTION ENGINEERING	\$3,000,000	KANKAKEE	5 2025-2029
		RECONSTRUCTION - PAVEMENTS			
I 80	AT ILL 40 (OVERHEAD) 3.5 MI N OF BUDA	BRIDGE REPLACEMENT	\$5,700,000	BUREAU	5 2025-2029
		RECONSTRUCTION - BRIDGES		Structure Information Str Number AADT 0060089 3,050	Truck Pct NHS 11 N

Route /	Street	Location	Improvements	Est. Cost	County	M	YP Years
			TAMP Category			Pas	st Current
I 80	,	AT CH 8 (OVERHEAD) 2 MI N OF US 6	BRIDGE REPLACEMENT	\$3,500,000	BUREAU	1	2025-2029
			RECONSTRUCTION - BRIDGES		Structure Information Str Number AADT	Truck	Pct NHS
					0060112 700	11	
I 80		0.7 MI E OF I-180 TO 1 MI W OF ILL 89 Miles = 7.42	STANDARD OVERLAY	\$16,000,000	BUREAU	1	2025-2029
Roadway In	nformation		REHABILITATION - PAVEMENTS				
Miles AA	ADT Truck P 2,100 29.4						
I 80		1 MI W OF ILL 89 TO 0.7 MI W OF ILL 251 Miles = 5.26	DESIGNED OVERLAY	\$14,000,000	BUREAU LASALLE	5	2024
3.90 25	nformation ADT Truck P 5,242 26.9 6,812 34.8	Y	REHABILITATION - PAVEMENTS				
I 80		0.1 MI E OF ILL 351 TO 0.3 MI W OF ILL 178 Miles = 4.08	DESIGNED OVERLAY BRIDGE DECK OVERLAY BRIDGE JOINT REPLACE/REPAIR BRIDGE REPAIR CULVERT REPAIR	\$10,000,000	LASALLE	5	2025-2029
Roadway In		ot NIJE	REHABILITATION - PAVEMENTS				
	ADT Truck P 0,163 31.2						

Route / Street	Location	Improvements	Est. Cost	County	MYP Years
		TAMP Category			Past Current
I 80	AT ILL 23 (OVERHEAD) IN OTTAWA	BRIDGE DECK OVERLAY BRIDGE JOINT REPLACE/REPAIR	\$1,600,000	LASALLE	1 2025-2029
		PRESERVATION - BRIDGES			
I 80	AT TR 366 (OVERHEAD) 1.8 MI E OF ILL 71	BRIDGE REPLACEMENT	\$3,400,000	LASALLE	1 2025-2029
		RECONSTRUCTION - BRIDGES		Structure Information Str Number AADT	Truck Pct NHS
				0500131 325	3 N
I 80	TR 416 (OVERHEAD) 0.8 MI E OF MARSEILLES INTCHG	BRIDGE REPLACEMENT	\$3,000,000	LASALLE	1 2025-2029
		RECONSTRUCTION - BRIDGES		Structure Information Str Number AADT	Truck Pct NHS
				0500132 200	1 N
I 80 (WESTBOUND)	0.4 MI E OF SENECA INTCHG TO 0.4 MI W OF ILL 47 Miles = 6.48	RECONSTRUCTION	\$50,000,000	GRUNDY	2 2025-2029
Roadway Information Miles AADT Tru 6.48 30,700	uck Pct NHS 27.2 Y	RECONSTRUCTION - PAVEMENTS			
I 80	0.4 MI E OF SENECA INTCHG TO 0.4 MI W OF ILL 47	P.E. (PHASE II)	\$2,000,000	GRUNDY	2 2025-2029
		RECONSTRUCTION - PAVEMENTS			

Route / Street	Location	Improvements	Est. Cost	County	MYP Years
		TAMP Category			Past Current
I 80	0.4 MI E OF SENECA INTCHG TO 0.4 MI W OF ILL 47	LAND ACQUISITION	\$100,000	GRUNDY	2 2025-2029
		RECONSTRUCTION - PAVEMENTS			
I 80	0.4 MI E OF SENECA INTCHG TO 0.4 MI W OF ILL 47	UTILITY ADJUSTMENT	\$500,000	GRUNDY	2 2025-2029
		RECONSTRUCTION - PAVEMENTS			
I 80 (WESTBOUND)	0.4 MI E OF SENECA INTCHG TO 0.4 MI W OF ILL 47	CONSTRUCTION ENGINEERING	\$2,000,000	GRUNDY	2 2025-2029
		RECONSTRUCTION - PAVEMENTS			
I 80	AT BROWN RD (OVERHEAD) 4.5 MI E OF ILL 47	BRIDGE REPLACEMENT	\$3,600,000	GRUNDY	8 2025-2029
		RECONSTRUCTION - BRIDGES		Structure Information Str Number AADT 0320059 350	Truck Pct NHS 7 N
I 80	AT WCL RR (OVERHEAD) 0.4 MI E OF MINOOKA INTCHG	RR SEPARATION REPLACEMENT	\$13,000,000	GRUNDY KENDALL	13 2025-2029
		RECONSTRUCTION - BRIDGES			

Route / Street	Location	Improvements	Est. Cost	County	MYP Years
		TAMP Category		•	Past Current
I 80	WABENA AVE 0.5 MI E OF MINOOKA INTCHG	BRIDGE DECK OVERLAY BRIDGE JOINT REPLACE/REPAIR BRIDGE DECK REPAIRS BRIDGE SUBSTRUCTURE REHAB	\$1,000,000	GRUNDY KENDALL	1 2025-2029
		PRESERVATION - BRIDGES			
I 80	AT WCL RR (OVERHEAD) 0.4 MI E OF MINOOKA INTCHG (RR REIMBURSEMENT)	MISCELLANEOUS	\$2,000,000	GRUNDY KENDALL	8 2025-2029
		RECONSTRUCTION - BRIDGES			
I 80	AT WCL RR (OVERHEAD) 0.4 MI E OF MINOOKA INTCHG	LAND ACQUISITION	\$154,000	GRUNDY KENDALL	1 2024
		RECONSTRUCTION - BRIDGES			
I 180	I-80 TO IAIS RR / I&M CANAL 0.5 MI N OF TISKILWA BOTTOM RD Miles = 6.66	DESIGNED OVERLAY BRIDGE REPAIR CULVERT REPAIR PATCHING	\$13,000,000	BUREAU	3 2025-2029
	sk Pct NHS 26.7 Y	REHABILITATION - PAVEMENTS			
I 180	IAIS RR / I&M CANAL 0.5 MI N OF TISKILWA BOTTOM RD TO ILL 29 Miles = 6.92	DESIGNED OVERLAY BRIDGE REPAIR CULVERT REPAIR PATCHING	\$12,900,000	BUREAU	4 2025-2029
Roadway Information	L. D. 4. NILLO	REHABILITATION - PAVEMENTS			
	k Pct NHS 13.3 Y				
	7.3 Y				

Route / Street	Location	Improvements	Est. Cost	County	MYP Years
		TAMP Category			Past Current
I 180 (SOUTHBOUND)	BUREAU CREEK 1.2 MI S OF ILL 26	BRIDGE REPLACEMENT	\$6,900,000	BUREAU	5 <b>2024</b>
		RECONSTRUCTION - BRIDGES		Structure Information Str Number AADT 0060051 1,775	Truck Pct NHS 10 Y
I 180 (NORTHBOUND)	BUREAU CREEK 1.2 MI S OF ILL 26	BRIDGE REPLACEMENT	\$7,500,000	BUREAU	2 <b>2024</b>
		RECONSTRUCTION - BRIDGES		Structure Information	
				Str Number AADT	Truck Pct NHS
				0060052 1,775	10 Y
I 180 (SOUTHBOUND)	TISKILWA BOTTOM RD 1.4 MI S OF ILL 26	BRIDGE SUPERSTRUCTURE REPLACE	\$3,400,000	BUREAU	5 <b>2024</b>
		REHABILITATION - BRIDGES		Structure Information Str Number AADT 0060053 1,775	Truck Pct NHS 10 Y
I 180 (NORTHBOUND)	TISKILWA BOTTOM RD 1.4 MI S OF ILL 26	BRIDGE SUPERSTRUCTURE REPLACE	\$3,400,000	BUREAU	2 <b>2024</b>
		REHABILITATION - BRIDGES		Structure Information	
				Str Number AADT	Truck Pct NHS
				0060054 1,775	10 Y

Route / S	treet	Location	Improvements	Est. Cost	County	M.	YP Years
			TAMP Category			Pa	st Current
I 180 ILL 26 ILL 71		LL 29 TO 0.6 MI E OF ILL 26 IN HENNEPIN Miles = 4.05	DESIGNED OVERLAY BRIDGE REPAIR CULVERT REPAIR PATCHING	\$7,000,000	BUREAU PUTNAM	3	2025-2029
Roadway Info	ormation		REHABILITATION - PAVEMENTS				
Miles AAE 2.50 2,3		ct NHS Y					
0.93 2,2							
0.62 3,4	00 26.6	N					
US 6	I	KING CREEK AT WCL OF MINERAL	BRIDGE REPLACEMENT	\$1,600,000	BUREAU	5	2025-2029
			RECONSTRUCTION - BRIDGES		Structure Information Str Number AADT		Pct NHS
					0060061 1,100	43	3 N
US 6 US 34		0.2 MI NE OF 1200N RD TO ILL 40 Miles = 6.60	DESIGNED OVERLAY ADA IMPROVEMENTS	\$4,700,000	BUREAU	2	2025-2029
Roadway Info	ormation		REHABILITATION - PAVEMENTS				
Miles AAE 6.60 1,8	OT Truck P	ct NHS N					
US 6 ILL 89		-80 TO SPAULDING ST & SPAULDING ST TO MARY ST S) IN SPRING VALLEY	CRACK & JOINT SEALING	\$60,000	BUREAU	1	2025-2029
			PRESERVATION - PAVEMENTS				

Route / Street	Location	Improvements	Est. Cost	County	MYP Years
	•	TAMP Category		•	Past Current
US 6 ILL 71	FOX RIVER 0.7 MI E OF ILL 23 IN OTTAWA	BRIDGE REPLACEMENT	\$12,500,000	LASALLE	5 2025-2029
		RECONSTRUCTION - BRIDGES		Structure Information Str Number AADT	Truck Pct NHS
				0500033 10,000	7 Y
US 6	NORTH KICKAPOO CREEK 2.3 MI W OF ILL 170	BRIDGE REPLACEMENT	\$1,700,000	LASALLE	4 2025-2029
		RECONSTRUCTION - BRIDGES		Structure Information Str Number AADT	Truck Pct NHS
				0500185 3,100	11 N
US 6	STREAM 0.2 MI E OF ILL 170 IN SENECA	CULVERT REPLACEMENT	\$400,000	LASALLE	4 2025-2029
		MISCELLANEOUS IMPROVEMENTS			
US 6	LAKEWOOD DR TO ILL 47 IN MORRIS Miles = 0.01	ADDITIONAL LANES	\$9,000,000	GRUNDY	5 2025-2029
		INITIAL CONSTRUCTION - PAVEMENTS			
		IIII) LE GONE II GONE II 7 II ZINE II I			
US 6	LAKEWOOD DR TO ILL 47 IN MORRIS Miles = 1.12	RECONSTRUCTION	\$6,000,000	GRUNDY	5 2025-2029
Roadway Information Miles AADT Tru 1.12 11,604	ick Pct NHS 6.6 N	RECONSTRUCTION - PAVEMENTS			
-					

Rout	te / Street	Location	Improvements	Est. Cost	County	MYP Years
		•	TAMP Category		•	Past Current
US 6		LAKEWOOD DR TO ILL 47 IN MORRIS	LAND ACQUISITION	\$1,500,000	GRUNDY	5 <b>2024</b>
			INITIAL CONSTRUCTION - PAVEMENTS			
US 6		LAKEWOOD DR TO ILL 47 IN MORRIS	UTILITY ADJUSTMENT	\$1,000,000	GRUNDY	5 2025-2029
			INITIAL CONSTRUCTION - PAVEMENTS			
US 6		LAKEWOOD DR TO ILL 47 IN MORRIS	CONSTRUCTION ENGINEERING	\$3,000,000	GRUNDY	5 2025-2029
			INITIAL CONSTRUCTION - PAVEMENTS			
US 6		ILL 47 IN MORRIS TO 0.1 MI E OF NIGAS RD IN CHANNAHON Miles = 6.83	DESIGNED OVERLAY	\$4,400,000	GRUNDY	6 2025-2029
Roadwa Miles 2.58	y Information AADT Truck I 7,146 7.	Pct NHS 3 N	REHABILITATION - PAVEMENTS			
3.01	6,046 11.	2 N				
1.24	7,850 9.	2 N				

Route / Street	Location	Improvements	Est. Cost	County	MYP Years
	•	TAMP Category			Past Current
US 6	AT ASHLEY RD INTERSECTION	PATCHING	\$100,000	GRUNDY	1 <b>2024</b>
		MAINTENANCE - PAVEMENTS			
US 6	AUX SABLE CREEK 4.9 MI E OF ILL 47 IN CHANNAHON	BRIDGE REPLACEMENT	\$3,400,000	GRUNDY	2 2025-2029
		RECONSTRUCTION - BRIDGES		Structure Information	
				<u>Str Number AADT</u> 0320025 5,950	Truck Pct NHS 12 N
				0320023 3,930	1Z IV
US 24	BRANCH S FORK VERMILION RIVER 1.7 MI E OF ILL 47	BRIDGE REPLACEMENT	\$800,000	LIVINGSTON	1 2025-2029
		RECONSTRUCTION - BRIDGES		Structure Information Str Number AADT	Truck Pct NHS
				0530023 2,650	29 Y
US 24	STREAM 3.6 MI W OF ILL 115 (N) AT PIPER CITY	BRIDGE REPLACEMENT	\$700,000	LIVINGSTON	3 2025-2029
		RECONSTRUCTION - BRIDGES		Structure Information           Str Number         AADT           0530098         2,100	Truck Pct NHS 34 Y
				0530096 2,100	
US 24	STREAM 2.8 MI W OF ILL 115 (N) AT PIPER CITY	BRIDGE REPLACEMENT	\$700,000	LIVINGSTON	3 <b>2024</b>
		RECONSTRUCTION - BRIDGES		Structure Information Str Number AADT	Truck Pct NHS
				0530097 2,100	34 Y

Route	/ Street	Location	Improvements	Est. Cost	County	MYP Years
			TAMP Category			Past Current
US 24		0.1 MI E OF US 45 (N) TO ILL 49 IN CRESCENT CITY Miles = 5.91	SMART OVERLAY	\$2,400,000	IROQUOIS	2 <b>2024</b>
			PRESERVATION - PAVEMENTS			
US 34		ILL 26 TO 0.2 MI E OF DOVER RD IN PRINCETON Miles = 0.78	DESIGNED OVERLAY ADA IMPROVEMENTS	\$800,000	BUREAU	2 2025-2029
Roadway	Information		REHABILITATION - PAVEMENTS			
Miles 0.78	AADT Truck F 1,610 10.8	P <u>ot NHS</u> B N				
US 34		STREAM 1.4 MI NE OF CH 12	CULVERT REPLACEMENT	\$850,000	BUREAU	5 2025-2029
		BRIDGE BUNDLING PROJECT				
			MISCELLANEOUS IMPROVEMENTS			
US 34		STREAM 4.1 MI W OF I-39 IN MENDOTA	CULVERT REPLACEMENT	\$400,000	LASALLE	4 2025-2029
			MISCELLANEOUS IMPROVEMENTS			
US 34		0.6 MI E OF I-39 TO E 12TH RD IN EARLVILLE Miles = 7.12	DESIGNED OVERLAY	\$4,800,000	LASALLE	5 2025-2029
	Information AADT Truck F	Pct NHS	REHABILITATION - PAVEMENTS			
7.12	2,023 23.3					

Route / Street	Location	Improvements	Est. Cost	County	MYP Years
	•	TAMP Category			Past Current
US 34	INDIAN CREEK 0.3 MI E OF E 12TH RD	BRIDGE REPLACEMENT	\$5,200,000	LASALLE	5 <b>2024</b>
		RECONSTRUCTION - BRIDGES		Structure Information Str Number AADT	Truck Pct NHS
				0500040 2,200	9 N
US 34	STREAM 1.8 MI SW OF DEKALB CO LINE	CULVERT REPLACEMENT	\$300,000	LASALLE	1 2025-2029
		MISCELLANEOUS IMPROVEMENTS			
US 34	ILL 31 TO BEDNARCIK CT IN OSWEGO	ADA IMPROVEMENTS	\$500,000	KENDALL	8 2025-2029
		MISCELLANEOUS IMPROVEMENTS			
US 34	WOLF RD TO KENDALL POINT DR IN OSWEGO	ADA IMPROVEMENTS	\$500,000	KENDALL	8 2025-2029
		MISCELLANEOUS IMPROVEMENTS			
US 45 US 52	LANGAN CREEK 5.2 MI N OF US 52	BRIDGE REPLACEMENT	\$2,800,000	IROQUOIS	7 2025-2029
		RECONSTRUCTION - BRIDGES		Structure Information Str Number AADT	Truck Pct NHS
				0380115 3,950	18 N

Route / Street	Location	Improvements	Est. Cost	County	MYP Years
	•	TAMP Category			Past Current
US 45 US 52	STREAM 0.3 MI S OF CLIFTON RD (CH 4)	CULVERT REPLACEMENT	\$300,000	IROQUOIS	2 2025-2029
		MISCELLANEOUS IMPROVEMENTS			
US 45 US 52	PRAIRIE CREEK 1.3 MI N OF US 52	BRIDGE REPLACEMENT	\$1,900,000	IROQUOIS	7 2025-2029
		RECONSTRUCTION - BRIDGES		Structure Information Str Number AADT	Truck Pct NHS
				0380117 3,800	13 N
US 45	US 24 TO ILL 54 Miles = 2.94	PAVEMENT REPLACEMENT	\$8,500,000	IROQUOIS	8 2025-2029
		RECONSTRUCTION - PAVEMENTS			
US 45	US 24 TO ILL 54	UTILITY ADJUSTMENT	\$100,000	IROQUOIS	5 2025-2029
		RECONSTRUCTION - PAVEMENTS			
US 45	US 24 TO ILL 54	CONSTRUCTION ENGINEERING	\$1,000,000	IROQUOIS	5 2025-2029
		RECONSTRUCTION - PAVEMENTS			

	Street		Location	Improvements	Est. Cost	County	LMJ	P Years
-				TAMP Category		•	Pas	t Current
US 52			MIS OF BN RR IN MENDOTA TO 0.8 MIN OF I-80 IN	DESIGNED OVERLAY	\$7,600,000	LASALLE	1	2025-2029
ILL 251		PER Mile	s = 11.03					
	nformation			REHABILITATION - PAVEMENTS	]			
	ADT Tru 5,223	<u>ick Pct</u> 6.7	NHS N					
	5,850	9.8	N					
	5,100	8.0	N					
0.70	4,400	8.0	N					
US 52		FOX	( RIVER 2.1 MI W OF ILL 71	BRIDGE REPLACEMENT	\$7,500,000	LASALLE	7	2025-2029
		F	POTENTIAL INNOVATIVE PROJECT DELIVERY METHOD PRO	JECT				
				RECONSTRUCTION - BRIDGES	]	Structure Information		
			L			Str Number AADT		Pct NHS
						0500058 2,300	11	N
US 52		MIS	SION CREEK 0.3 MI W OF ILL 71	BRIDGE REPLACEMENT	\$900,000	LASALLE	4	2025-2029
			Γ	RECONSTRUCTION - BRIDGES	1	Structure Information		
			L		1	Str Number AADT		Pct NHS
						0500059 2,300	11	N
US 52			71 TO TOWNHOUSE RD s = 5.62	DESIGNED OVERLAY	\$3,800,000	LASALLE KENDALL	5	2025-2029
	nformation		NH I C	REHABILITATION - PAVEMENTS	]			
		<u>ick Pct</u> 39.6	NHS N					
		10.0	N					

Route / Street	Location	Improvements	Est. Cost	County	MYP Years
		TAMP Category			Past Current
US 52	STREAM 3.1 MI E OF ILL 47	CULVERT REPLACEMENT	\$650,000	KENDALL	2 2025-2029
	BRIDGE BUNDLING PROJECT				
		MISCELLANEOUS IMPROVEMENTS			
US 52	STREAM 4.5 MI E OF ILL 47	CULVERT REPLACEMENT	\$650,000	KENDALL	2 2025-2029
	BRIDGE BUNDLING PROJECT				
		MISCELLANEOUS IMPROVEMENTS			
US 52	STREAM 0.6 MI W OF RIDGE RD (CH 11)	CULVERT REPLACEMENT	\$300,000	KENDALL	2 2025-2029
00 02	CINEAWOO WII W OI NIDOL ND (OITH)	ODEVENTINE! EAGEMENT	ψ300,000	KENDALL	2 2020-2023
		MISCELLANEOUS IMPROVEMENTS			
US 52	US 45 TO 1 MI W OF ILL 1 Miles = 5.98	DESIGNED OVERLAY	\$4,800,000	IROQUOIS	5 2025-2029
Roadway Informatio Miles AADT T 5.98 1,916	on Truck Pct NHS 20.8 N	REHABILITATION - PAVEMENTS			
US 52	STREAM 3.6 MI E OF ILL 49	CULVERT REPLACEMENT	\$620,000	IROQUOIS	2 2025-2029
	BRIDGE BUNDLING PROJECT				
		MISCELLANEOUS IMPROVEMENTS			

Route / Street	Location	Improvements	Est. Cost	County	MYP Years
		TAMP Category			Past Current
US 52	PIKE CREEK 0.2 MI E OF ILL 1	BRIDGE REPLACEMENT	\$1,000,000	IROQUOIS	3 2025-2029
		RECONSTRUCTION - BRIDGES		Structure Information Str Number AADT	Truck Pct NHS
				0380104 1,800	21 N
ILL 1	0.1 MI N OF AMBROSE ST IN ST ANNE TO 1.8 MI S OF PAPINEAU RD Miles = 6.22	SMART OVERLAY	\$2,800,000	KANKAKEE IROQUOIS	2 <b>2024</b>
		PRESERVATION - PAVEMENTS			
					_
ILL 1	LITTLE BEAVER CREEK 1.2 MI N OF PAPINEAU RD	BRIDGE REPLACEMENT	\$1,300,000	IROQUOIS	5 2025-2029
		RECONSTRUCTION - BRIDGES		Structure Information	
				<u>Str Number AADT</u> 0380017 1,900	Truck Pct NHS 15 Y
ILL 1	STREAM 0.3 MI S OF US 24	CULVERT REPLACEMENT	\$400,000	IROQUOIS	4 2025-2029
		MISCELLANEOUS IMPROVEMENTS			
ILL 9	DITCH 1.1 MI E OF MCLEAN CO LINE	CULVERT REPLACEMENT	\$300,000	FORD	2 2025-2029
		MISCELLANEOUS IMPROVEMENTS			

Route / Street	Location	Improvements	Est. Cost	County	MYP Years
		TAMP Category			Past Current
ILL 17	STREAM 3.1 MI E OF LASALLE CO LINE	CULVERT REPLACEMENT	\$400,000	LIVINGSTON	3 2025-2029
		MISCELLANEOUS IMPROVEMENTS			
ILL 17	ILL 23 S OF STREATOR TO ILL 18 Miles = 8.85	DESIGNED OVERLAY	\$6,500,000	LIVINGSTON	3 2025-2029
Roadway Information		REHABILITATION - PAVEMENTS			
Miles AADT Tru	<u>ick Pct NHS</u> 15.6 N				
ILL 17	WATTERS DR TO ILL 47 IN DWIGHT	ADA IMPROVEMENTS	\$500,000	LIVINGSTON	8 2025-2029
		MISCELLANEOUS IMPROVEMENTS			
ILL 17	0.2 MI E OF ILL 47 IN DWIGHT TO 0.5 MI W OF REDDICK RD IN REDDICK Miles = 7.95	DESIGNED OVERLAY	\$5,600,000	LIVINGSTON	1 2025-2029
Roadway Information		REHABILITATION - PAVEMENTS			
	<u>ick Pct NHS</u> 20.7 N				
ILL 17	REDDICK RUN CREEK 0.9 MI E OF REDDICK	BRIDGE REPLACEMENT	\$2,000,000	KANKAKEE GRUNDY	4 2025-2029
		RECONSTRUCTION - BRIDGES		Structure Information	
				<u>Str Number AADT</u> 0460027 2,050	Truck Pct NHS 24 N
·-				0400027 2,030	IN

e / Street	Location	Improvements	Est. Cost	County		P Years
		TAMP Category			Pa	st Current
	HORSE CREEK 0.7 MI E OF UNION HILL	BRIDGE REPLACEMENT	\$2,150,000	KANKAKEE	4	2024
		RECONSTRUCTION - BRIDGES	]	Structure Information Str Number AADT	Truck	Pct NHS
				0460031 2,450	24	N N
	STREAM 1.8 MI E OF HERSCHER RD	CULVERT REPLACEMENT	\$800,000	KANKAKEE	4	2025-2029
	BRIDGE BUNDLING PROJECT					
		MISCELLANEOUS IMPROVEMENTS	1			
	L		1			
		RECONSTRUCTION	\$15,000,000	KANKAKEE	1	2025-2029
	ILLINOIS COMPETITIVE FREIGHT PROGRAM PROJECT.					
y Information		RECONSTRUCTION - PAVEMENTS	]			
		PAVEMENT REPLACEMENT	\$14,000,000	KANKAKEE	5	2025-2029
		RECONSTRUCTION - PAVEMENTS				
	ILL 1 (N) IN GRANT PARK TO INDIANA STATE LINE	P.E. (PHASE II)	\$1,000,000	KANKAKEE	3	2025-2029
		RECONSTRUCTION - PAVEMENTS				
	y Information AADT Truck P 12,764 14.6	HORSE CREEK 0.7 MI E OF UNION HILL  STREAM 1.8 MI E OF HERSCHER RD  BRIDGE BUNDLING PROJECT  N FAIRMONT AVE TO EASTGATE PKWY IN KANKAKEE Miles = 0.74  ILLINOIS COMPETITIVE FREIGHT PROGRAM PROJECT.  Y Information AADT Truck Pct NHS	HORSE CREEK 0.7 MI E OF UNION HILL  BRIDGE REPLACEMENT  RECONSTRUCTION - BRIDGES  STREAM 1.8 MI E OF HERSCHER RD  CULVERT REPLACEMENT  BRIDGE BUNDLING PROJECT  MISCELLANEOUS IMPROVEMENTS  N FAIRMONT AVE TO EASTGATE PKWY IN KANKAKEE MISCELLANEOUS IMPROVEMENTS  ILLINOIS COMPETITIVE FREIGHT PROGRAM PROJECT.  Y Information AADT Truck Pct NHS 12,764 14.6 Y  ILL 1 (N) IN GRANT PARK TO INDIANA STATE LINE Miles = 5.97  RECONSTRUCTION - PAVEMENTS  PAVEMENT REPLACEMENT  RECONSTRUCTION - PAVEMENTS	HORSE CREEK 0.7 MI E OF UNION HILL  BRIDGE REPLACEMENT \$2,150,000  RECONSTRUCTION - BRIDGES  STREAM 1.8 MI E OF HERSCHER RD  CULVERT REPLACEMENT \$800,000  BRIDGE BUNDLING PROJECT  MISCELLANEOUS IMPROVEMENTS  N FAIRMONT AVE TO EASTGATE PKWY IN KANKAKEE MISCELLANEOUS IMPROVEMENTS  N FAIRMONT AVE TO EASTGATE PKWY IN KANKAKEE RECONSTRUCTION \$15,000,000  **ILLINOIS COMPETITIVE FREIGHT PROGRAM PROJECT.**  I/Information AADT Truck Pct NHS 12,764 14.6 Y  ILL 1 (N) IN GRANT PARK TO INDIANA STATE LINE  PAVEMENT REPLACEMENT \$14,000,000  RECONSTRUCTION - PAVEMENTS  \$14,000,000  **ILL 1 (N) IN GRANT PARK TO INDIANA STATE LINE  PLE. (PHASE II) \$1,000,000	HORSE CREEK 0.7 MI E OF UNION HILL  BRIDGE REPLACEMENT  S2,150,000  KANKAKEE  RECONSTRUCTION - BRIDGES  STRUCTURE INFORMATION - AADTT O460031 2.450  STREAM 1.8 MI E OF HERSCHER RD  CULVERT REPLACEMENT  S800,000  KANKAKEE  BRIDGE BUNDLING PROJECT  MISCELLANEOUS IMPROVEMENTS  N FAIRMONT AVE TO EASTGATE PKWY IN KANKAKEE RECONSTRUCTION  S15,000,000  KANKAKEE  VInformation AADT Truck Pct NHS 12,764 14.6 Y  RECONSTRUCTION - PAVEMENTS  S14,000,000  KANKAKEE  RECONSTRUCTION - PAVEMENTS  S14,000,000  KANKAKEE  RECONSTRUCTION - PAVEMENTS  S14,000,000  KANKAKEE  RECONSTRUCTION - PAVEMENTS  S14,000,000  KANKAKEE	HORSE CREEK 0.7 MI E OF UNION HILL  BRIDGE REPLACEMENT  \$2,150,000 KANKAKEE  4  RECONSTRUCTION - BRIDGES  STRUCTURE Information SIX Number AADT Truck 0460031 2,450 24  STREAM 1.8 MI E OF HERSCHER RD  CULVERT REPLACEMENT  S800,000 KANKAKEE  4  BRIDGE BUNDLING PROJECT  MISCELLANEOUS IMPROVEMENTS  N FAIRMONT AVE TO EASTGATE PKWY IN KANKAKEE Miles = 0.74  ILLINOIS COMPETITIVE FREIGHT PROGRAM PROJECT.  II ILLINOIS COMPETITIVE FREIGHT PROGRAM PROJECT.  II ILLI (N) IN GRANT PARK TO INDIANA STATE LINE PAVEMENT REPLACEMENT  S10,000,000 KANKAKEE  1  S1,000,000 KANKAKEE  5  RECONSTRUCTION - PAVEMENTS  ILLI (N) IN GRANT PARK TO INDIANA STATE LINE PAVEMENT REPLACEMENT  S1,000,000 KANKAKEE  3  ILLI (N) IN GRANT PARK TO INDIANA STATE LINE PE. (PHASE II)  \$1,000,000 KANKAKEE 3

Rou	te / Stree	t	Location	Improvements	Est. Cost	County	MYP Years
		•		TAMP Category			Past Current
ILL 17		II	LL 1 (N) IN GRANT PARK TO INDIANA STATE LINE	LAND ACQUISITION	\$500,000	KANKAKEE	3 2025-2029
				RECONSTRUCTION - PAVEMENTS			
ILL 17		II	LL 1 (N) IN GRANT PARK TO INDIANA STATE LINE	UTILITY ADJUSTMENT	\$100,000	KANKAKEE	3 2025-2029
				RECONSTRUCTION - PAVEMENTS			
ILL 17		II	LL 1 (N) IN GRANT PARK TO INDIANA STATE LINE	CONSTRUCTION ENGINEERING	\$1,000,000	KANKAKEE	3 2025-2029
				RECONSTRUCTION - PAVEMENTS			
ILL 18			LL 89 TO 0.1 MI E OF ILL 251 //iles = 7.16	DESIGNED OVERLAY	\$4,800,000	PUTNAM LASALLE	4 2025-2029
Roadwa	ay Informa	ition		REHABILITATION - PAVEMENTS			
Miles	AADT	Truck Po					
4.41 0.69	3,100 3,169	8.9 14.0	N Y				
2.06	3,141	16.4	N				
ILL 18		C	0.1 MI E OF ILL 251 TO 0.1 MI W OF E 16TH RD	CRACK & JOINT SEALING	\$70,000	LASALLE	1 2025-2029
				PRESERVATION - PAVEMENTS			

Route / Street	Location	Improvements	Est. Cost	County	MYP Years
		TAMP Category			Past Current
ILL 23 ILL 71	ILLINOIS RIVER & ACCESS RD 1 MI S OF US 6 IN OTTAWA	BRIDGE NEW DECK	\$20,000,000	LASALLE	2 2025-2029
	ILLINOIS SPECIAL BRIDGE PROGRAM PROJECT.				
		REHABILITATION - BRIDGES		Structure Information	
				Str Number         AADT           0500180         23,700	Truck Pct NHS 3 Y
ILL 23 ILL 71	ILLINOIS RIVER & ACCESS RD 1 MI S OF US 6 IN OTTAWA	P.E. (PHASE II)	\$1,500,000	LASALLE	2 2025-2029
	ILLINOIS SPECIAL BRIDGE PROGRAM PROJECT.				
		REHABILITATION - BRIDGES			
ILL 23 ILL 71	ILLINOIS RIVER & ACCESS RD 1 MI S OF US 6 IN OTTAWA	LAND ACQUISITION	\$100,000	LASALLE	2 2025-2029
	ILLINOIS SPECIAL BRIDGE PROGRAM PROJECT.				
		REHABILITATION - BRIDGES			
ILL 23 ILL 71	ILLINOIS RIVER & ACCESS RD 1 MI S OF US 6 IN OTTAWA	UTILITY ADJUSTMENT	\$400,000	LASALLE	2 2025-2029
	ILLINOIS SPECIAL BRIDGE PROGRAM PROJECT.				
		REHABILITATION - BRIDGES			
ILL 23 ILL 71	ILLINOIS RIVER & ACCESS RD 1 MI S OF US 6 IN OTTAWA	CONSTRUCTION ENGINEERING	\$2,000,000	LASALLE	2 2025-2029
	ILLINOIS SPECIAL BRIDGE PROGRAM PROJECT.				
		REHABILITATION - BRIDGES			

Route / Street	Location	Improvements	Est. Cost	County	MYP Years
		TAMP Category			Past Current
ILL 23	STREAM 0.6 MI S OF US 30	CULVERT REPLACEMENT	\$600,000	DEKALB	4 2024
		MISCELLANEOUS IMPROVEMENTS			
ILL 23 US 34	LITTLE INDIAN CREEK 3.6 MI N OF ILL 54	BRIDGE REPLACEMENT	\$3,000,000	LASALLE	1 2025-2029
		RECONSTRUCTION - BRIDGES		Structure Information Str Number AADT 0500041 3,500	Truck Pct NHS 7 N
ILL 23	COVEL CREEK 3.4 MI S OF ILL 71	BRIDGE REPLACEMENT	\$3,600,000	LASALLE	1 2025-2029
		RECONSTRUCTION - BRIDGES		Structure Information Str Number AADT 0500047 6,450	Truck Pct NHS
ILL 23	COVEL CREEK 5 MI S OF ILL 71	BRIDGE REPLACEMENT	\$2,000,000	LASALLE	12 2025-2029
		RECONSTRUCTION - BRIDGES		Structure Information Str Number AADT 0500048 6,450	Truck Pct NHS 8 Y
ILL 23	BNSF RR & VERMILION RIVER 0.8 MI S OF LASALLE CO LINE	BRIDGE NEW DECK	\$6,000,000	LIVINGSTON	2 2025-2029
		REHABILITATION - BRIDGES		Structure Information Str Number AADT	Truck Pct NHS 8 N
				0530149 3,350	8 N

Route / Street	Location	Improvements	Est. Cost	County	MYP Years
		TAMP Category			Past Current
ILL 23	BNSF RR & VERMILION RIVER 0.8 MI S OF LASALLE CO LINE	RR FLAGGER RR INSURANCE MISCELLANEOUS	\$500,000	LIVINGSTON	2 2025-2029
		REHABILITATION - BRIDGES			
ILL 23	BNSF RR & VERMILION RIVER 0.8 MI S OF LASALLE CO LINE	RR ENGINEERING	\$50,000	LIVINGSTON	2 2024
		REHABILITATION - BRIDGES			
ILL 23 B ILL 71 A	1 MI S OF US 6 (PARKING LOT ENTRANCE)	BRIDGE REPLACEMENT	\$2,000,000	LASALLE	2 2025-2029
	ILLINOIS SPECIAL BRIDGE PROGRAM PROJECT.				
		RECONSTRUCTION - BRIDGES		Structure Information Str Number AADT	Truck Pct NHS
				0500182 10,300	57 Y
ILL 26	STREAM 0.1 MI S OF LEE CO LINE	CULVERT REPLACEMENT	\$850,000	BUREAU	5 2025-2029
	BRIDGE BUNDLING PROJECT				
		MISCELLANEOUS IMPROVEMENTS			
ILL 26	ILL 92 TO S OF RED COVERED BRIDGE RD	CRACK & JOINT SEALING	\$70,000	BUREAU	1 2025-2029
		PRESERVATION - PAVEMENTS			

Rout	te / Street	Location	Improvements	Est. Cost	County	MY	P Years
-			TAMP Category			Pas	t Current
ILL 26	:	STREAM 1.3 MI N OF N 2400 RD	CULVERT REPLACEMENT	\$300,000	BUREAU	1	2025-2029
			MISCELLANEOUS IMPROVEMENTS				
ILL 29 ILL 26	,	PUTNAM CO LINE TO S OF KANSAS ST IN BUREAU JUNCTION Miles = 4.31	DESIGNED OVERLAY	\$3,200,000	BUREAU	3	2025-2029
	y Information		REHABILITATION - PAVEMENTS				
Miles 1.06	AADT Truck P 1,275 11.0	c <u>t NHS</u> N					
2.59	675 0.0						
0.66	2,950 14.1	Υ					
ILL 40	l	HENNEPIN CANAL 0.4 MI S OF I-80	BRIDGE NEW DECK	\$1,000,000	BUREAU	4	2025-2029
			REHABILITATION - BRIDGES		Structure Information Str Number AADT	Truck	Pct NHS
					0060090 3,050	11	N
ILL 40	I	BN RR AT SCL OF BUDA	BRIDGE NEW DECK	\$1,600,000	BUREAU	2	2025-2029
			REHABILITATION - BRIDGES		Structure Information Str Number AADT	Truck	Pct NHS
					0060138 1,250	25	
ILL 40	1	BN RR AT SCL OF BUDA	RR FLAGGER RR INSURANCE MISCELLANEOUS	\$200,000	BUREAU	2	2025-2029
			REHABILITATION - BRIDGES				

Route / Street	Location	Improvements	Est. Cost	County	MYP Years
		TAMP Category		-	Past Current
ILL 40	BN RR AT SCL OF BUDA	RR ENGINEERING	\$50,000	BUREAU	2 <b>2024</b>
		REHABILITATION - BRIDGES			
ILL 40	BN RR AT SCL OF BUDA TO STARK CO LINE	CRACK & JOINT SEALING	\$60,000	BUREAU	2 2024
		PRESERVATION - PAVEMENTS			
ILL 47	0.4 MI S OF GALENA RD TO KENNEDY RD IN YORKVILLE Miles = 0.01	ADDITIONAL LANES	\$20,000,000	KENDALL	5 2025-2029
		INITIAL CONSTRUCTION - PAVEMENTS			
ILL 47	0.4 MI S OF GALENA RD TO KENNEDY RD IN YORKVILLE Miles = 2.28	RECONSTRUCTION	\$10,000,000	KENDALL	5 2025-2029
	<u>k Pct NHS</u> 1.6 Y	RECONSTRUCTION - PAVEMENTS			
ILL 47	BNSF-MENDOTA RR 1.8 MI N OF US 34 IN YORKVILLE	RR SEPARATION REPLACEMENT	\$17,500,000	KENDALL	5 2025-2029
		RECONSTRUCTION - BRIDGES			

Route / Street	Location	Improvements	Est. Cost	County	MYP Years
ILL 47	BNSF-MENDOTA RR 1.8 MI N OF US 34 IN YORKVILLE	RR FLAGGER MISCELLANEOUS	\$3,000,000	KENDALL	Past   Current   5   2025-2029
		RECONSTRUCTION - BRIDGES			
ILL 47	BLACKBERRY CREEK 1 MI N OF US 34 IN YORKVILLE	BRIDGE REPLACEMENT	\$4,000,000	KENDALL	5 2025-2029
		RECONSTRUCTION - BRIDGES		Structure Information Str Number AADT 0470053 14,900	Truck Pct NHS 12 Y
ILL 47	0.4 MI S OF GALENA RD TO KENNEDY RD IN YORKVILLE	UTILITY ADJUSTMENT	\$1,000,000	KENDALL	5 2025-2029
		INITIAL CONSTRUCTION - PAVEMENTS			
ILL 47	0.4 MI S OF GALENA RD TO KENNEDY RD IN YORKVILLE	CONSTRUCTION ENGINEERING	\$3,000,000	KENDALL	5 2025-2029
		INITIAL CONSTRUCTION - PAVEMENTS			

Route / Street	Location	Improvements	Est. Cost	County	MYP Years
	•	TAMP Category			Past Current
ILL 47	ILL 71 TO CATON FARM RD Miles = 0.01	ADDITIONAL LANES	\$20,000,000	KENDALL	5 2025-2029
		INITIAL CONSTRUCTION - PAVEMENTS			
ILL 47	ILL 71 TO CATON FARM RD Miles = 4.21	RECONSTRUCTION CULVERT REPLACEMENT CULVERT EXTENSION	\$18,000,000	KENDALL	5 2025-2029
Roadway Information Miles AADT To 4.21 7,737	n ruck Pct NHS 14.0 Y	RECONSTRUCTION - PAVEMENTS		Structure Information Str Number AADT 0472006 6,950	Truck Pct NHS
ILL 47	ILL 71 TO CATON FARM RD	UTILITY ADJUSTMENT	\$2,000,000	KENDALL	5 2025-2029
		INITIAL CONSTRUCTION - PAVEMENTS			
ILL 47	ILL 71 TO CATON FARM RD	CONSTRUCTION ENGINEERING	\$2,000,000	KENDALL	5 2025-2029
		INITIAL CONSTRUCTION - PAVEMENTS			

Route / Street	Location	Improvements	Est. Cost	County	MYP Years
		TAMP Category			Past Current
ILL 47	BUCHANAN ST IN MORRIS	BRIDGE SUPERSTRUCTURE REPLACE	\$3,000,000	GRUNDY	4 2025-2029
		REHABILITATION - BRIDGES		Structure Information Str Number AADT	Truck Pct NHS
				0320087 21,700	9 Y
ILL 47	CSX RR 0.6 MI S OF US 6 (W) IN MORRIS	BRIDGE SUPERSTRUCTURE REPLACE	\$8,000,000	GRUNDY	4 2025-2029
		REHABILITATION - BRIDGES		Structure Information	
				<u>Str Number AADT</u> 0320086 21,700	Truck Pct NHS 9 Y
				0320060 21,700	<del></del>
ILL 47	CSX RR 0.6 MI S OF US 6 (W) IN MORRIS	RR FLAGGER MISCELLANEOUS RR INSURANCE	\$500,000	GRUNDY	4 2025-2029
		REHABILITATION - BRIDGES			
ILL 47	CSX RR 0.6 MI S OF US 6 (W) IN MORRIS	RR ENGINEERING	\$50,000	GRUNDY	4 2024
		REHABILITATION - BRIDGES			
ILL 47	TRIB INDIAN CREEK 0.2 MI N OF N 200N RD IN STRAWN	CULVERT REPLACEMENT	\$300,000	LIVINGSTON	2 2025-2029
		MISCELLANEOUS IMPROVEMENTS			

Route / Street	Location	Improvements	Est. Cost	County	MYP Years
		TAMP Category			Past Current
ILL 47	TRIB INDIAN CREEK 1 MI N OF FORD CO LINE	CULVERT REPLACEMENT	\$400,000	LIVINGSTON	4 2025-2029
		MISCELLANEOUS IMPROVEMENTS			
ILL 49	US 24 TO US 45/52	CRACK & JOINT SEALING	\$60,000	IROQUOIS	1 2025-2029
		PRESERVATION - PAVEMENTS			
ILL 49	SHAVETAIL CREEK 4.8 MI S OF US 24	BRIDGE REPLACEMENT	\$1,100,000	IROQUOIS	1 2025-2029
		RECONSTRUCTION - BRIDGES		Structure Information Str Number AADT 0380093 1,150	Truck Pct NHS 29 N
ILL 49	STREAM 0.8 MI N OF MILFORD BLKTP (CH 9)	CULVERT REPLACEMENT	\$300,000	IROQUOIS	2 2025-2029
		MISCELLANEOUS IMPROVEMENTS			
ILL 49	BRANCH PIGEON CREEK 2.4 MI N OF ILL 9	BRIDGE REPLACEMENT	\$1,300,000	IROQUOIS	2 2025-2029
		RECONSTRUCTION - BRIDGES		Structure Information Str Number AADT	Truck Pct NHS
				0380190 1,050	25 N

Route / Street	Location	Improvements	Est. Cost	County	MYP Years
		TAMP Category			Past Current
ILL 50 ILL 50 A	S OF BROOKMONT BLVD TO N OF US 45/52 & INDIANA AVE TO FAIR ST IN KANKAKEE Miles = 4.03	PAVEMENT REPLACEMENT	\$17,000,000	KANKAKEE	5 2025-2029
		RECONSTRUCTION - PAVEMENTS			
ILL 50 ILL 50 A	S OF BROOKMONT BLVD TO N OF US 45/52 & INDIANA AVE TO FAIR ST IN KANKAKEE	RR CROSSING IMPROVEMENT RR INSURANCE RR FLAGGER MISCELLANEOUS	\$500,000	KANKAKEE	5 2025-2029
		RECONSTRUCTION - PAVEMENTS			
ILL 50 ILL 50 A	S OF BROOKMONT BLVD TO N OF US 45/52 & INDIANA AVE TO FAIR ST IN KANKAKEE	RR ENGINEERING	\$50,000	KANKAKEE	5 <b>2024</b>
		RECONSTRUCTION - PAVEMENTS			
ILL 50 ILL 50 A	S OF BROOKMONT BLVD TO N OF US 45/52 & INDIANA AVE TO FAIR ST IN KANKAKEE	P.E. (PHASE II)	\$1,500,000	KANKAKEE	5 <b>2024</b>
		RECONSTRUCTION - PAVEMENTS			

Route / Street	Location	Improvements	Est. Cost	County	MYP Years
•		TAMP Category			Past Current
ILL 50 ILL 50 A	S OF BROOKMONT BLVD TO N OF US 45/52 & INDIANA AVE TO FAIR ST IN KANKAKEE	LAND ACQUISITION	\$750,000	KANKAKEE	5 <b>2024</b>
		RECONSTRUCTION - PAVEMENTS			
ILL 50 ILL 50 A	S OF BROOKMONT BLVD TO N OF US 45/52 & INDIANA AVE TO FAIR ST IN KANKAKEE	UTILITY ADJUSTMENT	\$500,000	KANKAKEE	5 2025-2029
		RECONSTRUCTION - PAVEMENTS			
ILL 50 ILL 50 A	S OF BROOKMONT BLVD TO N OF US 45/52 & INDIANA AVE TO FAIR ST IN KANKAKEE	CONSTRUCTION ENGINEERING	\$3,000,000	KANKAKEE	5 2025-2029
		RECONSTRUCTION - PAVEMENTS			
ILL 53	0.3 MI W OF I-55 IN GARDNER TO WILL CO LINE Miles = 6.55	DESIGNED OVERLAY	\$4,400,000	GRUNDY	3 2025-2029
Roadway Information		REHABILITATION - PAVEMENTS			
	Truck Pct NHS				
6.30 1,656	33.5 N				
0.25 2,400	11.7 N				

Rout	te / Street	Location	Improvements	Est. Cost	County		P Years
			TAMP Category			Pas	t Current
ILL 54 ILL 115	i r	LL 54 (N) IN ROBERTS TO ILL 9 Miles = 11.01	DESIGNED OVERLAY	\$7,700,000	FORD	3	2025-2029
Roadwa Miles	y Information AADT Truck Po	ct NHS	REHABILITATION - PAVEMENTS				
0.44	1,900 17.9						
10.57	926 11.7	N					
ILL 54		LL 9/47 IN GIBSON CITY TO CHAMPAIGN CO LINE Miles = 5.52	DESIGNED OVERLAY	\$3,400,000	FORD	5	2025-2029
Roadwa	y Information		REHABILITATION - PAVEMENTS				
Miles 5.52	AADT Truck Po 1,153 23.5	<u>ct NHS</u> N					
ILL 54	[	DRAINAGE DITCH 1.5 MI N OF CHAMPAIGN CO LINE	BRIDGE REPLACEMENT	\$500,000	FORD	2	2025-2029
			MISCELLANEOUS IMPROVEMENTS				
ILL 64	\$	STREAM 0.3 MI E OF MCQUEEN RD	CULVERT REPLACEMENT	\$300,000	DEKALB	2	2025-2029
			MISCELLANEOUS IMPROVEMENTS				
ILL 64	1	DRAINAGE DITCH 0.6 MI W OF FIVE POINTS RD	CULVERT REPLACEMENT	\$800,000	DEKALB	2	2025-2029
			RECONSTRUCTION - BRIDGES		Structure Information Str Number AADT	Truck	Pct NHS
					0192004 3,850	12	N

Route / Street	Location	Improvements	Est. Cost	County	MYP Years
		TAMP Category			Past Current
ILL 64	STREAM 0.9 MI W OF ILL 23 (S) IN SYCAMORE	CULVERT REPLACEMENT	\$300,000	DEKALB	2 2025-2029
		MISCELLANEOUS IMPROVEMENTS			
ILL 64	ILL 23 (N) IN SYCAMORE TO KANE CO LINE Miles = 4.48	PAVEMENT REPLACEMENT ADA IMPROVEMENTS	\$10,000,000	DEKALB	9 2025-2029
		RECONSTRUCTION - PAVEMENTS			
ILL 64	ILL 23 (N) IN SYCAMORE TO KANE CO LINE	P.E. (PHASE II)	\$1,000,000	DEKALB	3 2025-2029
		RECONSTRUCTION - PAVEMENTS			
ILL 64	ILL 23 (N) IN SYCAMORE TO KANE CO LINE	LAND ACQUISITION	\$500,000	DEKALB	3 2025-2029
		RECONSTRUCTION - PAVEMENTS			
ILL 64	ILL 23 (N) IN SYCAMORE TO KANE CO LINE	UTILITY ADJUSTMENT	\$100,000	DEKALB	3 2025-2029
		RECONSTRUCTION - PAVEMENTS			
ILL 64	ILL 23 (N) IN SYCAMORE TO KANE CO LINE	CONSTRUCTION ENGINEERING	\$1,000,000	DEKALB	3 2025-2029
		RECONSTRUCTION - PAVEMENTS			

Route / Street	Location	Improvements	Est. Cost	County	MYP Years
		TAMP Category			Past Current
ILL 64	STREAM 1.5 MI E OF ILL 23 (N)	CULVERT REPLACEMENT	\$300,000	DEKALB	2 2025-2029
		MISCELLANEOUS IMPROVEMENTS			
ILL 71	CEDAR CREEK 3 MI W OF I-39	BRIDGE REPLACEMENT	\$600,000	LASALLE	2 2025-2029
		RECONSTRUCTION - BRIDGES		Structure Information Str Number AADT 0500124 2,300	Truck Pct NHS 21 N
ILL 71	STREAM 0.1 MI SW OF FENNEL RD IN NEWARK	CULVERT REPLACEMENT	\$400,000	KENDALL	4 2025-2029
		MISCELLANEOUS IMPROVEMENTS			
ILL 71	DOUGLAS ST TO 0.2 MI S OF US 34 (OSWEGO HS ENT)	ADA IMPROVEMENTS	\$500,000	KENDALL	8 2025-2029
		MISCELLANEOUS IMPROVEMENTS			
ILL 72	STREAM 0.3 MI E OF IRENE RD W OF KIRKLAND	CULVERT REPLACEMENT	\$300,000	DEKALB	2 2025-2029
		MISCELLANEOUS IMPROVEMENTS			

Route / Stre	et Location	Improvements	Est. Cost	County	MYP Years
		TAMP Category			Past Current
ILL 72	OWENS CREEK 1.3 MI W OF KIRKLAND	BRIDGE SUPERSTRUCTURE REPLACE	\$2,300,000	DEKALB	5 2025-2029
		REHABILITATION - BRIDGES		Structure Information Str Number AADT 0190030 2,350	Truck Pct NHS
ILL 72	STREAM 1.2 MI W OF GLIDDEN RD	CULVERT REPLACEMENT	\$300,000	DEKALB	2 2025-2029
		MISCELLANEOUS IMPROVEMENTS			
ILL 72	STREAM 0.2 MI E OF GLIDDEN RD IN KINGSTON	CULVERT REPLACEMENT	\$300,000	DEKALB	2 2025-2029
		MISCELLANEOUS IMPROVEMENTS			
ILL 72	STREAM 0.6 MI E OF GLIDDEN RD IN KINGSTON	CULVERT REPLACEMENT	\$300,000	DEKALB	2 2025-2029
		MISCELLANEOUS IMPROVEMENTS			
ILL 72	ILL 23 (N) TO KANE CO LINE Miles = 3.14	DESIGNED OVERLAY	\$2,200,000	DEKALB	2 2025-2029
Roadway Inform Miles AADT 3.14 5,023	Truck Pct NHS	REHABILITATION - PAVEMENTS			

Rou	te / Street	Location	Improvements	Est. Cost	County	M	P Years
		•	TAMP Category		•	Pas	t Current
ILL 89		PARK AVE IN CHERRY TO I-80 Miles = 4.52	DESIGNED OVERLAY	\$3,000,000	BUREAU	1	2025-2029
Roadwa Miles	ay Information AADT Truck	<u>« Pot NHS</u>	REHABILITATION - PAVEMENTS				
2.77	•	1.2 N					
1.65	•	5.5 N					
0.10	3,450 18	8.0 Y					
ILL 92		DRAINAGE DITCH 0.8 MI W OF ILL 172	BRIDGE (NEW)	\$800,000	BUREAU	3	2025-2029
			INITIAL CONSTRUCTION - BRIDGES				
ILL 92		GREEN RIVER 1.4 MI W OF ILL 40	BRIDGE REPLACEMENT	\$3,000,000	BUREAU	5	2025-2029
			RECONSTRUCTION - BRIDGES		Structure Information Str Number AADT 0060097 500	Truck 20	Pct NHS N
ILL 92		0.1 MI E OF ILL 40 TO WCL OF WALNUT Miles = 4.36	DESIGNED OVERLAY	\$3,400,000	BUREAU	6	2024
Roadway Information  Miles AADT Truck Pct NHS  4.36 1,611 12.5 N			REHABILITATION - PAVEMENTS				

Route / Stre	eet Location	Improvements	Est. Cost	County	MYP Years
	•	TAMP Category		•	Past Current
ILL 102	STREAM 3.6 MI E OF WILL CO LINE	CULVERT REPLACEMENT	\$800,000	KANKAKEE	4 2025-2029
	BRIDGE BUNDLING PROJECT				
		MISCELLANEOUS IMPROVEMENTS			
ILL 113	DEWITT PLAZA TO LINCOLN ST IN COAL CITY	ADA IMPROVEMENTS	\$500,000	GRUNDY	8 2025-2029
		MISCELLANEOUS IMPROVEMENTS	1		
		WISCELLANEOUS IMPROVEMENTS			
ILL 113	WILL CO LINE TO N 3320W RD (W) IN LIMESTONE	DESIGNED OVERLAY	\$4,000,000	KANKAKEE	5 2025-2029
	Miles = 6.05				
Roadway Inform Miles AADT	nation Truck Pct NHS	REHABILITATION - PAVEMENTS			
5.58 2,879	15.9 N				
0.47 2,750	14.9 N				
ILL 113	N 3320W RD (W) IN LIMESTONE TO INDIAN TRAIL IN KANKAKEE Miles = 2.26	PAVEMENT REPLACEMENT	\$5,500,000	KANKAKEE	5 2025-2029
		RECONSTRUCTION - PAVEMENTS			
ILL 113	N 3320W RD (W) IN LIMESTONE TO INDIAN TRAIL IN KANKAKEE	P.E. (PHASE II)	\$1,000,000	KANKAKEE	5 <b>2024</b>
		RECONSTRUCTION - PAVEMENTS	1		
		ALGGRESHOST TAVERENTO	J		

Route / Street	Location	Improvements	Est. Cost	County	MYP Years
		TAMP Category			Past Current
ILL 113	N 3320W RD (W) IN LIMESTONE TO INDIAN TRAIL IN KANKAKEE	LAND ACQUISITION	\$500,000	KANKAKEE	5 <b>2024</b>
		RECONSTRUCTION - PAVEMENTS			
ILL 113	N 3320W RD (W) IN LIMESTONE TO INDIAN TRAIL IN KANKAKEE	UTILITY ADJUSTMENT	\$100,000	KANKAKEE	5 2025-2029
		RECONSTRUCTION - PAVEMENTS			
ILL 113	N 3320W RD (W) IN LIMESTONE TO INDIAN TRAIL IN KANKAKEE	CONSTRUCTION ENGINEERING	\$1,000,000	KANKAKEE	5 2025-2029
		RECONSTRUCTION - PAVEMENTS			
ILL 114	ILL 1/17 TO INDIANA STATE LINE Miles = 7.40	PAVEMENT REPLACEMENT	\$19,500,000	KANKAKEE	6 2025-2029
		RECONSTRUCTION - PAVEMENTS			

Route / Street	Location	Improvements	Est. Cost	County	MYP Years
		TAMP Category			Past Current
ILL 114	ILL 1/17 TO INDIANA STATE LINE	RR CROSSING IMPROVEMENT RR INSURANCE RR FLAGGER MISCELLANEOUS	\$300,000	KANKAKEE	2 2025-2029
		RECONSTRUCTION - PAVEMENTS			
ILL 114	ILL 1/17 TO INDIANA STATE LINE	RR ENGINEERING	\$50,000	KANKAKEE	2 <b>2024</b>
		RECONSTRUCTION - PAVEMENTS			
		NEGONOTINO TIAVE MENTO			
ILL 114	ILL 1/17 TO INDIANA STATE LINE	P.E. (PHASE II)	\$1,000,000	KANKAKEE	5 <b>2024</b>
		RECONSTRUCTION - PAVEMENTS			
ILL 114	ILL 1/17 TO INDIANA STATE LINE	LAND ACQUISITION	\$500,000	KANKAKEE	5 <b>2024</b>
		RECONSTRUCTION - PAVEMENTS			
ILL 114	ILL 1/17 TO INDIANA STATE LINE	UTILITY ADJUSTMENT	\$100,000	KANKAKEE	5 2025-2029
		RECONSTRUCTION - PAVEMENTS			

Route / Street	Location	Improvements	Est. Cost	County	MYP Years
		TAMP Category			Past Current
ILL 114	ILL 1/17 TO INDIANA STATE LINE	CONSTRUCTION ENGINEERING	\$1,500,000	KANKAKEE	5 2025-2029
		RECONSTRUCTION - PAVEMENTS			
ILL 115	US 45/52 (WATER ST) TO JEFFERY ST IN KANKAKEE Miles = 0.47	PAVEMENT REPLACEMENT	\$3,000,000	KANKAKEE	6 2025-2029
		RECONSTRUCTION - PAVEMENTS			
ILL 115	US 45/52 (WATER ST) TO JEFFERY ST IN KANKAKEE	P.E. (PHASE II)	\$1,000,000	KANKAKEE	5 <b>2024</b>
		RECONSTRUCTION - PAVEMENTS			
ILL 115	US 45/52 (WATER ST) TO JEFFERY ST IN KANKAKEE	LAND ACQUISITION	\$500,000	KANKAKEE	5 2024
		RECONSTRUCTION - PAVEMENTS			

Rou	te / Stree	t	Location		Improvements	Est. Cost	County	MYP	Years
					TAMP Category			Past C	Current
ILL 115		US	S 45/52 (WATER ST) TO JEFFERY ST	IN KANKAKEE	UTILITY ADJUSTMENT	\$100,000	KANKAKEE	5 20	25-2029
					RECONSTRUCTION - PAVEMENTS				
ILL 115		US	S 45/52 (WATER ST) TO JEFFERY ST	IN KANKAKEE	CONSTRUCTION ENGINEERING	\$1,500,000	KANKAKEE	5 20	25-2029
					RECONSTRUCTION - PAVEMENTS				
ILL 115		W	6000W RD N OF IRWIN TO 1.1 MI W ( OF KANKAKEE les = 6.98	OF CURTIS AVE	DESIGNED OVERLAY	\$4,800,000	KANKAKEE	1 20	25-2029
Roadwa	ay Informa	ation			REHABILITATION - PAVEMENTS				
Miles	AADT	Truck Pct							
3.31	100	13.0	N						
0.77	100	13.0	N						
0.25 2.65	2,700 2,700	4.8 4.8	N N						
ILL 115		ST	FREAM 0.5 MI S OF CH 4		CULVERT REPLACEMENT	\$800,000	KANKAKEE	4 20	25-2029
			BRIDGE BUNDLING PROJECT						
					MISCELLANEOUS IMPROVEMENTS				

Route / Street	Location	Improvements	Est. Cost	County	MYP Years
		TAMP Category			Past Current
ILL 115	STREAM 1.7 MI S OF CH 4	CULVERT REPLACEMENT	\$800,000	KANKAKEE	4 2025-2029
	BRIDGE BUNDLING PROJECT				
		MISCELLANEOUS IMPROVEMENTS			
ILL 115	STREAM 3.4 MI E OF LEHIGH RD	CULVERT REPLACEMENT	\$620,000	KANKAKEE	2 2025-2029
	BRIDGE BUNDLING PROJECT	MISCELLANEOUS IMPROVEMENTS			
ILL 115	DRAINAGE DITCH 3.7 MI S OF ILL 116	BRIDGE SUPERSTRUCTURE REPLACE	\$1,000,000	FORD	5 2025-2029
		REHABILITATION - BRIDGES		Structure Information Str Number AADT 0270074 550	Truck Pct NHS
ILL 115	STREAM 5.6 MI S OF US 24	CULVERT REPLACEMENT	\$600,000	FORD	4 2024
		MISCELLANEOUS IMPROVEMENTS			
ILL 115	DITCH 0.3 MI N OF ILL 54	CULVERT REPLACEMENT	\$300,000	FORD	2 2025-2029
		MISCELLANEOUS IMPROVEMENTS			

Route / Street	Location	Improvements	Est. Cost	County	MYP Years
	•	TAMP Category		•	Past Current
ILL 116	SHORT POINT CREEK 5.4 MI E OF ILL 251	BRIDGE REPLACEMENT	\$800,000	LIVINGSTON	3 2025-2029
		RECONSTRUCTION - BRIDGES		Structure Information Str Number AADT	Truck Pct NHS
				0530103 1,850	16 N
ILL 116	SCATTERING POINT CREEK 0.5 MI W OF N 600E RD (TR 32)	BRIDGE REPLACEMENT	\$1,600,000	LIVINGSTON	3 2025-2029
		RECONSTRUCTION - BRIDGES		Structure Information Str Number AADT	Truck Pct NHS
				Str Number         AADT           0530062         2,650	9 N
ILL 116	STREAM 5.6 MI W OF I-55	CULVERT REPLACEMENT	\$400,000	LIVINGSTON	3 2025-2029
		MISCELLANEOUS IMPROVEMENTS			
ILL 116	0.2 MI W OF I-55 TO VERMILION RIVER IN PONTIAC Miles = 1.99	DESIGNED OVERLAY	\$3,217,000	LIVINGSTON	2 2025-2029
Roadway Information		REHABILITATION - PAVEMENTS			
Miles AADT Tru 0.04 5,050	uck Pct NHS 8.1 N				
1.95 9,188	7.3 Y				
ILL 116	0.1 MI W OF ILL 47 TO E OF MAPLE ST IN SAUNEMIN Miles = 0.82	DESIGNED OVERLAY ADA IMPROVEMENTS	\$900,000	LIVINGSTON	1 2025-2029
Roadway Information		REHABILITATION - PAVEMENTS			
Miles AADT Tru 0.82 1,768	uck Pct NHS 11.9 N				

Route / Street	Location	Improvements	Est. Cost	County	MYP Years
		TAMP Category			Past Current
ILL 116	FORD CO LINE TO 0.3 MI W OF I-57 Miles = 8.22	DESIGNED OVERLAY	\$5,900,000	IROQUOIS	5 <b>2024</b>
Roadway Information Miles AADT Truck	Pct NHS	REHABILITATION - PAVEMENTS			
	1.0 N				
ILL 116	DITCH 0.5 MI E OF N 200E RD	CULVERT REPLACEMENT	\$300,000	IROQUOIS	1 2025-2029
		MISCELLANEOUS IMPROVEMENTS			
ILL 126	ILL 71 TO WILL CO LINE Miles = 9.17	PAVEMENT REPLACEMENT	\$24,000,000	KENDALL	2 2025-2029
		RECONSTRUCTION - PAVEMENTS			
ILL 126	ILL 71 TO WILL CO LINE	P.E. (PHASE I)	\$750,000	KENDALL	2 <b>2024</b>
		RECONSTRUCTION - PAVEMENTS			
ILL 126	ILL 71 TO WILL CO LINE	P.E. (PHASE II)	\$1,000,000	KENDALL	2 2025-2029
		RECONSTRUCTION - PAVEMENTS			
ILL 126	ILL 71 TO WILL CO LINE	LAND ACQUISITION	\$500,000	KENDALL	2 2025-2029
		RECONSTRUCTION - PAVEMENTS			

Route / Street	Location	Improvements	Est. Cost	County	MYP Years
		TAMP Category			Past Current
ILL 126	ILL 71 TO WILL CO LINE	UTILITY ADJUSTMENT	\$500,000	KENDALL	2 2025-2029
		RECONSTRUCTION - PAVEMENTS			
ILL 126	ILL 71 TO WILL CO LINE	CONSTRUCTION ENGINEERING	\$1,000,000	KENDALL	2 2025-2029
		RECONSTRUCTION - PAVEMENTS			
ILL 126	STREAM 0.2 MI E OF SCHLAPP RD	CULVERT REPLACEMENT	\$300,000	KENDALL	2 2025-2029
		MISCELLANEOUS IMPROVEMENTS			
ILL 165	DITCH 0.4 MI W OF ILL 47	CULVERT REPLACEMENT	\$300,000	FORD	1 2025-2029
		MISCELLANEOUS IMPROVEMENTS			
ILL 170	US 6 TO S OF SOUTH ST IN SENECA Miles = 1.20	PAVEMENT REPLACEMENT ADA IMPROVEMENTS	\$8,600,000	LASALLE	5 2025-2029
		RECONSTRUCTION - PAVEMENTS			

Route / Street	Location	Improvements	Est. Cost	County	MYP Years
	·	TAMP Category		•	Past Current
ILL 170	US 6 TO S OF SOUTH ST IN SENECA	RR CROSSING IMPROVEMENT RR INSURANCE RR FLAGGER MISCELLANEOUS	\$300,000	LASALLE	2 2025-2029
		RECONSTRUCTION - PAVEMENTS			
ILL 170	US 6 TO S OF SOUTH ST IN SENECA	RR ENGINEERING	\$30,000	LASALLE	2 2024
		RECONSTRUCTION - PAVEMENTS			
ILL 170	US 6 TO S OF SOUTH ST IN SENECA	UTILITY ADJUSTMENT	\$500,000	LASALLE	5 2025-2029
		RECONSTRUCTION - PAVEMENTS			
ILL 170	US 6 TO S OF SOUTH ST IN SENECA	CONSTRUCTION ENGINEERING	\$1,500,000	LASALLE	5 2025-2029
		RECONSTRUCTION - PAVEMENTS			
ILL 170	I&M CANAL 0.4 MI S OF US 6 IN SENECA	BRIDGE REPLACEMENT	\$800,000	LASALLE	2 2025-2029
		RECONSTRUCTION - BRIDGES		Structure Informati	T Truck Pct NHS
				0500069 5,750	0 9 N

### District 3

Route / St	reet	Location	Improvements	Est. Cost	County	MYP Years
			TAMP Category		•	Past Current
ILL 170	R	AT RUN CREEK 0.6 MI S OF US 6 IN SENECA	CULVERT REPLACEMENT	\$600,000	LASALLE	2 2025-2029
			MISCELLANEOUS IMPROVEMENTS			
ILL 170		.2 MI S OF RIVER RD IN SENECA TO ILL 17 liles = 15.95	DESIGNED OVERLAY	\$10,200,000	LASALLE LIVINGSTON	4 2025-2029
Roadway Info	rmation		REHABILITATION - PAVEMENTS			
Miles AAD 14.89 1,58		t <u>NHS</u> N				
1.06 900		N				
ILL 170		L 17 TO ILL 23 liles = 7.22	DESIGNED OVERLAY	\$5,000,000	LIVINGSTON	3 2025-2029
Roadway Info Miles AAD 7.22 1,15	T Truck Po	t NHS N	REHABILITATION - PAVEMENTS			
ILL 178		L 71 TO ED LAMBERT RD liles = 4.32	DESIGNED OVERLAY	\$2,500,000	LASALLE	3 2025-2029
Roadway Info Miles AAD 4.32 2,25	T Truck Po	t NHS N	REHABILITATION - PAVEMENTS			
ILL 251	Т	.1 MI S OF RICHARD MOYLE SR HWY IN OGLESBY O 0.5 MI S OF ILL 71 liles = 2.16	DESIGNED OVERLAY	\$2,000,000	LASALLE	3 2025-2029
Roadway Info			REHABILITATION - PAVEMENTS			
Miles AAD 1.15 4,05		t <u>NHS</u> Y				
1.01 2,72		N				

Route / Street	Location	Improvements	Est. Cost	County	MY	'P Years
		TAMP Category			Pas	t Current
	US 34 W OF RR TO US 34 0.2 MI E OF RAVE ROAD Miles = 2.35	DESIGNED OVERLAY NEW SHOULDERS ADA IMPROVEMENTS	\$2,600,000	LASALLE	1	2024
Roadway Information		REHABILITATION - PAVEMENTS	]			
Miles AADT Truck F 2.35 871 4.5						
	MOREY RD: NETTLE CREEK RD TO SENECA RD; SENECA RD: MOREY RD TO 0.1 MI S OF MOREY RD	STANDARD OVERLAY NEW SHOULDERS	\$500,000	GRUNDY	1	2024
		MAINTENANCE - PAVEMENTS				
	CH 4 IN CLIFTON TO ILL 116 IN ASHKUM Miles = 3.20	DESIGNED OVERLAY ADA IMPROVEMENTS	\$1,700,000	IROQUOIS	2	2025-2029
	ct NHS	REHABILITATION - PAVEMENTS				
3.20 1,600 3.6	i N					
OLD ROUTE 66	WOLF CREEK 0.3 MI SW OF E 2200N RD	BRIDGE REPLACEMENT	\$800,000	LIVINGSTON	1	2025-2029
		RECONSTRUCTION - BRIDGES	]	Structure Information Str Number AADT		Pct NHS
				0530011 2,850	7	N
	N 29TH RD TO 0.8 MI E AT US 6 Miles = 0.84	STANDARD OVERLAY	\$250,000	LASALLE	1	2025-2029
Roadway Information Miles AADT Truck F 0.84 50 0.0		REHABILITATION - PAVEMENTS	]			

Miles = 9.95         Roadway Information         Miles       AADT       Truck Pct       NHS         6.78       1,519       6.7       N         3.17       1,246       5.8       N	N ODELL TO GRUNDY CO LINE  OVERS LANE RD IN PRINCETON TO 0.3	TAMP Category  DESIGNED OVERLAY  REHABILITATION - PAVEMENTS  DESIGNED OVERLAY  REHABILITATION - PAVEMENTS	\$6,600,000 \$3,900,000	LIVINGSTON	<b>Pas</b> 5	2025-2029 2024
Roadway Information   Miles   AADT   Truck Pct   NHS	OVERS LANE RD IN PRINCETON TO 0.3	REHABILITATION - PAVEMENTS  DESIGNED OVERLAY				
Miles         AADT         Truck Pct         NHS           6.78         1,519         6.7         N           3.17         1,246         5.8         N   TISKILWA SPUR  0.7 MI N OF LOW MI S OF 1075 Miles = 5.02  Roadway Information Miles  AADT Truck Pct NHS 0.17 1,700 4.4 N		DESIGNED OVERLAY	\$3,900,000	BUREAU	3	2024
6.78 1,519 6.7 N 3.17 1,246 5.8 N  TISKILWA SPUR 0.7 MI N OF LO MI S OF 10751 Miles = 5.02  Roadway Information Miles AADT Truck Pct NHS 0.17 1,700 4.4 N			\$3,900,000	BUREAU	3	2024
TISKILWA SPUR 0.7 MI N OF LO MI S OF 10751 Miles = 5.02    Roadway Information   Miles   AADT   Truck Pct   NHS   0.17   1,700   4.4   N			\$3,900,000	BUREAU	3	2024
MI S OF 10751 Miles = 5.02  Roadway Information Miles AADT Truck Pct NHS 0.17 1,700 4.4 N			\$3,900,000	BUREAU	3	2024
Miles         AADT         Truck Pct         NHS           0.17         1,700         4.4         N		REHABILITATION - PAVEMENTS				
0.17 1,700 4.4 N						
US 6 FR 0.1 MI W OF 1 Miles = 2.08	1600 E RD TO 1800 E ST	STANDARD OVERLAY	\$284,000	BUREAU	1	2025-2029
Roadway Information		REHABILITATION - PAVEMENTS				
Miles AADT Truck Pct NHS						
2.08 0.0 N						
VARIOUS DISTRICTWID (APS)	DE ACCESSIBLE PEDESTRIAN SIGNALS	PEDESTRIAN SIGNALS	\$1,000,000	DISTRICT-WIDE	2	2025-2029
		MISCELLANEOUS IMPROVEMENTS				
VARIOUS PAVEMENT PI	PRESERVATION	SMART OVERLAY MICROSURFACING 1 PASS MICROSURFACING 2 PASS LONGITUDINAL JOINT REPAIR CRACK & JOINT SEALING	\$33,575,000	DISTRICT-WIDE	4	2025-2029
		PRESERVATION - PAVEMENTS				

Route / Street	Location	Improvements	Est. Cost	County	MY	P Years
		TAMP Category		•	Pas	t Current
VARIOUS	BRIDGE DECK SEALING	BRIDGE DECK SEALING	\$500,000	DISTRICT-WIDE	6	2024
		PRESERVATION - BRIDGES				
VARIOUS	BRIDGE DECK SEALING	BRIDGE DECK SEALING	\$2,500,000	DISTRICT-WIDE	5	2025-2029
		PRESERVATION - BRIDGES				
VARIOUS	HIGHWAY SAFETY IMPROVEMENT PROGRAM PROJECTS	SAFETY IMPROVEMENTS	\$5,256,000	DISTRICT-WIDE	6	2024
		SAFETY				
VARIOUS	HIGHWAY SAFETY IMPROVEMENT PROGRAM PROJECTS	SAFETY IMPROVEMENTS	\$28,469,000	DISTRICT-WIDE	5	2025-2029
		SAFETY				
VARIOUS	ON-CALL ENGINEERING	PRELIMINARY ENGINEERING	\$7,000,000	DISTRICT-WIDE	1	2024
		MISCELLANEOUS IMPROVEMENTS				
VARIOUS	ON-CALL ENGINEERING SURVEYS FOR LAND ACQUISITION	P.E. SURVEYS (ROW)	\$800,000	DISTRICT-WIDE	1	2024
		MISCELLANEOUS IMPROVEMENTS				

Route / Street	Location	Improvements	Est. Cost	County	MYF	<b>Years</b>
		TAMP Category			Past	Current
VARIOUS	LOCAL ROADS CONSULTANT	P.E. PROJECT MANAGERS	\$750,000	DISTRICT-WIDE	2	2024
		MISCELLANEOUS IMPROVEMENTS				
VARIOUS	LAND ACQUISITION CONSULTANT	P.E. PROJECT MANAGERS	\$1,000,000	DISTRICT-WIDE	1	2024
		MISCELLANEOUS IMPROVEMENTS				
VARIOUS	OPERATIONS CONSULTANT	P.E. PROJECT MANAGERS	\$500,000	DISTRICT-WIDE	2	2024
		MISCELLANEOUS IMPROVEMENTS				
VARIOUS	ON-CALL ENGINEERING	P.E. SOILS (PHASE I)	\$750,000	DISTRICT-WIDE	2	2024
		MISCELLANEOUS IMPROVEMENTS				
VARIOUS	ON-CALL ENGINEERING	CONSTRUCTION ENGINEERING	\$5,000,000	DISTRICT-WIDE	5	2024
		MISCELLANEOUS IMPROVEMENTS				

Route / Street	Location	Improvements	Est. Cost	County	MYP	Years
	•	TAMP Category			Past	Current
VARIOUS	ON-CALL ENGINEERING	CONSTRUCTION ENGINEERING	\$4,000,000	DISTRICT-WIDE	5 2	025-2029
		MISCELLANEOUS IMPROVEMENTS				
VARIOUS	DISTRICTWIDE	CONSTRUCTION ENGINEERING	\$800,000		2 2	025-2029
	BRIDGE BUNDLING PROJECT	MISCELLANEOUS IMPROVEMENTS				
VARIOUS	DISTRICT MISCELLANEOUS	MISCELLANEOUS PROJECTS	\$500,000	DISTRICT-WIDE	1	2024
		MISCELLANEOUS IMPROVEMENTS				
VARIOUS	MISCELLANEOUS RR CROSSING IMPROVEMENTS	RR CROSSING IMPROVEMENT	\$300,000	DISTRICT-WIDE	1	2024
		MISCELLANEOUS IMPROVEMENTS				
WATER ST / N 4550TH RD	INDIAN CREEK 0.4 MI N OF US 34 IN EARLVILLE	BRIDGE REPLACEMENT	\$1,300,000	LASALLE	5 2	025-2029
		RECONSTRUCTION - BRIDGES		Structure Information Str Number AADT 0500254 275	Truck Pc 10	t NHS N

#### **DISTRICT 3**

FY 2024-2027

**PROPOSED LOCAL PROJECTS** 

Route / Street	Location	Improvements	Est. Cost	County	MYI	P Years
	•	TAMP Category			Past	Current
2500 E RD	AT TRIB MASTERS CREEK 4 MI W OF LA MOILLE	BRIDGE REPLACEMENT	\$350,000	BUREAU	2	2024
		RECONSTRUCTION - BRIDGES				
2500 E RD	AT TRIB MASTERS CREEK 4 MI W OF LA MOILLE	CONSTRUCTION ENGINEERING	\$14,000	BUREAU	2	2024
		RECONSTRUCTION - BRIDGES				
2500 N RD	AT MASTERS CREEK 3 MI SE OF OHIO	BRIDGE REPLACEMENT	\$350,000	BUREAU	4	2024
		RECONSTRUCTION - BRIDGES				
2500 N RD	AT MASTERS CREEK 3 MI SE OF OHIO	CONSTRUCTION ENGINEERING	\$14,000	BUREAU	4	2024
		RECONSTRUCTION - BRIDGES				
500 E RD	AT MOLE CREEK 4 MI SE OF LONG POINT	BRIDGE REPLACEMENT	\$450,000	LIVINGSTON	7	2024
		RECONSTRUCTION - BRIDGES				
600 AVE N	AT SILVER CREEK 7 MI S OF BUDA	BRIDGE REPLACEMENT	\$350,000	BUREAU	8	2025-2029
		RECONSTRUCTION - BRIDGES				

Route / Street	Location	Improvements	Est. Cost	County	MYP Years
		TAMP Category			Past Current
600 AVE N	AT SILVER CREEK 7 MI S OF BUDA	CONSTRUCTION ENGINEERING	\$14,000	BUREAU	8 2025-2029
		RECONSTRUCTION - BRIDGES			
ANDERLAND RD	AT N BRANCH KISHWAUKEE RIVER 1.8 MI N OF PERRY RD	BRIDGE REPLACEMENT	\$450,000	DEKALB	3 2025-2029
		RECONSTRUCTION - BRIDGES			
ANDERLAND RD	AT N BRANCH KISHWAUKEE RIVER 1.8 MI N OF PERRY RD	CONSTRUCTION ENGINEERING	\$18,000	DEKALB	3 2025-2029
		RECONSTRUCTION - BRIDGES			
BARBER GREENE RD	PEACE RD TO SOMONAUK RD Miles = 1.14	STANDARD OVERLAY	\$481,000	DEKALB	2 2025-2029
		REHABILITATION - PAVEMENTS			
BARBER GREENE RD	PEACE RD TO SOMONAUK RD	CONSTRUCTION ENGINEERING	\$19,000	DEKALB	2 2025-2029
		REHABILITATION - PAVEMENTS			
CALHOUN ST	AT I&M CANAL S OF RIVER RD IN MORRIS	BRIDGE REPLACEMENT	\$1,430,000	GRUNDY	2 2024
		RECONSTRUCTION - BRIDGES			

Route / Street	Location	Improvements	Est. Cost	County	MY	P Years
	•	TAMP Category		•	Pas	t Current
CH 1 2600 N RD	W OF I-55 OVERPASS TO OLD ROUTE 66 Miles = 0.70	STANDARD OVERLAY	\$394,000	LIVINGSTON	2	2024
		REHABILITATION - PAVEMENTS				
CH 2 LODA LAKE RD 800 N RD	ILL 115 TO IROQUOIS CO LINE / 1800 E RD Miles = 3.00	STANDARD OVERLAY	\$800,000	FORD	2	2025-2029
		REHABILITATION - PAVEMENTS				
CH 3 CAMPUS RD	AT BROUGHTON CREEK 1 MI N OF CAMPUS	BRIDGE REPLACEMENT	\$1,250,000	LIVINGSTON	4	2024
		RECONSTRUCTION - BRIDGES				
CH 3 4000 E RD	CH 37 TO IROQUOIS CO LINE Miles = 1.00	STANDARD OVERLAY	\$349,000	KANKAKEE	4	2024
		REHABILITATION - PAVEMENTS				
CH 4 N 30TH RD / MORRIS BLKTP	ILL 71 TO GRUNDY CO LINE Miles = 10.08	SAFETY IMPROVEMENTS STANDARD OVERLAY	\$3,000,000	LASALLE	1	2025-2029
		SAFETY				
CH 4 3RD AVE	CH 24 TO EVERGREEN ST Miles = 4.80	DESIGNED OVERLAY	\$1,700,000	IROQUOIS	3	2025-2029
		REHABILITATION - PAVEMENTS				

Route / Street	Location	Improvements	Est. Cost	County	MY	P Years
	•	TAMP Category		•	Pas	t Current
CH 6 FAIRBURY RD	2000 N RD TO CH 8 Miles = 8.48	STANDARD OVERLAY	\$2,500,000	LIVINGSTON	4	2024
		REHABILITATION - PAVEMENTS				
CH 7 PERRY RD	LEE CO LINE TO S 1ST ST Miles = 7.67	DESIGNED OVERLAY	\$2,200,000	DEKALB	3	2025-2029
		REHABILITATION - PAVEMENTS				
CH 7 PERRY RD	LEE CO LINE TO S 1ST ST	CONSTRUCTION ENGINEERING	\$88,000	DEKALB	3	2025-2029
		REHABILITATION - PAVEMENTS				
CH 8 WYANET-WALNUT RD WYANET RD	CH 8 / WYANET-WALNUT RD: LEE CO LINE TO ILL 92; CH 8 / WYANET RD: ECL OF WALNUT TO CH 22 / 2600 N AVE Miles = 3.50	STANDARD OVERLAY	\$1,000,000	BUREAU	4	2024
		REHABILITATION - PAVEMENTS				
CH 8 GALLAHUE RD E2800N RD	AT UNNAMED STREAM 0.1 MI E OF N 1200 E RD	BRIDGE REPLACEMENT	\$900,000	FORD	1	2025-2029
		RECONSTRUCTION - BRIDGES				
CH 9 MANTENO-DESELM RD	0.1 MI W OF US 45/52 TO 0.1 MI E OF SPRUCE ST Miles = 1.23	RECONSTRUCTION TRAF SIGNAL INSTALLATION	\$5,500,000	KANKAKEE	2	2024
		RECONSTRUCTION - PAVEMENTS				

Route / Street	Location	Improvements	Est. Cost	County	MYF	<b>Years</b>
		TAMP Category			Past	Current
CH 9 KEMPTON RD	1200 E RD / CO LINE RD TO ILL 115 Miles = 1.98	STANDARD OVERLAY	\$600,000	FORD	7	2024
		REHABILITATION - PAVEMENTS				
CH 11 RIDGE RD	BLACK RD TO HOLT RD Miles = 4.52	RECONSTRUCTION	\$20,500,000	KENDALL	1 :	2025-2029
		RECONSTRUCTION - PAVEMENTS				
CH 11 N 1500 E RD OLD AIRPORT RD	0.4 MI S OF LINCOLN ST IN PONTIAC TO E 1500 N RD Miles = 1.51	RECONSTRUCTION	\$1,750,000	LIVINGSTON	1 :	2025-2029
		RECONSTRUCTION - PAVEMENTS				
CH 12 2200 N AVE	AT BIG BUREAU CREEK 6 M NE OF PRINCETON	BRIDGE REPLACEMENT	\$4,200,000	BUREAU	2	2025-2029
		RECONSTRUCTION - BRIDGES				
CH 12 2200N RD	AT E BUREAU CREEK 2 MI W OF ARLINGTON	BRIDGE REPLACEMENT	\$350,000	BUREAU	1	2024
		RECONSTRUCTION - BRIDGES				
CH 12 2200N RD	AT E BUREAU CREEK 2 MI W OF ARLINGTON	CONSTRUCTION ENGINEERING	\$14,000	BUREAU	1	2024
		RECONSTRUCTION - BRIDGES				

Route / Street	Location	Improvements	Est. Cost	County	MYP	Years
	•	TAMP Category		•		Current
CH 16 KANGLEY RD	LASALLE CO LINE TO ILL 17 Miles = 3.14	STANDARD OVERLAY	\$850,000	LIVINGSTON	2 20	025-2029
		REHABILITATION - PAVEMENTS				
CH 16 N 300 E RD	AT PRAIRIE CREEK 1.5 MI S OF ILL 17	BRIDGE SUPERSTRUCTURE REPLACE	\$600,000	LIVINGSTON	3	2024
		REHABILITATION - BRIDGES				
CH 17 N 8000E RD	AT EXLINE SLOUGH 5.9 MI NE OF MANTENO	BRIDGE REPLACEMENT	\$500,000	KANKAKEE	1	2024
		RECONSTRUCTION - BRIDGES				
CH 23 BOTTOM RD	CH 24 TO ILL 29 Miles = 7.72	DESIGNED OVERLAY	\$2,000,000	BUREAU	1 20	025-2029
		REHABILITATION - PAVEMENTS				
CH 24 BUDA RD	US 34 TO CH 8 Miles = 9.21	DESIGNED OVERLAY	\$2,300,000	BUREAU	1 20	025-2029
		REHABILITATION - PAVEMENTS				
CH 28 1050 E RD	AT IDA CREEK 1.1 MI S OF ILL 23	BRIDGE REPLACEMENT	\$750,000	LIVINGSTON	3 20	025-2029
		RECONSTRUCTION - BRIDGES				

Route / Street	Location	Improvements	Est. Cost	County	MYP Years
		TAMP Category		-	Past Curren
CH 31 2230 E RD	AT IROQUOIS RIVER 1 MI N OF WATSEKA	BRIDGE REPLACEMENT	\$4,000,000	IROQUOIS	5 2025-202
		RECONSTRUCTION - BRIDGES			
CH 41 E 1351 RD	DEKALB CO LINE TO BROWN ST Miles = 2.84	STANDARD OVERLAY	\$494,000	LASALLE	5 <b>2024</b>
		REHABILITATION - PAVEMENTS			
CH 41 ESSEX RD	WILL CO LINE TO SOUTH ST Miles = 1.88	STANDARD OVERLAY	\$654,000	KANKAKEE	5 2025-202
		REHABILITATION - PAVEMENTS			
CH 41C GRAND RIDGE RD	AT HOG RUN 0.1 MI E OF LASALLE RD, AT BILLS RUN 0.6 MI E OF KINSMAN RD, AT WAUPECAN CREEK 0.6 MI E OF BUFFALO RD	BRIDGE REPLACEMENT	\$1,900,000	GRUNDY	5 2024
		RECONSTRUCTION - BRIDGES			
CH 47 1200 N RD	FORD CO LINE TO ILL 54 Miles = 0.81	STANDARD OVERLAY	\$540,000	IROQUOIS	5 <b>2024</b>
		REHABILITATION - PAVEMENTS			
CH 51 N 2753RD RD	N 2871ST RD TO WALBRIDGE CREEK BRIDGE Miles = 4.17	STANDARD OVERLAY	\$2,100,000	LASALLE	4 2025-202
		REHABILITATION - PAVEMENTS			

Route / Street	Location	Improvements	Est. Cost	County	MYP Years
	•	TAMP Category			Past Current
CHERRY VALLEY RD STONE QUARRY RD	CHERRY VALLEY RD: BOONE CO LINE TO GENOA RD; STONE QUARRY RD: BOONE CO LINE TO CHERRY VALLEY RD Miles = 7.65	DESIGNED OVERLAY	\$3,190,000	DEKALB	1 2025-2029
		REHABILITATION - PAVEMENTS			
CHERRY VALLEY RD STONE QUARRY RD	CHERRY VALLEY RD: BOONE CO LINE TO GENOA RD; STONE QUARRY RD: BOONE CO LINE TO CHERRY VALLEY RD	CONSTRUCTION ENGINEERING	\$128,000	DEKALB	1 2025-2029
		REHABILITATION - PAVEMENTS	]		
CHICAGO RD ROLLO RD W SUYDAM RD	CHICAGO RD: LEE CO LINE TO SHABBONA RD; ROLLO RD: CHICAGO RD TO W SUYDAM RD; W SUYDAM RD: ROLLO RD TO LASALLE CO LINE Miles = 7.94	DESIGNED OVERLAY	\$1,615,000	DEKALB	2 <b>2024</b>
		REHABILITATION - PAVEMENTS	]		
CHICAGO RD ROLLO RD W SUYDAM RD	CHICAGO RD: LEE CO LINE TO SHABBONA RD; ROLLO RD: CHICAGO RD TO W SUYDAM RD; W SUYDAM RD: ROLLO RD TO LASALLE CO LINE	CONSTRUCTION ENGINEERING	\$92,000	DEKALB	2 <b>2024</b>
		REHABILITATION - PAVEMENTS	]		
			1		
CLARENCE RD 2600 E RD	600 N RD TO ILL 9 Miles = 2.01	STANDARD OVERLAY	\$400,000	FORD	5 2025-2029
		REHABILITATION - PAVEMENTS	]		
			4		

Route / Street	Location	Improvements	Est. Cost	County	MYP Years
		TAMP Category			Past Curren
CLARENCE RD 2600 E RD	AT SUGAR CREEK 1.6 MI S OF ILL 9	BRIDGE REPLACEMENT	\$400,000	FORD	2 2025-202
		RECONSTRUCTION - BRIDGES			
CLEVELAND ST	ILL 89 TO BNSF RR Miles = 0.86	CHIP SEAL-A1	\$203,000	BUREAU	2 2025-202
		PRESERVATION - PAVEMENTS			
CLEVELAND ST	ILL 89 TO BNSF RR	CONSTRUCTION ENGINEERING	\$13,000	BUREAU	2 2025-202
		PRESERVATION - PAVEMENTS			
E 980 NORTH RD	ILL 49 TO MILFORD WCL Miles = 9.52	STANDARD OVERLAY	\$3,600,000	IROQUOIS	3 2025-202
		REHABILITATION - PAVEMENTS			
GARDNER RD	AT W FORK MAZON RIVER 0.1 M E OF DWIGHT RD	BRIDGE REPLACEMENT	\$925,000	GRUNDY	4 2025-202
		RECONSTRUCTION - BRIDGES			
GLIDDEN RD	ILL 72 TO ILL 64 Miles = 6.53	DESIGNED OVERLAY	\$2,600,000	DEKALB	4 2024
		REHABILITATION - PAVEMENTS			

Route / Street	Location	Improvements	Est. Cost	County	MYP Years
	·	TAMP Category		•	Past Current
GLIDDEN RD	ILL 72 TO ILL 64	CONSTRUCTION ENGINEERING	\$100,000	DEKALB	4 2024
		REHABILITATION - PAVEMENTS			
GLIDDEN RD	ILL 64 TO BETHANY RD Miles = 2.58	DESIGNED OVERLAY	\$1,812,000	DEKALB	2 2025-2029
		REHABILITATION - PAVEMENTS			
GLIDDEN RD	ILL 64 TO BETHANY RD	CONSTRUCTION ENGINEERING	\$70,000	DEKALB	2 2025-2029
		REHABILITATION - PAVEMENTS			
HOWISON RD	AT LITTLE ROCK CREEK 2.6 MI N OF US 30	BRIDGE REPLACEMENT	\$700,000	DEKALB	1 2025-2029
		RECONSTRUCTION - BRIDGES			
HOWISON RD	AT LITTLE ROCK CREEK 2.6 MI N OF US 30	CONSTRUCTION ENGINEERING	\$28,000	DEKALB	1 2025-2029
		RECONSTRUCTION - BRIDGES			
KELLY ST	AT PRAIRIE CREEK N OF BLUFF ST	BRIDGE REPLACEMENT	\$1,000,000	LASALLE	3 2025-2029
		RECONSTRUCTION - BRIDGES			

Route / Street	Location	Improvements	Est. Cost	County	MYP Years
		TAMP Category			Past Current
LAFAYETTE ST ERICKSON ST	LAFAYETTE ST: BOYCE MEMORIAL DR TO LASALLE ST (ILL 23); ERICKSON ST: STATE ST TO ILL 23 Miles = 1.31	RECONSTRUCTION	\$2,250,000	LASALLE	1 2025-2029
		RECONSTRUCTION - PAVEMENTS			
LUCINDA AVE	ANNIE GLIDDEN RD TO S BRANCH KISHWAUKEE RIVER Miles = 0.66	INTERSECTION RECONSTN DESIGNED OVERLAY	\$1,850,000	DEKALB	1 2024
		RECONSTRUCTION - PAVEMENTS			
LUCINDA AVE	ANNIE GLIDDEN RD TO S BRANCH KISHWAUKEE RIVER	CONSTRUCTION ENGINEERING	\$74,000	DEKALB	1 2024
		RECONSTRUCTION - PAVEMENTS			
MINKLER RD	AT MORGAN CREEK 1.7 MI S OF ILL 71 IN OSWEGO	BRIDGE REPLACEMENT	\$1,500,000	KENDALL	2 2025-2029
		RECONSTRUCTION - BRIDGES			
N 600 E RD	AT PRAIRIE CREEK 0.8 MI S OF ILL 17	BRIDGE REPLACEMENT	\$600,000	LIVINGSTON	1 2025-2029
		RECONSTRUCTION - BRIDGES			
PARK ST BILGER ST	PARK ST: AT PRAIRIE CREEK 0.1 MI S OF E 1ST ST; BILGER ST: AT PRAIRIE CREEK 0.2 MI S OF E 1ST ST	BRIDGE REPLACEMENT	\$1,260,000	LASALLE	1 2025-2029
		RECONSTRUCTION - BRIDGES			

Route / Street	Location	Improvements	Est. Cost	County	MY	P Years
	•	TAMP Category		•	Pas	t Current
PEARL ST	AT S BRANCH KISHWAUKEE RIVER 0.3 MI N OF ILL 72 IN KIRKLAND	BRIDGE REPLACEMENT	\$3,122,000	DEKALB	9	2024
	ILLINOIS SPECIAL BRIDGE PROGRAM LOCAL PROJECT; CC	ONTINGENT UPON LOCAL AGENCY PROVIDING M	ATCHING FUNDS.			
		RECONSTRUCTION - BRIDGES				
PEARL ST	AT S BRANCH KISHWAUKEE RIVER 0.3 MI N OF ILL 72 IN KIRKLAND	CONSTRUCTION ENGINEERING	\$124,000	DEKALB	9	2024
	ILLINOIS SPECIAL BRIDGE PROGRAM LOCAL PROJECT; CC	ONTINGENT UPON LOCAL AGENCY PROVIDING M	ATCHING FUNDS.			
		RECONSTRUCTION - BRIDGES				
PLANK RD	AT LINDGREN RD	INTERSECTION RECONSTN	\$1,430,000	DEKALB	1	2025-2029
		MISCELLANEOUS IMPROVEMENTS				
PLANK RD	AT LINDGREN RD	CONSTRUCTION ENGINEERING	\$55,000	DEKALB	1	2025-2029
		MISCELLANEOUS IMPROVEMENTS				
PLANK RD	0.2 MI S OF ED URBAN DR TO 0.1 MI N OF MIDTOWN RD Miles = 0.69	RECONSTRUCTION	\$2,420,000	LASALLE	2	2024
		RECONSTRUCTION - PAVEMENTS				

Route / Street	Location	Improvements	Est. Cost	County	MYP Years
		TAMP Category			Past Current
PRATT RD	AT SOMONAUK CREEK E OF SOMONAUK RD IN SANDWICH	BRIDGE REPLACEMENT	\$1,110,000	DEKALB	3 2025-2029
	ILLINOIS SPECIAL BRIDGE PROGRAM LOCAL PROJECT; CO	ONTINGENT UPON LOCAL AGENCY PROVIDING M	IATCHING FUNDS.		
		RECONSTRUCTION - BRIDGES			
PRATT RD	AT SOMONAUK CREEK E OF SOMONAUK RD IN SANDWICH	CONSTRUCTION ENGINEERING	\$55,000	DEKALB	3 2025-2029
	ILLINOIS SPECIAL BRIDGE PROGRAM LOCAL PROJECT; CO	ONTINGENT UPON LOCAL AGENCY PROVIDING M	IATCHING FUNDS.		
		RECONSTRUCTION - BRIDGES			
PRITCHARD RD	AT W BRANCH BIG ROCK CREEK 0.8 MI NE OF HINCKLEY	BRIDGE REPLACEMENT	\$1,250,000	DEKALB	4 2024
		RECONSTRUCTION - BRIDGES			
PRITCHARD RD	AT W BRANCH BIG ROCK CREEK 0.8 MI NE OF HINCKLEY	CONSTRUCTION ENGINEERING	\$50,000	DEKALB	4 2024
		RECONSTRUCTION - BRIDGES			
RICHARD HALLETT RD E 709TH RD	US 6 TO SCL OF LASALLE Miles = 0.51	DESIGNED OVERLAY	\$330,000	LASALLE	1 2025-2029
		REHABILITATION - PAVEMENTS			

Route / Street	Location	Improvements	Est. Cost	County	MYP Years
		TAMP Category			Past Current
RIVER RD	AT DRAINAGE DITCH W OF ILL 170	BRIDGE REPLACEMENT	\$678,000	LASALLE	1 2025-2029
	ILLINOIS SPECIAL BRIDGE PROGRAM LOCAL PROJECT; CO	ONTINGENT UPON LOCAL AGENCY PROVIDING M	ATCHING FUNDS.		
		RECONSTRUCTION - BRIDGES			
RIVER RD	AT DRAINAGE DITCH W OF ILL 170	CONSTRUCTION ENGINEERING	\$54,000	LASALLE	1 2025-2029
	ILLINOIS SPECIAL BRIDGE PROGRAM LOCAL PROJECT; CO	ONTINGENT UPON LOCAL AGENCY PROVIDING M	ATCHING FUNDS.		
		RECONSTRUCTION - BRIDGES			
S MAIN ST	AT PERU ST IN PRINCETON	P.E. (PHASE I) P.E. (PHASE II)	\$60,000	BUREAU	1 <b>2024</b>
		SAFETY			
S MAIN ST	AT PERU ST IN PRINCETON	INTERSECTION IMPROVEMENT	\$843,000	BUREAU	1 2024
		SAFETY			
			***		
S MAIN ST	AT PERU ST IN PRINCETON	CONSTRUCTION ENGINEERING	\$30,000	BUREAU	1 <b>2024</b>
		SAFETY			
					_

Route / Street	Location	Improvements	Est. Cost	County	MYP Years
		TAMP Category			Past Current
SOMONAUK ST	HIGH ST TO CONLIN AVE IN SYCAMORE Miles = 1.14	DESIGNED OVERLAY	\$810,000	DEKALB	4 2024
		REHABILITATION - PAVEMENTS			
SOMONAUK ST	HIGH ST TO CONLIN AVE IN SYCAMORE	CONSTRUCTION ENGINEERING	\$33,000	DEKALB	4 2024
		REHABILITATION - PAVEMENTS			
TABLER RD	AT I & M CANAL	BRIDGE REPLACEMENT	\$995,000	GRUNDY	1 2025-2029
	ILLINOIS SPECIAL BRIDGE PROGRAM LOCAL PROJECT	T; CONTINGENT UPON LOCAL AGENCY PROVIDING M	NATCHING FUNDS.		
		RECONSTRUCTION - BRIDGES			
TABLER RD	AT I & M CANAL	CONSTRUCTION ENGINEERING	\$80,000	GRUNDY	1 2025-2029
	ILLINOIS SPECIAL BRIDGE PROGRAM LOCAL PROJECT	T; CONTINGENT UPON LOCAL AGENCY PROVIDING M	NATCHING FUNDS.		
		RECONSTRUCTION - BRIDGES	]		
THAWVILLE RD 1900 N RD	AT UNNAMED STREAM E OF ILL 115	BRIDGE REPLACEMENT	\$400,000	FORD	2 2024
		RECONSTRUCTION - BRIDGES			

Route / Street	Location	Improvements	Est. Cost	County	MYP Years
	•	TAMP Category		•	Past Current
TR 18C 400 E RD	AT SCATTERING POINT 1 MI S OF FLANAGAN	BRIDGE REPLACEMENT	\$475,000	LIVINGSTON	5 <b>2024</b>
		RECONSTRUCTION - BRIDGES			
TR 24A N 500E RD	AT SCATTERING POINT CREEK N OF ILL 116	BRIDGE REPLACEMENT	\$400,000	LIVINGSTON	1 2025-2029
		RECONSTRUCTION - BRIDGES			
TR 47 E 2700 N RD	W FORK MAZON RIVER 1 MI N OF ODELL	BRIDGE REPLACEMENT	\$400,000	LIVINGSTON	1 2025-2029
		RECONSTRUCTION - BRIDGES			
TR 71 ALDRICH RD	AT S BRANCH KISHWAUKEE RIVER 0.1 MI E OF PLEASANT HILL RD	BRIDGE REPLACEMENT	\$2,500,000	DEKALB	2 2025-2029
		RECONSTRUCTION - BRIDGES			
TR 71 ALDRICH RD	AT S BRANCH KISHWAUKEE RIVER 0.1 MI E OF PLEASANT HILL RD	CONSTRUCTION ENGINEERING	\$100,000	DEKALB	2 2025-2029
		RECONSTRUCTION - BRIDGES			
TR 284 2250 E RD OLD ROUTE 1	AT BRANCH SUGAR CREEK 1 MI N OF CH 10	BRIDGE REPLACEMENT	\$800,000	IROQUOIS	2 2025-2029
		RECONSTRUCTION - BRIDGES			

Route / Street	Location	Improvements	Est. Cost	County	MYP Years
	•	TAMP Category		•	Past Current
TR 329 950 N RD	SPOON RIVER E FORK 1 MI SE OF NEPONSET	BRIDGE REPLACEMENT	\$350,000	BUREAU	7 2025-2029
		RECONSTRUCTION - BRIDGES			
TR 329 950 N RD	SPOON RIVER E FORK 1 MI SE OF NEPONSET	CONSTRUCTION ENGINEERING	\$14,000	BUREAU	7 2025-2029
		RECONSTRUCTION - BRIDGES			
TR 168 N 1500 E RD	AT WHISKEY CREEK 1.1 MI S OF CH 10	BRIDGE REPLACEMENT	\$1,410,000	IROQUOIS	2 2025-2029
		RECONSTRUCTION - BRIDGES			
VARIOUS	VARIOUS LOCATIONS IN SYCAMORE	TRAF SIGNAL MODERNIZATION	\$315,000	DEKALB	2 2025-2029
		MISCELLANEOUS IMPROVEMENTS			
VARIOUS	VARIOUS LOCATIONS IN CORTLAND	BIKEWAY	\$288,000	DEKALB	1 2025-2029
		MISCELLANEOUS IMPROVEMENTS			
VARIOUS	VARIOUS LOCATIONS IN CORTLAND	CONSTRUCTION ENGINEERING	\$10,000	DEKALB	1 2025-2029
		MISCELLANEOUS IMPROVEMENTS			

Route / Street	Location	Improvements	Est. Cost	County	M	YP Years
		TAMP Category			Pa	st Current
VARIOUS	VARIOUS LOCATIONS IN LIVINGSTON CO Miles = 4.86	STANDARD OVERLAY	\$1,250,000	LIVINGSTON	3	2025-2029
		REHABILITATION - PAVEMENTS				
W HILL ST SYCAMORE ST	W HILL ST: EMMETT ST TO SYCAMORE ST; SYCAMORE ST: CN RR TO WALNUT ST; IN GENOA Miles = 0.30	DESIGNED OVERLAY	\$181,000	DEKALB	2	2024
		REHABILITATION - PAVEMENTS				
WALNUT ST	OVER IC RR 0.9 MI E OF ILL 71 IN OGLESBY	BRIDGE REPLACEMENT	\$600,000	LASALLE	3	2025-2029
		RECONSTRUCTION - BRIDGES				

# **DISTRICT OVERVIEW** FY 2024-2029



# **DISTRICT 4**

H 1,640 MILES OF HIGHWAYS



706 BRIDGES



**8.6 MILLION**MILES OF TRAVEL

DAILY



\$1.9 BILLION

FOR IMPROVEMENTS DURING FY 2024-2029

# MAJOR DISTRICT HIGHWAY PROJECTS BY COUNTY

#### FULTON, KNOX & MCDONOUGH

 Illinois 41: \$29.3 million for resurfacing on 11.7 miles and utility adjustments from Illinois 116 to Illinois 9.

#### **FULTON & PEORIA**

 U.S. 24/Illinois 9: \$135.1 million to expand to four lanes on 8.6 miles and bridge replacements from Banner to Kingston Mines.

#### **HENDERSON**

• U.S. 34: \$169.7 million for new construction of 8.7 miles from west of Carman Road to Township Road 111.

#### **MARSHALL**

**PEORIA** 

 Illinois 18: \$128 million for a bridge replacement over the Illinois River at Henry.

• Illinois 29: \$64 million for reconstruction of 2.9 miles and addition of a bi-directional left turn lane from Gardner Lane to the McClugage Bridge.

- **Cedar Street Extension:** \$71.4 million for interchange reconstruction and bridge replacement on Illinois 8/116 over the Tazewell & Peoria Railroad and Illinois 29 in East Peoria.
- Illinois 116: \$44.7 million for reconstruction of 3.1 miles from Washington Street to Griswold Street.
- Adams Street: \$56.5 million for bridge replacements, railroad flagger and other improvements over BNSF and UP Railroads at western city limits of Peoria.

#### TAZEWELL & PEORIA

• **U.S. 150:** \$78.3 million for a new bridge deck, bridge superstructure rehabilitation, bridge painting, bridge repair and railroad flagger over Illinois 29 and the Illinois River.

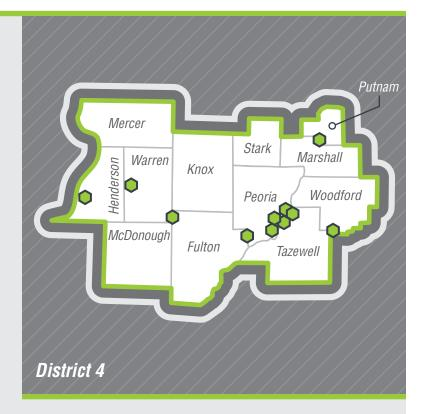
#### WARREN

• **U.S. 34:** \$63.7 million for additional lanes of 4.6 miles and utility adjustments from Township Road 190 east of Biggsville to 20th Street south of Kirkwood.

#### WOODFORD

• I-74: \$24.5 million for a bridge replacement over the Mackinaw River.





Route / Street	Location	Improvements	Est. Cost	County	MYP Years
	•	TAMP Category		•	Past Current
I 39 US 51	MCLEAN CO LINE TO N OF US 24	CRACK & JOINT SEALING	\$300,000	WOODFORD	1 2024
		PRESERVATION - PAVEMENTS			
I 39 US 51	AT TR 39, SANDY CREEK 2 MI S OF ILL 18 & N FORK SANDY CREEK 1.5 MI S OF ILL 18	BRIDGE DECK OVERLAY BRIDGE APPROACH ROADWAY	\$1,070,000	MARSHALL	2 2025-2029
		PRESERVATION - BRIDGES			
I 74 ILL 110	OVER ILL 17 W OF WOODHULL	BRIDGE REPLACEMENT	\$15,000,000	HENRY	7 2024
	ILLINOIS SPECIAL BRIDGE PROGRAM PROJECT.				
		RECONSTRUCTION - BRIDGES		Structure Information Str Number AADT	Truck Pct NHS
				0370019 7,500 0370020 7,500	31 Y 31 Y
I 74 ILL 110	AT ONTARIO RD (OVERHEAD) 5 MI S OF HENRY CO LINE	BRIDGE SUPERSTRUCTURE REPLACE	\$3,000,000	KNOX	2 2025-2029
		REHABILITATION - BRIDGES		Structure Information Str Number AADT 0480036 200	Truck Pct NHS 5 N
I 74 ILL 110	AT RIO RD (OVERHEAD) 3 MI S OF HENRY CO LINE	BRIDGE NEW DECK BRIDGE SUBSTRUCTURE REHAB	\$2,800,000	KNOX	2 2025-2029
		REHABILITATION - BRIDGES		Structure Information	Truck Pct NHS
				Str Number         AADT           0480037         200	26 N

Route / Street	Location	Improvements	Est. Cost	County	MYP Years
		TAMP Category			Past Current
I 74 ILL 110	AT HENDERSON RD (OVERHEAD) 2.5 MI W OF WATAGA	BRIDGE NEW DECK BRIDGE SUPERSTRUCTURE REHAB	\$2,800,000	KNOX	3 2025-2029
		REHABILITATION - BRIDGES		Structure Information Str Number AADT	Truck Pct NHS
				0480061 200	17 N
I 74	OVER BNSF RR 0.1 MI N OF MAIN ST IN GALESBURG	BRIDGE DECK OVERLAY BRIDGE JOINT REPLACE/REPAIR BRIDGE REPAIR	\$2,700,000	KNOX	7 <b>2024</b>
		PRESERVATION - BRIDGES			
I 74 (EASTBOUND)	E OF ILL 97 TO SPOON RIVER Miles = 7.85	STANDARD OVERLAY	\$13,000,000	KNOX	2 2025-2029
Roadway Information	1	REHABILITATION - PAVEMENTS			
Miles AADT Tru 7.85 15,100	uck Pct NHS 32.6 Y				
l 74	AT SPOON RIVER & OVER TR 238A 0.2 MI W OF SPOON RIVER REST AREA	BRIDGE SUPERSTRUCTURE REPLACE	\$10,500,000	KNOX	7 2025-2029
	ILLINOIS SPECIAL BRIDGE PROGRAM PROJECT.				
		REHABILITATION - BRIDGES		Structure Information	
				<u>Str Number AADT</u> 0480051 7,550	Truck Pct NHS 32 Y
				0480052 7,550	32 Y
I 74	AT SPOON RIVER & OVER TR 238A 0.2 MI W OF SPOON RIVER REST AREA	CONSTRUCTION ENGINEERING	\$700,000	KNOX	4 2025-2029
	ILLINOIS SPECIAL BRIDGE PROGRAM PROJECT.				
		REHABILITATION - BRIDGES			

Route / Street	Location	Improvements	Est. Cost	County	MYP Years
	•	TAMP Category		•	Past Current
I 74	AT CH 18 (OVERHEAD) 3 MI E OF SPOON RIVER	BRIDGE NEW DECK	\$2,300,000	KNOX	3 2025-2029
		REHABILITATION - BRIDGES		Structure Information Str Number AADT	Truck Pct NHS
				0480035 350	22 N
1 74	AT ILL 78 (OVERHEAD) 1 MI E OF KNOX CO LINE	BRIDGE NEW DECK	\$2,500,000	PEORIA	3 2025-2029
		REHABILITATION - BRIDGES		Structure Information	
			1	<u>Str Number AADT</u> 0720032 550	Truck Pct NHS 14 N
I 74	OVER N BRIMFIELD RD IN BRIMFIELD	BRIDGE REPLACEMENT	\$9,000,000	PEORIA	7 2024
		RECONSTRUCTION - BRIDGES		Structure Information Str Number AADT	Truck Pct NHS
				0720074 8,600	29 Y
				0720075 8,600	29 Y
I 74	AT KICKAPOO-EDWARDS RD INTCHG (OVERHEAD)	BRIDGE NEW DECK BRIDGE SUPERSTRUCTURE REHAB	\$5,500,000	PEORIA	2 2025-2029
		REHABILITATION - BRIDGES		Structure Information	
				<u>Str Number AADT</u> 0720057 6,150	Truck Pct NHS 9 N
I 74	AT FONDULAC DR (OVERHEAD) IN EAST PEORIA	BRIDGE SUPERSTRUCTURE REHAB BRIDGE PAINTING BRIDGE REPAIR	\$2,000,000	TAZEWELL	2 2025-2029
		REHABILITATION - BRIDGES		Structure Information	
				<u>Str Number AADT</u> 0900089 650	Truck Pct NHS 10 N

Route / Street	Location	Improvements	Est. Cost	County	MYP Years
		TAMP Category			Past Current
I 74 I 474	I-74: AT PLEASANT HILLS RD & MULLER RD; I-474: AT I-474 (WB) & I-74 (ALL OVERHEAD)	BRIDGE NEW DECK	\$14,000,000	TAZEWELL	1 2025-2029
		REHABILITATION - BRIDGES		Structure Information Str Number AADT	Truck Pct NHS
				0900116 1,750	4 N
				0900117 4,100	3 N
				0900118 500	14 Y
				0900119 500	14 Y
l 74	AT US 150 (OVERHEAD) E OF TAZEWELL CO LINE	BRIDGE NEW DECK BRIDGE SUPERSTRUCTURE REHAB	\$5,000,000	WOODFORD	2 2025-2029
		REHABILITATION - BRIDGES	1	Structure Information	
		TELLINGIE IN THORY BRIDGES		Str Number AADT	Truck Pct NHS
				1020009 2,050	12 N
I 74	AT MACKINAW RIVER 1.3 MI E OF ILL 117	BRIDGE REPLACEMENT	\$23,000,000	WOODFORD	4 2025-2029
	ILLINOIS SPECIAL BRIDGE PROGRAM PROJECT.				
		RECONSTRUCTION - BRIDGES	]	Structure Information	
			J	Str Number AADT	Truck Pct NHS
				1020001 13,450	18 Y
				1020002 13,450	18 Y
I 74	AT MACKINAW RIVER 1.3 MI E OF ILL 117	CONSTRUCTION ENGINEERING	\$1,500,000	WOODFORD	4 2025-2029
	ILLINOIS SPECIAL BRIDGE PROGRAM PROJECT.				
		RECONSTRUCTION - BRIDGES			

Route / Street	Location	Improvements	Est. Cost	County	MYP Years
	·	TAMP Category		•	Past Current
I 155	AT MACKINAW RIVER 0.9 MI N OF ILL 122	BRIDGE REPLACEMENT	\$28,200,000	TAZEWELL	5 2025-2029
	ILLINOIS SPECIAL BRIDGE PROGRAM PROJECT.				
		RECONSTRUCTION - BRIDGES		Structure Information	
	to the state of th			<u>Str Number AADT</u> 0900092 6,400	Truck Pct NHS 21 Y
				0900092 0,400	21 Y
I 155	AT MACKINAW RIVER 0.9 MI N OF ILL 122	CONSTRUCTION ENGINEERING	\$654,000	TAZEWELL	5 <b>2024</b>
	ILLINOIS SPECIAL BRIDGE PROGRAM PROJECT.				
		RECONSTRUCTION - BRIDGES			
I 155	AT QUEENWOOD RD, BROADWAY RD, ALLENTOWN RD, FEATHER RD, ILL 122 (W) & ARMINGTON RD (ALL OVERHEAD)	BRIDGE JOINT REPLACE/REPAIR BRIDGE REPAIR BRIDGE APPROACH ROADWAY BRIDGE DECK OVERLAY DRAINS (REPLACE/REPAIR) BRIDGE DECK REPAIRS	\$5,900,000	TAZEWELL	1 2024
		PRESERVATION - BRIDGES			
I 474	KICKAPOO CREEK & BN RR E OF I-74 INTCHG	BRIDGE NEW DECK BRIDGE REPAIR	\$22,000,000	PEORIA	7 2024
	ILLINOIS SPECIAL BRIDGE PROGRAM PROJECT.				
		REHABILITATION - BRIDGES		Structure Information Str Number AADT	Truck Pct NHS
				0720114 16,800	11 Y
				0720115 16,800	11 Y

Route / Street	Location	Improvements	Est. Cost	County	MYF	Years
		TAMP Category			Past	Current
I 474	KICKAPOO CREEK & BN RR E OF I-74 INTCHG	RR FLAGGER	\$200,000	PEORIA	1	2024
	ILLINOIS SPECIAL BRIDGE PROGRAM PROJECT.					
		REHABILITATION - BRIDGES				
474	KICKAPOO CREEK & BN RR E OF I-74 INTCHG	P.E. (PHASE I) P.E. (PHASE II)	\$500,000	PEORIA	1	2024
	ILLINOIS SPECIAL BRIDGE PROGRAM PROJECT.					
		REHABILITATION - BRIDGES				
I 474	KICKAPOO CREEK & BN RR E OF 1-74 INTCHG	CONSTRUCTION ENGINEERING	\$1,000,000	PEORIA	5	2024
	ILLINOIS SPECIAL BRIDGE PROGRAM PROJECT.					
		REHABILITATION - BRIDGES				
474	AT CLOSEN RD (OVERHEAD) IN BELLEVUE	BRIDGE REPLACEMENT	\$7,650,000	PEORIA	11	2025-2029
		RECONSTRUCTION - BRIDGES	1	Structure Information		
				Str Number AADT		ct NHS
				0720123 425	4	N
I 474	AT AIRPORT RD	BRIDGE REPLACEMENT	\$11,000,000	PEORIA	14	2024
	ILLINOIS SPECIAL BRIDGE PROGRAM PROJECT.					
		RECONSTRUCTION - BRIDGES	]	Structure Information Str Number AADT	Truck P	ct NHS
				0720126 12,700	6	Υ

Route / Street	Location	Improvements	Est. Cost	County	MYP Years
		TAMP Category			Past Current
US 24	DUCK CREEK 5.5 MI SW OF BANNER	BRIDGE NEW DECK	\$2,000,000	FULTON	4 2025-2029
		REHABILITATION - BRIDGES		Structure Information Str Number AADT 0290029 2,050	Truck Pct NHS 15 Y
				0290029 2,030	
US 24 ILL 9	BANNER TO KINGSTON MINES	P.E. (PHASE I) P.E. (PHASE II)	\$2,000,000	FULTON PEORIA	1 <b>2024</b>
		INITIAL CONSTRUCTION - PAVEMENTS			
US 24	BANNER TO KINGSTON MINES	P.E. (PHASE I)	\$1,500,000	FULTON PEORIA	1 2025-2029
ILL 9		P.E. (PHASE II)		PEURIA	
		INITIAL CONSTRUCTION - PAVEMENTS			
US 24 ILL 9	BANNER TO E OF ROMINE RD Miles = 4.01	ADDITIONAL LANES	\$49,000,000	FULTON PEORIA	5 2025-2029
		INITIAL CONSTRUCTION - PAVEMENTS			
US 24 ILL 9	BANNER TO E OF ROMINE RD (VARIOUS STRUCTURES)	RETAINING WALL BRIDGE REPLACEMENT	\$5,600,000	FULTON	4 2025-2029
		MISCELLANEOUS IMPROVEMENTS		Structure Information Str Number AADT	Truck Pct NHS
				0290002 8,050	9 Y

Route / Street	Location	Improvements	Est. Cost	County	MYP Years
		TAMP Category			Past Current
US 24 ILL 9	BANNER TO E OF ROMINE RD	UTILITY ADJUSTMENT	\$700,000	FULTON PEORIA	5 2025-2029
		INITIAL CONSTRUCTION - PAVEMENTS			
US 24 ILL 9	BANNER TO E OF ROMINE RD	CONSTRUCTION ENGINEERING	\$4,500,000	FULTON	5 2025-2029
		INITIAL CONSTRUCTION - PAVEMENTS			
US 24 ILL 9	E OF ROMINE RD TO KINGSTON MINES Miles = 4.60	ADDITIONAL LANES	\$62,000,000	PEORIA	5 2025-2029
		INITIAL CONSTRUCTION - PAVEMENTS			
US 24 ILL 9	0.4 MI E OF TRIVOLI RD & 0.1 MI E OF GLASFORD RD	BRIDGE REPLACEMENT CULVERT EXTENSION	\$2,150,000	PEORIA	4 2025-2029
		RECONSTRUCTION - BRIDGES		Structure Information           Str Number         AADT           0720007         9,200           0722028         8,050	Truck Pct NHS 9 Y 9 Y

Route / Street	Location	Improvements	Est. Cost	County	MYP Years
<u>,                                      </u>	·	TAMP Category		-	Past Current
US 24 ILL 9	E OF ROMINE RD TO KINGSTON MINES	LAND ACQUISITION	\$800,000	PEORIA	5 2025-2029
		INITIAL CONSTRUCTION - PAVEMENTS			
US 24 ILL 9	E OF ROMINE RD TO KINGSTON MINES	UTILITY ADJUSTMENT	\$1,300,000	PEORIA	5 2025-2029
		INITIAL CONSTRUCTION - PAVEMENTS			
US 24 ILL 9	E OF ROMINE RD TO KINGSTON MINES	CONSTRUCTION ENGINEERING	\$5,500,000	PEORIA	5 2025-2029
		INITIAL CONSTRUCTION - PAVEMENTS			
US 24 ILL 9	KJRY RR 1 MI E OF MAPLETON	BRIDGE REPLACEMENT BRIDGE NEW DECK BRIDGE REPAIR	\$15,000,000	PEORIA	5 2025-2029
		RECONSTRUCTION - BRIDGES		Structure Information	Truck Det NUC
				<u>Str Number AADT</u> 0720135 5,750	Truck Pct NHS 7 Y
				0720009 5,750	, . 7 Y

US 24 N OF WESLEY RD TO S OF CAMP ST IN EAST PEORIA RECONSTRUCTION \$15,600,000 TAZEWELL  ILL 29 Miles = 1.02 ADA IMPROVEMENTS		2025-2029
	5	2025-2029
ILL 29 ADA IMPROVEMENTS		
11.110		
ILL 116 ILL 8		
Roadway Information  Miles AADT Truck Pct NHS  RECONSTRUCTION - PAVEMENTS		
0.57 20,500 4.9 Y		
0.45 25,640 4.3 Y		
US 24 N OF WESLEY RD TO S OF CAMP ST IN EAST PEORIA LAND ACQUISITION \$500,000 TAZEWELL	3	2025-2029
ILL 29	J	2020-2020
ILL 116		
ILL 8		
RECONSTRUCTION - PAVEMENTS		
US 24 N OF WESLEY RD TO S OF CAMP ST IN EAST PEORIA UTILITY ADJUSTMENT \$1,000,000 TAZEWELL	5	2025-2029
ILL 29	5	2025-2029
ILL 116		
ILL 8		
RECONSTRUCTION - PAVEMENTS		

Location	Improvements	Est. Cost	County	MYP Years
	TAMP Category		•	Past Current
N OF WESLEY RD TO S OF CAMP ST IN EAST PEORIA	CONSTRUCTION ENGINEERING	\$1,000,000	TAZEWELL	4 2025-2029
	RECONSTRUCTION - PAVEMENTS			
N OF RAVINE ST TO S OF CENTER ST IN EAST PEORIA	CULVERT REPLACEMENT	\$800,000	TAZEWELL	1 2025-2029
	RECONSTRUCTION - BRIDGES			
W OF GROSENBACH RD IN EAST PEORIA TO N CUMMINGS LN IN WASHINGTON Miles = 3.14	DESIGNED OVERLAY	\$5,400,000	TAZEWELL	4 2025-2029
k Pct NHS 5.0 Y	REHABILITATION - PAVEMENTS			
AT NOFSINGER RD IN WASHINGTON	INTERSECTION RECONSTN	\$3,000,000	TAZEWELL	1 2024
	SAFETY			
OVER BNSF RR 1.2 MI W OF EUREKA WCL	BRIDGE DECK OVERLAY BRIDGE JOINT REPLACE/REPAIR DRAINS (REPLACE/REPAIR) BRIDGE APPROACH ROADWAY PRESERVATION - BRIDGES	\$625,000	WOODFORD	2 <b>2024</b>
	N OF WESLEY RD TO S OF CAMP ST IN EAST PEORIA  N OF RAVINE ST TO S OF CENTER ST IN EAST PEORIA  W OF GROSENBACH RD IN EAST PEORIA TO N CUMMINGS LN IN WASHINGTON Miles = 3.14  k Pct NHS   5.0 Y  AT NOFSINGER RD IN WASHINGTON	N OF WESLEY RD TO S OF CAMP ST IN EAST PEORIA  RECONSTRUCTION ENGINEERING  RECONSTRUCTION - PAVEMENTS  OF RAVINE ST TO S OF CENTER ST IN EAST PEORIA  RECONSTRUCTION - BRIDGES  UV OF GROSENBACH RD IN EAST PEORIA TO N CUMMINGS IN IN WASHINGTON Miles = 3.14  REHABILITATION - PAVEMENTS  REHABILITATION - PAVEMENTS  AT NOFSINGER RD IN WASHINGTON  INTERSECTION RECONSTN  SAFETY  OVER BNSF RR 1.2 MI W OF EUREKA WCL  BRIDGE DECK OVERLAY BRIDGE JOINT REPLACE/REPAIR DRAINS (REPLACE/REPAIR) BRIDGE APPROACH ROADWAY	N OF WESLEY RD TO S OF CAMP ST IN EAST PEORIA  RECONSTRUCTION ENGINEERING \$1,000,000  RECONSTRUCTION - PAVEMENTS  N OF RAVINE ST TO S OF CENTER ST IN EAST CULVERT REPLACEMENT PEORIA  W OF GROSENBACH RD IN EAST PEORIA TO N CUMMINGS LN IN WASHINGTON Miles = 3.14  REHABILITATION - PAVEMENTS  REHABILITATION - PAVEMENTS  AT NOFSINGER RD IN WASHINGTON  INTERSECTION RECONSTN \$3,000,000  SAFETY  OVER BNSF RR 1.2 MI W OF EUREKA WCL  BRIDGE DECK OVERLAY BRIDGE JOINT REPLACE/REPAIR DRAINS (REPLACE/REPAIR) BRIDGE APPROACH ROADWAY	N OF WESLEY RD TO S OF CAMP ST IN EAST PEORIA  RECONSTRUCTION ENGINEERING  RECONSTRUCTION - PAVEMENTS  N OF RAVINE ST TO S OF CENTER ST IN EAST PEORIA  RECONSTRUCTION - BRIDGES  W OF GROSENBACH RD IN EAST PEORIA TO N CUMMINGS LN IN WASHINGTON Miles = 3.14  REHABILITATION - PAVEMENTS  AT NOFSINGER RD IN WASHINGTON  INTERSECTION RECONSTN  SAFETY  OVER BNSF RR 1.2 MI W OF EUREKA WCL  BRIDGE DECK OVERLAY BRIDGE JOINT REPLACE/REPAIR BRIDGE APPROACH ROADWAY BRIDGE APPROACH ROADWAY  WOODFORD

Route / Street	Location	Improvements	Est. Cost	County	MYP Years
		TAMP Category			Past Current
	0.1 MI W OF LEGION RD TO ECL OF WASHINGTON Miles = 3.83	RECONSTRUCTION CURB AND GUTTER DRAINAGE SIDEWALKS ADA IMPROVEMENTS	\$43,000,000	TAZEWELL	5 2025-2029
Roadway Information           Miles         AADT         Truck F           2.98         15,344         2.9           0.79         4,873         3.0		RECONSTRUCTION - PAVEMENTS			
0.06 5,700 3.3	3 N				
US 24 BUS ILL 8 US 24 BUSA	0.1 MI W OF LEGION RD TO ECL OF WASHINGTON	P.E. (PHASE I) P.E. (PHASE II)	\$2,000,000	TAZEWELL	5 2025-2029
		RECONSTRUCTION - PAVEMENTS			
US 24 BUS ILL 8 US 24 BUSA	0.1 MI W OF LEGION RD TO ECL OF WASHINGTON	LAND ACQUISITION	\$750,000	TAZEWELL	5 2025-2029
		RECONSTRUCTION - PAVEMENTS			

Route / Street	Location	Improvements	Est. Cost	County	MYP Years
		TAMP Category			Past Current
US 24 BUS ILL 8 US 24 BUSA	0.1 MI W OF LEGION RD TO ECL OF WASHINGTON	UTILITY ADJUSTMENT	\$1,000,000	TAZEWELL	5 2025-2029
		RECONSTRUCTION - PAVEMENTS			
US 24 BUS ILL 8 US 24 BUSA	0.1 MI W OF LEGION RD TO ECL OF WASHINGTON	CONSTRUCTION ENGINEERING	\$3,000,000	TAZEWELL	5 2025-2029
		RECONSTRUCTION - PAVEMENTS			
US 24 BUS WASHINGTON RD	E OF LYNN ST IN WASHINGTON TO US 24	CRACK & JOINT SEALING	\$200,000	TAZEWELL WOODFORD	1 2024
		PRESERVATION - PAVEMENTS			
US 34	0.8 MI E OF MISSISSIPPI RIVER	BRIDGE DECK OVERLAY BRIDGE JOINT REPLACE/REPAIR BRIDGE DECK REPAIRS	\$1,000,000	HENDERSON	4 2024
	ILLINOIS SPECIAL BRIDGE PROGRAM PROJECT.	PRESERVATION - BRIDGES			

Location	Improvements	Est. Cost	County	MYP Years
•	TAMP Category		•	Past Current
0.9 MI W OF CARMAN RD TO 1350 E RD (TR 111) Miles = 8.70	NEW CONSTRUCTION	\$148,200,000	HENDERSON	2 2025-2029
DATA DRIVEN DECISIONS PROJECT				
	INITIAL CONSTRUCTION - PAVEMENTS			
0.9 MI W OF CARMAN RD TO 1350 E RD (TR 111)	ARCHAEOLOGICAL SURVEY	\$500,000	HENDERSON	1 2025-2029
DATA DRIVEN DECISIONS PROJECT				
	INITIAL CONSTRUCTION - PAVEMENTS			
0.9 MI W OF CARMAN RD TO 1350 E RD (TR 111)	P.E. (PHASE II)	\$2,000,000	HENDERSON	2 2024
DATA DRIVEN DECISIONS PROJECT				
	INITIAL CONSTRUCTION - PAVEMENTS			
0.9 MI W OF CARMAN RD TO 1350 E RD (TR 111)	P.E. (PHASE II)	\$6,000,000	HENDERSON	2 2025-2029
DATA DRIVEN DECISIONS PROJECT				
	INITIAL CONSTRUCTION - PAVEMENTS			
0.9 MI W OF CARMAN RD TO 1350 E RD (TR 111)	LAND ACQUISITION	\$3,500,000	HENDERSON	1 2025-2029
DATA DRIVEN DECISIONS PROJECT	INITIAL CONSTRUCTION - PAVEMENTS			
	0.9 MI W OF CARMAN RD TO 1350 E RD (TR 111)  Miles = 8.70  DATA DRIVEN DECISIONS PROJECT  0.9 MI W OF CARMAN RD TO 1350 E RD (TR 111)  DATA DRIVEN DECISIONS PROJECT  0.9 MI W OF CARMAN RD TO 1350 E RD (TR 111)  DATA DRIVEN DECISIONS PROJECT  0.9 MI W OF CARMAN RD TO 1350 E RD (TR 111)  DATA DRIVEN DECISIONS PROJECT	TAMP Category  0.9 MI W OF CARMAN RD TO 1350 E RD (TR 111)  DATA DRIVEN DECISIONS PROJECT  INITIAL CONSTRUCTION - PAVEMENTS  0.9 MI W OF CARMAN RD TO 1350 E RD (TR 111)  DATA DRIVEN DECISIONS PROJECT  INITIAL CONSTRUCTION - PAVEMENTS  0.9 MI W OF CARMAN RD TO 1350 E RD (TR 111)  P.E. (PHASE II)  DATA DRIVEN DECISIONS PROJECT  INITIAL CONSTRUCTION - PAVEMENTS  0.9 MI W OF CARMAN RD TO 1350 E RD (TR 111)  DATA DRIVEN DECISIONS PROJECT  INITIAL CONSTRUCTION - PAVEMENTS  0.9 MI W OF CARMAN RD TO 1350 E RD (TR 111)  DATA DRIVEN DECISIONS PROJECT  INITIAL CONSTRUCTION - PAVEMENTS  1. AND ACQUISITION  DATA DRIVEN DECISIONS PROJECT	TAMP Category  0.9 MI W OF CARMAN RD TO 1350 E RD (TR 111)  DATA DRIVEN DECISIONS PROJECT  INITIAL CONSTRUCTION - PAVEMENTS  0.9 MI W OF CARMAN RD TO 1350 E RD (TR 111)  DATA DRIVEN DECISIONS PROJECT  INITIAL CONSTRUCTION - PAVEMENTS  0.9 MI W OF CARMAN RD TO 1350 E RD (TR 111)  DATA DRIVEN DECISIONS PROJECT  INITIAL CONSTRUCTION - PAVEMENTS  0.9 MI W OF CARMAN RD TO 1350 E RD (TR 111)  DATA DRIVEN DECISIONS PROJECT  INITIAL CONSTRUCTION - PAVEMENTS  0.9 MI W OF CARMAN RD TO 1350 E RD (TR 111)  P.E. (PHASE II)  \$6,000,000  DATA DRIVEN DECISIONS PROJECT  INITIAL CONSTRUCTION - PAVEMENTS  0.9 MI W OF CARMAN RD TO 1350 E RD (TR 111)  LAND ACQUISITION \$3,500,000  DATA DRIVEN DECISIONS PROJECT	TAMP Category  0.9 MI W OF CARMAN RD TO 1350 E RD (TR 111)  NEW CONSTRUCTION \$148,200,000 HENDERSON  DATA DRIVEN DECISIONS PROJECT  INITIAL CONSTRUCTION - PAVEMENTS  0.9 MI W OF CARMAN RD TO 1350 E RD (TR 111)  ARCHAEOLOGICAL SURVEY \$500,000 HENDERSON  DATA DRIVEN DECISIONS PROJECT  INITIAL CONSTRUCTION - PAVEMENTS  0.9 MI W OF CARMAN RD TO 1350 E RD (TR 111)  P.E. (PHASE II) \$2,000,000 HENDERSON  DATA DRIVEN DECISIONS PROJECT  INITIAL CONSTRUCTION - PAVEMENTS  0.9 MI W OF CARMAN RD TO 1350 E RD (TR 111)  P.E. (PHASE II) \$6,000,000 HENDERSON  DATA DRIVEN DECISIONS PROJECT  INITIAL CONSTRUCTION - PAVEMENTS  0.9 MI W OF CARMAN RD TO 1350 E RD (TR 111)  LAND ACQUISITION \$3,500,000 HENDERSON  DATA DRIVEN DECISIONS PROJECT

Route / Street	Location	Improvements	Est. Cost	County	MYP Years
	•	TAMP Category		•	Past Current
US 34	0.9 MI W OF CARMAN RD TO 1350 E RD (TR 111)	UTILITY ADJUSTMENT	\$500,000	HENDERSON	1 2025-2029
	DATA DRIVEN DECISIONS PROJECT				
		INITIAL CONSTRUCTION - PAVEMENTS			
US 34	0.9 MI W OF CARMAN RD TO 1350 E RD (TR 111)	CONSTRUCTION ENGINEERING	\$9,000,000	HENDERSON	1 2025-2029
	DATA DRIVEN DECISIONS PROJECT				
		INITIAL CONSTRUCTION - PAVEMENTS			
US 34	TR 190 E OF BIGGSVILLE TO 20TH ST S OF KIRKWOOD Miles = 4.56	ADDITIONAL LANES	\$60,000,000	HENDERSON WARREN	5 2025-2029
		INITIAL CONSTRUCTION - PAVEMENTS			
US 34	TR 190 E OF BIGGSVILLE TO 20TH ST S OF KIRKWOOD	UTILITY ADJUSTMENT	\$1,000,000	HENDERSON WARREN	2 2025-2029
		INITIAL CONSTRUCTION - PAVEMENTS			
US 34	TR 190 E OF BIGGSVILLE TO 20TH ST S OF KIRKWOOD	CONSTRUCTION ENGINEERING	\$2,745,000	HENDERSON WARREN	2 2025-2029
		INITIAL CONSTRUCTION - PAVEMENTS			

Rou	te / Street		Location	Improvements	Est. Cost	County	MY	P Years
		•		TAMP Category		•	Pas	t Current
US 34			1 MI W OF 20TH ST TO E OF US 67 les = 6.45	STANDARD OVERLAY	\$6,620,000	WARREN	5	2025-2029
	ny Information AADT T	n ruck Pct	NILIC	REHABILITATION - PAVEMENTS	]			
Miles 6.23	3,944	26.9	NHS Y					
0.12	2,750	24.7	Υ					
0.10	2,750	24.7	Υ					
US 34 ILL 110		G	2 MI W OF US 150 TO 1.1 MI E OF I-74 IN ALESBURG Ies = 3.96	DESIGNED OVERLAY SHOULDER RECONSTRUCTION UNDERDRAINS RAMP REPAIR	\$11,000,000	KNOX	9	2025-2029
Roadwa	y Informatio	n		REHABILITATION - PAVEMENTS	]			
Miles		ruck Pct 17.1	NHS Y		1			
2.81 0.89	12,765 4,628	17.1	r N					
0.26	5,450	14.2	Y					
US 34			TCHGS AT US 150 (HENDERSON ST) & SEMINARY IN GALESBURG	RAMP REPAIR SHOULDER RECONSTRUCTION UNDERDRAINS	\$4,000,000	KNOX	5	2025-2029
				MAINTENANCE - PAVEMENTS				
US 34 ILL 110		LI	NCOLN PARK DR & FARNHAM ST IN GALESBURG	BRIDGE REPLACEMENT	\$12,500,000	KNOX	5	2025-2029
				RECONSTRUCTION - BRIDGES	]	Structure Information Str Number AADT	Truck	Pct NHS
						0480065 100	10	
						0480068 900	3	N

Route / Street	Location	Improvements	Est. Cost	County	MYP Years
		TAMP Category			Past Current
US 34 ILL 110	SEMINARY ST IN GALESBURG	BRIDGE REPLACEMENT	\$12,650,000	KNOX	5 2025-2029
		RECONSTRUCTION - BRIDGES		Structure Information Str Number AADT 0480067 7,600	Truck Pct NHS 3 N
US 34 ILL 110	SEMINARY ST IN GALESBURG	UTILITY ADJUSTMENT	\$750,000	KNOX	5 2025-2029
		RECONSTRUCTION - BRIDGES			
US 67	AT POPE CREEK 3 MI S OF VIOLA	BRIDGE REPLACEMENT	\$1,700,000	MERCER	16 <b>2024</b>
		RECONSTRUCTION - BRIDGES		Structure Information Str Number AADT 0660003 2,350	Truck Pct NHS 20 Y
US 67	AT HENDERSON CREEK 6.7 MI S OF VIOLA	BRIDGE REPLACEMENT	\$3,700,000	MERCER	17 <b>2024</b>
	ILLINOIS SPECIAL BRIDGE PROGRAM PROJECT.				
		RECONSTRUCTION - BRIDGES		Structure Information           Str Number         AADT           0660004         2,400	Truck Pct NHS 12 Y

Route / Street	Location	Improvements	Est. Cost	County	MYF	P Years
	•	TAMP Category		•	Past	Current
US 67 ILL 135	US 67: 0.2 MI N OF 40TH AVE TO ILL 135; ILL 135: US 67 TO E OF MAIN ST IN ALEXIS Miles = 6.45	DESIGNED OVERLAY	\$6,000,000	MERCER WARREN	2	2025-2029
Roadway Information		REHABILITATION - PAVEMENTS				
Miles AADT Truck 4.47 2,398 13			1			
1.98 1,059 10						
US 67	210TH AVE TO N OF US 34 IN MONMOUTH Miles = 0.70	DESIGNED OVERLAY WIDENING EXISTING PAVEMENT NEW SHOULDERS	\$3,500,000	WARREN	8	2025-2029
Roadway Information		REHABILITATION - PAVEMENTS				
Miles AADT Truck 0.70 4,811 14						
US 67 US 34 ILL 110	AT MAIN ST IN MONMOUTH	INTERSECTION IMPROVEMENT	\$1,500,000	WARREN	8	2025-2029
ILL 164		SAFETY				
US 67 US 34 (NORTHBOUND)	OVER BNSF RR 0.8 MI N OF JCT US 34/67	BRIDGE NEW DECK BRIDGE SUPERSTRUCTURE REHAB BRIDGE SUBSTRUCTURE REHAB	\$2,000,000	WARREN	5	2025-2029
		REHABILITATION - BRIDGES		Structure Information Str Number AADT 0940024 3,800	Truck P	Oct NHS Y

Route / Street	Location	Improvements	Est. Cost	County	MYP Years
MAIN ST	US 136 (E) TO GRINDSTONE CREEK AT NCL OF INDUSTRY Miles = 8.68	TAMP Category  DESIGNED OVERLAY	\$36,500,000	MCDONOUGH	Past   Current   5 2025-2029
Roadway Information Miles AADT Truck F 8.68 2,224 15.2	P <u>ct NHS</u> 2 Y	REHABILITATION - PAVEMENTS			
US 67 MAIN ST	US 136 (E) TO GRINDSTONE CREEK AT NCL OF INDUSTRY	UTILITY ADJUSTMENT	\$1,000,000	MCDONOUGH	5 2025-2029
		REHABILITATION - PAVEMENTS			
	GRINDSTONE CREEK AT NCL OF INDUSTRY TO N 200TH RD Miles = 2.16	DESIGNED OVERLAY	\$4,000,000	MCDONOUGH	6 2025-2029
Roadway Information Miles AADT Truck F 2.16 2,262 18.7	P <u>ct NHS</u> 7 Y	REHABILITATION - PAVEMENTS			
US 136 ILL 78 ILL 97	ILLINOIS RIVER AT HAVANA	BRIDGE PAINTING BRIDGE REPAIR	\$9,000,000	MASON	4 2025-2029
	ILLINOIS SPECIAL BRIDGE PROGRAM PROJECT.	PRESERVATION - BRIDGES			

Route / Street	t Location	Improvements	Est. Cost	County	MYP Years
		TAMP Category			Past Current
US 136 ILL 78 ILL 97	ILLINOIS RIVER AT HAVANA	CONSTRUCTION ENGINEERING	\$1,000,000	MASON	4 2025-2029
122 07	ILLINOIS SPECIAL BRIDGE PROGRAM PROJECT.				
		PRESERVATION - BRIDGES			
US 150	MAIN ST: ALLENS AVE TO GRAND AVE & GRAND AVE: MAIN ST TO CH 32 IN GALESBURG Miles = 2.21	RECONSTRUCTION	\$30,000,000	KNOX	5 2025-2029
Roadway Informa Miles AADT	tion Truck Pct NHS	RECONSTRUCTION - PAVEMENTS			
1.97 4,684	8.8 N				
0.24 9,417	5.8 Y				
US 150	MAIN ST: ALLENS AVE TO GRAND AVE & GRAND AVE: MAIN ST TO CH 32 IN GALESBURG	P.E. (PHASE II)	\$700,000	KNOX	3 2024
		RECONSTRUCTION - PAVEMENTS			
US 150	MAIN ST: ALLENS AVE TO GRAND AVE & GRAND AVE: MAIN ST TO CH 32 IN GALESBURG	P.E. (PHASE II)	\$700,000	KNOX	3 2025-2029
		RECONSTRUCTION - PAVEMENTS			
US 150	MAIN ST: ALLENS AVE TO GRAND AVE & GRAND AVE: MAIN ST TO CH 32 IN GALESBURG	UTILITY ADJUSTMENT	\$150,000	KNOX	5 2025-2029
		RECONSTRUCTION - PAVEMENTS			

Route / Street	Location	Improvements	Est. Cost	County	MYP Years
		TAMP Category			Past Current
US 150	AT SPOON RIVER 0.7 MI E OF CH 11	BRIDGE REPLACEMENT	\$13,300,000	KNOX	2 2025-2029
		RECONSTRUCTION - BRIDGES		Structure Information Str Number AADT	Truck Pct NHS
				0480031 1,200	5 N
US 150	0.2 MI W OF ORANGE PRAIRIE RD TO 0.1 MI W OF INT STERLING AVE / GLEN AVE IN PEORIA Miles = 3.64	DESIGNED OVERLAY SHOULDER RECONSTRUCTION CURB AND GUTTER SIDEWALKS INTERSECTION RECONSTN	\$30,000,000	PEORIA	5 2025-2029
0.77 20,060	<u>ck Pct NHS</u> 3.1 N 2.5 Y	REHABILITATION - PAVEMENTS	]		
US 150	0.2 MI W OF ORANGE PRAIRIE RD TO 0.1 MI W OF INT STERLING AVE / GLEN AVE IN PEORIA	P.E. (PHASE I) P.E. (PHASE II)	\$1,000,000	PEORIA	5 <b>2024</b>
		REHABILITATION - PAVEMENTS			
US 150	0.2 MI W OF ORANGE PRAIRIE RD TO 0.1 MI W OF INT STERLING AVE / GLEN AVE IN PEORIA	P.E. (PHASE I) P.E. (PHASE II)	\$2,000,000	PEORIA	5 2025-2029
		REHABILITATION - PAVEMENTS			

Route / Street	Location	Improvements	Est. Cost	County	MYP Years
		TAMP Category			Past Current
US 150	0.2 MI W OF ORANGE PRAIRIE RD TO 0.1 MI W OF INT STERLING AVE / GLEN AVE IN PEORIA	LAND ACQUISITION	\$750,000	PEORIA	5 2025-2029
		REHABILITATION - PAVEMENTS			
US 150	0.2 MI W OF ORANGE PRAIRIE RD TO 0.1 MI W OF INT STERLING AVE / GLEN AVE IN PEORIA	UTILITY ADJUSTMENT	\$700,000	PEORIA	5 2025-2029
		REHABILITATION - PAVEMENTS			
			'		
US 150	0.2 MI W OF ORANGE PRAIRIE RD TO 0.1 MI W OF INT STERLING AVE / GLEN AVE IN PEORIA	CONSTRUCTION ENGINEERING	\$3,000,000	PEORIA	5 2025-2029
		REHABILITATION - PAVEMENTS			
US 150	OVER UP RR 1.3 MI E OF ILL 6	BRIDGE REHABILITATION	\$1,080,000	PEORIA	4 2025-2029
	[	REHABILITATION - BRIDGES		Structure Information	
	L		ı	Str Number         AADT           0720154         18,700	Truck Pct NHS 2 Y
US 150 WAR MEMORIAL DR	AT ILLINOIS RIVER	RR FLAGGER	\$500,000	PEORIA	1 2024
(EASTBOUND)	ILLINOIS SPECIAL BRIDGE PROGRAM PROJECT.				
	ELINOIS SI ECIAL BRIDGE I ROGIVANI I ROSECT.	RECONSTRUCTION - BRIDGES			

Route / Street	Location	Improvements	Est. Cost	County	MYP Years
		TAMP Category			Past Current
US 150 WAR MEMORIAL DR (EASTBOUND)	AT ILLINOIS RIVER	CONSTRUCTION ENGINEERING	\$5,000,000	PEORIA TAZEWELL	1 2024
(2.10.1200112)	ILLINOIS SPECIAL BRIDGE PROGRAM PROJECT.				
		RECONSTRUCTION - BRIDGES			
US 150 (WESTBOUND)	OVER ILL 29 & ILLINOIS RIVER	BRIDGE NEW DECK BRIDGE SUPERSTRUCTURE REHAB	\$55,000,000	TAZEWELL PEORIA	5 2025-2029
	ILLINOIS SPECIAL BRIDGE PROGRAM PROJECT.				
		REHABILITATION - BRIDGES		Structure Information Str Number AADT	Truck Pct NHS
				0720168 15,000 0900115 15,000	3 Y 3 Y
US 150 (WESTBOUND)	AT ILLINOIS RIVER	BRIDGE PAINTING BRIDGE REPAIR	\$18,000,000	TAZEWELL PEORIA	5 2025-2029
	ILLINOIS SPECIAL BRIDGE PROGRAM PROJECT.				
		PRESERVATION - BRIDGES			
US 150 (WESTBOUND)	OVER ILL 29 & ILLINOIS RIVER	RR FLAGGER	\$300,000	TAZEWELL PEORIA	1 2024
	ILLINOIS SPECIAL BRIDGE PROGRAM PROJECT.				
		PRESERVATION - BRIDGES			
US 150 (WESTBOUND)	OVER ILL 29 & ILLINOIS RIVER	CONSTRUCTION ENGINEERING	\$2,000,000	TAZEWELL PEORIA	5 <b>2024</b>
	ILLINOIS SPECIAL BRIDGE PROGRAM PROJECT.				
		PRESERVATION - BRIDGES			

VER ILL 29 & ILLINOIS RIVER	TAMP Category  CONSTRUCTION ENGINEERING			Past Current
VER ILL 29 & ILLINOIS RIVER	CONSTRUCTION ENGINEERING			
		\$3,000,000	TAZEWELL PEORIA	1 2025-2029
ILLINOIS SPECIAL BRIDGE PROGRAM PROJECT.				
	PRESERVATION - BRIDGES			
1 MI W OF VETERANS DR IN EAST PEORIA TO E OF ETROIT AVE IN MORTON iles = 5.95	DESIGNED OVERLAY	\$6,000,000	TAZEWELL	2 2025-2029
	REHABILITATION - PAVEMENTS			
NHS N				
ACKINAW RIVER 1.6 MI E OF GOODFIELD ECL	BRIDGE NEW DECK BRIDGE SUPERSTRUCTURE REPLACE	\$7,200,000	WOODFORD	2 2025-2029
	REHABILITATION - BRIDGES		Structure Information	
			<u>Str Number AADT</u> 1020043 2,900	Truck Pct NHS 11 N
Γ ILL 40	BRIDGE NEW DECK BRIDGE REPAIR	\$8,400,000	PEORIA	2 2025-2029
	REHABILITATION - BRIDGES		Structure Information	
				Truck Pct NHS 4 N
			0720147 17,200	- 1
FPROPOSED PIONEER PKWY EXTENSION	INTERCHANGE (NEW)	\$42,000,000	PEORIA	5 2025-2029
	INITIAL CONSTRUCTION - PAVEMENTS			
E ile	TROIT AVE IN MORTON es = 5.95  NHS N ACKINAW RIVER 1.6 MI E OF GOODFIELD ECL	TROIT AVE IN MORTON es = 5.95  REHABILITATION - PAVEMENTS  N  ACKINAW RIVER 1.6 MI E OF GOODFIELD ECL  BRIDGE NEW DECK BRIDGE SUPERSTRUCTURE REPLACE  REHABILITATION - BRIDGES  ILL 40  BRIDGE NEW DECK BRIDGE REPAIR  REHABILITATION - BRIDGES  PROPOSED PIONEER PKWY EXTENSION  INTERCHANGE (NEW)	TROIT AVE IN MORTON es = 5.95  NHS N  ACKINAW RIVER 1.6 MI E OF GOODFIELD ECL  BRIDGE NEW DECK BRIDGE SUPERSTRUCTURE REPLACE  REHABILITATION - BRIDGES  ILL 40  BRIDGE NEW DECK BRIDGE REPAIR  REHABILITATION - BRIDGES  PROPOSED PIONEER PKWY EXTENSION  INTERCHANGE (NEW)  \$42,000,000	TROIT AVE IN MORTON es = 5.95  REHABILITATION - PAVEMENTS  REHABILITATION - PAVEMENTS  REHABILITATION - BRIDGES  Structure Information Str Number AADT 1020043 2,900  BRIDGE NEW DECK BRIDGE NEW DECK BRIDGE REPAIR  REHABILITATION - BRIDGES  Structure Information Str Number AADT 1020043 1,900  PEORIA  PROPOSED PIONEER PKWY EXTENSION  INTERCHANGE (NEW)  \$42,000,000 PEORIA

Route / Stree	et Location	Improvements	Est. Cost	County	MYP Years
	·	TAMP Category		·	Past Current
ILL 6	0.7 MI N OF HOERR'S POND TO US 150 Miles = 3.28	DESIGNED OVERLAY PATCHING SHOULDER REPAIR	\$6,000,000	PEORIA	4 2025-2029
Roadway Informa	ation	REHABILITATION - PAVEMENTS			
Miles AADT 1.52 20,164	Truck Pct NHS 7.9 Y				
ILL 6 0.7 MI N OF US 150	BRIDGE SUPERSTRUCTURE REPLACE	\$5,000,000	PEORIA	3 2025-2029	
		REHABILITATION - BRIDGES		Structure Information Str Number AADT	Truck Pct NHS
				0720141 9,900	8 Y
				0720142 9,900	8 Y
ILL 6	US 150 TO S OF I-74 Miles = 6.36	DESIGNED OVERLAY PATCHING SHOULDER REPAIR	\$13,000,000	PEORIA	8 2025-2029
Roadway Informa	ation	REHABILITATION - PAVEMENTS			
Miles AADT 2.25 27,700	Truck Pct NHS 5.6 Y				
ILL 6	OVER CHARTER OAK RD IN PEORIA	BRIDGE SUPERSTRUCTURE REPLACE BRIDGE REPAIR	\$3,000,000	PEORIA	7 2025-2029
		REHABILITATION - BRIDGES		Structure Information Str Number AADT	Truck Pct NHS
				0720138 13,850	5 Y
				0720139 13,850	5 Y
ILL 8	AT KICKAPOO CREEK TRIB 1.5 MI E OF EDWA	RDS BRIDGE REPLACEMENT	\$2,000,000	PEORIA	10 2025-2029
		RECONSTRUCTION - BRIDGES		Structure Information Str Number AADT	Truck Pct NHS
				0720051 2,550	6 N

Route / Street	Location	Improvements	Est. Cost	County	MYP Years
	•	TAMP Category			Past Current
ILL 8	AT KICKAPOO CREEK TRIB 3.5 MI NW OF POTTSTOWN	BRIDGE SUPERSTRUCTURE REPLACE	\$930,000	PEORIA	2 2025-2029
		REHABILITATION - BRIDGES		Structure Information	
				<u>Str Number AADT</u> 0720156 2,550	Truck Pct NHS 6 N
				0720158 2,750	4 N
ILL 8	AT KICKAPOO CREEK TRIB IN POTTSTOWN	BRIDGE SUPERSTRUCTURE REPLACE	\$900,000	PEORIA	4 2025-2029
		REHABILITATION - BRIDGES		Structure Information	Tracelo Data NILIO
				Str Number         AADT           0720159         1,800	Truck Pct NHS 7 N
ILL 8 WESTERN AVE	FARMINGTON RD TO ILL 116 / LINCOLN AVE (EB) IN PEORIA Miles = 1.36	RECONSTRUCTION SIDEWALKS ADA IMPROVEMENTS	\$22,100,000	PEORIA	5 2025-2029
Roadway Information Miles AADT True 1.36 13,570	ck Pct NHS 3.9 N	RECONSTRUCTION - PAVEMENTS			
ILL 8 WESTERN AVE	FARMINGTON RD TO ILL 116 / LINCOLN AVE (EB) IN PEORIA	P.E. (PHASE I) P.E. (PHASE II)	\$1,000,000	PEORIA	3 2025-2029
		RECONSTRUCTION - PAVEMENTS			

Route / Street	Location	Improvements	Est. Cost	County	MYP Years
	•	TAMP Category			Past Current
ILL 8 WESTERN AVE	FARMINGTON RD TO ILL 116 / LINCOLN AVE (EB) IN PEORIA	LAND ACQUISITION	\$800,000	PEORIA	5 2025-2029
		RECONSTRUCTION - PAVEMENTS			
ILL 8 WESTERN AVE	FARMINGTON RD TO ILL 116 / LINCOLN AVE (EB) IN PEORIA	UTILITY ADJUSTMENT	\$1,000,000	PEORIA	5 2025-2029
		RECONSTRUCTION - PAVEMENTS			
ILL 8 WESTERN AVE	FARMINGTON RD TO ILL 116 / LINCOLN AVE (EB) IN PEORIA	CONSTRUCTION ENGINEERING	\$1,960,000	PEORIA	5 2025-2029
		RECONSTRUCTION - PAVEMENTS			
ILL 8 ILL 116	CEDAR ST BRIDGE AT ILLINOIS RIVER IN PEORIA	BRIDGE REPAIR	\$7,000,000	TAZEWELL PEORIA	3 2024
		MAINTENANCE - BRIDGES			
ILL 8 ILL 116 CEDAR ST EXT	CEDAR ST BRIDGE TO TP&W RR BRIDGE IN EAST PEORIA Miles = 1.56	STANDARD OVERLAY	\$3,500,000	TAZEWELL	7 2024
Roadway Information           Miles         AADT         Tru           0.63         10,514           0.10         3,920	10k Pct NHS 8.0 Y 4.5 N	REHABILITATION - PAVEMENTS			

Route / Street	Location	Improvements	Est. Cost	County		MY	P Years
		TAMP Category				Past	Current
ILL 8 ILL 116 CEDAR ST EXT	OVER RICHLAND ST, EDMUND ST & CENTER ST IN EAST PEORIA	BRIDGE NEW DECK BRIDGE REPAIR	\$12,100,000	TAZEWELL		6	2024
		REHABILITATION - BRIDGES		Structure Info	rmation		
				Str Number	AADT		Pct NHS
				0900031	12,400	4	Y
				0900032	9,100	9	Y
				0900033	11,800	7	Υ
ILL 8 ILL 116 CEDAR ST EXT	OVER TAZEWELL & PEORIA RR (TZPR) & ILL 29 IN EAST PEORIA	BRIDGE REPLACEMENT INTERCHANGE RECONSTRUCTION	\$65,400,000	TAZEWELL		9	2024
CEDAR STEXT	ILLINOIS SPECIAL BRIDGE PROGRAM PROJECT.						
		RECONSTRUCTION - BRIDGES		Structure Info	rmation		
		RESCRETICETION BRIDGES			AADT	Truck F	Pct NHS
				0900034	11,800	7	Υ
				0900035	11,800	7	Υ
ILL 8 ILL 116	OVER TAZEWELL & PEORIA RR (TZPR) & ILL 29 IN EAST PEORIA	CONSTRUCTION ENGINEERING	\$3,000,000	TAZEWELL		6	2024
CEDAR ST EXT	ILLINOIS SPECIAL BRIDGE PROGRAM PROJECT.						
	ILLINOIS SI ESIAL BINDSET NOSIVAINT NOSEST.						
		RECONSTRUCTION - BRIDGES					
ILL 8	OVER TAZEWELL & PEORIA RR (TZPR) & ILL 29 IN EAST PEORIA	CONSTRUCTION ENGINEERING	\$3,000,000	TAZEWELL		1	2025-2029
ILL 116	EAST PEORIA						
CEDAR ST EXT	ILLINOIS SPECIAL BRIDGE PROGRAM PROJECT.						
		DECONOTRUCTION PRINCES					
		RECONSTRUCTION - BRIDGES					

Route / Street	Location	Improvements	Est. Cost	County	MYP Years
		TAMP Category			Past Current
ILL 9	BAPTIST CREEK 2 MI E OF BLANDINSVILLE & SPRING CREEK 4 MI E OF BLANDINSVILLE	BRIDGE DECK OVERLAY BRIDGE JOINT REPLACE/REPAIR BRIDGE PAINTING BRIDGE REPAIR BRIDGE APPROACH ROADWAY	\$675,000	MCDONOUGH	2 <b>2024</b>
		PRESERVATION - BRIDGES			
ILL 9	DROWNING FORK CREEK 2 MI W OF ILL 41	BRIDGE REPLACEMENT	\$5,000,000	MCDONOUGH	2 2025-2029
		RECONSTRUCTION - BRIDGES		Structure Information           Str Number         AADT           0550016         2,250	Truck Pct NHS 15 N
ILL 9	TURKEY CREEK 0.4 MI E OF DOGPATCH RD	BRIDGE SUPERSTRUCTURE REPLACE	\$2,400,000	FULTON	2 2025-2029
		REHABILITATION - BRIDGES		Structure Information Str Number AADT 0290051 1,400	Truck Pct NHS
ILL 9	SPOON RIVER 1 MI S OF BLYTON	BRIDGE REPLACEMENT	\$19,800,000	FULTON	5 2025-2029
		RECONSTRUCTION - BRIDGES		Structure Information Str Number AADT 0290036 1,050	Truck Pct NHS 17 N

Route / Stre	et Location	Improvements	Est. Cost	County	MYP Years
		TAMP Category			Past Current
ILL 9	SPOON RIVER 1 MI S OF BLYTON	UTILITY ADJUSTMENT	\$75,000	FULTON	5 2025-2029
		RECONSTRUCTION - BRIDGES			
ILL 9	AT DILLON CREEK 1 MI W OF TREMONT	BRIDGE SUPERSTRUCTURE REPLACE	\$927,000	TAZEWELL	5 2025-2029
		REHABILITATION - BRIDGES		Structure Information Str Number AADT 0900060 7,200	Truck Pct NHS
ILL 9	WCL OF TREMONT TO W OF I-155 RAMPS Miles = 1.08	BI-DIRECT LEFT TURN LANE STANDARD OVERLAY ADA IMPROVEMENTS	\$6,720,000	TAZEWELL	12 <b>2024</b>
Roadway Inform Miles AADT 1.08 7,619	ation Truck Pct NHS 11.4 Y	MISCELLANEOUS IMPROVEMENTS			
ILL 9	WCL OF TREMONT TO W OF I-155 RAMPS	LAND ACQUISITION	\$100,000	TAZEWELL DISTRICT-WIDE	1 2024
		MISCELLANEOUS IMPROVEMENTS			
ILL 9 ILL 98 US 24	ILL 9: AT LITTLE MACKINAW RIVER 0.4 MI E OF LILLY RD; ILL 98: AT DRAINAGE DITCH 0.1 MI W OF LAMPE RD; US 24: AT STREAM 0.3 MI E OF CR 2425E  **BRIDGE BUNDLING PROJECT**	CULVERT REPLACEMENT	\$2,220,000	TAZEWELL WOODFORD	2 2025-2029
	BAIDGE BUNDLING PROJECT	MISCELLANEOUS IMPROVEMENTS			

Route / Street	Location	Improvements	Est. Cost	County	MYP Years
		TAMP Category			Past Current
ILL 17	W OF BRYANT RD TO SW 11TH AVE IN ALEDO Miles = 8.58	STANDARD OVERLAY	\$6,500,000	MERCER	3 2024
Roadway Information Miles AADT Truck	Pct NHS	REHABILITATION - PAVEMENTS			
	9.0 N				
ILL 17 ILL 29 ILL 40 TR 101A	ILL 29: AT TRIB ILLINOIS RIVER 0.6 MI S OF HOPEWELL DR; ILL 40: AT CAMP CREEK 0.1 MI N OF ILL 17(E); TR 101A: AT W BRANCH PANTHER CREEK W OF ILL 116/117	BRIDGE REPLACEMENT	\$2,220,000	MARSHALL STARK WOODFORD	2 2025-2029
	BRIDGE BUNDLING PROJECT				
		RECONSTRUCTION - BRIDGES		Structure Information Str Number AADT	Truck Pct NHS
				0620010 7,000	11 Y
				0620013 1,850	15 N
				1020033 125	16 N
ILL 17	AT SENACHWINE CREEK TRIB 0.3 MI W OF TR 24	BRIDGE DECK OVERLAY BRIDGE JOINT REPLACE/REPAIR BRIDGE REPAIR RIP RAP	\$300,000	MARSHALL	2 2024
		PRESERVATION - BRIDGES			
ILL 17 ILL 89 ILL 116	VARIOUS CULVERTS	CULVERT REPLACEMENT	\$4,440,000	MARSHALL WOODFORD	2 2025-2029
ILL 117					
	BRIDGE BUNDLING PROJECT				
		MISCELLANEOUS IMPROVEMENTS			

Route / Street	Location	Improvements	Est. Cost	County	MYP Years
		TAMP Category			Past Current
ILL 18	ILLINOIS RIVER BRIDGE AT HENRY	BRIDGE REPLACEMENT	\$108,000,000	MARSHALL	5 2025-2029
		RECONSTRUCTION - BRIDGES		Structure Information Str Number AADT 0620036 2,200	Truck Pct NHS 7 N
ILL 18	ILLINOIS RIVER BRIDGE AT HENRY	P.E. (PHASE II)	\$500,000	MARSHALL	2 2024
		RECONSTRUCTION - BRIDGES			
ILL 18	ILLINOIS RIVER BRIDGE AT HENRY	P.E. (PHASE II)	\$4,500,000	MARSHALL	5 2025-2029
		RECONSTRUCTION - BRIDGES			
ILL 18	ILLINOIS RIVER BRIDGE AT HENRY	LAND ACQUISITION	\$2,000,000	MARSHALL	5 2025-2029
		RECONSTRUCTION - BRIDGES			

Route / Street	Location	Improvements	Est. Cost	County	MYP Years
		TAMP Category			Past Current
ILL 18	ILLINOIS RIVER BRIDGE AT HENRY	UTILITY ADJUSTMENT	\$1,000,000	MARSHALL	5 2025-2029
		RECONSTRUCTION - BRIDGES			
ILL 18	ILLINOIS RIVER BRIDGE AT HENRY	CONSTRUCTION ENGINEERING	\$12,000,000	MARSHALL	5 2025-2029
		RECONSTRUCTION - BRIDGES			
ILL 18 ILL 26	ILL 18: HENRY BRIDGE TO ILL 26 (N); ILL 26: ILL 18 TO TAX SCHOOL RD	P.E. (PHASE I) P.E. (PHASE II)	\$7,000,000	MARSHALL PUTNAM	1 2025-2029
		MISCELLANEOUS IMPROVEMENTS			
ILL 26	DITCH 4.8.MI S OF ILL 71	BRIDGE REPLACEMENT	\$1,700,000	PUTNAM	2 2025-2029
		RECONSTRUCTION - BRIDGES		Structure Information Str Number AADT 0780018 1,050	Truck Pct NHS
ILL 29	SENACHWINE CREEK 1.3 MI N OF PUTNAM	BRIDGE SUPERSTRUCTURE REPLACE	\$1,300,000	PUTNAM	5 2025-2029
		REHABILITATION - BRIDGES		Structure Information Str Number AADT	Truck Pct NHS
				0780003 2,950	14 Y

Route / Street	Location	Improvements	Est. Cost	County	MYP Years
	•	TAMP Category			Past Current
ILL 29	AT THENIUS CREEK S OF THENIUS RD & AT GIMLET CREEK N OF ELM ST IN SPARLAND	BRIDGE DECK OVERLAY BRIDGE JOINT REPLACE/REPAIR BRIDGE APPROACH ROADWAY	\$1,070,000	MARSHALL	3 2024
		PRESERVATION - BRIDGES			
ILL 29	BARRVILLE CREEK 2 MI S OF SPARLAND	BRIDGE REPLACEMENT	\$750,000	MARSHALL	7 2025-2029
		RECONSTRUCTION - BRIDGES	]	Structure Information Str Number AADT 0620008 6,600	Truck Pct NHS
ILL 29	AT OLD GALENA RD 0.6 MI N OF ILL 6	INTERSECTION IMPROVEMENT	\$3,120,000	PEORIA	5 2025-2029
		SAFETY	]		
ILL 29 (NORTHBOUND)	DICKISON RUN CREEK 0.3 MI N OF ILL 6	BRIDGE REPLACEMENT	\$3,200,000	PEORIA	14 2025-2029
		RECONSTRUCTION - BRIDGES		Structure Information Str Number AADT 0720015 8,100	Truck Pct NHS 5 Y
ILL 29 (SOUTHBOUND)	DICKISON RUN CREEK 0.3 MI N OF ILL 6	BRIDGE REPLACEMENT	\$3,200,000	PEORIA	7 2025-2029
		RECONSTRUCTION - BRIDGES	]	Structure Information Str Number AADT 0720016 8,100	Truck Pct NHS 5 Y

Route / Street	Location	Improvements	Est. Cost	County	MYP Years
	•	TAMP Category		•	Past Current
ILL 29 N GALENA RD	0.4 MI N OF GARDNER LN TO MCCLUGAGE BRIDGE IN PEORIA Miles = 2.94	RECONSTRUCTION BI-DIRECT LEFT TURN LANE RETAINING WALL	\$54,500,000	PEORIA	5 2025-2029
Roadway Information Miles AADT 2.94 10,754	on Truck Pct NHS 8.0 Y	RECONSTRUCTION - PAVEMENTS			
ILL 29 N GALENA RD	0.4 MI N OF GARDNER LN TO MCCLUGAGE BRIDGE IN PEORIA	P.E. (PHASE II)	\$1,500,000	PEORIA	3 2025-2029
		RECONSTRUCTION - PAVEMENTS			
ILL 29 N GALENA RD	0.4 MI N OF GARDNER LN TO MCCLUGAGE BRIDGE IN PEORIA	UTILITY ADJUSTMENT	\$3,000,000	PEORIA	5 2025-2029
		RECONSTRUCTION - PAVEMENTS			
ILL 29 N GALENA RD	0.4 MI N OF GARDNER LN TO MCCLUGAGE BRIDGE IN PEORIA	CONSTRUCTION ENGINEERING	\$5,000,000	PEORIA	5 2025-2029
		RECONSTRUCTION - PAVEMENTS			

Route / Street	Location	Improvements	Est. Cost	County	MYP Years
		TAMP Category			Past Current
ILL 29 ILL 29 B ADAMS ST JEFFERSON ST	0.2 MI S OF US 150 TO ABINGTON ST IN PEORIA Miles = 1.35	RECONSTRUCTION	\$20,500,000	PEORIA	5 2025-2029
1.07 11,539	<u>ck Pct NHS</u> 6.9 Y 5.7 Y	RECONSTRUCTION - PAVEMENTS			
ILL 29 ILL 29 B ADAMS ST JEFFERSON ST	0.2 MI S OF US 150 TO ABINGTON ST IN PEORIA	P.E. (PHASE I) P.E. (PHASE II)	\$1,000,000	PEORIA	5 2025-2029
		RECONSTRUCTION - PAVEMENTS			
ILL 29 ILL 29 B ADAMS ST JEFFERSON ST	0.2 MI S OF US 150 TO ABINGTON ST IN PEORIA	LAND ACQUISITION	\$1,000,000	PEORIA	5 2025-2029
		RECONSTRUCTION - PAVEMENTS			

Route / Street	Location	Improvements	Est. Cost	County	MYP Years
ILL 29 ILL 29 B ADAMS ST JEFFERSON ST	0.2 MI S OF US 150 TO ABINGTON ST IN PEORIA	TAMP Category  UTILITY ADJUSTMENT	\$1,000,000	PEORIA	Past         Current           5         2025-2029
		RECONSTRUCTION - PAVEMENTS			
ILL 29 ILL 29 B ADAMS ST JEFFERSON ST	0.2 MI S OF US 150 TO ABINGTON ST IN PEORIA	CONSTRUCTION ENGINEERING	\$1,700,000	PEORIA	5 2025-2029
		RECONSTRUCTION - PAVEMENTS			
ILL 40	BNSF RR S OF EDELSTEIN	BRIDGE REPLACEMENT	\$5,000,000	PEORIA	18 2025-2029
		RECONSTRUCTION - BRIDGES		Structure Information Str Number AADT 0720028 3,100	Truck Pct NHS 9 N
ILL 40	BNSF RR S OF EDELSTEIN	RR FLAGGER	\$594,000	PEORIA	16 <b>2024</b>
		RECONSTRUCTION - BRIDGES			
ILL 40	RAVINSWOOD RD TO N OF TIMBER LN IN PEORIA	CRACK & JOINT SEALING	\$60,000	PEORIA	1 2024
		PRESERVATION - PAVEMENTS			

Route / Street	Location	Improvements	Est. Cost	County	MYP Years
		TAMP Category			Past Current
ILL 40	AT ILL 6 (NB) RAMP TERMINAL	TRAF SIGNAL INSTALLATION	\$1,200,000	PEORIA	2 2025-2029
		MISCELLANEOUS IMPROVEMENTS			
ILL 40 KNOXVILLE AVE	I-74 TO US 150 (WAR MEMORIAL DR) IN PEORIA Miles = 1.87	RECONSTRUCTION ADA IMPROVEMENTS STORM SEWER (NEW) INTERSECTION IMPROVEMENT TURNING LANES SIDEWALKS	\$28,000,000	PEORIA	5 2025-2029
Roadway Information Miles AADT To 1.87 21,128	n ruck Pct NHS 2.7 Y	RECONSTRUCTION - PAVEMENTS			
ILL 40 KNOXVILLE AVE	I-74 TO US 150 (WAR MEMORIAL DR) IN PEORIA	P.E. (PHASE I) P.E. (PHASE II)	\$500,000	PEORIA	5 <b>2024</b>
		RECONSTRUCTION - PAVEMENTS			
ILL 40 KNOXVILLE AVE	I-74 TO N OF US 150 (WAR MEMORIAL DR) IN PEORIA	P.E. (PHASE I) P.E. (PHASE II)	\$500,000	PEORIA	6 2025-2029
		RECONSTRUCTION - PAVEMENTS			
ILL 40 KNOXVILLE AVE	I-74 TO US 150 (WAR MEMORIAL DR) IN PEORIA	LAND ACQUISITION	\$500,000	PEORIA	5 2025-2029
		RECONSTRUCTION - PAVEMENTS			

Route / Street	Location	Improvements	Est. Cost	County	MYP Years
ILL 40 KNOXVILLE AVE	I-74 TO US 150 (WAR MEMORIAL DR) IN PEORIA	TAMP Category  UTILITY ADJUSTMENT	\$500,000	PEORIA	Past         Current           5         2025-2029
		RECONSTRUCTION - PAVEMENTS			
ILL 40 KNOXVILLE AVE	I-74 TO US 150 (WAR MEMORIAL DR) IN PEORIA	CONSTRUCTION ENGINEERING	\$2,500,000	PEORIA	5 2025-2029
		RECONSTRUCTION - PAVEMENTS			
ILL 41	ILL 116 TO SCL OF AVON Miles = 5.44	DESIGNED OVERLAY	\$23,000,000	FULTON KNOX	5 2025-2029
4.34 2,200	uck Pct NHS 15.8 N 11.6 N	REHABILITATION - PAVEMENTS			
ILL 41	ILL 116 TO SCL OF AVON	UTILITY ADJUSTMENT	\$750,000	FULTON KNOX	5 2025-2029
		REHABILITATION - PAVEMENTS			

Route / Street	Location	Improvements	Est. Cost	County	MY	P Years
		TAMP Category			Pas	t Current
	SCL OF AVON TO ILL 9 Miles = 6.24	DESIGNED OVERLAY	\$5,584,000	FULTON MCDONOUGH	4	2025-2029
	Pct NHS	REHABILITATION - PAVEMENTS				
2.77     1,770     16.4       3.47     1,763     20.5						
	NCL OF BUSHNELL TO SCL OF BUSHNELL Miles = 1.30	DESIGNED OVERLAY CURB AND GUTTER STORM SEWER (NEW)	\$5,200,000	MCDONOUGH	4	2025-2029
Roadway Information		REHABILITATION - PAVEMENTS				
Miles AADT Truck F 1.02 4,063 11.0	P <u>ct NHS</u> D N					
0.28 3,761 8.5	5 N					
	1.4 MI E OF I-180 / ILL 26 INTCHG TO ILL 89 Miles = 5.22	DESIGNED OVERLAY	\$4,320,000	PUTNAM	4	2025-2029
Roadway Information Miles AADT Truck F 5.22 4,276 23.7	Pct NHS V N	REHABILITATION - PAVEMENTS				
ILL 78	HENRY CO LINE TO ILL 17 (W)	CAPE SEAL	\$350,000	STARK	2	2024
		PRESERVATION - PAVEMENTS				
ILL 78	SPOON RIVER 3 MI N OF LAURA	BRIDGE REPLACEMENT	\$11,400,000	PEORIA	1	2025-2029
		RECONSTRUCTION - BRIDGES		Structure Information Str Number AADT	Truck	Pct NHS
				0720031 2,600	10	

Route / S	Street	Location	Improvements	Est. Cost	County	M	P Years
			TAMP Category			Pas	t Current
ILL 78		W BRANCH OF COPPERAS CREEK 0.5 MI N OF NORRIS	BRIDGE REPLACEMENT	\$1,300,000	FULTON	4	2025-2029
			RECONSTRUCTION - BRIDGES		Structure Information Str Number AADT	Truck	Pct NHS
					0290013 4,000	4	Υ
ILL 78		BIG CREEK PARK TO ILL 9 (LOCUST ST) IN CANTON Miles = 0.72	DESIGNED OVERLAY	\$3,500,000	FULTON	1	2025-2029
Roadway Inf	formation		REHABILITATION - PAVEMENTS				
Miles AA 0.72 10,	NDT Truck P 1,918 4.9	oct NHS Y					
ILL 78 ILL 97		0.1 MI S OF N CLARK RD TO US 136 Miles = 5.19	DESIGNED OVERLAY	\$6,200,000	FULTON	7	2025-2029
Roadway Inf	formation		REHABILITATION - PAVEMENTS				
Miles AA 5.02 3,	<u>ADT Truck P</u> 170 12.1	r <u>ct NHS</u> N					
ILL 78		ILL 78/97: AT SPOON RIVER OVERFLOW, SPOON	BRIDGE DECK OVERLAY	\$3,271,000	FULTON	2	2024
ILL 97		RIVER & LACY DITCH; US 136: AT LACY DITCH	BRIDGE JOINT REPLACE/REPAIR BRIDGE APPROACH ROADWAY				
US 136			BRIDGE REPAIR				
			PRESERVATION - BRIDGES				
ILL 89		CLEAR CREEK 1.4 MI N OF ILL 18	UTILITY ADJUSTMENT	\$100,000	PUTNAM	14	2024
		ILLINOIS SPECIAL BRIDGE PROGRAM PROJECT.					
			RECONSTRUCTION - BRIDGES				

Route / Street	Location	Improvements	Est. Cost	County	MYP Years
		TAMP Category	-		Past Current
ILL 94 OLD US 34	OLD US 34: AT OLD TOM CREEK 0.6 MI E OF CHURCH ST; ILL 94: AT HONEY CREEK 1.3 MI N OF CR 400N & AT HENDERSON OVERFLOW 0.3 MI S OF TR 29	BRIDGE REPLACEMENT	\$5,280,000	HENDERSON	2 2025-2029
	BRIDGE BUNDLING PROJECT				
		RECONSTRUCTION - BRIDGES		Structure Information	
				<u>Str Number AADT</u> 0360003 200	Truck Pct NHS
				0360003 200 0360010 1,100	6 N 10 N
				0360022 350	22 N
ILL 94 OLD US 34	OLD US 34: AT OLD TOM CREEK 0.6 MI E OF CHURCH ST; ILL 94: AT HONEY CREEK 1.3 MI N OF CR 400N & AT HENDERSON OVERFLOW 0.3 MI S OF TR 29	LAND ACQUISITION	\$162,000	HENDERSON	2 2025-2029
	BRIDGE BUNDLING PROJECT				
		RECONSTRUCTION - BRIDGES			
	ı				
ILL 94	STREAM 1.1 MI N OF STRONGHURST	CULVERT REPLACEMENT	\$1,000,000	HENDERSON	2 2025-2029
		MISCELLANEOUS IMPROVEMENTS			
ILL 96	W OF BENTON ST IN LOMAX TO OAK ST IN DALLAS CITY Miles = 5.47	DESIGNED OVERLAY	\$6,000,000	HENDERSON HANCOCK	1 2025-2029
Roadway Informatio		REHABILITATION - PAVEMENTS			
Miles AADT 0.20 2,000	Truck Pct NHS 7.0 N				
5.13 1,611	13.5 N				
0.14	0.0 N				

Route	/ Street	Location	Improvements	Est. Cost	County		P Years
			TAMP Category			Pas	st Current
ILL 96	(	0.2 MI E OF HANCOCK CO LINE	CULVERT REPLACEMENT	\$1,000,000	HENDERSON	6	2025-2029
			MISCELLANEOUS IMPROVEMENTS				
ILL 97		S OF LITTLERS CREEK TO ILL 116 Miles = 2.92	DESIGNED OVERLAY	\$12,600,000	KNOX FULTON	5	2025-2029
Miles 7	Information           AADT         Truck P           1,200         11.7           1,240         14.5		REHABILITATION - PAVEMENTS				
ILL 97		S OF LITTLERS CREEK TO ILL 116	UTILITY ADJUSTMENT	\$500,000	KNOX FULTON	5	2025-2029
			REHABILITATION - PAVEMENTS				
ILL 100	l	KERTON CREEK 2.1 MI N OF ANDERSON LAKE ENT	BRIDGE REPLACEMENT	\$4,200,000	FULTON	12	2025-2029
			RECONSTRUCTION - BRIDGES		Structure Information Str Number AADT 0290024 675	Truck 23	Pct NHS
ILL 116	;	SPOON RIVER AT WCL OF LONDON MILLS	BRIDGE REPLACEMENT	\$21,600,000	FULTON	2	2025-2029
			RECONSTRUCTION - BRIDGES		Structure Information Str Number AADT		Pct NHS
					0290050 1,400	18	N

Route / Street	Location	Improvements	Est. Cost	County	MYP Years
		TAMP Category		•	Past Current
ILL 116	SPOON RIVER AT WCL OF LONDON MILLS	P.E. (PHASE I) P.E. (PHASE II)	\$700,000	FULTON	1 <b>2024</b>
		RECONSTRUCTION - BRIDGES			
ILL 116	SPOON RIVER AT WCL OF LONDON MILLS	P.E. (PHASE II) P.E. (PHASE I)	\$700,000	FULTON	1 2025-2029
		RECONSTRUCTION - BRIDGES			
ILL 116	SPOON RIVER AT WCL OF LONDON MILLS	LAND ACQUISITION	\$406,000	FULTON	1 2025-2029
		RECONSTRUCTION - BRIDGES			
ILL 116	SPOON RIVER AT WCL OF LONDON MILLS	CONSTRUCTION ENGINEERING	\$560,000	FULTON	1 2025-2029
		RECONSTRUCTION - BRIDGES			
ILL 116 ILL 116 B	WASHINGTON ST TO GRISWOLD ST IN PEORIA Miles = 3.06	RECONSTRUCTION	\$36,400,000	PEORIA	2 2025-2029
ILL 8 ILL 8 B					
LINCOLN AVE					
HOWETT ST					
Roadway Information		RECONSTRUCTION - PAVEMENTS			
Miles AADT Tru 1.54 3,125	<u>ick Pct NHS</u> 3.9 Y				
1.52 3,556	4.5 Y				

Route / Street	Location	Improvements	Est. Cost	County	MYP Years
		TAMP Category			Past Current
ILL 116	WASHINGTON ST TO GRISWOLD ST IN PEORIA	P.E. (PHASE I)	\$2,000,000	PEORIA	1 2025-2029
ILL 116 B					
ILL 8					
ILL 8 B					
LINCOLN AVE					
HOWETT ST					
		RECONSTRUCTION - PAVEMENTS			
			4		
ILL 116	WASHINGTON ST TO GRISWOLD ST IN PEORIA	P.E. (PHASE II)	\$2,000,000	PEORIA	1 2025-2029
ILL 116 B	WASHINGTON ST TO GRISWOLD ST IN FEORIA	P.E. (PHASE II)	\$2,000,000	PEORIA	1 2025-2029
ILL 8					
ILL 8 B					
LINCOLN AVE					
HOWETT ST					
		RECONSTRUCTION - PAVEMENTS	]		
			J		
	WAS INVESTED OF TO OPICIOUS OF IN PEOPLE	LAND ACCURATION	<b>#</b> 000 000	DEODIA	4 0005 0000
ILL 116 ILL 116 B	WASHINGTON ST TO GRISWOLD ST IN PEORIA	LAND ACQUISITION	\$800,000	PEORIA	1 2025-2029
ILL 116 B					
ILL 8 B					
LINCOLN AVE					
HOWETT ST					
		RECONSTRUCTION - PAVEMENTS	1		
			J		

Route / Street	Location	Improvements	Est. Cost	County	MYP Years
		TAMP Category			Past Current
ILL 116 ILL 116 B ILL 8 ILL 8 B LINCOLN AVE	WASHINGTON ST TO GRISWOLD ST IN PEORIA	UTILITY ADJUSTMENT	\$500,000	PEORIA	1 2025-2029
HOWETT ST		RECONSTRUCTION - PAVEMENTS			
ILL 116 ILL 116 B ILL 8 ILL 8 B LINCOLN AVE HOWETT ST	WASHINGTON ST TO GRISWOLD ST IN PEORIA	CONSTRUCTION ENGINEERING	\$3,000,000	PEORIA	1 2025-2029
		RECONSTRUCTION - PAVEMENTS			
ILL 116 ILL 116 B ILL 8 ILL 8 B LINCOLN AVE HOWETT ST	LINCOLN AVE FROM GRISWOLD ST TO ADAMS ST; GRISWOLD ST FROM HOWETT ST TO LINCOLN ST; HOWETT ST FROM JEFFERSON ST TO GRISWOLD ST (ALL IN PEORIA)	SMART OVERLAY CAPE SEAL	\$5,000,000	PEORIA	1 2024
		MAINTENANCE - PAVEMENTS			
ILL 117	S BRANCH CROW CREEK 0.3 MI N OF E PATTONSBURG RD	BRIDGE REPLACEMENT	\$2,800,000	MARSHALL	4 2025-2029
		RECONSTRUCTION - BRIDGES		Structure Information Str Number AADT 0620028 700	Truck Pct NHS 15 N

Route	e / Street	Location	Improvements	Est. Cost	County	MY	P Years
-			TAMP Category			Pas	t Current
ILL 117		ILL 116 TO MILL ST IN EUREKA	CRACK & JOINT SEALING	\$180,000	WOODFORD	2	2024
			PRESERVATION - PAVEMENTS				
ILL 117 MAIN ST		MILL ST IN EUREKA TO 700 N RD S OF EUREKA Miles = 2.33	DESIGNED OVERLAY	\$2,500,000	WOODFORD	5	2025-2029
	Information		REHABILITATION - PAVEMENTS				
<u>Miles</u> 2.33	AADT Truck P 6,518 11.3	PCL NHS B N					
ILL 117		AT WALNUT CREEK 1.3 MI S OF US 24	BRIDGE DECK OVERLAY BRIDGE JOINT REPLACE/REPAIR BRIDGE APPROACH ROADWAY	\$500,000	WOODFORD	2	2025-2029
			PRESERVATION - BRIDGES				
ILL 117		US 150 TO S OF I-74	CRACK & JOINT SEALING	\$20,000	WOODFORD	2	2024
			PRESERVATION - PAVEMENTS				
ILL 122		ILL 29 TO I-155 Miles = 10.00	DESIGNED OVERLAY	\$8,500,000	TAZEWELL	5	2025-2029
	Anformation AADT Truck P 1,203 10.2	ect NHS P. N	REHABILITATION - PAVEMENTS				

Route / Street	Location	Improvements	Est. Cost	County	MYP Years
		TAMP Category			Past Curre
ILL 167	0.1 MI W OF WEST ST IN VICTORIA TO ILL 180 Miles = 3.30	DESIGNED OVERLAY	\$6,600,000	KNOX	16 2025-20
Roadway Information Miles AADT Truck I	Dot NILIS	REHABILITATION - PAVEMENTS			
3.30 771 10.	Pct NHS 5 N				
ILL 180	ILL 167 TO US 150 Miles = 10.40	DESIGNED OVERLAY WIDENING EXISTING PAVEMENT	\$35,000,000	KNOX	10 2025-20
Roadway Information Miles AADT Truck I	Pct NHS	REHABILITATION - PAVEMENTS			
10.40 718 11.					
ILL 180	ILL 167 TO US 150	UTILITY ADJUSTMENT	\$500,000	KNOX	8 <b>2024</b>
		REHABILITATION - PAVEMENTS			
20TH ST NORTH ST 180TH AVE	20TH ST: US 34 TO NORTH ST IN KIRKWOOD; NORTH ST: 20TH ST TO US 34 IN KIRKWOOD; 180TH AVE: E OF US 67 TO MAIN ST IN GALEBURG Miles = 2.55	DESIGNED OVERLAY	\$1,530,000	WARREN	2 2025-20
Roadway Information Miles AADT Truck I	Pct NHS	REHABILITATION - PAVEMENTS			
0.57 1,650 11.					
1.88 406 0.					
0.10 375 0.	0 N				

Route / Street	Location	Improvements	Est. Cost	County	MYP Years
	•	TAMP Category			Past Current
ADAMS ST	OVER BNSF RR & UP RR AT WCL OF PEORIA	BRIDGE REPLACEMENT	\$53,500,000	PEORIA	7 2025-2029
	ILLINOIS SPECIAL BRIDGE PROGRAM PROJECT.				
		RECONSTRUCTION - BRIDGES		Structure Information	T   D   NIIO
				<u>Str Number AADT</u> 0720012 9,000	Truck Pct NHS 10 Y
				0720133 9,000	10 Y
ADAMS ST	OVER BNSF RR & UP RR AT WCL OF PEORIA	RR FLAGGER	\$1,000,000	PEORIA	7 2025-2029
	ILLINOIS SPECIAL BRIDGE PROGRAM PROJECT.				
		RECONSTRUCTION - BRIDGES			
ADAMS ST	OVER BNSF RR & UP RR AT WCL OF PEORIA	UTILITY ADJUSTMENT	\$500,000	PEORIA	7 2025-2029
	W. W. O. O. D. C. O. C. D. O.				
	ILLINOIS SPECIAL BRIDGE PROGRAM PROJECT.	DECONCEDUCTION DDIDGES			
		RECONSTRUCTION - BRIDGES			
ADAMS ST	OVER BNSF RR & UP RR AT WCL OF PEORIA	CONSTRUCTION ENGINEERING	\$1,500,000	PEORIA	7 2025-2029
	ILLINOIS SPECIAL BRIDGE PROGRAM PROJECT.				
		RECONSTRUCTION - BRIDGES			
CARMAN RD	US 34 TO N OF CH 7 Miles = 4.52	DESIGNED OVERLAY	\$4,560,000	HENDERSON	1 2025-2029
Roadway Information		REHABILITATION - PAVEMENTS			
Miles AADT To 4.52 3,332	ruck Pct NHS 9.6 N				

Route / Street	Location	Improvements	Est. Cost	County	MY	P Years
		TAMP Category			Pas	t Current
CARMAN RD	DUGOUT CREEK IN LOMAX	BRIDGE REPLACEMENT	\$2,200,000	HENDERSON	5	2024
	ILLINOIS SPECIAL BRIDGE PROGRAM PROJECT.					
		RECONSTRUCTION - BRIDGES		Structure Information		
				Str Number         AADT           0363003         2,000	17uck 13	Pct NHS N
E WASHINGTON ST	0.2 MI W OF I-74 TO FARM CREEK 0.1 MI E OF I-74 IN EAST PEORIA Miles = 0.36	DESIGNED OVERLAY ADA IMPROVEMENTS	\$500,000	TAZEWELL	5	2025-2029
Roadway Information		REHABILITATION - PAVEMENTS				
	<u>Pct NHS</u> I.4 N					
OSCEOLA RD	E OSCEOLA RD TO ILL 93 Miles = 2.30	DESIGNED OVERLAY	\$2,500,000	STARK	2	2025-2029
Roadway Information		REHABILITATION - PAVEMENTS				
Miles AADT Truck	i.Pct NHS i.8 N					
SHERRARD RD	US 67 TO 5TH AVE IN SHERRARD	DESIGNED OVERLAY	\$4,200,000	MERCER	1	2025-2029
CH 2	Miles = 4.20	COLD IN-PLACE RECYCLING				
Roadway Information Miles AADT Truck	Pct NHS	REHABILITATION - PAVEMENTS				
	).7 N					
VARIOUS	DISTRICT MISCELLANEOUS	MISCELLANEOUS	\$500,000	DISTRICT-WIDE	1	2024
		MISCELLANEOUS IMPROVEMENTS				

Route / Street	Location	Improvements	Est. Cost	County	MYI	P Years
		TAMP Category			Past	Current
VARIOUS	ON-CALL ENGINEERING  BRIDGE BUNDLING PROJECT	P.E. (PHASE I) P.E. (PHASE II) P.E. SOILS (PHASE I) P.E. SOILS (PHASE II)	\$1,000,000	VARIOUS	2	2024
		MISCELLANEOUS IMPROVEMENTS				
VARIOUS	ON-CALL ENGINEERING	P.E. (PHASE I) P.E. (PHASE II) P.E. SOILS (PHASE I) P.E. SOILS (PHASE II)	\$1,000,000	VARIOUS	2	2025-2029
	BRIDGE BUNDLING PROJECT	MISCELLANEOUS IMPROVEMENTS				
VARIOUS	ON-CALL ENGINEERING	CONSTRUCTION ENGINEERING	\$1,200,000	VARIOUS	2	2025-2029
	BRIDGE BUNDLING PROJECT					
		MISCELLANEOUS IMPROVEMENTS				
VARIOUS	BRIDGE DECK SEALING	BRIDGE DECK SEALING	\$350,000	DISTRICT-WIDE	6	2024
		PRESERVATION - BRIDGES				
VARIOUS	BRIDGE DECK SEALING	BRIDGE DECK SEALING	\$2,000,000	DISTRICT-WIDE	1	2025-2029
		PRESERVATION - BRIDGES				

Route / Street	Location	Improvements	Est. Cost	County	MYP Years
		TAMP Category			Past Current
VARIOUS	STRUCTURE PRESERVATION	MISCELLANEOUS	\$26,399,000	DISTRICT-WIDE	5 2025-2029
		PRESERVATION - BRIDGES			
VARIOUS	PAVEMENT PRESERVATION	SMART OVERLAY	\$26,398,000	DISTRICT-WIDE	5 2025-2029
		PRESERVATION - PAVEMENTS			
VARIOUS	MISCELLANEOUS LAND ACQUISITION	LAND ACQUISITION	\$100,000	DISTRICT-WIDE FULTON MCDONOUGH PEORIA	1 2024
		MISCELLANEOUS IMPROVEMENTS		TAZEWELL WOODFORD	
VARIOUS	ADA IMPROVEMENTS	ADA IMPROVEMENTS	\$200,000	DISTRICT-WIDE	6 2024
		MISCELLANEOUS IMPROVEMENTS			
VARIOUS	ADA IMPROVEMENTS	ADA IMPROVEMENTS	\$1,862,000	DISTRICT-WIDE	5 2025-2029
		MISCELLANEOUS IMPROVEMENTS			

Route / Street	Location	Improvements	Est. Cost	County	MYP Years
		TAMP Category			Past Current
VARIOUS	ON-CALL CONSTRUCTION INSPECTION	CONSTRUCTION ENGINEERING	\$7,000,000	DISTRICT-WIDE	2 <b>2024</b>
		MISCELLANEOUS IMPROVEMENTS			
VARIOUS	ON-CALL CONSTRUCTION INSPECTION	CONSTRUCTION ENGINEERING	\$10,700,000	DISTRICT-WIDE	3 2025-2029
		MISCELLANEOUS IMPROVEMENTS			
VARIOUS	ON-CALL ENGINEERING	P.E. (PHASE I) P.E. (PHASE II) P.E. SOILS (PHASE I)	\$14,000,000	DISTRICT-WIDE	2 2024
		MISCELLANEOUS IMPROVEMENTS			
VARIOUS	ON-CALL ENGINEERING	P.E. (PHASE I) P.E. (PHASE II) P.E. SOILS (PHASE I)	\$34,500,000	DISTRICT-WIDE	2 2025-2029
		MISCELLANEOUS IMPROVEMENTS			
VARIOUS	LOCAL ROADS CONSULTANT	P.E. PROJECT MANAGERS	\$500,000	DISTRICT-WIDE	1 2024
		MISCELLANEOUS IMPROVEMENTS			

Route / Street	Location	Improvements	Est. Cost	County	MYP	Years
		TAMP Category			Past	Current
VARIOUS	LOCAL ROADS CONSULTANT	P.E. PROJECT MANAGERS	\$750,000	DISTRICT-WIDE	1 2	2025-2029
		MISCELLANEOUS IMPROVEMENTS				
VARIOUS	MISCELLANEOUS SURVEY ENGINEERING	PRELIMINARY ENGINEERING P.E. SURVEYS (PHASE I) P.E. SURVEYS (PHASE II) P.E. SURVEYS (ROW)	\$3,000,000	DISTRICT-WIDE	2	2024
		MISCELLANEOUS IMPROVEMENTS				
VARIOUS	MISCELLANEOUS SURVEY ENGINEERING	PRELIMINARY ENGINEERING P.E. SURVEYS (PHASE I) P.E. SURVEYS (PHASE II) P.E. SURVEYS (ROW)	\$8,000,000	DISTRICT-WIDE	2 2	2025-2029
		MISCELLANEOUS IMPROVEMENTS				
VARIOUS	CONSULTANT MANAGERS - MATERIALS	CE QA/MATERIALS TESTING	\$1,000,000	DISTRICT-WIDE	2	2024
		MISCELLANEOUS IMPROVEMENTS				
VARIOUS	CONSULTANT MANAGERS - MATERIALS	CE QA/MATERIALS TESTING	\$4,000,000	DISTRICT-WIDE	2 2	2025-2029
		MISCELLANEOUS IMPROVEMENTS				

Route / Street	Location	Improvements	Est. Cost	County	MY	P Years
		TAMP Category			Past	Current
VARIOUS	ON CALL SOIL BORINGS	P.E. SOILS (PHASE I) P.E. SOILS (PHASE II)	\$500,000	DISTRICT-WIDE	2	2024
		MISCELLANEOUS IMPROVEMENTS				
VARIOUS	ON CALL SOIL BORINGS	P.E. SOILS (PHASE I) P.E. SOILS (PHASE II)	\$2,500,000	DISTRICT-WIDE	2	2025-2029
		MISCELLANEOUS IMPROVEMENTS				
VARIOUS	UTILITY ADJUSTMENTS	UTILITY ADJUSTMENT	\$50,000	DISTRICT-WIDE	1	2024
		MISCELLANEOUS IMPROVEMENTS				
VARIOUS	HIGHWAY SAFETY IMPROVEMENT PROGRAM PROJECTS	SAFETY IMPROVEMENTS	\$381,000	DISTRICT-WIDE	6	2024
		SAFETY				
VARIOUS	HIGHWAY SAFETY IMPROVEMENT PROGRAM PROJECTS	SAFETY IMPROVEMENTS	\$18,312,000	DISTRICT-WIDE	5	2025-2029
		SAFETY				

**DISTRICT 4** 

FY 2024-2027

**PROPOSED LOCAL PROJECTS** 

Route / Street	Location	Improvements	Est. Cost	County	MY	P Years
		TAMP Category			Pas	t Current
270TH ST JOHN LINE RD	AT HENDERSON CREEK S OF 30TH AVE	BRIDGE REPLACEMENT	\$1,020,000	MERCER	3	2024
		RECONSTRUCTION - BRIDGES				
AKRON RD	AT KICKAPOO CREEK 0.2 MI E OF ILL 91	BRIDGE REPLACEMENT	\$1,100,000	PEORIA	1	2025-2029
		RECONSTRUCTION - BRIDGES				
AVENUE F	AT BIG CREEK N OF W LOCUST ST IN CANTON	BRIDGE REPLACEMENT	\$1,500,000	FULTON	2	2025-2029
		RECONSTRUCTION - BRIDGES				
CAMP ST	AT RIVERSIDE DR IN EAST PEORIA	INTERSECTION IMPROVEMENT	\$2,420,000	TAZEWELL	4	2024
		SAFETY				
CANDY LN	E JACKSON ST TO GRANT ST IN MACOMB Miles = 0.77	RECONSTRUCTION	\$4,600,000	MCDONOUGH	7	2025-2029
		RECONSTRUCTION - PAVEMENTS				
CH 3 KEITHSBURG BLKTP	MERCER CO LINE TO 2450 N RD Miles = 5.69	RECONSTRUCTION	\$1,500,000	HENDERSON	2	2024
		RECONSTRUCTION - PAVEMENTS				

Route / Street	Location	Improvements	Est. Cost	County	MYP Years
	•	TAMP Category		•	Past Current
CH 4 KNOXVILLE RD	AT CAMP CREEK 1.5 MI N OF SWEDONA	P.E. (PHASE I) P.E. (PHASE II)	\$250,000	MERCER	3 2025-2029
		RECONSTRUCTION - BRIDGES			
CH 4 KNOXVILLE RD	AT CAMP CREEK 1.5 MI N OF SWEDONA	LAND ACQUISITION	\$30,000	MERCER	1 2025-2029
		RECONSTRUCTION - BRIDGES			
CH 4 KNOXVILLE RD	AT CAMP CREEK 1.5 MI N OF SWEDONA	BRIDGE REPLACEMENT	\$2,650,000	MERCER	5 2025-2029
		RECONSTRUCTION - BRIDGES			
CH 4 KNOXVILLE RD	AT CAMP CREEK 1.5 MI N OF SWEDONA	CONSTRUCTION ENGINEERING	\$200,000	MERCER	5 2025-2029
		RECONSTRUCTION - BRIDGES			
CH 6 WESTERN AVE	0.5 MI E OF 1000 E RD TO 2.5 MI W OF ILL 29 Miles = 1.34	RELOCATION	\$7,924,000	MARSHALL	7 2025-2029
		RECONSTRUCTION - PAVEMENTS			
CH 6 WESTERN AVE	0.5 MI E OF 1000 E RD TO 2.5 MI W OF ILL 29	CONSTRUCTION ENGINEERING	\$120,000	MARSHALL	7 2025-2029
		RECONSTRUCTION - PAVEMENTS			

Route / Street	Location	Improvements	Est. Cost	County	MYF	Years
		TAMP Category		•	Past	Current
I 7 5TH AVE	AT CEDAR CREEK 3.4 MI NE OF MONMOUTH	BRIDGE REPLACEMENT	\$650,000	WARREN	4 :	2025-2029
		RECONSTRUCTION - BRIDGES				
I 7 ERIDIAN RD	AT PANTHER CREEK & AT PANTHER CREEK OVERFLOW 3.5 MI S OF US 24	BRIDGE SUPERSTRUCTURE REPLACE	\$1,760,000	WOODFORD	5	2024
	ILLINOIS SPECIAL BRIDGE PROGRAM LOCAL PROJECT;	CONTINGENT UPON LOCAL AGENCY PROVIDING M	ATCHING FUNDS.			
		REHABILITATION - BRIDGES				
I 7 ERIDIAN RD	AT PANTHER CREEK & AT PANTHER CREEK OVERFLOW 3.5 MI S OF US 24	CONSTRUCTION ENGINEERING	\$211,000	WOODFORD	5	2024
	ILLINOIS SPECIAL BRIDGE PROGRAM LOCAL PROJECT;	CONTINGENT UPON LOCAL AGENCY PROVIDING M.	ATCHING FUNDS.			
		REHABILITATION - BRIDGES				
I 8 RLIN RD	AT CAMP CREEK N OF BELLINGHAM RD	BRIDGE REPLACEMENT	\$1,500,000	MCDONOUGH	2	2024
	ILLINOIS SPECIAL BRIDGE PROGRAM LOCAL PROJECT;	CONTINGENT UPON LOCAL AGENCY PROVIDING M.	ATCHING FUNDS.			
		RECONSTRUCTION - BRIDGES				
I 8 RLIN RD	AT CAMP CREEK N OF BELLINGHAM RD	CONSTRUCTION ENGINEERING	\$60,000	MCDONOUGH	1	2024
	ILLINOIS SPECIAL BRIDGE PROGRAM LOCAL PROJECT;	CONTINGENT UPON LOCAL AGENCY PROVIDING M	ATCHING FUNDS.			
		RECONSTRUCTION - BRIDGES				
		CONTINGENT UPON LOCAL AGENCY PROVIDING M	, ,	MCDONOUGH		1

Route / Street	Location	Improvements	Est. Cost	County	MYP Years
	•	TAMP Category		•	Past Current
CH 12	CH 7 TO US 150 Miles = 5.80	STANDARD OVERLAY	\$2,500,000	KNOX	5 2025-2029
		REHABILITATION - PAVEMENTS			
CH 13 MAIN ST 1800 E RD	AT W BRANCH PANTHER CREEK IN ROANOKE	BRIDGE REPLACEMENT	\$3,125,000	WOODFORD	4 2025-2029
1000 E NB	ILLINOIS SPECIAL BRIDGE PROGRAM LOCAL PROJECT; C	CONTINGENT UPON LOCAL AGENCY PROVIDING N	MATCHING FUNDS.		
		RECONSTRUCTION - BRIDGES			
CH 13 MAIN ST 1800 E RD	AT W BRANCH PANTHER CREEK IN ROANOKE	CONSTRUCTION ENGINEERING	\$251,000	WOODFORD	4 2025-2029
1000 E ND	ILLINOIS SPECIAL BRIDGE PROGRAM LOCAL PROJECT; C	CONTINGENT UPON LOCAL AGENCY PROVIDING N	MATCHING FUNDS.		
		RECONSTRUCTION - BRIDGES			
CH 13 ROANOKE BLKTP	ROANOKE SCL TO 1300 N RD Miles = 0.70	WIDENING EXISTING PAVEMENT STANDARD OVERLAY	\$1,200,000	WOODFORD	1 2025-2029
		REHABILITATION - PAVEMENTS			
CH 13 ROANOKE BLKTP	ROANOKE SCL TO 1300 N RD	CONSTRUCTION ENGINEERING	\$116,000	WOODFORD	1 2025-2029
		REHABILITATION - PAVEMENTS			

Route / Street	Location	Improvements	Est. Cost	County	MYP Years
	-	TAMP Category			Past Current
CH 15	MCDONOUGH CO LINE TO ILL 9 Miles = 5.64	RECONSTRUCTION	\$3,000,000	FULTON	3 2024
		RECONSTRUCTION - PAVEMENTS			
CH 15	MCDONOUGH CO LINE TO ILL 9	CONSTRUCTION ENGINEERING	\$140,000	FULTON	3 2024
		RECONSTRUCTION - PAVEMENTS			
CH 16 KEITHSBURG BLKTP	ECL OF KEITHSBURG TO WCL OF SEATON Miles = 7.00	CHIP SEAL-A2	\$500,000	MERCER	1 2024
		PRESERVATION - PAVEMENTS			
CH 16 BOTTOM RD	ILL 89 TO LA SALLE CO LINE Miles = 1.92	RECONSTRUCTION	\$1,156,000	PUTNAM	2 2025-2029
		RECONSTRUCTION - PAVEMENTS			
CH 16 BOTTOM RD	ILL 89 TO LA SALLE CO LINE	CONSTRUCTION ENGINEERING	\$115,000	PUTNAM	2 2025-2029
		RECONSTRUCTION - PAVEMENTS			
CH 22 ALEXIS BLKTP	AT TOMS CREEK 0.5 MI N OF WARREN CO LINE	BRIDGE REPLACEMENT	\$1,000,000	MERCER	3 2024
		RECONSTRUCTION - BRIDGES			

Route / Street	Location	Improvements	Est. Cost	County	MYP Year	rs
	-	TAMP Category		•	Past Curre	rent
CH 22 ALEXIS BLKTP	AT TOMS CREEK 0.5 MI N OF WARREN CO LINE	CONSTRUCTION ENGINEERING	\$100,000	MERCER	3 <b>202</b> 4	!4
		RECONSTRUCTION - BRIDGES				
CH 22	AT BIG CREEK 0.1 MI N OF ST DAVID	P.E. (PHASE I)	\$160,000	FULTON	1 2024	!4
		RECONSTRUCTION - BRIDGES				
CH 22	AT BIG CREEK 0.1 MI N OF ST DAVID	BRIDGE REPLACEMENT	\$2,000,000	FULTON	1 2025-2	2029
		RECONSTRUCTION - BRIDGES				
CH 22	AT BIG CREEK 0.1 MI N OF ST DAVID	CONSTRUCTION ENGINEERING	\$160,000	FULTON	1 2025-2	2029
		RECONSTRUCTION - BRIDGES				
CH 22 MULLER RD	E OF PINECREST DR IN EAST PEORIA TO W OF JAY AVE IN MORTON Miles = 3.00	STANDARD OVERLAY WIDENING EXISTING PAVEMENT	\$7,120,000	TAZEWELL	2 2025-2	2029
		REHABILITATION - PAVEMENTS				
CH 22 MULLER RD	E OF PINECREST DR IN EAST PEORIA TO W OF JAY AVE IN MORTON	CONSTRUCTION ENGINEERING	\$96,000	TAZEWELL	2 2025-2	2029
		REHABILITATION - PAVEMENTS				

Route / Street	Location	Improvements	Est. Cost	County	MY	P Years
		TAMP Category			Pas	t Current
CH 26 CH 25	GALESBURG SCL TO W POINT DR Miles = 4.46	RECONSTRUCTION	\$2,000,000	KNOX	2	2025-2029
		RECONSTRUCTION - PAVEMENTS				
CH 35R DUNCAN RD	AT SPOON RIVER BRANCH 2.5 MI N OF ILL 90	BRIDGE SUPERSTRUCTURE REPLACE	\$1,000,000	PEORIA	2	2024
		REHABILITATION - BRIDGES				
CH 46R MAXWELL RD	OVER C&NW RR 0.2 MI S OF ILL 116	BRIDGE REPLACEMENT	\$3,875,000	PEORIA	5	2024
	ILLINOIS SPECIAL BRIDGE PROGRAM LOCAL PROJECT; CO	ONTINGENT UPON JOINT FUNDING AGREEMENT I	BETWEEN IDOT, RAILRO	DAD AND LOCAL AGENCY.		
		RECONSTRUCTION - BRIDGES				
CH 46R MAXWELL RD	OVER C&NW RR 0.2 MI S OF ILL 116	CONSTRUCTION ENGINEERING	\$168,000	PEORIA	5	2024
	ILLINOIS SPECIAL BRIDGE PROGRAM LOCAL PROJECT; CO	ONTINGENT UPON JOINT FUNDING AGREEMENT	BETWEEN IDOT, RAILRO	DAD AND LOCAL AGENCY.		
		RECONSTRUCTION - BRIDGES				
CH 46R MAXWELL RD	W FAUBER RD TO MIDDLE RD Miles = 0.73	RECONSTRUCTION	\$5,500,000	PEORIA	4	2025-2029
		RECONSTRUCTION - PAVEMENTS				

Route / Street	Location	Improvements	Est. Cost	County	MYF	Years
		TAMP Category			Past	Current
GLASFORD-CANTON RD	AT E BRANCH COPPERAS CREEK 0.5 MI NW OF SRAGUE RD	BRIDGE NEW DECK	\$1,400,000	PEORIA	1 2	2025-2029
		REHABILITATION - BRIDGES				
ILL 9 COURT ST	8TH ST TO STADIUM DR IN PEKIN Miles = 1.10	RECONSTRUCTION	\$9,700,000	TAZEWELL	1 2	2025-2029
		RECONSTRUCTION - PAVEMENTS				
ILL 9 COURT ST	STADIUM DR TO HILLTOP DR IN PEKIN Miles = 0.86	RECONSTRUCTION	\$9,120,000	TAZEWELL	3	2024
		RECONSTRUCTION - PAVEMENTS				
LINN ST	MAIN ST TO 5TH AVE IN CANTON Miles = 0.41	STANDARD OVERLAY CURB AND GUTTER DRAINAGE SIDEWALKS	\$840,000	FULTON	1	2024
		REHABILITATION - PAVEMENTS				
NORTHMOOR RD	AT UNIVERSITY ST IN PEORIA	INTERSECTION RECONSTN	\$5,600,000	PEORIA	1 2	2025-2029
		RECONSTRUCTION - PAVEMENTS				
PIONEER PKWY	AT UNIVERSITY ST IN PEORIA	INTERSECTION RECONSTN	\$5,316,000	PEORIA	3	2024
		RECONSTRUCTION - PAVEMENTS				

Route / Street	Location	Improvements	Est. Cost	County	MYP Years
		TAMP Category			Past Current
S DETROIT AVE	0.3 MI S OF W JEFFERSON ST TO MAIN ST IN MORTON Miles = 1.23	STANDARD OVERLAY	\$900,000	TAZEWELL	3 <b>2024</b>
		REHABILITATION - PAVEMENTS			
TR 76 SNAG CREEK RD	AT SNAG CREEK S OF PLEASANT VIEW RD	BRIDGE REPLACEMENT	\$1,088,000	MARSHALL	1 2025-2029
	ILLINOIS SPECIAL BRIDGE PROGRAM LOCAL PROJECT; G	CONTINGENT UPON LOCAL AGENCY PROVIDING I	NATCHING FUNDS.		
		RECONSTRUCTION - BRIDGES			
TR 76 SNAG CREEK RD	AT SNAG CREEK S OF PLEASANT VIEW RD	CONSTRUCTION ENGINEERING	\$67,000	MARSHALL	1 2025-2029
	ILLINOIS SPECIAL BRIDGE PROGRAM LOCAL PROJECT; (	CONTINGENT UPON LOCAL AGENCY PROVIDING I	NATCHING FUNDS.		
		RECONSTRUCTION - BRIDGES			
TR 141 FURROW RD	AT LOST CREEK 0.6 MI W OF TOWERLINE RD	BRIDGE REPLACEMENT	\$1,700,000	TAZEWELL	2 2025-2029
		RECONSTRUCTION - BRIDGES			
TR 141 FURROW RD	AT LOST CREEK 0.6 MI W OF TOWERLINE RD	CONSTRUCTION ENGINEERING	\$64,000	TAZEWELL	2 2025-2029
		RECONSTRUCTION - BRIDGES			

# **Local Highways**

Route / Street	Location	Improvements	Est. Cost	County	MY	P Years
		TAMP Category			Past	t Current
VARIOUS	VARIOUS LOCATIONS IN MERCER CO	CHIP SEAL-A2	\$1,220,000	MERCER	1	2025-2029
		PRESERVATION - PAVEMENTS				
VARIOUS	VARIOUS LOCATIONS IN HENDERSON CO	CHIP SEAL-A1 CHIP SEAL-A2	\$150,000	HENDERSON	2	2024
		PRESERVATION - PAVEMENTS				
VARIOUS	VARIOUS LOCATIONS IN HENDERSON CO	CRACK & JOINT SEALING CHIP SEAL-A1	\$304,000	HENDERSON	1	2024
		PRESERVATION - PAVEMENTS				
VARIOUS	VARIOUS LOCATIONS IN WARREN CO	CHIP SEAL-A3	\$480,000	WARREN	2	2024
		PRESERVATION - PAVEMENTS				
VARIOUS	VARIOUS LOCATIONS IN MCDONOUGH CO	CHIP SEAL-A2	\$1,200,000	MCDONOUGH	1	2024
		PRESERVATION - PAVEMENTS				
VARIOUS	VARIOUS LOCATIONS IN MCDONOUGH CO	CHIP SEAL-A2	\$1,500,000	MCDONOUGH	1	2025-2029
		PRESERVATION - PAVEMENTS				

# **Local Highways**

Route / Street	Location	Improvements	Est. Cost	County	MYP Years
		TAMP Category			Past Current
W CARL SANDBURG DR	HENDERSON ST (US 150) TO N BROAD ST IN GALESBURG Miles = 0.75	DESIGNED OVERLAY	\$1,100,000	KNOX	2 <b>2024</b>
		REHABILITATION - PAVEMENTS			
W HARLEM AVE	US 34 TO N MAIN ST IN MONMOUTH	P.E. (PHASE II)	\$34,000	WARREN	1 2024
		DECONSTRUCTION DAVEMENTS			
		RECONSTRUCTION - PAVEMENTS			
W HARLEM AVE	US 34 TO N MAIN ST IN MONMOUTH Miles = 0.77	RECONSTRUCTION	\$3,648,000	WARREN	6 2025-2029
		RECONSTRUCTION - PAVEMENTS			
WASHINGTON ST	MAIN ST TO DIVISION AVE IN EAST PEORIA	STANDARD OVERLAY	\$455,000	TAZEWELL	3 2024
WASHINGTON ST	Miles = 0.41	STANDARD OVERLAT	<b>Ψ455,000</b>	IAZEWELL	3 2024
		REHABILITATION - PAVEMENTS			

# **DISTRICT OVERVIEW** FY 2024-2029



# **DISTRICT 5**



**1,296** MILES OF HIGHWAYS



681 BRIDGES



9.4 MILLION
MILES OF TRAVEL
DAILY



\$756 MILLION FOR IMPROVEMENTS DURING FY 2024-2029

# MAJOR DISTRICT HIGHWAY PROJECTS BY COUNTY

#### **CHAMPAIGN**

- **U.S. 150:** \$15.6 million for resurfacing and widening 1.6 miles and other improvements from I-74 interchange to Illinois 10 in Champaign.
- I-72: \$13.5 million for bridge replacement over I-57 west of Champaign.
- U.S. 45: \$10.6 million for resurfacing 3 miles from Springfield Avenue in Champaign to Curtis Road in Savoy.

#### **DEWITT**

• **U.S. 51:** \$13 million for resurfacing 10.9 miles from the McLean County line to the Macon County line.

#### **DOUGLAS & CHAMPAIGN**

• I-57: \$64.1 million for resurfacing on 24.3 miles from the Coles County line to Sadorus Road.

# DeWitt Champaign Vermilion Douglas Edgar

#### **DOUGLAS & EDGAR**

Illinois 133: \$20.7 million for resurfacing 26.4 miles from I-57 in Arcola to Illinois 16 in Paris.

#### **EDGAR**

• U.S. 150/Illinois 1: \$17.5 million for resurfacing 6.5 miles, ADA improvements and guardrail work from Moss Road north of Paris to Gibson Drive south of Paris.

#### **MCLEAN**

- Illinois 9/U.S. 150/U.S. 51 Business: \$58.6 million for reconstruction of 1.3 miles, resurfacing on 6.2 miles, ADA improvements, curb and gutter, traffic signal replacement and bridge deck repairs from Martin Luther King Drive to Carnahan Drive.
- **I-74:** \$21 million for resurfacing 10 miles, including ramps, from Township Road 90 south of Carlock to I-55 north of Normal.
- U.S. 51 Business: \$25.5 million for resurfacing and widening of 5.1 miles, ADA improvements and traffic signal modernization from Gregory Street/Bowles Street in Normal to Olive Street in Bloomington.

#### **VERMILION**

• I-74: \$30 million for resurfacing on 7.2 miles, ramp repairs, bridge replacements, bridge deck overlay and other improvements from US 150/Illinois 1 to the Indiana state line.



Route / Street	Location	Improvements	Est. Cost	County	MYP Years
		TAMP Category			Past Current
I 39 US 51	AT CH 8 1 MI S OF WOODFORD CO LINE; AT TR 157A 2.5 MI N OF I-55; AT US 51 BUS 0.2 MI W OF OLD US 51 (ALL OVERHEAD)	BRIDGE DECK OVERLAY	\$4,500,000	MCLEAN	1 2025-2029
		PRESERVATION - BRIDGES			
I 39 US 51	AT I-55 (OVERHEAD) 0.4 MI W OF US 51 BUS; I-39 RAMP (SB) TO I-55 (SB) 0.1 MI N OF I-55; AT NORTHTOWN RD (TR 201B) (OVERHEAD) 0.5 MI N OF I-55	BRIDGE DECK OVERLAY	\$4,000,000	MCLEAN	2 2025-2029
		PRESERVATION - BRIDGES	1		
	'		1		
I 55	AT US 136 E OF MCLEAN	BRIDGE NEW DECK	\$4,000,000	MCLEAN	2 2025-2029
		REHABILITATION - BRIDGES	]	Structure Information	
			_	<u>Str Number AADT</u> 0570154 11,150	Truck Pct NHS 33 Y
				0570155 11,150	33 Y
I 55	AT TIMBER CREEK 1 MI N OF FUNKS GROVE	BRIDGE DECK OVERLAY BRIDGE REPAIR	\$2,500,000	MCLEAN	2 2025-2029
		PRESERVATION - BRIDGES			
I 55	1.8 MI S OF SHIRLEY TO I-55/74 INTCHG SW OF BLOOMINGTON Miles = 3.83	STANDARD OVERLAY	\$5,750,000	MCLEAN	5 2025-2029
Roadway Information		REHABILITATION - PAVEMENTS			
Miles AADT Tru 3.83 22,223	uck Pct NHS 33.8 Y				

Route / St	reet Location	Improvements	Est. Cost	County	MYP Years
		TAMP Category			Past Current
I 55	AT TOWANDA AVE (OVERHEAD) 1.7 MI E OF US 51	BRIDGE REPLACEMENT	\$6,500,000	MCLEAN	3 2025-2029
		RECONSTRUCTION - BRIDGES		Structure Information Str Number AADT	Truck Pct NHS
				0570118 2,750	3 N
I 55	AT CH 29 (OVERHEAD) 0.5 MI N OF TOWANDA & AT MONEY CREEK 1.5 MI NE OF TOWANDA	BRIDGE DECK OVERLAY	\$4,300,000	MCLEAN	3 2025-2029
		PRESERVATION - BRIDGES			
I 55	AT MACKINAW RIVER 2 MI SW OF LEXINGTON & AT TURKEY CREEK 1.5 MI SW OF LEXINGTON	BRIDGE DECK OVERLAY	\$5,400,000	MCLEAN	2 2025-2029
		PRESERVATION - BRIDGES			
l 55	AT CH 8 (OVERHEAD) 1 MI W OF LEXINGTON	BRIDGE DECK OVERLAY	\$2,200,000	MCLEAN	3 2025-2029
		PRESERVATION - BRIDGES			
I 57	COLES CO LINE TO 0.3 MI N OF US 36 Miles = 12.20	DESIGNED OVERLAY	\$38,000,000	DOUGLAS	5 <b>2024</b>
Roadway Info	rmation	REHABILITATION - PAVEMENTS			
Miles AAD 10.54 22,0					

Route / Street	Location	Improvements	Est. Cost	County	MY	P Years
•	•	TAMP Category		•	Pas	Current
I 57	COLES CO LINE TO 0.3 MI N OF US 36 (VARIOUS STRUCTURES)	BRIDGE DECK OVERLAY	\$5,000,000	DOUGLAS	2	2025-2029
		PRESERVATION - BRIDGES				
I 57	0.3 MI N OF US 36 TO S OF SADORUS RD	DESIGNED OVERLAY	\$21,080,000	DOUGLAS	4	2025-2029
1 57	Miles = 12.09	DESIGNED OVERLAT	\$21,000,000	CHAMPAIGN	4	2023-2029
Roadway Informat	ion	REHABILITATION - PAVEMENTS				
Miles AADT 6.44 25,507	Truck Pct NHS 33.6 Y					
5.65 24,900	34.2 Y					
I 57	AT KIRBY AVE (OVERHEAD) W OF CHAMPAIGN	BRIDGE REPLACEMENT	\$6,800,000	CHAMPAIGN	9	2025-2029
		RECONSTRUCTION - BRIDGES		Structure Information Str Number AADT	Truck I	Pct NHS
				0100103 8,250	2	N
I 57	AT KIRBY AVE (OVERHEAD) W OF CHAMPAIGN	LAND ACQUISITION	\$50,000	CHAMPAIGN	5	2024
		RECONSTRUCTION - BRIDGES				

Route / Street	Location	Improvements	Est. Cost	County	MYP Years
	·	TAMP Category			Past Current
I 57	AT KIRBY AVE (OVERHEAD) W OF CHAMPAIGN	UTILITY ADJUSTMENT	\$500,000	CHAMPAIGN	5 <b>2024</b>
		RECONSTRUCTION - BRIDGES			
I 57	AT CR 2500N (OVERHEAD) W OF THOMASBORO	BRIDGE REPLACEMENT	\$4,000,000	CHAMPAIGN	6 2025-2029
		RECONSTRUCTION - BRIDGES		Structure Information	
				<u>Str Number AADT</u> 0100156 1,150	Truck Pct NHS 6 N
				0100130 1,130	0 11
I 57	AT STREAM 0.3 MI S OF LUDLOW; AT STREAM 3.5 MI N OF US 136 AT RANTOUL	CULVERT REPLACEMENT	\$5,000,000	CHAMPAIGN	1 2025-2029
		MISCELLANEOUS IMPROVEMENTS			
I 72	OVER NS RR N OF MONTICELLO	BRIDGE SUPERSTRUCTURE REPLACE	\$8,000,000	PIATT	14 2025-2029
		REHABILITATION - BRIDGES		Structure Information	
				Str Number AADT	Truck Pct NHS
				0740069 5,850 0740070 5,850	26 Y 26 Y
1 72	OVER NS RR N OF MONTICELLO	LAND ACQUISITION	\$50,000	PIATT	1 2024
		REHABILITATION - BRIDGES			

	TAMP Cotomorus			MYP Years
	TAMP Category			Past Current
OVER I-57 W OF CHAMPAIGN	BRIDGE REPLACEMENT	\$13,500,000	CHAMPAIGN	5 <b>2024</b>
	RECONSTRUCTION - BRIDGES		Structure Information Str Number AADT	Truck Pct NHS
			0100034 7,750 0100035 7,750	19 Y 19 Y
AT STALEY RD W OF CHAMPAIGN	BRIDGE REPLACEMENT	\$6,500,000	CHAMPAIGN	14 2025-2029
	RECONSTRUCTION - BRIDGES		Structure Information Str Number AADT 0100168 7,150	Truck Pct NHS 10 N
AT WHITE HEATH RD (OVERHEAD) 4.3 MI W OF CHAMPAIGN CO LINE	BRIDGE REPLACEMENT	\$4,000,000	PIATT	13 2025-2029
	RECONSTRUCTION - BRIDGES		Structure Information Str Number AADT	Truck Pct NHS
			0740026 925	3 N
0.3 MI W OF TR 90 (725 E RD) S OF CARLOCK TO I-55 N OF NORMAL (INCLUDING RAMPS) Miles = 9.96	DESIGNED OVERLAY	\$21,000,000	MCLEAN	6 2025-2029
	REHABILITATION - PAVEMENTS			
9.2 Y				
AT US 150 (OVERHEAD) NW OF NORMAL	BRIDGE DECK OVERLAY	\$3,000,000	MCLEAN	1 2025-2029
	PRESERVATION - BRIDGES			
	AT STALEY RD W OF CHAMPAIGN  AT WHITE HEATH RD (OVERHEAD) 4.3 MI W OF CHAMPAIGN CO LINE  0.3 MI W OF TR 90 (725 E RD) S OF CARLOCK TO I-55 N OF NORMAL (INCLUDING RAMPS) Miles = 9.96  K PCL NHS 9.2 Y	AT STALEY RD W OF CHAMPAIGN  BRIDGE REPLACEMENT  RECONSTRUCTION - BRIDGES  AT WHITE HEATH RD (OVERHEAD) 4.3 MI W OF CHAMPAIGN CO LINE  BRIDGE REPLACEMENT  RECONSTRUCTION - BRIDGES  0.3 MI W OF TR 90 (725 E RD) S OF CARLOCK TO I-55 N OF NORMAL (INCLUDING RAMPS) Miles = 9.96  REHABILITATION - PAVEMENTS  AT US 150 (OVERHEAD) NW OF NORMAL  BRIDGE DECK OVERLAY	AT STALEY RD W OF CHAMPAIGN  BRIDGE REPLACEMENT \$6,500,000  RECONSTRUCTION - BRIDGES  AT WHITE HEATH RD (OVERHEAD) 4.3 MI W OF CHAMPAIGN CO LINE  BRIDGE REPLACEMENT \$4,000,000  RECONSTRUCTION - BRIDGES  0.3 MI W OF TR 90 (725 E RD) S OF CARLOCK TO I-55 N OF NORMAL (INCLUDING RAMPS) Miles = 9.96  REHABILITATION - PAVEMENTS  REHABILITATION - PAVEMENTS  32 Y  BRIDGE DECK OVERLAY \$3,000,000	RECONSTRUCTION - BRIDGES   Structure Information   Str Number   AADT   0100034   7,750   0100035   7,750   0100035   7,750   0100035   7,750   0100035   7,750   0100035   7,750   0100035   7,750   0100035   7,750   0100035   7,750   0100035   7,750   0100035   7,750   0100036   01000

4 MI E OF US 51 BUS S OF BLOOMINGTON TO CH 36	TAMP Category			Past Curi
4 MLE OF US 51 BUS S OF BLOOMINGTON TO CH 36				
00 N RD) AT DOWNS iles = 8.64	STANDARD OVERLAY	\$13,000,000	MCLEAN	5 2025-2
	REHABILITATION - PAVEMENTS			
NHS Y				
Г CH 29, CH 30 & CH 36 (ALL OVERHEAD) E OF US	BRIDGE NEW DECK	\$7,300,000	MCLEAN	5 2025-2
	REHABILITATION - BRIDGES		Structure Information	Truck Dot NI
				Truck Pct NI 9
			0570122 1,450	7
			0570124 775	10
CLEAN CO LINE TO PIATT CO LINE iles = 5.18	DESIGNED OVERLAY	\$10,500,000	DEWITT	2 2025-2
	REHABILITATION - PAVEMENTS			
NHS Y				
Γ ILL 54 (OVERHEAD) AT FARMER CITY	BRIDGE SUPERSTRUCTURE REPLACE	\$8,400,000	DEWITT	5 2025-2
ILLINOIS SPECIAL BRIDGE PROGRAM PROJECT.				
	REHABILITATION - BRIDGES		Structure Information	Tours Dat NI
			0200034 3,550	Truck Pct Ni 12
TTR 30C (OVERHEAD) W OF MAHOMET	BRIDGE DECK OVERLAY BRIDGE REPAIR	\$1,000,000	CHAMPAIGN	4 2025-2
]	PRESERVATION - BRIDGES			
T I	CLEAN CO LINE TO PIATT CO LINE iles = 5.18  NHS Y  TILL 54 (OVERHEAD) AT FARMER CITY  ILLINOIS SPECIAL BRIDGE PROGRAM PROJECT.	NHS Y  CH 29, CH 30 & CH 36 (ALL OVERHEAD) E OF US  REHABILITATION - BRIDGES  CLEAN CO LINE TO PIATT CO LINE lies = 5.18  REHABILITATION - PAVEMENTS  NHS Y  FILL 54 (OVERHEAD) AT FARMER CITY  BRIDGE SUPERSTRUCTURE REPLACE  ILLINOIS SPECIAL BRIDGE PROGRAM PROJECT.  REHABILITATION - BRIDGES  T TR 30C (OVERHEAD) W OF MAHOMET  BRIDGE DECK OVERLAY BRIDGE REPAIR	NHS Y  CH 29, CH 30 & CH 36 (ALL OVERHEAD) E OF US  REHABILITATION - BRIDGES  CLEAN CO LINE TO PIATT CO LINE BESIGNED OVERLAY S10,500,000  REHABILITATION - PAVEMENTS  NHS Y  FILL 54 (OVERHEAD) AT FARMER CITY BRIDGE SUPERSTRUCTURE REPLACE \$8,400,000  ILLINOIS SPECIAL BRIDGE PROGRAM PROJECT.  REHABILITATION - BRIDGES  FTR 30C (OVERHEAD) W OF MAHOMET BRIDGE DECK OVERLAY BRIDGE REPAIR \$1,000,000	NHS   Y

Route / Street	Location	Improvements	Est. Cost	County	MYP Years
		TAMP Category			Past Current
I 74	PROSPECT AVE TO UNIVERSITY AVE IN URBANA	P.E. (PHASE I) P.E. (PHASE II)	\$10,000,000	CHAMPAIGN	1 2025-2029
	DATA DRIVEN DECISIONS PROJECT				
		RECONSTRUCTION - PAVEMENTS			
I 74	AT SALINE BRANCH 0.2 MI W OF US 45 & AT US 45 N OF URBANA  ILLINOIS SPECIAL BRIDGE PROGRAM PROJECT.	BRIDGE DECK OVERLAY BRIDGE REPAIR	\$4,000,000	CHAMPAIGN	4 2025-2029
		PRESERVATION - BRIDGES			
I 74	AT COTTONWOOD RD (OVERHEAD) 1 MI E OF HIGH CROSS RD	BRIDGE REPLACEMENT	\$3,500,000	CHAMPAIGN	1 2025-2029
		RECONSTRUCTION - BRIDGES		Structure Information	
				Str Number         AADT           0100177         525	Truck Pct NHS 6 N
l 74	AT CR 2000E (OVERHEAD) 2 MI W OF ST JOSEPH	BRIDGE REMOVAL/DEMOLITION	\$1,750,000	CHAMPAIGN	6 2025-2029
		MISCELLANEOUS IMPROVEMENTS			
1 74	STONY CREEK 2.4 MI E OF ILL 49	BRIDGE REPLACEMENT	\$6,100,000	VERMILION	5 2025-2029
		RECONSTRUCTION - BRIDGES		Structure Information Str Number AADT	Truck Pct NHS
				0920001 13,200	31 Y
				0920002 13,200	31 Y

Rout	te / Street	Location	Improvements	Est. Cost	County	MYP Years
			TAMP Category			Past Current
I 74		AT TR 102 (OVERHEAD) 2.1 MI NE OF MUNCIE	BRIDGE REPLACEMENT	\$3,500,000	VERMILION	4 2025-2029
			RECONSTRUCTION - BRIDGES		Structure Information Str Number AADT	Truck Pct NHS
					0920148 75	2 N
I 74		AT US 150 (OVERHEAD) W OF DANVILLE	BRIDGE REPLACEMENT	\$6,500,000	VERMILION	7 2025-2029
			RECONSTRUCTION - BRIDGES		Structure Information	
					<u>Str Number AADT</u> 0920051 4,400	Truck Pct NHS 6 Y
I 74		AT BATESTOWN RD (OVERHEAD) 0.5 MI W OF MIDDLE FORK VERMILION RIVER W OF DANVILLE	BRIDGE REPLACEMENT	\$6,500,000	VERMILION	2 2025-2029
			RECONSTRUCTION - BRIDGES		Structure Information	T
					<u>Str Number AADT</u> 0920099 1,050	Truck Pct NHS 5 N
I 74		0.4 MI E OF US 150 / ILL 1 AT TILTON TO INDIANA STATE LINE Miles = 7.24	DESIGNED OVERLAY UNDERDRAINS RAMP REPAIR	\$20,000,000	VERMILION	8 2025-2029
Roadwa	y Information		REHABILITATION - PAVEMENTS			
Miles 5.33	AADT Truck 22,410 35	Pct NHS 5.8 Y				
0.18		3.6 Y				
0.27	4,804 22					
l 74		AT PERRYSVILLE RD & BOWMAN AVE (OVERHEAD) IN DANVILLE	BRIDGE REMOVAL/DEMOLITION BRIDGE WIDENING	\$2,500,000	VERMILION	12 2025-2029
			MISCELLANEOUS IMPROVEMENTS			

Route / Street	Location	Improvements	Est. Cost	County	MYP	Years
		TAMP Category			Past	Current
I 74	OVER GRIFFIN ST & STONY CREEK IN DANVILLE	BRIDGE REPLACEMENT BRIDGE DECK OVERLAY	\$7,500,000	VERMILION	8	2024
		RECONSTRUCTION - BRIDGES		Structure Information Str Number AADT	Truck Po	ct NHS
				0920016 10,550	37	Y
				0920017 10,550	37	Υ
US 24	AT INTERMITTENT STREAM 0.9 MI W OF I-55 W OF CHENOA	BRIDGE REPLACEMENT	\$2,800,000	MCLEAN	14 2	2025-2029
	ILLINOIS SPECIAL BRIDGE PROGRAM PROJECT.					
		RECONSTRUCTION - BRIDGES		Structure Information		
	L			Str Number AADT	Truck Po	
				0570070 3,200	24	Υ
US 24	0.4 MI E OF GRANT ST IN CHENOA TO LIVINGSTON CO LINE Miles = 6.79	STANDARD OVERLAY	\$4,900,000	MCLEAN	5	2024
Roadway Information		REHABILITATION - PAVEMENTS				
	<u>ck Pct NHS</u> 18.6 Y					
US 24	AT INTERMITTENT STREAM 0.5 MI E OF CHENOA ECL	BRIDGE REPLACEMENT	\$2,600,000	MCLEAN	8	2024
	ILLINOIS SPECIAL BRIDGE PROGRAM PROJECT.					
	ILLINOIS SPECIAL BRIDGE PROGRAM PROJECT.	RECONSTRUCTION - BRIDGES	ı	Structure Information		
	L	RECONSTRUCTION - BRIDGES		Str Number AADT	Truck Po	ct NHS
				0570071 4,600	17	Υ
US 24	AT ROOKS CREEK 3 MI E OF CHENOA CEMETERY RD	BRIDGE JOINT REPLACE/REPAIR BRIDGE DECK REPAIRS	\$400,000	MCLEAN	2	2024
		PRESERVATION - BRIDGES				

Route / Street	Location	Improvements	Est. Cost	County	MYP Years
		TAMP Category			Past Current
US 36	AT HAYES BRANCH DITCH 0.6 MI E OF I-57 E OF TUSCOLA; AT EMBARRAS RIVER W OF CAMARGO	BRIDGE DECK OVERLAY	\$1,500,000	DOUGLAS	4 2025-2029
		PRESERVATION - BRIDGES			
US 45 NEIL ST	SPRINGFIELD AVE IN CHAMPAIGN TO CURTIS RD IN SAVOY Miles = 3.04	STANDARD OVERLAY ADA IMPROVEMENTS TRAF SIGNAL MODERNIZATION	\$10,500,000	CHAMPAIGN	8 2024
Roadway Information	on	REHABILITATION - PAVEMENTS	]		
	Truck Pct NHS 2.9 Y		1		
US 45 NEIL ST	SPRINGFIELD AVE IN CHAMPAIGN TO CURTIS RD IN SAVOY	UTILITY ADJUSTMENT	\$80,000	CHAMPAIGN	1 2024
		REHABILITATION - PAVEMENTS			
US 45	0.1 MI N OF I-57 AT PESOTUM TO US 36 AT TUSCOLA Miles = 8.27	DESIGNED OVERLAY	\$7,300,000	CHAMPAIGN DOUGLAS	5 2025-2029
Roadway Information Miles AADT 0.08 3,300	on Truck Pct NHS 8.2 Y	REHABILITATION - PAVEMENTS			
2.05 3,300	8.2 N				
6.14 3,173	10.4 N				
0.12 3,650	8.2 Y				

Route / Street	Location	Improvements	Est. Cost	County	MYP Years
•	•	TAMP Category		•	Past Current
US 45	0.1 MI N OF I-57 AT PESOTUM TO US 36 AT TUSCOLA	CULVERT REPLACEMENT	\$6,450,000	CHAMPAIGN DOUGLAS	5 2025-2029
		MISCELLANEOUS IMPROVEMENTS			
			ı		
US 45	0.1 MI N OF I-57 AT PESOTUM TO US 36 AT TUSCOLA	BRIDGE DECK OVERLAY BRIDGE REPAIR	\$1,250,000	CHAMPAIGN DOUGLAS	1 2025-2029
		PRESERVATION - BRIDGES			
		TRESERVATION - BRIDGES			
US 45	0.1 MI N OF I-57 AT PESOTUM TO US 36 AT TUSCOLA	UTILITY ADJUSTMENT	\$500,000	CHAMPAIGN DOUGLAS	5 2024
		REHABILITATION - PAVEMENTS			
			•		
US 51	OVER PEDESTRIAN WALKWAY 1.9 MI S OF I-55 IN NORMAL	BRIDGE DECK OVERLAY	\$1,500,000	MCLEAN	2 2025-2029
		PRESERVATION - BRIDGES			
US 51	AT KICKAPOO CREEK 1 MI N OF US 136 & OVER US 136 AT HEYWORTH	BRIDGE DECK OVERLAY	\$4,500,000	MCLEAN	4 2025-2029
		PRESERVATION - BRIDGES			

Rou	te / Stree	t		Location	Improvements	Est. Cost	County	MYP Years
		•			TAMP Category			Past Current
US 51			CLEAN CC les = 10.91	LINE TO MACON CO LINE	DESIGNED OVERLAY	\$13,000,000	DEWITT	4 2025-2029
Roadwa Miles 0.26	ay Informa AADT 9,050	ntion Truck Pct 16.9	NHS Y		REHABILITATION - PAVEMENTS			
1.43	9,512	13.4	Υ					
0.03	9,650	12.4	Y					
2.59	9,378	11.8	Υ					
1.92	7,770	14.7	Υ					
0.93	7,181	16.6	Υ					
1.17	6,444	17.2	Υ					
0.88	7,755	15.7	Υ					
0.38	9,250	14.3	Υ					
0.67	9,250	14.3	Υ					
0.15	9,700	16.5	Υ					
0.50	9,700	16.5	Υ					
US 51 E	BUS	IN	REGORY S BLOOMIN les = 5.12	ST / BOWLES ST IN NORMAL TO OLIVE ST IGTON	DESIGNED OVERLAY WIDENING EXISTING PAVEMENT ADA IMPROVEMENTS TRAF SIGNAL MODERNIZATION	\$25,500,000	MCLEAN	5 2025-2029
Roadwa Miles 0.36	ay Informa AADT 23,400	ation Truck Pct 5.1	NHS Y		REHABILITATION - PAVEMENTS			
2.41	10,911	4.7	Y					
2.35	11,391	4.4	Υ					

Route / Street	Location	Improvements	Est. Cost	County	MYP Years
		TAMP Category			Past Current
US 51 BUS CENTER ST WOODLAWN AVE GRANT AVE	US 51 BYP (N) TO US 51 BYP (S) IN CLINTON Miles = 3.47	STANDARD OVERLAY ADA IMPROVEMENTS TRAF SIGNAL MODERNIZATION	\$4,500,000	DEWITT	8 2025-2029
Roadway Information		REHABILITATION - PAVEMENTS			
Miles AADT Truck P 0.68 2,850 3.5	e <u>ct NHS</u> 5 Y				
2.27 4,007 4.5	5 Y				
0.52 3,850 6.0	) Y				
	AT COON CREEK 0.2 MI S OF CLINTON & AT STREAM AT SCL OF CLINTON	BRIDGE DECK OVERLAY CULVERT REPLACEMENT	\$900,000	DEWITT	2 2025-2029
		PRESERVATION - BRIDGES			
	US 51 IN HEYWORTH TO US 150 Miles = 15.13	SMART OVERLAY STANDARD OVERLAY ADA IMPROVEMENTS	\$8,900,000	MCLEAN	5 <b>2024</b>
Roadway Information		PRESERVATION - PAVEMENTS			
Miles AADT Truck P			ı		
0.17 1,400 24.3					
1.10 1,400 24.3	B N				
US 136	US 51 IN HEYWORTH TO US 150	UTILITY ADJUSTMENT	\$30,000	MCLEAN	1 2024
		PRESERVATION - PAVEMENTS	]		

Route / Street	Location	Improvements	Est. Cost	County		P Years
		TAMP Category			Pas	t Current
US 136	ILL 54 TO CHAMPAIGN CO LINE Miles = 5.46	STANDARD OVERLAY	\$2,500,000	MCLEAN	4	2025-2029
Roadway Information Miles AADT Truck 5.46 1,387 15	Pct NHS 8 N	REHABILITATION - PAVEMENTS				
US 136	SHELLHOUSE DR TO 0.1 MI E OF SUNVIEW DR IN RANTOUL Miles = 1.76	DESIGNED OVERLAY MEDIAN REPAIR	\$4,000,000	CHAMPAIGN	2	2025-2029
Roadway Information	D	REHABILITATION - PAVEMENTS				
Miles AADT Truck 0.94 5,914 14	Pct NHS 1 N					
	.5 Y					
US 136	AT DITCH 0.6 & 2.2 MI E OF GIFFORD ECL	CULVERT REPLACEMENT	\$750,000	CHAMPAIGN	7	2024
		MISCELLANEOUS IMPROVEMENTS				
US 136	CHAMPAIGN CO LINE TO ILL 1 Miles = 14.46	STANDARD OVERLAY ADA IMPROVEMENTS	\$9,700,000	VERMILION	2	2025-2029
Roadway Information Miles AADT Truck 12.45 1,698 15	Pct NHS 8 N	REHABILITATION - PAVEMENTS				
2.01 1,700 11	8 N					
US 150 US 150 F	EMPIRE ST TO OAKLAND AVE & CLINTON ST TO HANNAH ST IN BLOOMINGTON	P.E. (PHASE I) P.E. (PHASE II)	\$1,000,000	MCLEAN	6	2025-2029
		REHABILITATION - PAVEMENTS				

Route / Street	Location	Improvements	Est. Cost	County	MY	P Years
		TAMP Category			Pas	t Current
MORRISEY AVE	OAKLAND AVE TO VETERANS PKWY IN BLOOMINGTON Miles = 1.08	DESIGNED OVERLAY ADA IMPROVEMENTS	\$8,300,000	MCLEAN	5	2024
	ct NHS	REHABILITATION - PAVEMENTS				
1.08 6,818 5.9	N					
	OAKLAND AVE TO VETERANS PKWY IN BLOOMINGTON	UTILITY ADJUSTMENT	\$110,000	MCLEAN	1	2024
		REHABILITATION - PAVEMENTS				
	0.1 MI SE OF DOWNS TO HEMLOCK ST IN LEROY Miles = 5.56	STANDARD OVERLAY	\$3,200,000	MCLEAN	2	2025-2029
Roadway Information		REHABILITATION - PAVEMENTS				
	ct NHS N		l			
	HEMLOCK ST IN LEROY TO DEWITT CO LINE Miles = 7.31	DESIGNED OVERLAY  NEW SHOULDERS  ADA IMPROVEMENTS	\$5,600,000	MCLEAN	9	2025-2029
Roadway Information		REHABILITATION - PAVEMENTS				
Miles         AADT         Truck Position           7.31         1,469         7.8						
US 150	HEMLOCK ST IN LEROY TO DEWITT CO LINE	P.E. (PHASE I) P.E. (PHASE II)	\$400,000	MCLEAN	1	2025-2029
		REHABILITATION - PAVEMENTS				

Route / Street	Location	Improvements	Est. Cost	County	MY	P Years
		TAMP Category			Pas	t Current
	WASHINGTON ST IN MANSFIELD TO S DIVISION ST IN MAHOMET Miles = 5.42	DESIGNED OVERLAY ADA IMPROVEMENTS	\$5,800,000	CHAMPAIGN PIATT	8	2025-2029
Roadway Information		REHABILITATION - PAVEMENTS	]			
Miles AADT Truck F 3.06 3,355 6.3	3 N		1			
2.36 1,957 8.4	4 N					
	AT STREAM 1.2 MI W OF TURKEY FARM RD IN MAHOMET & OVER N&W RR IN MANSFIELD	BRIDGE DECK OVERLAY BRIDGE REPAIR	\$250,000	CHAMPAIGN PIATT	8	2025-2029
		PRESERVATION - BRIDGES				
PROSPECT AVE	I-74 INTCHG TO ILL 10 (SPRINGFIELD AVE) IN CHAMPAIGN Miles = 1.58	STANDARD OVERLAY WIDENING EXISTING PAVEMENT INTERSECTION IMPROVEMENT TRAF SIGNAL MODERNIZATION	\$15,500,000	CHAMPAIGN	5	2025-2029
Roadway Information Miles AADT Truck F	Pct NHS	REHABILITATION - PAVEMENTS	]			
1.58 20,134 4.0	6 Y					
	I-74 INTCHG TO ILL 10 (SPRINGFIELD AVE) IN CHAMPAIGN	UTILITY ADJUSTMENT	\$100,000	CHAMPAIGN	5	2024
		REHABILITATION - PAVEMENTS				

Route / Street	Location	Improvements	Est. Cost	County	MYP Years
		TAMP Category			Past Curren
US 150 US 45	PROSPECT AVE TO WRIGHT ST IN CHAMPAIGN Miles = 1.52	DESIGNED OVERLAY ADA IMPROVEMENTS	\$3,000,000	CHAMPAIGN	8 2025-202
Roadway Information Miles AADT Truck F	Pct NHS	REHABILITATION - PAVEMENTS			
0.76 11,292 4.4					
0.76 9,379 3.	1 Y				
US 150 UNIVERSITY AVE	E OF N MAPLE ST TO ILL 130 (S) Miles = 0.99	STANDARD OVERLAY CULVERT EXTENSION	\$2,000,000	CHAMPAIGN	4 2025-202
Roadway Information		REHABILITATION - PAVEMENTS		Structure Information	
Miles AADT Truck F 0.99 10,480 6.4	P <u>ct_NHS</u> 4 Y			Str Number         AADT           0100210         11,200	Truck Pct NHS 7 Y
US 150 ILL 130	UNIVERSITY AVE TO ILL 130 (S) IN URBANA Miles = 1.15	DESIGNED OVERLAY ADA IMPROVEMENTS	\$1,400,000	CHAMPAIGN	2 2025-202
Roadway Information		REHABILITATION - PAVEMENTS			
	P <u>ct NHS</u> 0 N				
US 150 ILL 1	NCL OF RIDGE FARM TO US 36 Miles = 7.79	STANDARD OVERLAY ADA IMPROVEMENTS	\$4,700,000	VERMILION EDGAR	8 2025-202
Roadway Information		REHABILITATION - PAVEMENTS			
Miles AADT Truck F 6.25 2,304 14.0	P <u>ct NHS</u> 0 Y				
1.54 2,498 15.0					
US 150 ILL 1		P.E. (PHASE I) P.E. (PHASE II)	\$400,000	VERMILION EDGAR	1 2025-202
		REHABILITATION - PAVEMENTS			

Route / Street	Location	Improvements	Est. Cost	County	MYP Years
	•	TAMP Category			Past Current
US 150 ILL 1	MOSS RD TO 0.5 MI S OF GIBSON DR S OF PARIS Miles = 6.54	DESIGNED OVERLAY COLD MILLING GUARDRAIL ADA IMPROVEMENTS	\$17,000,000	EDGAR	14 2025-2029
Roadway Information		REHABILITATION - PAVEMENTS			
	<u>x Pct NHS</u> D.8 Y				
	5.9 Y				
US 150 ILL 1	MOSS RD TO 0.5 MI S OF GIBSON DR S OF PARIS	LAND ACQUISITION	\$500,000	EDGAR	4 2025-2029
		REHABILITATION - PAVEMENTS			
US 150	LOWER TERRE HAUTE RD IN PARIS TO 1800TH ST E OF PARIS (INCLUDING INT AT SULPHUR SPRINGS RD / COURT ST) Miles = 3.01	DESIGNED OVERLAY	\$5,400,000	EDGAR	2 2025-2029
	<u>x Pct NHS</u> 7.6 N	REHABILITATION - PAVEMENTS			
US 150	LOWER TERRE HAUTE RD IN PARIS TO 1800TH ST E OF PARIS (INCLUDING INT AT SULPHUR SPRINGS RD / COURT ST)	LAND ACQUISITION	\$100,000	EDGAR	2 <b>2024</b>
		REHABILITATION - PAVEMENTS			
US 150	LOWER TERRE HAUTE RD IN PARIS TO 1800TH ST E OF PARIS (INCLUDING INT AT SULPHUR SPRINGS RD / COURT ST)	UTILITY ADJUSTMENT	\$100,000	EDGAR	2 2024
		REHABILITATION - PAVEMENTS			

Route / Stree	et	Location	Improvements	Est. Cost	County		P Years
			TAMP Category			Pas	t Current
US 150		800TH ST E OF PARIS TO INDIANA STATE LINE files = 5.24	DESIGNED OVERLAY	\$7,000,000	EDGAR	8	2024
Roadway Informa Miles AADT	ation Truck Po	+ NHS	REHABILITATION - PAVEMENTS				
5.24 2,686	8.7	N N					
US 150	Δ	T VERMILION RD INT 3.9 MI E OF PARIS ECL	CULVERT REPLACEMENT	\$800,000	EDGAR	8	2024
			MISCELLANEOUS IMPROVEMENTS				
US 150	1	800TH ST E OF PARIS TO INDIANA STATE LINE	NEW SHOULDERS MILLED RUMBLE STRIP CULVERT EXTENSION	\$2,699,000	EDGAR	1	2024
			SAFETY				
US 150	C	OVER CNRL RR 2.8 MI E OF PARIS	BRIDGE SUPERSTRUCTURE REPLACE	\$4,500,000	EDGAR	5	2025-2029
			REHABILITATION - BRIDGES		Structure Information Str Number AADT	Truck I	Pct NHS
					0230014 3,150	7	N
ILL 1	1	.9 MI S OF HOOPESTON SCL	BRIDGE REPLACEMENT	\$1,500,000	VERMILION	5	2025-2029
			RECONSTRUCTION - BRIDGES		Structure Information Str Number AADT		Pct NHS
					0920032 4,550	10	Υ

Route / Street	Location	Improvements	Est. Cost	County	MYP '	
		TAMP Category			Past 0	Current
US 136	0.2 MI N OF LIBERTY LN TO VERMILION RIVER IN DANVILLE Miles = 4.19	STANDARD OVERLAY ADA IMPROVEMENTS	\$4,700,000	VERMILION	7 20	25-2029
Roadway InformationMilesAADTTruck F4.1918,9315.7	Pct NHS 1 Y	REHABILITATION - PAVEMENTS				
	0.2 MI N OF LIBERTY LN TO VERMILION RIVER IN DANVILLE	P.E. (PHASE I) P.E. (PHASE II)	\$400,000	VERMILION	1 20	25-2029
		RECONSTRUCTION - PAVEMENTS				
	TAZEWELL CO LINE TO ILL 122 Miles = 7.12	STANDARD OVERLAY	\$3,500,000	MCLEAN	4 20	25-2029
Roadway Information Miles AADT Truck F 7.12 1,887 10.7		REHABILITATION - PAVEMENTS				
ILL 9	AT 3.8 MI & 4.4 MI W OF DANVERS	CULVERT REPLACEMENT	\$1,000,000	MCLEAN	2 20	25-2029
		MISCELLANEOUS IMPROVEMENTS				
US 150	ILL 9: MARTIN LUTHER KING DR TO N HINSHAW AVE; N HINSHAW AVE: ILL 9 TO W MULBERRY ST; W LOCUST ST: N HINSHAW AVE TO WHITE OAK DR; WHITE OAK DR: W LOCUST ST TO ILL 9 (ALL IN BLOOMINGTON) Miles = 0.85	DESIGNED OVERLAY ADA IMPROVEMENTS TRAF SIGNAL REPLACEMENT	\$7,650,000	MCLEAN	9	2024
Roadway Information           Miles         AADT         Truck F           0.58         12,388         10.8	Pct NHS B Y	REHABILITATION - PAVEMENTS				

Route / Street	Location	Improvements	Est. Cost	County	MYP Years
		TAMP Category			Past Current
ILL 9 US 150	E OF I-74 TO ROYAL POINTE DR IN BLOOMINGTON	LAND ACQUISITION	\$75,000	MCLEAN	1 2024
		REHABILITATION - PAVEMENTS			
ILL 9 US 150	ILL 9: MARTIN LUTHER KING DR TO N HINSHAW AVE; N HINSHAW AVE: ILL 9 TO W MULBERRY ST; W LOCUST ST: N HINSHAW AVE TO WHITE OAK DR; WHITE OAK DR: W LOCUST ST TO ILL 9 (ALL IN BLOOMINGTON)	UTILITY ADJUSTMENT	\$100,000	MCLEAN	1 2024
		REHABILITATION - PAVEMENTS			
ILL 9 US 150	AT SUGAR CREEK 0.5 MI E OF I-55	BRIDGE DECK REPAIRS	\$750,000	MCLEAN	2 2024
		MAINTENANCE - BRIDGES			
ILL 9 US 51 BUS US 150 ILL 9 B US 150 F	ILL 9: W MULBERRY ST TO N MAIN ST; US 51 BUS: LOCUST ST TO EMPIRE ST; US 150: N CENTER ST TO W LOCUST ST IN BLOOMINGTON Miles = 1.66	DESIGNED OVERLAY ADA IMPROVEMENTS CURB AND GUTTER TRAF SIGNAL REPLACEMENT	\$9,000,000	MCLEAN	3 2025-2029
Roadway Information Miles AADT Tru 1.00 5,667	uck Pct NHS 5.1 Y	REHABILITATION - PAVEMENTS			
0.25 13,200 0.41 3,579	3.9 Y 3.9 Y				

Route / Street	Location	Improvements	Est. Cost	County	MYP Years
		TAMP Category			Past Current
US 51 BUS	ILL 9: W MULBERRY ST TO N MAIN ST; US 51 BUS: LOCUST ST TO EMPIRE ST; US 150: N CENTER ST TO W LOCUST ST IN BLOOMINGTON	UTILITY ADJUSTMENT	\$70,000	MCLEAN	1 2024
	[	REHABILITATION - PAVEMENTS			
	N MAIN ST TO E EMPIRE ST IN BLOOMINGTON Miles = 1.62	DESIGNED OVERLAY ADA IMPROVEMENTS CURB AND GUTTER	\$8,000,000	MCLEAN	3 2025-2029
Roadway Information		REHABILITATION - PAVEMENTS	1		
Miles AADT Truck Po			1		
0.10 7,000 5.0					
	TOWANDA SERVICE RD TO CARNAHAN DR E OF BLOOMINGTON Miles = 2.02	DESIGNED OVERLAY ADA IMPROVEMENTS CURB AND GUTTER TRAF SIGNAL REPLACEMENT	\$21,000,000	MCLEAN	2 2025-2029
Roadway Information	[	REHABILITATION - PAVEMENTS	1		
Miles AADT Truck P			1		
0.78     17,164     4.3       1.24     19,588     4.2					
ILL 9	L 9 STREAM 8.8 MI E OF ILL 165	BRIDGE REPLACEMENT	\$1,500,000	MCLEAN	10 2025-2029
		RECONSTRUCTION - BRIDGES	]	Structure Information	
				0570077 2,100	

Route / Street	Location	Improvements	Est. Cost	County	MY	P Years
		TAMP Category			Pas	t Current
	ARROWSMITH RD TO FORD CO LINE Miles = 10.53	DESIGNED OVERLAY SAFETY IMPROVEMENTS	\$9,200,000	MCLEAN FORD	14	2025-2029
Roadway Information Miles AADT Truck P	ct NHS	REHABILITATION - PAVEMENTS				
0.44 1,450 20.0						
10.09 1,514 11.6	N					
ILL 9	ARROWSMITH RD TO FORD CO LINE	P.E. (PHASE I) P.E. (PHASE II)	\$650,000	MCLEAN FORD	2	2024
		REHABILITATION - PAVEMENTS				
	ILL 1 AT HOOPESTON TO INDIANA STATE LINE Miles = 8.46	STANDARD OVERLAY	\$8,000,000	VERMILION	5	2025-2029
Roadway Information		REHABILITATION - PAVEMENTS				
Miles AADT Truck Po 8.46 1,744 16.1	ct NHS N					
	N CENTER ST TO TOWANDA AVE IN BLOOMINGTON Miles = 1.32	RECONSTRUCTION ADA IMPROVEMENTS CURB AND GUTTER TRAF SIGNAL REPLACEMENT	\$12,000,000	MCLEAN	2	2025-2029
Roadway Information		RECONSTRUCTION - PAVEMENTS				
Miles         AADT         Truck Position           1.32         6,917         4.3	ct NHS Y					
	WELDON SPRINGS RD TO ILL 48 Miles = 10.42	DESIGNED OVERLAY	\$6,800,000	DEWITT	1	2025-2029
Roadway Information		REHABILITATION - PAVEMENTS				
Miles AADT Truck Position 10.42 1,647 15.9	ct NHS N					

Route / Street	Location	Improvements	Est. Cost	County	MYP Years
		TAMP Category			Past Curre
ILL 10	AT STREAMS 2.1 MI & 3 MI E OF DELAND	CULVERT REPLACEMENT	\$1,500,000	PIATT	1 2025-20
		MISCELLANEOUS IMPROVEMENTS			
ILL 10	STALEY RD TO MATTIS AVE IN CHAMPAIGN Miles = 1.99	DESIGNED OVERLAY ADA IMPROVEMENTS DRAINAGE	\$2,800,000	CHAMPAIGN	7 2025-20
Roadway Information		REHABILITATION - PAVEMENTS			
Miles AADT Tru 1.99 11,193	<u>ck Pct NHS</u> 6.0 Y				
ILL 10	STALEY RD TO MATTIS AVE IN CHAMPAIGN	LAND ACQUISITION	\$150,000	CHAMPAIGN	4 2025-20
		REHABILITATION - PAVEMENTS			
ILL 10	AT STREAM 1.8 MI W OF STALEY RD W OF CHAMPAIGN	BRIDGE SUPERSTRUCTURE REPLACE	\$750,000	CHAMPAIGN	2 2025-20
		REHABILITATION - BRIDGES		Structure Information	
				<u>Str Number AADT</u> 0100248 4,250	Truck Pct NHS 8 N
ILL 32	ILL 105 TO US 36 Miles = 4.19	CAPE SEAL	\$1,000,000	PIATT	1 2024
		PRESERVATION - PAVEMENTS			

Route / Street	Location	Improvements	Est. Cost	County	MYP Years
		TAMP Category		•	Past Current
ILL 32	AT SANGAMON RIVER 4.3 MI S OF CISCO	BRIDGE DECK OVERLAY	\$2,000,000	PIATT	4 2025-2029
		PRESERVATION - BRIDGES			
ILL 47	AT STREAM 4.5 MI N OF MAHOMET	BRIDGE SUPERSTRUCTURE REPLACE	\$1,500,000	CHAMPAIGN	1 2025-2029
		REHABILITATION - BRIDGES		Structure Information Str Number AADT	Truck Pct NHS
				0100239 3,400	18 Y
ILL 47 US 150 DIVISION ST	EASTWOOD DR IN MAHOMET TO ILL 10 Miles = 6.10	DESIGNED OVERLAY ADA IMPROVEMENTS	\$4,500,000	CHAMPAIGN	5 2025-2029
Roadway Information           Miles         AADT         Tree           5.60         4,720           0.50         2,125	n uck Pct NHS 6.5 Y 6.5 N	REHABILITATION - PAVEMENTS			
ILL 47 DIVISION ST	AT CAMP CREEK 1.1 MI N OF I-72	CULVERT REPLACEMENT	\$750,000	CHAMPAIGN	1 2025-2029
		RECONSTRUCTION - BRIDGES		Structure Information Str Number AADT 0100227 4,200	Truck Pct NHS 7 Y
ILL 47 US 150 DIVISION ST	EASTWOOD DR IN MAHOMET TO ILL 10	P.E. (PHASE I) P.E. (PHASE II)	\$500,000	CHAMPAIGN	1 2025-2029
		REHABILITATION - PAVEMENTS			

Rout	e / Street	Location	Improvements	Est. Cost	County	M	'P Years
		•	TAMP Category			Pas	t Current
ILL 48		AT CREEK 2.8 MI S OF ILL 10 & 2.6 MI N OF I-72	BRIDGE REPLACEMENT	\$2,000,000	PIATT DEWITT MACON	1	2025-2029
			RECONSTRUCTION - BRIDGES		Structure Information		
					Str Number AADT	Truck 36	Pct NHS
					0740013 1,600 0740016 1,600	36	
					.,,,,,,,,,,,,,,,,,,,,,,,,,,,,,,,,,,,,,,		
ILL 48		ILL 10 AT WELDON TO ILL 32 AT CISCO Miles = 8.05	STANDARD OVERLAY	\$3,000,000	DEWITT PIATT MACON	2	2025-2029
Roadwa	y Information		REHABILITATION - PAVEMENTS	1			
Miles	AADT Truc	sk Pct NHS		1			
2.02	,	20.0 N					
6.03	1,603	35.1 N					
ILL 49		IROQUOIS CO LINE TO US 136 (W) Miles = 11.93	STANDARD OVERLAY	\$4,900,000	VERMILION	5	2025-2029
Roadwa	y Information		REHABILITATION - PAVEMENTS	1			
Miles	AADT Truc	ck Pct NHS		J			
11.93	1,350	26.4 N					
ILL 49 US 136		ILL 49: AT MIDDLE FORK RIVER 0.3 MI S OF US 136; US 136: AT MIDDLE FORK RIVER 1.8 MI W OF ILL 49	BRIDGE DECK OVERLAY	\$2,500,000	VERMILION	1	2025-2029
				-			
			PRESERVATION - BRIDGES				
ILL 54		US 54 / ILL 10: 0.3 MI W OF US 51 TO S SHERMAN ST	STANDARD OVERLAY	\$2,600,000	DEWITT	5	2025-2029
ILL 10		IN CLINTON & ILL 10: ILL 54 TO MAGILL RD Miles = 3.08	ADA IMPROVEMENTS	+=,,			
	y Information		REHABILITATION - PAVEMENTS				
Miles 1.28		<u>sk Pct NHS</u> 11.2 N					
1.80	5,830	5.7 N					
1.00	J,000	U.1 14					

Route / Street	Location	Improvements	Est. Cost	County	MYP Years
	•	TAMP Category		•	Past Current
ILL 54	ILL 10 IN CLINTON TO ILL 48 Miles = 12.16	STANDARD OVERLAY ADA IMPROVEMENTS	\$8,900,000	DEWITT	5 <b>2024</b>
Roadway Information Miles AADT Tru 1.24 3,474	ick Pct NHS 9.0 N	REHABILITATION - PAVEMENTS			
10.92 1,626	14.6 N				
ILL 54	ILL 48 TO MCLEAN CO LINE Miles = 9.86	STANDARD OVERLAY	\$2,800,000	DEWITT	5 2025-2029
Roadway Information		REHABILITATION - PAVEMENTS			
Miles AADT Tru	ick Pct NHS 14.8 N				
ILL 54	AT TRIB SALT CREEK S OF 1-74 RAMPS (EB) IN FARMER CITY	BRIDGE DECK OVERLAY	\$800,000	DEWITT	2 2025-2029
		PRESERVATION - BRIDGES			
ILL 130	US 36 TO COLES CO LINE Miles = 9.61	STANDARD OVERLAY	\$4,000,000	DOUGLAS	1 2025-2029
Roadway Information		REHABILITATION - PAVEMENTS			
Miles AADT Tru	ick Pct NHS 10.4 N				
ILL 133	0.5 MI E OF I-57 TO COLES CO LINE Miles = 11.94	DESIGNED OVERLAY	\$8,000,000	DOUGLAS	4 2025-2029
Roadway Information		REHABILITATION - PAVEMENTS			
	ick Pct NHS 17.9 N				

Route / Street	Location	Improvements	Est. Cost	County		P Years
		TAMP Category			Pas	t Current
ILL 133	0.1 MI E OF EGYPTIAN TRAIL E OF ARCOLA	CULVERT REPLACEMENT	\$500,000	DOUGLAS	4	2025-2029
		MISCELLANEOUS IMPROVEMENTS				
ILL 133	COLES CO LINE TO ILL 16 IN PARIS Miles = 14.43	STANDARD OVERLAY	\$12,000,000	EDGAR	5	2024
Roadway Information Miles AADT Truck 14.43 1,938 22	Pct NHS 2 N	REHABILITATION - PAVEMENTS				
ILL 133	0.7 MI E OF 800 ST W OF PARIS	CULVERT REPLACEMENT	\$200,000	EDGAR	3	2024
		MISCELLANEOUS IMPROVEMENTS				
ILL 165	ILL 9 TO COOKSVILLE WCL Miles = 9.46	STANDARD OVERLAY	\$4,500,000	MCLEAN	2	2025-2029
Roadway Information Miles AADT Truck 9.46 425 12	Pct NHS .7 N	REHABILITATION - PAVEMENTS				
ILL 165	W OF COOKSVILLE TO E OF COLFAX Miles = 7.52	SMART OVERLAY	\$2,950,000	MCLEAN	1	2024
		PRESERVATION - PAVEMENTS				

Route / Street	Location	Improvements	Est. Cost	County	MYP Years
		TAMP Category			Past Current
ILL 165	0.2 MI E OF COLFAX ECL TO FORD CO LINE Miles = 8.77	STANDARD OVERLAY	\$4,600,000	MCLEAN	9 2025-2029
Roadway Information	Det. NILIG	REHABILITATION - PAVEMENTS			
Miles AADT Truck F 8.77 678 15.3	Pct NHS 2 N				
ILL 165	2 MI NE OF ANCHOR ECL	CULVERT REPLACEMENT	\$750,000	MCLEAN	8 2025-2029
		MISCELLANEOUS IMPROVEMENTS			
	E BRANCH VERMILION RIVER 0.4 & 0.5 MI E OF ILL 1 W OF BISMARCK	BRIDGE SUPERSTRUCTURE REPLACE	\$8,500,000	VERMILION	5 2025-2029
		REHABILITATION - BRIDGES		Structure Information	
				Str Number AADT	Truck Pct NHS
				0920173 1,000 0920172 1,000	7 N 7 N
				0920172 1,000	
	ILL 119 TO NEWELL RD Miles = 5.60	DESIGNED OVERLAY	\$3,400,000	VERMILION	5 2025-2029
Roadway Information		REHABILITATION - PAVEMENTS			
Miles AADT Truck F 4.59 2,331 8.0	<u>Pct NHS</u> 6 N				
1.01 2,850 8.8					
	AT PAINTER CREEK 0.1 MI S OF HOLLOWAY AVE IN BISMARK	BRIDGE DECK OVERLAY	\$500,000	VERMILION	2 2025-2029
		PRESERVATION - BRIDGES			

Route / Street	Location	Improvements	Est. Cost	County	MYP Years
		TAMP Category			Past Current
BOWMAN AVE	AT TEXAS AVE IN DANVILLE	INTERSECTION CONSTRUCTION BRIDGE REMOVAL/DEMOLITION	\$4,000,000	VERMILION	2 2025-2029
		MISCELLANEOUS IMPROVEMENTS			
CATLIN / INDIANOLA RD	GEORGETOWN / INDIANOLA RD TO S OF CATLIN Miles = 6.21	DESIGNED OVERLAY	\$4,900,000	VERMILION	5 2024
	ck Pct NHS 12.3 N	REHABILITATION - PAVEMENTS			
CATLIN / INDIANOLA RD	AT STREAM 3 MI W OF GEORGETOWN	CULVERT REPAIR	\$50,000	VERMILION	1 2024
		MAINTENANCE - BRIDGES			
CATLIN / INDIANOLA RD	WCL TO ECL OF INDIANOLA Miles = 0.73	DESIGNED OVERLAY	\$2,450,000	VERMILION	5 2025-2029
	<u>ck Pct NHS</u> 13.0 N	REHABILITATION - PAVEMENTS			
CATLIN / INDIANOLA RD	AT SWANK CREEK 0.2 MI E OF VERMILION ST IN INDIANOLA	CULVERT REPAIR	\$500,000	VERMILION	2 2025-2029
		MAINTENANCE - BRIDGES			

Route / Street	Location	Improvements	Est. Cost	County	MYP Years
•		TAMP Category			Past Current
CH 2	AT EMBARRAS RIVER E OF RIVER RD IN CAMARGO	BRIDGE REPLACEMENT	\$4,000,000	DOUGLAS	3 2025-2029
		RECONSTRUCTION - BRIDGES		Structure Information Str Number AADT 0210039 225	Truck Pct NHS 4 N
CH 10	AT SALT FORK 0.7 MI S OF OAKWOOD SCL	BRIDGE DECK OVERLAY	\$2,500,000	VERMILION	4 2025-2029
		PRESERVATION - BRIDGES			
CH 53	RAMP (NB) TO RAMP (SB) OF I-74 AT CARLOCK INTCHG Miles = 0.23	STANDARD OVERLAY	\$425,000	MCLEAN	1 2024
		REHABILITATION - PAVEMENTS			
GEORGETOWN / INDIANOLA RD	CATLIN / INDIANOLA RD TO 1520E W OF GEORGETOWN Miles = 3.10	STANDARD OVERLAY	\$2,000,000	VERMILION	1 2025-2029
Roadway Informatio Miles AADT T 3.10 601	on Truck Pct NHS 10.8 N	REHABILITATION - PAVEMENTS			
HENNING RD	US 136 TO HUNGRY HOLLOW RD NW OF DANVILLE Miles = 10.67	STANDARD OVERLAY	\$6,500,000	VERMILION	1 2025-2029
Roadway Informatio Miles AADT T 10.67 2,073	on Truck Pct NHS 12.5 N	REHABILITATION - PAVEMENTS			

Route / Street	Location	Improvements	Est. Cost	County	MY	P Years
		TAMP Category			Pas	t Current
MARKET ST	FORD HARRIS RD TO HENSLEY RD N OF CHAMPAIGN Miles = 1.18	DESIGNED OVERLAY	\$1,000,000	CHAMPAIGN	2	2025-2029
	sk Pct NHS	REHABILITATION - PAVEMENTS				
1.18 4,548 1	11.9 N					
OAKWOOD ST 850 E 800 E	RANGE LINE RD TO CATLIN-HOMER RD Miles = 8.42	STANDARD OVERLAY ADA IMPROVEMENTS	\$5,900,000	VERMILION	1	2025-2029
Roadway Information		REHABILITATION - PAVEMENTS				
	<u>k Pct NHS</u>  2.8 N					
OLD US 51	2.5 MI S OF I-74 TO 1 MI S OF HEYWORTH Miles = 7.41	SMART OVERLAY	\$4,900,000	MCLEAN	2	2024
		PRESERVATION - PAVEMENTS				
OLD US 51	AT DITCH 0.4 MI S OF US 136 AT HEYWORTH	BRIDGE (NEW)	\$1,000,000	MCLEAN	1	2024
	ı	INITIAL CONSTRUCTION PRIDCES				
		INITIAL CONSTRUCTION - BRIDGES				
ST JOSEPH RD	SCL OF ST JOSEPH TO MAIN ST IN SIDNEY	DESIGNED OVERLAY	\$5,000,000	CHAMPAIGN	1	2025-2029
2200 E	Miles = 6.23	ADA IMPROVEMENTS	<b>+</b> -,,			
1200 N						
2125 E						
Roadway Information	II. Det NUS	REHABILITATION - PAVEMENTS				
	ck Pct NHS 7.8 N					

Route / Street	Location	Improvements	Est. Cost	County	MYP Years
		TAMP Category			Past Current
VARIOUS	PAVEMENT PRESERVATION	MISCELLANEOUS CRACK & JOINT SEALING	\$1,406,000	DISTRICT-WIDE	6 <b>2024</b>
		PRESERVATION - PAVEMENTS			
VARIOUS	PAVEMENT PRESERVATION	MISCELLANEOUS CRACK & JOINT SEALING	\$1,085,000	DISTRICT-WIDE	4 2025-2029
		PRESERVATION - PAVEMENTS			
VARIOUS	ON-CALL ENGINEERING	P.E. (PHASE I) P.E. (PHASE II)	\$4,500,000	DISTRICT-WIDE	1 2024
		MISCELLANEOUS IMPROVEMENTS			
VARIOUS	ON-CALL ENGINEERING	CONSTRUCTION ENGINEERING	\$1,750,000	DISTRICT-WIDE	1 2024
		MISCELLANEOUS IMPROVEMENTS			
VARIOUS	STRUCTURE PRESERVATION	BRIDGE DECK SEALING	\$1,985,000	DISTRICT-WIDE	6 2024
		PRESERVATION - BRIDGES			

Route / Street	Location	Improvements	Est. Cost	County	MYP	Years
		TAMP Category			Past	Current
VARIOUS	STRUCTURE PRESERVATION	BRIDGE DECK SEALING	\$300,000	DISTRICT-WIDE	1 2	2025-2029
		PRESERVATION - BRIDGES				
VARIOUS	MISCELLANEOUS UTILITIES	UTILITY ADJUSTMENT	\$500,000	DISTRICT-WIDE	1	2024
		MISCELLANEOUS IMPROVEMENTS				
VARIOUS	MISCELLANEOUS RAILROAD	RR FLAGGER	\$500,000	DISTRICT-WIDE	1	2024
		MISCELLANEOUS IMPROVEMENTS				
VARIOUS	MISCELLANEOUS LAND ACQUISITION	LAND ACQUISITION	\$2,500,000	DISTRICT-WIDE	1	2024
		MISCELLANEOUS IMPROVEMENTS				
VARIOUS	HIGHWAY SAFETY IMPROVEMENT PROGRAM PROJECTS	SAFETY IMPROVEMENTS	\$14,619,000	DISTRICT-WIDE	5 2	2025-2029
		SAFETY				

Route / Street	Location	Improvements	Est. Cost	County	MYP	Years
•		TAMP Category			Past	Current
W CHURCH ST UNIVERSITY AVE	OVER IC RR & COPPER SLOUGH 0.5 MI W OF COUNTRY FAIR DRIVE IN CHAMPAIGN	BRIDGE SUPERSTRUCTURE REPLACE	\$8,500,000	CHAMPAIGN	6 2	2025-2029
		REHABILITATION - BRIDGES		Structure Information Str Number AADT	Truck Po	ct NHS
				0100037 5,450	8	Υ
				0100036 5,450	8	Υ
WESTVILLE RD	CATLIN / INDIANOLA RD TO 0.3 MI W OF US 150 IN WESTVILLE Miles = 2.93	DESIGNED OVERLAY WIDENING EXISTING PAVEMENT	\$2,900,000	VERMILION	8	2024
	Pct NHS i.2 N	REHABILITATION - PAVEMENTS				

#### **DISTRICT 5**

FY 2024-2027

**PROPOSED LOCAL PROJECTS** 

Route / Street	Location	Improvements	Est. Cost	County	MY	P Years
		TAMP Category			Past	Current
US 36 N 750 E RD	US 36: 0.3 MI W OF N 750 E RD TO 0.2 MI E OF N 750 E RD; N 750 E RD: CSX RR TO US 36 Miles = 0.93	RECONSTRUCTION	\$1,775,000	DOUGLAS	9	2024
		RECONSTRUCTION - PAVEMENTS				
			•			
US 45 E 1050 N RD / N LINE ST	US 45: 0.3 MI N OF E 1050 N RD TO 0.3 MI S OF E 1050 N RD; E 1050 N RD / N LINE ST: 0.3 MI W OF US 45 TO CN RR Miles = 0.93	RECONSTRUCTION	\$3,270,000	DOUGLAS	9	2025-2029
		RECONSTRUCTION - PAVEMENTS				
1850 N RD	AT STONY CREEK 1.5 MI NW OF MUNCIE	BRIDGE REPLACEMENT	\$950,000	VERMILION	1	2024
	1	RECONSTRUCTION - BRIDGES	l			
	L					
3200 N RD	AT UPPER SALT CREEK 1.2 MI NE OF RANTOUL NCL	BRIDGE NEW DECK	\$400,000	CHAMPAIGN	1	2024
		REHABILITATION - BRIDGES	ı			
	L	NETIABLETATION - BRIDGES				
CH 8 P J KELLER HWY	0.3 MI W OF E N PARK RD TO 2225 E RD Miles = 5.06	STANDARD OVERLAY	\$2,225,000	MCLEAN	1	2025-2029
		REHABILITATION - PAVEMENTS				
CH 15 COLFAX RD	ILL 165 TO ILL 9 Miles = 5.44	STANDARD OVERLAY	\$3,100,000	MCLEAN	2	2024
		REHABILITATION - PAVEMENTS				

Location	Improvements	Est. Cost	County	MYP Years
	TAMP Category			Past Current
ILL 9 TO SAYBROOK RD Miles = 4.01	STANDARD OVERLAY	\$2,225,000	MCLEAN	1 2025-2029
	REHABILITATION - PAVEMENTS	]		
AT TRIB FLEMINGTON CREEK 3.5 MI S OF ILL 16	BRIDGE REPLACEMENT	\$2,066,000	EDGAR	7 2025-2029
ILLINOIS SPECIAL BRIDGE PROGRAM LOCAL PROJECT; CO	ONTINGENT UPON LOCAL AGENCY PROVIDING N	IATCHING FUNDS.		
	RECONSTRUCTION - BRIDGES			
AT TRIB FLEMINGTON CREEK 3.5 MI S OF ILL 16	CONSTRUCTION ENGINEERING	\$148,000	EDGAR	5 2025-2029
ILLINOIS SPECIAL BRIDGE PROGRAM LOCAL PROJECT; CO	ONTINGENT UPON LOCAL AGENCY PROVIDING N	NATCHING FUNDS.		
	RECONSTRUCTION - BRIDGES	]		
US 45 TO ILL 130 Miles = 5.16	STANDARD OVERLAY	\$5,590,000	CHAMPAIGN	3 2024
	REHABILITATION - PAVEMENTS	]		
WCL TO W OF HILLCREST ST IN URBANA	P.E. (PHASE I)	\$442,000	CHAMPAIGN	1 2024
	REHABILITATION - PAVEMENTS			
	ILL 9 TO SAYBROOK RD Miles = 4.01  AT TRIB FLEMINGTON CREEK 3.5 MI S OF ILL 16  ILLINOIS SPECIAL BRIDGE PROGRAM LOCAL PROJECT; CO  AT TRIB FLEMINGTON CREEK 3.5 MI S OF ILL 16  ILLINOIS SPECIAL BRIDGE PROGRAM LOCAL PROJECT; CO  US 45 TO ILL 130 Miles = 5.16	ILL 9 TO SAYBROOK RD Miles = 4.01  REHABILITATION - PAVEMENTS  AT TRIB FLEMINGTON CREEK 3.5 MI S OF ILL 16  BRIDGE REPLACEMENT  ILLINOIS SPECIAL BRIDGE PROGRAM LOCAL PROJECT; CONTINGENT UPON LOCAL AGENCY PROVIDING M RECONSTRUCTION - BRIDGES  AT TRIB FLEMINGTON CREEK 3.5 MI S OF ILL 16  CONSTRUCTION ENGINEERING  ILLINOIS SPECIAL BRIDGE PROGRAM LOCAL PROJECT; CONTINGENT UPON LOCAL AGENCY PROVIDING M RECONSTRUCTION - BRIDGES  US 45 TO ILL 130  Miles = 5.16  REHABILITATION - PAVEMENTS  WCL TO W OF HILLCREST ST IN URBANA  P.E. (PHASE I)	ILL 9 TO SAYBROOK RD Miles = 4.01  REHABILITATION - PAVEMENTS  AT TRIB FLEMINGTON CREEK 3.5 MI S OF ILL 16  BRIDGE REPLACEMENT \$2,066,000  ILLINOIS SPECIAL BRIDGE PROGRAM LOCAL PROJECT; CONTINGENT UPON LOCAL AGENCY PROVIDING MATCHING FUNDS.  RECONSTRUCTION - BRIDGES  AT TRIB FLEMINGTON CREEK 3.5 MI S OF ILL 16  CONSTRUCTION ENGINEERING \$148,000  ILLINOIS SPECIAL BRIDGE PROGRAM LOCAL PROJECT; CONTINGENT UPON LOCAL AGENCY PROVIDING MATCHING FUNDS.  RECONSTRUCTION - BRIDGES  US 45 TO ILL 130  Miles = 5.16  REHABILITATION - PAVEMENTS  WCL TO W OF HILLCREST ST IN URBANA  P.E. (PHASE I) \$442,000	ILL 9 TO SAYBROOK RD  STANDARD OVERLAY  \$2,225,000  MCLEAN  MIles = 4.01  REHABILITATION - PAVEMENTS  AT TRIB FLEMINGTON CREEK 3.5 MI S OF ILL 16  BRIDGE REPLACEMENT  \$2,066,000  EDGAR  ILLINOIS SPECIAL BRIDGE PROGRAM LOCAL PROJECT; CONTINGENT UPON LOCAL AGENCY PROVIDING MATCHING FUNDS.  RECONSTRUCTION - BRIDGES  AT TRIB FLEMINGTON CREEK 3.5 MI S OF ILL 16  CONSTRUCTION ENGINEERING  \$148,000  EDGAR  ILLINOIS SPECIAL BRIDGE PROGRAM LOCAL PROJECT; CONTINGENT UPON LOCAL AGENCY PROVIDING MATCHING FUNDS.  RECONSTRUCTION - BRIDGES  US 45 TO ILL 130  Miles = 5.16  REHABILITATION - PAVEMENTS  WCL TO W OF HILLCREST ST IN URBANA  P.E. (PHASE I)  \$442,000  CHAMPAIGN

Route / Street	Location	Improvements	Est. Cost	County	MYP Years
		TAMP Category			Past Current
FLORIDA AVE	WCL TO W OF HILLCREST ST IN URBANA	P.E. (PHASE II)	\$394,000	CHAMPAIGN	1 2025-2029
		REHABILITATION - PAVEMENTS			
FRANKLIN AVE	AT SUGAR CREEK N OF W VIRGINIA AVE	BRIDGE REPLACEMENT	\$2,035,000	MCLEAN	4 2025-2029
	ILLINOIS SPECIAL BRIDGE PROGRAM LOCAL PROJECT; CO	ONTINGENT UPON LOCAL AGENCY PROVIDING MA	ATCHING FUNDS.		
		RECONSTRUCTION - BRIDGES			
FRANKLIN AVE	AT SUGAR CREEK N OF W VIRGINIA AVE	CONSTRUCTION ENGINEERING	\$94,000	MCLEAN	4 2025-2029
	ILLINOIS SPECIAL BRIDGE PROGRAM LOCAL PROJECT; CO	ONTINGENT UPON LOCAL AGENCY PROVIDING MA	ATCHING FUNDS.		
		RECONSTRUCTION - BRIDGES			
HAMILTON RD RHODES LN BUNN ST	HAMILTON RD: 0.1 MI W OF BUNN ST TO 0.1 MI E OF MORRISSEY DR; RHODES LN: 0.3 MI E OF BUNN ST TO 0.3 MI W OF MORRISSEY DR; BUNN ST: E AVE TO 28TH ST Miles = 1.12	RECONSTRUCTION	\$9,817,000	MCLEAN	7 2024
		RECONSTRUCTION - PAVEMENTS			
HAMILTON RD RHODES LN BUNN ST	HAMILTON RD; 0.1 MI W OF BUNN ST TO 0.1 MI E OF MORRISSEY DR; RHODES LN: 0.3 MI E OF BUNN ST TO 0.3 MI W OF MORRISSEY DR; BUNN ST: E AVE TO 28TH ST Miles = 0.43	NEW CONSTRUCTION	\$4,373,000	MCLEAN	1 2024
		INITIAL CONSTRUCTION - PAVEMENTS			

Route / Street	Location	Improvements	Est. Cost	County	MYP Years
		TAMP Category			Past Current
LINCOLN AVE	0.1 MI N OF KILLARNEY ST TO 0.1 MI S OF WASCHER AVE IN URBANA	P.E. (PHASE I)	\$650,000	CHAMPAIGN	1 2024
		REHABILITATION - PAVEMENTS			
LINCOLN AVE	0.1 MI N OF KILLARNEY ST TO 0.1 MI S OF WASCHER AVE IN URBANA	P.E. (PHASE II)	\$650,000	CHAMPAIGN	1 2025-2029
		REHABILITATION - PAVEMENTS			
MATTIS AVE	WINDSOR RD TO CURTIS RD IN CHAMPAIGN Miles = 1.03	DESIGNED OVERLAY WIDENING EXISTING PAVEMENT	\$6,200,000	CHAMPAIGN	4 2025-2029
		REHABILITATION - PAVEMENTS			
REVERE RD	0.2 MI S OF ILL 10 TO 0.6 MI S OF ILL 10; 0.3 MI E OF US BUS 51 TO 1.2 MI E OF US BUS 51 Miles = 1.32	RECONSTRUCTION	\$2,697,000	DEWITT	1 2024
		RECONSTRUCTION - PAVEMENTS			
STATE ST	TURKEY FARM RD TO N DIANNE LN IN MAHOMET Miles = 0.76	STANDARD OVERLAY	\$500,000	CHAMPAIGN	1 2025-2029
		REHABILITATION - PAVEMENTS			
TR 42A 350 E RD	AT MIDDLE FORK VERMILION RIVER 0.2 MI S OF ARMSTRONG	BRIDGE REPLACEMENT	\$2,336,000	VERMILION	1 2025-2029
	ILLINOIS SPECIAL BRIDGE PROGRAM LOCAL PROJECT; CO	ONTINGENT UPON LOCAL AGENCY PROVIDING M.	ATCHING FUNDS.		
		RECONSTRUCTION - BRIDGES			

Route / Street	Location	Improvements	Est. Cost	County	MYP Years
		TAMP Category			Past Current
TR 42A 350 E RD	AT MIDDLE FORK VERMILION RIVER 0.2 MI S OF ARMSTRONG	CONSTRUCTION ENGINEERING	\$111,000	VERMILION	1 2025-2029
	ILLINOIS SPECIAL BRIDGE PROGRAM LOCAL PROJECT; CO	ONTINGENT UPON LOCAL AGENCY PROVIDING M	NATCHING FUNDS.		
		RECONSTRUCTION - BRIDGES			
TWIN HILLS RD	AT GRAPE CREEK 1.5 MI E OF BELGIUM	BRIDGE REPLACEMENT	\$500,000	VERMILION	6 2025-2029
		RECONSTRUCTION - BRIDGES			
VARIOUS	VARIOUS LOCATIONS IN PARIS	SIDEWALKS	\$32,000	EDGAR	1 2024
		MISCELLANEOUS IMPROVEMENTS			
VOORHEES ST	AT LICK CREEK 0.1 MI E OF MICHIGAN AVE IN DANVILLE	BRIDGE REHABILITATION	\$1,099,000	VERMILION	3 2025-2029
	ILLINOIS SPECIAL BRIDGE PROGRAM LOCAL PROJECT; CO	ONTINGENT UPON LOCAL AGENCY PROVIDING N	NATCHING FUNDS.		
		REHABILITATION - BRIDGES			
VOORHEES ST	AT LICK CREEK 0.1 MI E OF MICHIGAN AVE IN DANVILLE	CONSTRUCTION ENGINEERING	\$132,000	VERMILION	3 2025-2029
	ILLINOIS SPECIAL BRIDGE PROGRAM LOCAL PROJECT; CO	ONTINGENT UPON LOCAL AGENCY PROVIDING N	NATCHING FUNDS.		
		REHABILITATION - BRIDGES			

Route / Street	Location	Improvements	Est. Cost	County	MYP Yea	ars
		TAMP Category			Past Curr	rent
VOORHEES ST	AT E FORK LICK CREEK E OF 2030 E RD	BRIDGE REPLACEMENT	\$1,594,000	VERMILION	2 2025-2	2029
	ILLINOIS SPECIAL BRIDGE PROGRAM LOCAL PROJECT; C	CONTINGENT UPON LOCAL AGENCY PROVIDING M	ATCHING FUNDS.			
		RECONSTRUCTION - BRIDGES				
VOORHEES ST	AT E FORK LICK CREEK E OF 2030 E RD	CONSTRUCTION ENGINEERING	\$225,000	VERMILION	2 2025-2	2029
	ILLINOIS SPECIAL BRIDGE PROGRAM LOCAL PROJECT; C	CONTINGENT UPON LOCAL AGENCY PROVIDING M	ATCHING FUNDS.			
		RECONSTRUCTION - BRIDGES				
-						
W COLLEGE AVE	RIVIAN MOTORWAY TO WHITE OAK RD Miles = 1.55	RECONSTRUCTION	\$7,567,000	MCLEAN	3 202	24
		RECONSTRUCTION - PAVEMENTS				
W KIRBY AVE	AT KASKASKIA DITCH 0.5 MI W OF CHAMPAIGN	BRIDGE NEW DECK	\$440,000	CHAMPAIGN	1 <b>202</b>	24
		REHABILITATION - BRIDGES				
W ROSS LN	AT GRAPE CREEK 0.8 MI W OF KINGSDALE ST IN TILTON	BRIDGE REPLACEMENT	\$400,000	VERMILION	1 <b>202</b>	24
		RECONSTRUCTION - BRIDGES				

Route / Street	Location	Improvements	Est. Cost	County	MYF	Years
		TAMP Category			Past	Current
WINDSOR RD	AT KASKASKIA DITCH 0.9 MI W OF CHAMPAIGN	BRIDGE NEW DECK	\$420,000	CHAMPAIGN	1	2024
		REHABILITATION - BRIDGES				

# **DISTRICT OVERVIEW** FY 2024-2029



# **DISTRICT 6**



**2,075** MILES OF HIGHWAYS



853 BRIDGES



10.5 MILLION

MILES OF TRAVEL DAILY



\$1.7 BILLION

FOR IMPROVEMENTS DURING FY 2024-2029

# MAJOR DISTRICT HIGHWAY PROJECTS BY COUNTY

#### **ADAMS**

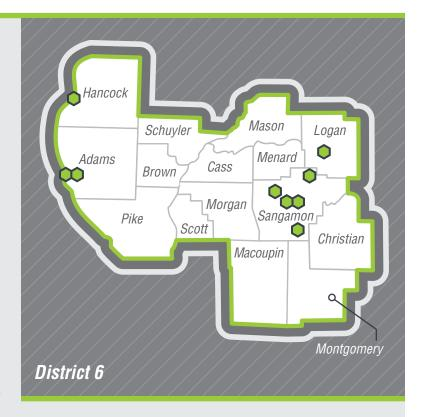
- Quincy Memorial Bridge: \$156 million for bridge replacement over Mississippi River in Quincy.
- Illinois 104: \$15.2 million for resurfacing 4.2 miles, traffic signal replacement and modernization, ADA improvements and other improvements from 12th Street to I-172.

#### HANCOCK

• U.S. 136/South Second Street: \$19.3 million for vertical realignment on 0.8 mile, bridge replacement, railroad crossing improvement and other improvements from the Mississippi River to Main Street in Hamilton.

#### LOGAN

 I-55: \$34.8 million for 7.2 miles of resurfacing, ramp repair, median repair, patching, new bridge deck, bridge repair and bridge painting from County Highway 10 to the Broadwell interchange.



#### **SANGAMON**

- **I-55:** \$125.9 million for additional lanes and reconstruction along 7.8 miles, including ramp repair and other improvements from Illinois 54/Sangamon Avenue in Springfield to 2.7 miles south of Illinois 123.
- Illinois 97/125: \$79.7 million for additional lanes and reconstruction of 2.9 miles, including new construction of 2.3 miles, bridge replacement, intersection reconstruction, bridge removal, pedestrian overpass and other improvements from Illinois 97/125 junction to Illinois 4.
- **MacArthur Boulevard:** \$20 million for reconstruction of 1.5 miles, traffic signal replacement, ADA improvements and other improvements from Wabash/Stanford Avenue to South Grand Avenue in Springfield.
- I-55: \$21.6 million for resurfacing 6.2 miles, bridge deck overlay, bridge repairs and other improvements from Illinois 104 to Horse Farm Road.
- I-55 Business/Sixth Street: \$68.6 million for 3.9 miles of reconstruction and additional lanes, intersection improvement, intersection reconstruction, turning lanes, sidewalks, traffic signal replacement, bikeway and utility adjustments from I-72 to north of Stanford Avenue in Springfield.



Route / Str	reet Location	Improvements	Est. Cost	County	MYP Years
I 55	AT STAUNTON RD (OVERHEAD) 1.5 MI N OF MADISON CO LINE	TAMP Category  BRIDGE NEW DECK	\$2,900,000	MACOUPIN	2 2025-2029
	OG LINE	REHABILITATION - BRIDGES		Structure Information Str Number AADT 0590045 4,050	Truck Pct NHS
I 55	1.4 MI S OF ILL 138 TO 0.1 MI S OF CH 29 (LITCHFIELD TRAIL) Miles = 6.76	SMART OVERLAY FOG SEAL	\$3,700,000	MACOUPIN	1 2025-2029
Roadway Infor Miles AADT 5.28 27,03	Truck Pct NHS	PRESERVATION - PAVEMENTS			
I 55	0.1 MI S OF CH 29 (LITCHFIELD TRAIL) TO 0.8 MI N OF ILL 16 Miles = 8.57	SMART OVERLAY RAMP REPAIR PATCHING FOG SEAL	\$5,800,000	MONTGOMERY MACOUPIN	1 2025-2029
Roadway Information         Miles         AAD1           2.26         27,40           2.99         26,90	Truck Pct NHS 00 32.8 Y	PRESERVATION - PAVEMENTS			
I 55	AT ILL 16 (OVERHEAD) W OF LITCHFIELD	BRIDGE NEW DECK	\$6,000,000	MONTGOMERY	2 2025-2029
		REHABILITATION - BRIDGES		Structure Information Str Number AADT 0680051 5,150	Truck Pct NHS 8 Y

Route / Street	Location	Improvements	Est. Cost	County	MYF	Years
		TAMP Category			Past	Current
I 55	MACOUPIN CREEK 0.4 MI S OF CH 17 (MINE AVE) AT FARMERSVILLE INTCHG TO S OF SANGAMON CO LINE Miles = 7.54	SMART OVERLAY COLD MILLING RAMP REPAIR FOG SEAL	\$5,200,000	MONTGOMERY	2	2024
	<u>k Pct NHS</u> 6.8 Y	PRESERVATION - PAVEMENTS				
I 55	AT DITCH 3.6 MI, 3 MI & 0.3 MI S OF SANGAMON CO LINE	CULVERT REPAIR	\$170,000	MONTGOMERY	1	2024
		MISCELLANEOUS IMPROVEMENTS				
I 55	AT TR 17 (N 33RD AVE) (OVERHEAD) 3 MI S OF SANGAMON CO LINE	BRIDGE NEW DECK BRIDGE WIDENING BRIDGE REPAIR MISCELLANEOUS	\$1,800,000	MONTGOMERY	5	2024
		REHABILITATION - BRIDGES		Structure Information Str Number AADT 0680036 50	Truck Po	ct NHS N
I 55	AT TR 7 (VIRDEN AVE) (OVERHEAD) 1.6 MI S OF SANGAMON CO LINE	BRIDGE NEW DECK BRIDGE WIDENING BRIDGE REPAIR MISCELLANEOUS	\$1,800,000	MONTGOMERY	5	2024
		REHABILITATION - BRIDGES		Structure Information Str Number AADT 0680035 75	Truck Po	ct NHS N

Route / Street	Location	Improvements	Est. Cost	County	MYP Years
•		TAMP Category			Past Current
I 55	0.7 MI S OF ILL 104 TO 0.5 MI N OF HORSE FARM RD AT GLENARM INTCHG Miles = 6.23	DESIGNED OVERLAY RAMP REPAIR COLD MILLING PATCHING BRIDGE REPAIR BRIDGE JOINT REPLACE/REPAIR	\$18,300,000	SANGAMON	5 2025-2029
Roadway Information	D-t NIJO	REHABILITATION - PAVEMENTS			
Miles         AADT         Truck I           2.98         34,844         24.	Pct NHS 9 Y				
I 55	OVER ILL 104	BRIDGE DECK OVERLAY BRIDGE PAINTING BRIDGE JOINT REPLACE/REPAIR BRIDGE REPAIR	\$3,300,000	SANGAMON	4 2024
		PRESERVATION - BRIDGES	]		
I 55	OVER IC RR 1 MI N OF OLD ROUTE 66 AT GLENARM INTCHG	BRIDGE REPLACEMENT MEDIAN CROSSOVER	\$18,000,000	SANGAMON	5 2025-2029
		RECONSTRUCTION - BRIDGES	1	Structure Information	
		TREGULATION BINDEE		Str Number AADT	Truck Pct NHS
				0840112 17,800 0840113 17,800	25 Y 25 Y
I 55	OVER IC RR 1 MI N OF OLD ROUTE 66 AT GLENARM INTCHG	RR FLAGGER RR ENGINEERING	\$400,000	SANGAMON	1 2025-2029
		RECONSTRUCTION - BRIDGES			

Route / Street	Location	Improvements	Est. Cost	County	MYP Years
	•	TAMP Category			Past Current
I 55	AT LAKE SPRINGFIELD 0.7 MI N OF E LAKE SHORE DR IN SPRINGFIELD	BRIDGE DECK OVERLAY BRIDGE PAINTING BRIDGE JOINT REPLACE/REPAIR SUPER/SUBSTRUCTURE SEALING	\$5,600,000	SANGAMON	2 2025-2029
	ILLINOIS SPECIAL BRIDGE PROGRAM PROJECT.				
		PRESERVATION - BRIDGES			
I 55 I 72	0.2 MI N OF SOUTHWIND RD TO 0.6 MI N OF I-72 E OF SPRINGFIELD	CRACK & JOINT SEALING	\$340,000	SANGAMON	2 2024
		PRESERVATION - PAVEMENTS			
I 55 I 72	AT W LAKE SHORE DR (OVERHEAD)	BRIDGE REPLACEMENT	\$3,300,000	SANGAMON	5 2025-2029
		RECONSTRUCTION - BRIDGES		Structure Information Str Number AADT 0840092 2,600	Truck Pct NHS 5 N
I 55 I 72	AT W LAKE SHORE DR (OVERHEAD)	UTILITY ADJUSTMENT	\$300,000	SANGAMON	1 2025-2029
		REHABILITATION - BRIDGES			

Route / Street	Location	Improvements	Est. Cost	County	MYP Years
		TAMP Category			Past Current
I 55 I 72 US 36	W LAKE SHORE DR IN SPRINGFIELD TO LOGAN CO LINE	CONSTRUCTION ENGINEERING	\$4,000,000	SANGAMON	5 <b>2024</b>
		RECONSTRUCTION - PAVEMENTS			
I 55 I 72	I-55: E OF WEST LAKE SHORE DR IN SPRINGFIELD TO 0.9 MI N OF I-72 JCT / CLEAR LAKE AVE; I-72: I-55 TO 0.1 MI E OF OLD US 36 / MECHANICSBURG RD E OF SPRINGFIELD	P.E. (PHASE II) P.E. (CONSULTANT PLANS)	\$20,000,000	SANGAMON	6 2025-2029
	DATA DRIVEN DECISIONS PROJECT				
		RECONSTRUCTION - PAVEMENTS			
I 55 I 72	AT COOK ST (OVERHEAD) IN SPRINGFIELD	BRIDGE REMOVAL/DEMOLITION	\$700,000	SANGAMON	5 2025-2029
		MISCELLANEOUS IMPROVEMENTS			
I 55 ILL 54 SANGAMON AVE	I-55: 0.9 MI N OF I-72 / CLEAR LAKE AVE TO 0.5 MI N OF ILL 54 / SANGAMON AVE; ILL 54: N OF SANGAMON AVE TO I-55; SANGAMON AVE: 0.1 MI W OF IC RR TO 0.1 MI E OF COLT RD (ALL IN SPRINGFIELD)	P.E. (PHASE II) P.E. (CONSULTANT PLANS)	\$6,500,000	SANGAMON	6 2025-2029
	DATA DRIVEN DECISIONS PROJECT	RECONSTRUCTION - PAVEMENTS			
		RECONSTRUCTION - PAVEMENTS			

Route / Street	Location	Improvements	Est. Cost	County	MYP Years
		TAMP Category			Past Curren
I 55	0.5 MI N OF ILL 54 / SANGAMON AVE IN SPRINGFIELD TO 2.7 MI S OF ILL 123 IN WILLIAMSVILLE Miles = 7.82	RECONSTRUCTION RAMP REPAIR	\$110,000,000	SANGAMON	5 2025-2029
Roadway Information Miles AADT Truck F 6.41 27,300 34.	Pct NHS 4 Y	RECONSTRUCTION - PAVEMENTS			
I 55	0.5 MI N OF ILL 54 / SANGAMON AVE IN SPRINGFIELD ADDITIONAL LANES TO 2.7 MI S OF ILL 123 IN WILLIAMSVILLE Miles = 0.01	ADDITIONAL LANES	\$15,000,000	SANGAMON	5 2025-2029
		INITIAL CONSTRUCTION - PAVEMENTS			
I 55	0.5 MI N OF ILL 54 / SANGAMON AVE IN SPRINGFIELD TO 2.7 MI S OF ILL 123 IN WILLIAMSVILLE	UTILITY ADJUSTMENT	\$900,000	SANGAMON	5 <b>2024</b>
		RECONSTRUCTION - PAVEMENTS			
I 55	I 55 AT BISSELL RD (OVERHEAD) 1 MI N OF SANGAMON AVE / ILL 54	BRIDGE REPLACEMENT	\$3,600,000	SANGAMON	5 2025-2029
		RECONSTRUCTION - BRIDGES		Structure Information Str Number AADT 0840101 3,350	Truck Pct NHS 4 N

Route / Street	Location	Improvements	Est. Cost	County	MYP Years
		TAMP Category			Past Current
I 55	AT SANGAMON RIVER & FANCY CREEK 2.2 MI S & 1.1 MI N OF I-55 BUS AT SHERMAN INTCHG	BRIDGE NEW DECK BRIDGE WIDENING BRIDGE PAINTING BRIDGE REPAIR	\$28,500,000	SANGAMON	1 2024
		REHABILITATION - BRIDGES		Structure Information	
				Str Number AADT	Truck Pct NHS
				0840018 13,650	34 Y
				0840019 13,650	34 Y
				0840022 13,650	34 Y
				0840023 13,650	34 Y
I 55	AT CH 1 (E ANDREW RD) (OVERHEAD) 0.5 MI S OF SHERMAN INTCHG	BRIDGE REPLACEMENT	\$3,800,000	SANGAMON	1 2025-2029
		RECONSTRUCTION - BRIDGES		Structure Information	
			'	Str Number AADT 0840088 3,100	Truck Pct NHS 8 N
				0840088 3,100	O IN
I 55	OVER I-55 BUS & UP RR AT SHERMAN INTCHG & AT TR 33 (SUDDUTH RD) (OVERHEAD) 0.6 MI N OF I-55 BUS AT SHERMAN INTCHG	BRIDGE REPLACEMENT	\$15,000,000	SANGAMON	1 2025-2029
		RECONSTRUCTION - BRIDGES		Structure Information Str Number AADT	Truck Pct NHS
				0840020 13,650	34 Y
				0840021 13,650	34 Y
				0840100 950	16 N

Route / Street	Location	Improvements	Est. Cost	County	MYI	P Years
		TAMP Category			Past	Current
I 55	OVER I-55 BUS & UP RR AT SHERMAN INTCHG	RR ENGINEERING RR FLAGGER	\$400,000	SANGAMON	1	2025-2029
		RECONSTRUCTION - BRIDGES				
l 55	2.7 MI S OF ILL 123 IN WILLIAMSVILLE TO LOGAN CO LINE Miles = 6.66	DESIGNED OVERLAY RAMP REPAIR COLD MILLING PATCHING	\$24,000,000	SANGAMON	2	2025-2029
Roadway Information		REHABILITATION - PAVEMENTS	]			
	ck Pct NHS 31.0 Y					
I 55	1.7 MI N OF CH 10 (700TH ST) AT ELKHART INTCHG TO 1.3 MI S OF I-55 BUS SW OF LINCOLN Miles = 6.62	DESIGNED OVERLAY COLD MILLING RAMP REPAIR PATCHING	\$29,000,000	LOGAN	2	2024
Roadway Information		REHABILITATION - PAVEMENTS	]			
	ck Pct NHS 28.8 Y		1			
I 55	55 AT 800TH AVE (OVERHEAD) AT BROADWELL INTCHG	BRIDGE NEW DECK BRIDGE PAINTING BRIDGE REPAIR MISCELLANEOUS	\$4,300,000	LOGAN	5	2024
		REHABILITATION - BRIDGES		Structure Information Str Number AADT		oct NHS
				0540039 350	14	N

Route / Street	Location	Improvements	Est. Cost	County	MYP Years
		TAMP Category			Past Current
I 55	55 AT I-55 BUS (OLD US 66) (OVERHEAD) SW OF LINCOLN	BRIDGE NEW DECK	\$3,600,000	LOGAN	5 2025-2029
		REHABILITATION - BRIDGES		Structure Information Str Number AADT 0540040 500	Truck Pct NHS 8 N
I 55 BUS 6TH ST STEVENSON DR	I-72 TO 0.1 MI N OF STEVENSON DR IN SPRINGFIELD Miles = 2.51	RECONSTRUCTION INTERSECTION IMPROVEMENT TURNING LANES SIDEWALKS TRAF SIGNAL REPLACEMENT	\$20,000,000	SANGAMON	5 2024
Roadway Information		RECONSTRUCTION - PAVEMENTS			
Miles AADT True 1.16 20,900	<u>ck Pct NHS</u> 2.5 Y				
0.13 9,300	6.5 Y				
0.06 1,400	0.0 N				
0.14 1,400	0.0 N				
0.16 450	0.0 N				
0.02 400	0.0 N				
0.07 400	0.0 N				
I 55 BUS 6TH ST STEVENSON DR	I-72 TO 0.1 MI N OF STEVENSON DR IN SPRINGFIELD Miles = 0.01	ADDITIONAL LANES TURNING LANES SIDEWALKS BIKEWAY	\$24,000,000	SANGAMON	5 2024
		INITIAL CONSTRUCTION - PAVEMENTS			

Route / Street	Location	Improvements	Est. Cost	County	MYP Years
	•	TAMP Category		•	Past Current
I 55 BUS I 55 BUSA 6TH ST 5TH ST STEVENSON DR	I-72 TO 0.1 MI N OF STANFORD AVE IN SPRINGFIELD	CONSTRUCTION ENGINEERING	\$2,100,000	SANGAMON	5 <b>2024</b>
		RECONSTRUCTION - PAVEMENTS			
I 55 BUS I 55 BUSA 6TH ST 5TH ST	0.1 MI N OF STEVENSON DR TO 0.1 MI N OF STANFORD AVE IN SPRINGFIELD Miles = 1.43	RECONSTRUCTION INTERSECTION RECONSTN TURNING LANES	\$14,000,000	SANGAMON	5 2025-2029
0.61     21,710       0.15     12,200	k Pct NHS 2.3 Y 3.2 Y 8.6 Y	RECONSTRUCTION - PAVEMENTS			
I 55 BUS I 55 BUSA 6TH ST 5TH ST	0.1 MI N OF STEVENSON DR TO 0.1 MI N OF STANFORD AVE IN SPRINGFIELD	TURNING LANES SIDEWALKS BIKEWAY	\$8,000,000	SANGAMON	5 2025-2029
		MISCELLANEOUS IMPROVEMENTS			

Route / Street	Location	Improvements	Est. Cost	County	MYP Years
		TAMP Category			Past Current
I 55 BUS I 55 BUSA 6TH ST 5TH ST	0.1 MI N OF STEVENSON DR TO 0.1 MI N OF STANFORD AVE IN SPRINGFIELD	UTILITY ADJUSTMENT	\$500,000	SANGAMON	5 2025-2029
		RECONSTRUCTION - PAVEMENTS			
I 55 BUS PEORIA RD 9TH ST	S GRAND AVE TO S OF SANGAMON AVE IN SPRINGFIELD	SMART OVERLAY COLD MILLING PATCHING	\$3,200,000	SANGAMON	1 2025-2029
		MAINTENANCE - PAVEMENTS			
I 55 BUS	0.2 MI N OF DIRKSEN PKWY IN SPRINGFIELD TO 0.2 MI N OF FANCY CREEK IN SHERMAN Miles = 4.39	DESIGNED OVERLAY STANDARD OVERLAY	\$7,800,000	SANGAMON	5 2025-2029
Roadway Information Miles AADT True 4.39 10,784	ck Pct NHS 5.0 Y	REHABILITATION - PAVEMENTS			
I 55 BUS	AT CABIN SMOKE TRAIL / CARTER LN, OLD TIPTON SCHOOL RD / MEREDITH DR & ANDREW RD (ALL IN SHERMAN)	TRAF SIGNAL REPLACEMENT	\$1,320,000	SANGAMON	1 2025-2029
		MISCELLANEOUS IMPROVEMENTS			
I 55 BUS	AT DITCH 1.2 MI S & FANCY CREEK 0.8 MI N OF I-55 AT SHERMAN INTCHG	BRIDGE JOINT REPLACE/REPAIR CULVERT REPAIR	\$250,000	SANGAMON	1 2025-2029
		PRESERVATION - BRIDGES			

Route / Street	Location	Improvements	Est. Cost	County	MYP Years
	•	TAMP Category		•	Past Current
I 55 BUS KICKAPOO ST	S OF I-55 BUS (LINCOLN PKWY) N OF LINCOLN TO N OF ILL 10/121 IN LINCOLN Miles = 1.61	DESIGNED OVERLAY ADA IMPROVEMENTS	\$1,600,000	LOGAN	5 2025-2029
	Truck Pct NHS	REHABILITATION - PAVEMENTS			
1.58 3,547 0.03 875	7.7 N 14.9 N				
I 55 BUSA 5TH ST	SPRUCE ST TO S OF ASH ST IN SPRINGFIELD Miles = 0.33	RECONSTRUCTION ADA IMPROVEMENTS	\$3,000,000	SANGAMON	3 <b>2024</b>
Roadway Informatio Miles AADT T 0.33 11,618	rn T <u>ruck Pct NHS</u> 3.9 Y	RECONSTRUCTION - PAVEMENTS			
I 55 BUSA 5TH ST	AT ASH ST & LAUREL ST IN SPRINGFIELD	TRAF SIGNAL REPLACEMENT ADA IMPROVEMENTS	\$800,000	SANGAMON	2 <b>2024</b>
		MISCELLANEOUS IMPROVEMENTS			
l 72	MARK TWAIN MEMORIAL BRIDGE AT MISSISSIPPI RIVER IN HANNIBAL	BRIDGE DECK SEALING	\$30,000	PIKE	4 2024
	MISSOURI LEAD AGENCY; ILLINOIS' SHARE OF THE COST.				
		PRESERVATION - BRIDGES			
l 72	AT MCCRANEY CREEK 1.8 MI E & TRIB MCCRANEY CREEK 2.1 MI E OF ILL 96 AT HULL INTCHG	BRIDGE DECK OVERLAY	\$4,260,000	PIKE	1 2025-2029
	POTENTIAL INNOVATIVE PROJECT DELIVERY METHOD PR	OJECT			
		PRESERVATION - BRIDGES			

Route / Street	Location	Improvements	Est. Cost	County	MYP Years
		TAMP Category			Past Current
I 72	OVER TR 92 (250TH ST), NS RR, HADLEY CREEK & TR 149 (315TH AVE) 1.8 MI W OF CH 4 AT BARRY INTCHG  ILLINOIS SPECIAL BRIDGE PROGRAM PROJECT.	BRIDGE DECK OVERLAY BRIDGE PAINTING BRIDGE JOINT REPLACE/REPAIR	\$9,300,000	PIKE	2 2024
		PRESERVATION - BRIDGES			
I 72	OVER TR 92 (250TH ST), NS RR, HADLEY CREEK & TR RR FLAGGER \$300,000 PIKE 149 (315TH AVE) 1.8 MI W OF CH 4 AT BARRY INTCHG RR ENGINEERING  ILLINOIS SPECIAL BRIDGE PROGRAM PROJECT.	PIKE	2 2024		
		PRESERVATION - BRIDGES			
l 72	E OF NS RR / HADLEY CREEK W OF BARRY TO E OF TR 148 (300TH ST) Miles = 6.38	DESIGNED OVERLAY SHOULDER RECONSTRUCTION PATCHING COLD MILLING UNDERDRAINS RAMP REPAIR	\$24,000,000	PIKE	1 2025-2029
Roadway Information Miles AADT True	ck Pct NHS	REHABILITATION - PAVEMENTS			
	36.1 Y				
l 72	E OF TR 148 (300TH ST) TO 0.4 MI W OF CH 3 Miles = 7.06	DESIGNED OVERLAY SHOULDER RECONSTRUCTION PATCHING COLD MILLING UNDERDRAINS BRIDGE DECK REPAIRS BRIDGE JOINT REPLACE/REPAIR	\$28,400,000	PIKE	2 2025-2029
Roadway Information Miles AADT True	ck Pct NHS	REHABILITATION - PAVEMENTS			
	36.9 Y				

Route / Street	Location	Improvements	Est. Cost	County	MYP Years
	·	TAMP Category		•	Past Current
I 72	BAY CREEK 0.9 MI W OF CH 3 AT NEW SALEM INTCHG	BRIDGE DECK OVERLAY BRIDGE JOINT REPLACE/REPAIR MISCELLANEOUS	\$1,900,000	PIKE	4 2025-2029
	POTENTIAL INNOVATIVE PROJECT DELIVERY METHOD PI	ROJECT			
		PRESERVATION - BRIDGES			
l 72	0.4 MI W OF CH 3 TO 0.4 MI E OF US 54 / ILL 107 Miles = 7.33	DESIGNED OVERLAY SHOULDER RECONSTRUCTION PATCHING COLD MILLING UNDERDRAINS RAMP REPAIR BRIDGE DECK REPAIRS BRIDGE JOINT REPLACE/REPAIR	\$20,300,000	PIKE	2 2025-2029
Roadway Information Miles AADT To 4.49 7,187	n T <u>ruck Pct NHS</u> 41.5 Y	REHABILITATION - PAVEMENTS			
I 72 US 36	AT CH 3 & ILL 107 (OVERHEAD)	BRIDGE DECK OVERLAY BRIDGE JOINT REPLACE/REPAIR	\$2,500,000	PIKE	2 2025-2029
	POTENTIAL INNOVATIVE PROJECT DELIVERY METHOD P	ROJECT			
		PRESERVATION - BRIDGES			
l 72	E OF US 54 / ILL 107 INTCHG TO SCOTT CO LINE	CRACK & JOINT SEALING	\$200,000	PIKE	1 2025-2029
		PRESERVATION - PAVEMENTS	]		

Route / Street	Location	Improvements	Est. Cost	County	MYP Years
		TAMP Category	]	•	Past Current
I 72 AT ILLINOIS R	AT ILLINOIS RIVER 3.7 MI W OF ILL 100	BRIDGE DECK OVERLAY BRIDGE JOINT REPLACE/REPAIR BRIDGE REPAIR	\$14,300,000	PIKE	1 2025-2029
	ILLINOIS SPECIAL BRIDGE PROGRAM PROJECT. POTENTIAL INNOVATIVE PROJECT DELIVERY METHOD PRO				
		PRESERVATION - BRIDGES	]		
	ILLINOIS RIVER TO W OF ILL 100 Miles = 4.30	DESIGNED OVERLAY PATCHING COLD MILLING RAMP REPAIR TREE REMOVAL	\$10,900,000	SCOTT	1 2025-2029
Roadway Information		REHABILITATION - PAVEMENTS	1		
Miles         AADT         Truck F           3.48         9,100         36.8	Pct NHS 8 Y		1		
I 72	0.5 MI W OF TO 1.5 MI E OF OLD US 36 N OF WINCHESTER Miles = 3.64	DESIGNED OVERLAY BRIDGE REMOVAL/DEMOLITION RAMP REPAIR COLD MILLING PATCHING	\$12,000,000	SCOTT	2 2025-2029
Roadway Information	Γ	REHABILITATION - PAVEMENTS	1		
Miles         AADT         Truck F           2.03         9,064         34.3	Pct NHS 3 Y		J		
I 72	72 AT OLD US 36 (OVERHEAD) AT WINCHESTER INTCHG	BRIDGE NEW DECK BRIDGE REPAIR	\$3,200,000	SCOTT	5 2025-2029
		REHABILITATION - BRIDGES		Structure Information Str Number AADT	Truck Pct NHS
				0860027 2,700	6 N

Rout	te / Street	Location	Improvements	Est. Cost	County		MYP	Years
			TAMP Category				Past	Current
I 72		1.5 MI E OF OLD US 36 TO 0.7 MI W OF US 67 Miles = 6.64	DESIGNED OVERLAY BRIDGE NEW DECK BRIDGE DECK REPAIRS BRIDGE JOINT REPLACE/REPAIR	\$25,900,000	SCOTT MORGAN		2 20	025-2029
Roadwa	y Information		REHABILITATION - PAVEMENTS	]	Structure Info			
Miles 3.42	AADT Truck P 9,150 34.2	ct NHS Y		_	Str Number 0860023	4,575	Truck Pct 34	t NHS Y
3.22	9,150 34.2				0860024	4,575	34	Y
I 72 US 36		AT S FORK MAUVAISE TERRE CREEK 0.6 MI SW OF ILL 104 SE OF JACKSONVILLE	BRIDGE NEW DECK BRIDGE APPROACH ROADWAY	\$3,600,000	MORGAN		1 20	025-2029
			REHABILITATION - BRIDGES	1	Structure Info	rmation		
		ı		1	Str Number	AADT	Truck Pct	
					0690038 0690039	4,900 4,900	32 32	Y Y
					0090039	4,900		
I 72		MAUVAISE TERRE CREEK 0.3 MI NE OF ILL 104 E OF JACKSONVILLE	BRIDGE NEW DECK	\$4,100,000	MORGAN		2 20	025-2029
			REHABILITATION - BRIDGES	1	Structure Info	rmation		
		ı		1	Str Number	AADT	Truck Pct	
					0690042	4,900 4,900	32 32	Y Y
					0690043	4,900	32	
I 72	(	0.5 MI SW OF I-72 BUS TO 0.6 MI E OF TR 284 (MATSON RD) (OVERHEAD) E OF JACKSONVILLE Miles = 5.50	DESIGNED OVERLAY RAMP REPAIR COLD MILLING PATCHING BRIDGE DECK REPAIRS BRIDGE JOINT REPLACE/REPAIR BRIDGE REPAIR	\$15,000,000	MORGAN		2 20	025-2029
Roadwa	y Information		REHABILITATION - PAVEMENTS	]				
<u>Miles</u> 3.69	AADT Truck P 14,309 24.7	ct NHS Y		_				

Route / Street			Location	Improvements	Est. Cost	County	MYP Years		
-		•		TAMP Category			Past Current		
I 72 US 36		NF	TR 232 (FOX LANE / GINDER RD) (OVERHEAD), AT ORK MAUVAISE TERRE CREEK 1.1 MI NE OF OLD 36 & OVER TR 284 (MATSON RD)	BRIDGE DECK OVERLAY BRIDGE JOINT REPLACE/REPAIR	\$3,900,000	MORGAN	2 2025-2029		
				PRESERVATION - BRIDGES					
I 72 US 36		SPI	RING CREEK 0.2 MI W OF SANGAMON CO LINE	BRIDGE NEW DECK	\$3,200,000	MORGAN	2 2025-2029		
				REHABILITATION - BRIDGES		Structure Information Str Number AADT	Truck Pct NHS		
						0690059 7,500 0690060 7,500	23 Y 23 Y		
l 72		BL۱	DF OLD CHATHAM RD TO 0.6 MI E OF MACARTHUR /D INTCHG IN SPRINGFIELD es = 3.44	R DESIGNED OVERLAY	\$7,300,000	SANGAMON	4 2025-2029		
Roadwa	y Informatio	n		REHABILITATION - PAVEMENTS					
Miles	AADT 1	Truck Pct	NHS Y						
1.42 0.07	37,779 8,200	12.0 5.2	Y Y						
0.07	3,050	3.9	Y						
0.01	3,050	3.9	N						
I 72			19 (BUFFALO / MECHANICSBURG RD INTCHG) /ERHEAD)	BRIDGE NEW DECK BRIDGE PAINTING BRIDGE REPAIR	\$3,700,000	SANGAMON	5 2024		
				REHABILITATION - BRIDGES		Structure Information Str Number AADT	Truck Pct NHS		
						0840156 1,300	12 N		

Route / Street	Location	Improvements	Est. Cost	County	MYP Years
		TAMP Category		<u> </u>	Past Current
I 72 BUS ILL 104 MORTON AVE	MAUVAISE TERRE CREEK 0.7 MI E OF ILL 267	BRIDGE REPLACEMENT	\$3,600,000	MORGAN	7 2025-2029
		RECONSTRUCTION - BRIDGES		Structure Information	
			•	Str Number         AADT           0690009         11,700	Truck Pct NHS 6 Y
I 155	OVER I-55 (SB)	BRIDGE NEW DECK BRIDGE REPAIR SLOPEWALL REPAIR MISCELLANEOUS	\$2,000,000	LOGAN	5 <b>2024</b>
		REHABILITATION - BRIDGES		Structure Information Str Number AADT	Truck Pct NHS
				0540050 4,825	23 Y
I 155	OVER I-155 (NB) & I-55 (SB)	BRIDGE NEW DECK BRIDGE REPAIR BRIDGE PAINTING	\$1,800,000	LOGAN	5 <b>2024</b>
		REHABILITATION - BRIDGES		Structure Information	
				Str Number         AADT           0540051         50	Truck Pct NHS 20 Y
I 155	0.9 MI N OF I-55 NW OF LINCOLN TO 1 MI S OF TR 33 (2300 N) AT HARTSBURG INTCHG Miles = 4.08	STANDARD OVERLAY SHOULDER RECONSTRUCTION COLD MILLING UNDERDRAINS BRIDGE DECK REPAIRS BRIDGE JOINT REPLACE/REPAIR	\$16,400,000	LOGAN	2 2025-2029
		REHABILITATION - PAVEMENTS	1		

Route / Street	t Location	Improvements	Est. Cost	County	MY	P Years
		TAMP Category			Pas	t Current
I 155	AT SUGAR CREEK 3.3 MI N OF I-55 NW OF LINCOLN	BRIDGE DECK OVERLAY BRIDGE REPAIR	\$3,400,000	LOGAN	2	2025-2029
		PRESERVATION - BRIDGES				
I 155	5 MI N OF I-55 NW OF LINCOLN TO 2 MI S OF US 136 Miles = 4.43	DESIGNED OVERLAY SHOULDER RECONSTRUCTION	\$14,200,000	LOGAN	1	2025-2029
Roadway Informat	tion	REHABILITATION - PAVEMENTS				
Miles AADT 3.22 9,650	Truck Pct NHS 23.1 Y					
I 155	AT TR 33 (2300 N) AT HARTSBURG INTCHG & AT S BRANCH PRAIRIE CREEK 0.3 MI S OF IC RR	BRIDGE DECK OVERLAY BRIDGE JOINT REPLACE/REPAIR	\$2,500,000	LOGAN	1	2025-2029
		PRESERVATION - BRIDGES				
I 172	0.2 MI N OF PIKE CO LINE TO 0.4 MI N OF ILL 96	MICROSURFACING 2 PASS	\$3,100,000	ADAMS	2	2024
ILL 110	Miles = 9.98	FOG SEAL				
		PRESERVATION - PAVEMENTS				
I 172 ILL 110	OVER BN RR 1.5 MI S OF US 24	BRIDGE SUPERSTRUCTURE REPLACE	\$6,500,000	ADAMS	2	2025-2029
		REHABILITATION - BRIDGES		Structure Information Str Number AADT	Truck I	Pct NHS
				0010050 3,700	13	Υ
				0010051 3,700	13	Υ

Route /	/ Street		Location	Improvements	Est. Cost	County	MYP Years
		•		TAMP Category			Past Current
US 24		QL	INCY MEMORIAL BRIDGE AT MISSISSIPPI RIVER	BRIDGE REPLACEMENT	\$150,000,000	ADAMS	1 2025-2029
			ILLINOIS LEAD AGENCY; MISSOURI AND ILLINOIS WILL S	HARE COST EQUALLY.			
				RECONSTRUCTION - BRIDGES	]	Structure Information	
					_	Str Number         AADT           0010019         7,525	
US 24		QL	INCY MEMORIAL BRIDGE AT MISSISSIPPI RIVER	P.E. (CONSULTANT PLANS)	\$6,000,000	ADAMS	11 2025-2029
			ILLINOIS LEAD AGENCY; MISSOURI AND ILLINOIS WILL S	HARE COST EQUALLY.			
				RECONSTRUCTION - BRIDGES			
US 24		119	24: MISSISSIPPI RIVER BRIDGES TO 0.1 MI N OF	DESIGNED OVERLAY	\$7,700,000	ADAMS	7 2025-2029
ILL 57		GA	RDNER PARK DR & ILL 57: W OF 4TH ST TO	ADA IMPROVEMENTS	ψ1,100,000	ADAMO	7 2020-2020
ILL 104			OADWAY ST IN QUINCY & ILL 104: 3RD ST TO E OF I ST	PATCHING			
3RD ST		Mil	es = 3.96				
4TH ST							
BROADWAY	Y ST						
MAINE ST							
Roadway I				REHABILITATION - PAVEMENTS			
	<u>4ADT T</u> 5,882	ruck Pct 9.3	NHS Y				
	4,367	10.5	Y				
	5,192	10.9	Y				
	5,045	11.7	Υ				
	10,120	4.2	Υ				

Route / Street		Street Location		Improvements	Est. Cost	County	MYP Years
				TAMP Category			Past Current
US 24 3RD ST		S OF	II N OF GARDNER PARK DR IN QUINCY TO 0.3 MI N 24TH ST = 3.61	DESIGNED OVERLAY	\$3,300,000	ADAMS	1 2025-2029
	ay Informa			REHABILITATION - PAVEMENTS	]		
Miles 0.79	AADT	Truck Pct 1 13.8	<u>NHS</u> Y		-		
	5,156		Y				
2.82	3,613	12.5	Y				
US 24		OF F	II E OF ILL 96 (N) TO 0.1 MI E OF E 1343RD LN E OWLER = 5.95	STANDARD OVERLAY NEW SHOULDERS MILLED RUMBLE STRIP ADA IMPROVEMENTS	\$8,700,000	ADAMS	9 2025-2029
Roadwa	ay Informa	ition		REHABILITATION - PAVEMENTS	]		
Miles	AADT	Truck Pct 1			J		
3.06	4,035	11.5	Υ				
2.89	4,350	10.6	Υ				
US 24		OF C	TR 362 (2100TH ST) W OF CAMP POINT TO ECL AMP POINT = 2.69	DESIGNED OVERLAY NEW SHOULDERS ADA IMPROVEMENTS	\$4,200,000	ADAMS	1 2025-2029
Roadwa	ay Informa	ition		REHABILITATION - PAVEMENTS	1		
Miles	AADT	Truck Pct 1			1		
2.69	4,534	12.7	Y				
US 24			OF CAMP POINT TO 0.1 MI E OF ILL 94 = 1.50	DESIGNED OVERLAY NEW SHOULDERS MILLED RUMBLE STRIP	\$1,500,000	ADAMS	5 <b>2024</b>
	ay Informa			REHABILITATION - PAVEMENTS	]		
Miles 1.50	4,018	Truck Pct 1 10.7	NHS Y				

	Improvements	Est. Cost	County	MYP Years
	TAMP Category			Past Current
POINT	INTERSECTION IMPROVEMENT LEFT TURN LANES	\$1,100,000	ADAMS	2 <b>2024</b>
	SAFETY	]		
0 0.3 MI W OF MOUNT STERLING	STANDARD OVERLAY NEW SHOULDERS COLD MILLING PATCHING	\$4,600,000	BROWN	5 <b>2024</b>
	REHABILITATION - PAVEMENTS	1		
		]		
RN / DAMON RD TO ILL PITTSFIELD RD) TO 0.5 IT TO PITTSFIELD RD	DESIGNED OVERLAY NEW SHOULDERS ADA IMPROVEMENTS	\$2,100,000	BROWN	2 2025-2029
	REHABILITATION - PAVEMENTS	1		
OF CONGRESS ST IN	DESIGNED OVERLAY ADA IMPROVEMENTS	\$700,000	SCHUYLER	4 2025-2029
	REHABILITATION - PAVEMENTS			
Γ MISSISSIPPI RIVER	BRIDGE DECK REPAIRS MISCELLANEOUS	\$920,000	ADAMS	3 2024
SOURI AND ILLINOIS WILL SHA	ARE COST EQUALLY.			
	MAINTENANCE - BRIDGES	1		
		MISCELLANEOUS OURI AND ILLINOIS WILL SHARE COST EQUALLY.	MISCELLANEOUS OURI AND ILLINOIS WILL SHARE COST EQUALLY.	MISCELLANEOUS OURI AND ILLINOIS WILL SHARE COST EQUALLY.

Route / Street	Location	Improvements	Est. Cost	County	MYP Years
	•	TAMP Category		•	Past Current
US 24 A	QUINCY BAYVIEW BRIDGE AT MISSISSIPPI RIVER	BRIDGE DECK SEALING	\$80,000	ADAMS	5 <b>2024</b>
	ILLINOIS LEAD AGENCY; MISSOURI AND ILLINOIS WILL SH	IARE COST EQUALLY.			
		PRESERVATION - BRIDGES			
US 24 A	QUINCY BAYVIEW BRIDGE AT MISSISSIPPI RIVER	BRIDGE DECK OVERLAY	\$10,000,000	ADAMS	1 2025-2029
	ILLINOIS LEAD AGENCY; MISSOURI AND ILLINOIS WILL SH	JARE COST EQUALLY.			
		MISCELLANEOUS IMPROVEMENTS			
US 51	2.7 MI N TO 0.1 MI N OF ILL 16 IN PANA Miles = 2.47	DESIGNED OVERLAY	\$1,600,000	CHRISTIAN	1 2025-2029
Roadway Information	1.5 ( 1992	REHABILITATION - PAVEMENTS			
	<u>ck Pct NHS</u> 12.5 Y				
US 51 ILL 16	US 51 / ILL 16: 0.1 MI E OF PINE ST TO E OF SPRUCE ST; US 51: S OF 6TH ST TO S OF COLD SPRINGS RD (ALL IN PANA) Miles = 0.90	STANDARD OVERLAY ADA IMPROVEMENTS COLD MILLING PATCHING	\$700,000	CHRISTIAN	2 2025-2029
Roadway Information		REHABILITATION - PAVEMENTS			
	<u>ck Pct NHS</u> 11.9 Y				
	16.3 Y				
US 51 ILL 16	US 51 / ILL 16: AT ILL 29, 1ST ST & 2ND ST; US 51 AT 3RD ST & 4TH ST (ALL IN PANA)	TRAF SIGNAL REPLACEMENT ADA IMPROVEMENTS	\$2,000,000	CHRISTIAN	2 2025-2029
		MISCELLANEOUS IMPROVEMENTS			

Route / Street	Location	Improvements	Est. Cost	County	MYP Years
		TAMP Category			Past Current
III 16	US 51 / ILL 16: E OF SPRUCE ST TO 2ND ST; US 51: 2ND ST TO S OF 6TH ST (ALL IN PANA) Miles = 0.83	RECONSTRUCTION ADA IMPROVEMENTS	\$5,100,000	CHRISTIAN	9 2025-2029
Roadway Information		RECONSTRUCTION - PAVEMENTS			
Miles         AADT         Truck F           0.83         5,521         9.9	Pct NHS P Y				
	0.2 MI S OF 345TH ST SW OF PITTSFIELD TO N OF JIM TOWN HOLLOW RD IN SUMMER HILL Miles = 3.97	DESIGNED OVERLAY	\$2,600,000	PIKE	4 2025-2029
Roadway Information		REHABILITATION - PAVEMENTS			
Miles AADT Truck F 3.97 2,850 14.0	P <u>ct NHS</u> D Y				
	PLUM POINT SLOUGH 0.8 MI N OF MISSOURI STATE LINE	BRIDGE REPLACEMENT	\$1,900,000	PIKE	5 2025-2029
		RECONSTRUCTION - BRIDGES		Structure Information Str Number AADT	Truck Pct NHS
				0750022 3,100	17 Y
	0.1 MI N OF ILL 101 TO LAFAYETTE ST IN RUSHVILLE Miles = 8.22	DESIGNED OVERLAY	\$5,700,000	SCHUYLER	1 2025-2029
Roadway Information		REHABILITATION - PAVEMENTS			
	Pot NHS 2 Y				
US 67	NW OF BLUFFS DITCH 1.8 MI NW OF ILL 100	LANDSCAPING	\$150,000	SCHUYLER	1 2024
		MISCELLANEOUS IMPROVEMENTS			

Route / Street		t	Location	Improvements	Est. Cost	t County	MYP Years
			TAMP Category			Past Current	
US 67 ILL 100 ILL 125			US 67 / ILL 100: 0.2 MI W OF ILL 125 TO 0.1 MI S OF ILL 125 & ILL 125: US 67 / ILL 100 TO 0.5 MI E OF S BLUFF SPRINGS RD Miles = 5.90	STANDARD OVERLAY COLD MILLING ADA IMPROVEMENTS	\$4,400,000	CASS	6 2024
Roadwa Miles 0.32 5.58	ny Informa AADT 5,063 4,801	<b>tion</b> Truck P 9.7 10.9	Y	REHABILITATION - PAVEMENTS			
US 67 ILL 100 ILL 104		2	US 67: HONEY POINT RD 1 MI N OF CASS CO LINE TO 2 MI E OF ILL 100 & ILL 100: US 67 TO 0.3 MI S Miles = 7.73	DESIGNED OVERLAY COLD MILLING BRIDGE REPAIR	\$6,700,000	MORGAN CASS	5 2025-2029
Roadwa Miles 1.03 6.36 0.34	ny Informa AADT 2,050 2,985 1,500	tion Truck P 25.4 20.9 17.3	Y Y	REHABILITATION - PAVEMENTS			
US 67 ILL 100		,	AT WILLOW CREEK 1.9 MI S OF CASS CO LINE	BRIDGE DECK OVERLAY	\$500,000	MORGAN	1 2025-2029
				PRESERVATION - BRIDGES			

Route / Street	Location	Improvements	Est. Cost	County	MYP Yea	ars
		TAMP Category			Past Curr	rent
US 136	MISSISSIPPI RIVER BRIDGE AT KEOKUK  ILLINOIS LEAD AGENCY; IOWA AND ILLINOIS WILL SHAR.	BRIDGE DECK OVERLAY BRIDGE REPAIR BRIDGE JOINT REPLACE/REPAIR E COST EQUALLY.	\$10,000,000	HANCOCK	9 202	24
	,	PRESERVATION - BRIDGES	]			
US 136	MISSISSIPPI RIVER BRIDGE AT KEOKUK	BRIDGE DECK SEALING	\$80,000	HANCOCK	3 2025-2	2029
	ILLINOIS LEAD AGENCY; IOWA AND ILLINOIS WILL SHAR.	E COST EQUALLY.				
		PRESERVATION - BRIDGES				
US 136 S SECOND ST	MISSISSIPPI RIVER TO 0.1 MI E OF MAIN ST IN HAMILTON Miles = 0.80	VERTICAL REALIGNMENT HORIZONTAL REALIGNMENT BRIDGE REPLACEMENT RR CROSSING IMPROVEMENT	\$16,200,000	HANCOCK	4 2025-2	2029
		RECONSTRUCTION - PAVEMENTS	]	Structure Information		
				<u>Str Number AADT</u> 0340001 5,950	Truck Pct NH 9	<u>HS</u> Y
US 136	MISSISSIPPI RIVER TO 0.1 MI E OF MAIN ST IN HAMILTON	P.E. (PHASE I) P.E. (PHASE II)	\$1,400,000	HANCOCK	1 202	24
S SECOND ST		RECONSTRUCTION - PAVEMENTS	]			
US 136 S SECOND ST	MISSISSIPPI RIVER TO 0.1 MI E OF MAIN ST IN HAMILTON	LAND ACQUISITION	\$1,250,000	HANCOCK	2 2025-2	 2029
		RECONSTRUCTION - PAVEMENTS	]			

Route / Street	Location	Improvements	Est. Cost	County	MYP Years
		TAMP Category			Past Current
US 136 S SECOND ST	MISSISSIPPI RIVER TO 0.1 MI E OF MAIN ST IN HAMILTON	UTILITY ADJUSTMENT	\$400,000	HANCOCK	4 2025-2029
		RECONSTRUCTION - PAVEMENTS			
US 136 ILL 96	US 136: 0.1 MI E OF MAIN ST IN HAMILTON TO 0.1 MI E OF HAMILTON ECL & ILL 96: US 136 TO S OF US 136 IN HAMILTON Miles = 1.95	DESIGNED OVERLAY ADA IMPROVEMENTS	\$2,000,000	HANCOCK	4 2025-2029
Roadway Information		REHABILITATION - PAVEMENTS	]		
Miles AADT Truck			1		
-, -	0.2 Y 8.0 N				
US 136	0.1 MI E OF HAMILTON ECL TO 0.3 MI E OF EAST ST IN ELVASTON Miles = 4.28	DESIGNED OVERLAY ADA IMPROVEMENTS	\$3,800,000	HANCOCK	1 2025-2029
Roadway Information	Γ	REHABILITATION - PAVEMENTS	1		
Miles AADT Truck	<u>c Pct NHS</u>		J		
4.28 3,733 10	6.4 Y				
US 136 ILL 94	US 136: E OF MARION ST TO W OF 1500 N & ILL 94: N OF US 136 TO US 136 (ALL IN CARTHAGE) Miles = 1.18	STANDARD OVERLAY ADA IMPROVEMENTS	\$1,900,000	HANCOCK	5 2025-2029
Roadway Information		REHABILITATION - PAVEMENTS	]		
Miles AADT Truck			1		
•	2.6 Y				
0.04 3,150	8.9 N				

Rout	e / Street		Location		Improvements	Est. Cost	County	MY	P Years
					TAMP Category			Pas	Current
US 136 ILL 78 ILL 97		S T	S 136: ILLINOIS RIVER BRIDGE TO S OF R. T; ILL 97: US 136 TO S MCKINLEY ST; ILL 7: O S OF ILLINOIS ST (ALL IN HAVANA) liles = 0.91		RECONSTRUCTION ADA IMPROVEMENTS VERTICAL REALIGNMENT BI-DIRECT LEFT TURN LANE	\$6,000,000	,000,000 MASON		2025-2029
Roadwa	y Informati				RECONSTRUCTION - PAVEMENTS				
Miles 0.72		Truck Pc 11.2	t <u>NHS</u> Y			l			
0.72	6,406 3,350	11.2	r N						
0.10	3,330	4.8	N						
	3,100	4.0	IN						
US 136 ILL 78 ILL 97		C	S 136: ILLINOIS RIVER BRIDGE TO E OF HARLOTTE AVE; ILL 97: US 136 TO S MCKI LL 78: US 136 TO N OF IM RR (ALL IN HAVAI		LAND ACQUISITION	\$500,000 MASON	MASON	5	2025-2029
					RECONSTRUCTION - PAVEMENTS				
US 136 ILL 78 ILL 97		С	S 136: ILLINOIS RIVER BRIDGE TO E OF HARLOTTE AVE; ILL 97: US 136 TO S MCKI L 78: US 136 TO N OF IM RR (ALL IN HAVAI		UTILITY ADJUSTMENT	\$250,000	MASON	5	2025-2029
					RECONSTRUCTION - PAVEMENTS				
US 136 ILL 97			T WATER ST, SCHRADER ST & PROMENAI AVANA	DE ST IN	TRAF SIGNAL REPLACEMENT ADA IMPROVEMENTS	\$1,200,000	MASON	2	2025-2029
					MISCELLANEOUS IMPROVEMENTS				
US 136		Н	OF RANDOLPH ST TO E OF CHARLOTTE A AVANA liles = 0.40	AVE IN	DESIGNED OVERLAY ADA IMPROVEMENTS INTERSECTION IMPROVEMENT	\$900,000	MASON	5	2025-2029
	y Informati				REHABILITATION - PAVEMENTS				
Miles 0.40	5,580	Truck Pc	t <u>NHS</u> Y			1			
0.40	ა,აიი	13.1	ī						

Route / Street	Location	Improvements	Est. Cost	County	MYP Years
		TAMP Category			Past Current
US 136 ILL 29	0.1 MI E OF FORREST CITY RD (CR 2800 E) TO SAN JOSE WCL Miles = 11.54	CAPE SEAL GRINDING FOG SEAL	\$1,600,000	MASON	2 <b>2024</b>
		PRESERVATION - PAVEMENTS			
US 136	MASON CO LINE IN SAN JOSE TO 0.5 MI W OF I-155 Miles = 7.48	DESIGNED OVERLAY	\$6,000,000	LOGAN	1 2025-2029
Roadway Information		REHABILITATION - PAVEMENTS	1		
Miles         AADT         Truck           7.48         2,343         27.	Pct NHS 5 Y		1		
ILL 4 VETERANS PKWY	AT SPRING CREEK 0.3 MI S OF ILL 97 (JEFFERSON ST) IN SPRINGFIELD	BRIDGE DECK OVERLAY BRIDGE JOINT REPLACE/REPAIR BRIDGE REPAIR MISCELLANEOUS	\$2,000,000	SANGAMON	2 <b>2024</b>
		PRESERVATION - BRIDGES			
ILL 4 VETERANS PKWY	0.2 MI N OF GREENBRIAR DR TO 0.1 MI S OF PRAIRIE CROSSING DR IN SPRINGFIELD Miles = 2.98	DESIGNED OVERLAY	\$8,100,000	SANGAMON	5 2025-2029
Roadway Information		REHABILITATION - PAVEMENTS	]		
Miles         AADT         Truck           2.98         26,630         4.					
ILL 4 VETERANS PKWY	AT LINDBERGH BLVD IN SPRINGFIELD	INTERSECTION RECONSTN LEFT TURN LANES TRAF SIGNAL REPLACEMENT	\$4,000,000	SANGAMON	3 2025-2029
	Г	SAFETY	1		

Route / Street	Location	Improvements	Est. Cost	County	MYP Years
		TAMP Category			Past Current
ILL 4 VETERANS PKWY (SOUTHBOUND)	OVER NS RR & GATEWAY WEST RR 0.1 M N OF I-72 INTCHG IN SPRINGFIELD	BRIDGE DECK OVERLAY	\$2,200,000	SANGAMON	5 2025-2029
		PRESERVATION - BRIDGES			
ILL 4	0.2 MI N OF MANSION RD TO N OF TEAL DR IN CHATHAM Miles = 1.18	DESIGNED OVERLAY ADA IMPROVEMENTS	\$4,100,000	SANGAMON	5 2025-2029
Roadway Information		REHABILITATION - PAVEMENTS			
	<u>K Pct NHS</u> 4.0 Y				
ILL 4	N OF GEORGE ST IN VIRDEN TO S OF MOUND ST IN GIRARD Miles = 3.25	DESIGNED OVERLAY	\$2,800,000	MACOUPIN	1 2025-2029
Roadway Information		REHABILITATION - PAVEMENTS			
	<u>k Pct NHS</u> 6.7 Y				
ILL 4	DITCHES 1.2 MI & 0.4 MI N OF CENTER ST N OF GIRARD	CULVERT REPLACEMENT	\$1,100,000	MACOUPIN	1 2025-2029
		MISCELLANEOUS IMPROVEMENTS			

Route / Street	Location	Improvements	Est. Cost	County	M,	P Years
	•	TAMP Category			Pas	st Current
ILL 4	S OF NORTH ST IN GIRARD TO N OF CAMBRIDGE RD S OF GIRARD Miles = 1.14	DESIGNED OVERLAY STANDARD OVERLAY COLD MILLING PARKING IMPROVEMENT ADA IMPROVEMENTS PATCHING	\$1,900,000	MACOUPIN	5	2024
Roadway Information Miles AADT Truck I 1.14 3,282 6.	Pct NHS 3 Y	REHABILITATION - PAVEMENTS				
ILL 4	N OF HAIG RD N OF CARLINVILLE TO N OF N BROAD ST IN CARLINVILLE Miles = 0.63	DESIGNED OVERLAY CURB AND GUTTER COLD MILLING PATCHING SIDEWALKS ADA IMPROVEMENTS	\$1,500,000	MACOUPIN	2	2025-2029
Roadway Information Miles AADT Truck I 0.63 4,620 10.	Pct NHS 6 Y	REHABILITATION - PAVEMENTS				
ILL 4	N OF N BROAD ST IN CARLINVILLE TO N OF CARLINVILLE SQUARE IN CARLINVILLE Miles = 0.62	RECONSTRUCTION CURB AND GUTTER TRAF SIGNAL REPLACEMENT ADA IMPROVEMENTS	\$4,100,000	MACOUPIN	2	2025-2029
Roadway Information Miles AADT Truck I 0.62 7,327 5.	Pct NHS 8 Y	RECONSTRUCTION - PAVEMENTS				

Route / Street	Location	Improvements	Est. Cost	County	MYP Years
		TAMP Category			Past Current
ILL 108	ILL 4/108: S SIDE OF CARLINVILLE SQUARE TO ILL 4/108 E JCT; ILL 4: ILL 4/108 E JCT TO CARLINVILLE SCL; ILL 108: AT ILL 4/108 E JCT (ALL IN CARLINVILLE) Miles = 0.82	STANDARD OVERLAY PATCHING PARKING IMPROVEMENT COLD MILLING ADA IMPROVEMENTS	\$2,400,000	MACOUPIN	5 <b>2024</b>
Roadway Information Miles AADT Truck F 0.79 5,982 5.	Pct NHS 3 Y	REHABILITATION - PAVEMENTS			
0.03 3,150 5.					
	CARLINVILLE SCL TO LITCHFIELD RD Miles = 4.52	DESIGNED OVERLAY  NEW SHOULDERS  CULVERT REPLACEMENT  MILLED RUMBLE STRIP	\$5,300,000	MACOUPIN	4 2025-2029
Roadway Information		REHABILITATION - PAVEMENTS			
Miles AADT Truck F 4.52 3,967 5.6	Pct NHS 8 Y				
	LITCHFIELD RD TO NCL OF EAST GILLESPIE Miles = 6.17	DESIGNED OVERLAY	\$3,800,000	MACOUPIN	1 2025-2029
Roadway Information		REHABILITATION - PAVEMENTS			
Miles AADT Truck F 6.17 3,700 6.9	Pct NHS 5 Y				
ILL 4	DITCH 4.9 MI N OF ILL 16 N OF GILLESPIE	CULVERT REPLACEMENT	\$520,000	MACOUPIN	1 2025-2029
		MISCELLANEOUS IMPROVEMENTS			

Route / Street	Location	Improvements	Est. Cost	County	MYP Years
		TAMP Category			Past Current
ILL 4 ILL 16	ILL 4: NCL OF EAST GILLESPIE TO ILL 16 & ILL 16: W OF CLAY ST IN GILLESPIE TO 0.1 MI E OF ILL 4 Miles = 0.93	DESIGNED OVERLAY STANDARD OVERLAY STORM SEWER (NEW) NEW SHOULDERS CURB AND GUTTER SIDEWALKS ADA IMPROVEMENTS	\$3,100,000	MACOUPIN	5 2025-2029
Roadway Information Miles AADT Truck		REHABILITATION - PAVEMENTS			
	7.8 Y 6.6 Y				
ILL 4 ILL 16	ILL 4: NCL OF EAST GILLESPIE TO ILL 16 & ILL 16: W OF CLAY ST IN GILLESPIE TO 0.1 MI E OF ILL 4	UTILITY ADJUSTMENT	\$150,000	MACOUPIN	5 2024
		REHABILITATION - PAVEMENTS			
ILL 4	AT ILL 16 IN EAST GILLESPIE	TRAF SIGNAL REPLACEMENT	\$400,000	MACOUPIN	1 2025-2029
		MISCELLANEOUS IMPROVEMENTS			
ILL 9	ECL OF LA HARPE TO W OF PARK LN / G ST IN LA HARPE Miles = 1.20	DESIGNED OVERLAY ADA IMPROVEMENTS	\$1,600,000	HANCOCK	1 2025-2029
	<u>c Pct NHS</u> 9.6 N	REHABILITATION - PAVEMENTS			
1.20 2,119	0.0 14				

Route / Street	Location	Improvements	Est. Cost	County	MYP Years
	•	TAMP Category		•	Past Current
ILL 9 ILL 94	W OF KEOKUK JUNCTION RAILWAY 3.2 MI W OF LAHARPE TO W OF 2400 E ST Miles = 3.01	DESIGNED OVERLAY	\$2,000,000	HANCOCK	1 2025-2029
Roadway Information		REHABILITATION - PAVEMENTS			
	<u>k Pct NHS</u> 4.6 N				
ILL 10	CRANE CREEK 1.4 MI N OF EASTON NCL	BRIDGE REPLACEMENT	\$2,000,000	MASON	5 2025-2029
		RECONSTRUCTION - BRIDGES		Structure Information Str Number AADT	Truck Pct NHS
				0630005 525	11 N
ILL 10 ILL 121 I 55 BUS	ILL 10/121: 0.1 MI E OF COLLEGE ST TO LOGAN ST; I-55 BUS / ILL 10/121: LOGAN ST TO NW OF KICKAPOO ST (ALL IN LINCOLN) Miles = 1.01	RECONSTRUCTION WIDENING EXISTING PAVEMENT TRAF SIGNAL REPLACEMENT CURB AND GUTTER SIDEWALKS ADA IMPROVEMENTS	\$9,400,000	LOGAN	7 2025-2029
Roadway Information		RECONSTRUCTION - PAVEMENTS			
	<u>k Pct NHS</u> 7.8 Y				
ILL 10 ILL 121 I 55 BUS	ILL 10/121: 0.1 MI E OF COLLEGE ST TO LOGAN ST; I-55 BUS / ILL 10/121: LOGAN ST TO NW OF KICKAPOO ST (ALL IN LINCOLN)	LAND ACQUISITION	\$1,200,000	LOGAN	2 2025-2029
		RECONSTRUCTION - PAVEMENTS			

Route / Street	Location	Improvements	Est. Cost	County	MYP Years
	•	TAMP Category		•	Past Current
ILL 10 ILL 121 I 55 BUS	ILL 10/121: 0.1 MI E OF COLLEGE ST TO LOGAN ST; I-55 BUS / ILL 10/121: LOGAN ST TO NW OF KICKAPOO ST (ALL IN LINCOLN)	UTILITY ADJUSTMENT	\$600,000	LOGAN	2 2025-2029
		RECONSTRUCTION - PAVEMENTS			
ILL 10 ILL 121 I 55 BUS KEOKUK ST	NW OF KICKAPOO ST TO S OF PULASKI ST IN LINCOLN Miles = 1.33	DESIGNED OVERLAY TRAF SIGNAL REPLACEMENT ADA IMPROVEMENTS	\$2,100,000	LOGAN	1 2025-2029
LIMIT ST					
Roadway Information		REHABILITATION - PAVEMENTS			
Miles         AADT         Truck           1.33         5,811         12	Pct NHS 5 Y		•		
ILL 10	ILL 121 (KEOKUK ST) IN LINCOLN TO 4.9 MI E Miles = 4.85	DESIGNED OVERLAY CULVERT REPLACEMENT	\$4,600,000	LOGAN	1 2025-2029
Roadway Information	D	REHABILITATION - PAVEMENTS			
Miles AADT Truck 1.23 2,500 16	Pct NHS .0 N				
3.62 2,052 16	4 N				

Route	e / Street	Location	Improvements	Est. Cost	County	MYP Years
			TAMP Category			Past Current
ILL 16 ILL 111 ILL 267		ILL 16: JERSEY CO LINE TO E OF ROSE LN IN SHIPMAN; ILL 111/267: N OF TO 0.1 MI S OF ILL 16 Miles = 6.09	STANDARD OVERLAY NEW SHOULDERS CULVERT (NEW) CULVERT REPLACEMENT COLD MILLING CULVERT EXTENSION ADA IMPROVEMENTS PATCHING	\$14,000,000	MACOUPIN	11 2025-2029
	Information	NA NIJO	REHABILITATION - PAVEMENTS			
Miles 5.98	AADT Truck P 2,606 11.4	P <u>ct NHS</u> X Y				
0.03	4,300 13.3					
0.08	4,500 13.4	Y Y				
ILL 16		JERSEY CO LINE TO E OF ROSE LN IN SHIPMAN	UTILITY ADJUSTMENT	\$1,000,000	MACOUPIN	8 2024
			REHABILITATION - PAVEMENTS			
ILL 16		E OF ROSE LN IN SHIPMAN TO 0.3 MI W OF ILL 159 Miles = 4.22	DESIGNED OVERLAY BRIDGE REPLACEMENT NEW SHOULDERS CULVERT EXTENSION COLD MILLING CULVERT REPLACEMENT CULVERT REMOVAL	\$10,200,000	MACOUPIN	7 2025-2029
Miles		<u>Pct NHS</u>	REHABILITATION - PAVEMENTS		Structure Information Str Number AADT	Truck Pct NHS
4.22	2,194 7.1	Υ			0590004 2,300	6 Y

Route / Street	Location	Improvements	Est. Cost	County	MYP Years
		TAMP Category		•	Past Curre
ILL 16	E OF ROSE LN IN SHIPMAN TO 0.3 MI W OF ILL 159	LAND ACQUISITION	\$350,000	MACOUPIN	4 2024
		REHABILITATION - PAVEMENTS			
ILL 16 E	E OF ROSE LN IN SHIPMAN TO 0.3 MI W OF ILL 159	UTILITY ADJUSTMENT	\$375,000	MACOUPIN	5 <b>2024</b>
		REHABILITATION - PAVEMENTS			
ILL 16	0.1 MI E OF ILL 4 (SPRINGFIELD RD) IN E GILLESPIE TO MONTGOMERY CO LINE Miles = 6.90	DESIGNED OVERLAY	\$5,900,000	MACOUPIN	4 2025-20
Roadway Information	1	REHABILITATION - PAVEMENTS			
Miles AADT Tr 6.90 3,812	ruck Pct NHS 7.0 Y				
ILL 16	MONROE ST TO 0.1 MI W OF ECL IN LITCHFIELD Miles = 1.98	DESIGNED OVERLAY ADA IMPROVEMENTS	\$2,600,000	MONTGOMERY	4 2025-20
Roadway Information	1	REHABILITATION - PAVEMENTS			
Miles AADT Tr 1.98 8,210	ruck Pct NHS 7.8 Y		l		
ILL 16	S OF MILLER ST IN SCHRAM CITY TO S OF GIBSON ST IN NOKOMIS Miles = 13.56	STANDARD OVERLAY MISCELLANEOUS COLD MILLING ADA IMPROVEMENTS PATCHING PARKING IMPROVEMENT	\$11,600,000	MONTGOMERY	5 2025-20
Roadway Information Miles AADT Tr 13.56 2,558	nuck Pct NHS 7.6 Y	REHABILITATION - PAVEMENTS			

Route /	/ Street	Location	Improvements	Est. Cost	County	M	P Years
			TAMP Category			Pas	st Current
ILL 16		BIG FOUR RESERVOIR OVERFLOW 1 MI E OF WCL OF SCHRAM CITY	BRIDGE REPLACEMENT	\$1,900,000	MONTGOMERY	5	2024
			RECONSTRUCTION - BRIDGES		Structure Information Str Number AADT 0680011 3,150	Truck 7	Pct NHS Y
ILL 16		S OF MILLER ST IN SCHRAM CITY TO S OF GIBSON ST IN NOKOMIS (SMALL CULVERTS)	CULVERT REPLACEMENT CULVERT EXTENSION	\$3,200,000	MONTGOMERY	1	2025-2029
			MISCELLANEOUS IMPROVEMENTS				
ILL 16		AT LITTLE CREEK TRIB 1.3 MI NE OF SCHRAM CITY NCL & AT E FORK SHOAL CREEK 2.1 MI SW OF SPRUCE ST IN NOKOMIS	BRIDGE DECK OVERLAY	\$900,000	MONTGOMERY	1	2025-2029
			PRESERVATION - BRIDGES				
ILL 16		S OF SINGER AVE IN NOKOMIS TO 0.3 MI N OF CHRISTIAN CO LINE Miles = 4.69	DESIGNED OVERLAY ADA IMPROVEMENTS	\$3,100,000	MONTGOMERY CHRISTIAN	4	2025-2029
	nformation		REHABILITATION - PAVEMENTS				
	ADT Truck 1,750 9.	Pct NHS 7 Y					
	1,700 12.						

CULVERT REPLACEMENT   \$1,800,000   MENARD   1 2025-202	Route / Street	Location	Improvements	Est. Cost	County	MYP Years
RECONSTRUCTION - BRIDGES			TAMP Category		-	Past Current
ILL 29	ILL 29		CULVERT REPLACEMENT	\$1,800,000	MENARD	1 2025-2029
ILL 29			RECONSTRUCTION - BRIDGES		Str Number AADT	
CANTRALL   Miles = 3.07					0652001 2,000	14 N
Miles   AADT   Truck Pct   NHS   3.07   6,366   5,6   N	ILL 29	CANTRALL		\$4,300,000	SANGAMON	12 2025-2029
ILL 29		D	REHABILITATION - PAVEMENTS			
ILL 29 MENARD CO LINE TO ANDREW RD UTILITY ADJUSTMENT \$200,000 SANGAMON 10 2025-202  REHABILITATION - PAVEMENTS  ILL 29 N OF FISHER RD S OF CANTRALL TO 0.1 MI S OF ANDREW RD (INCL INT AT ANDREW RD) INTERSECTION RECONSTN NEW SHOULDERS TRAF SIGNAL REPLACEMENT MILLED RUMBLE STRIP  Roadway Information  Miles AADT Truck Pct NHS 2.65 6,210 4.1 N						
ILL 29 MENARD CO LINE TO ANDREW RD UTILITY ADJUSTMENT \$200,000 SANGAMON 10 2025-202  REHABILITATION - PAVEMENTS  ILL 29 N OF FISHER RD S OF CANTRALL TO 0.1 MI S OF ANDREW RD (INCL INT AT ANDREW RD) INTERSECTION RECONSTN NEW SHOULDERS TRAF SIGNAL REPLACEMENT MILLED RUMBLE STRIP  Roadway Information Miles AADT Truck Pct NHS 2.65 6,210 4.1 N	ILL 29		LAND ACQUISITION	\$400,000	SANGAMON	4 2025-2029
ILL 29 N OF FISHER RD S OF CANTRALL TO 0.1 MI S OF ANDREW RD (INCL INT AT ANDREW RD) INTERSECTION RECONSTN NEW SHOULDERS TRAF SIGNAL REPLACEMENT MILLED RUMBLE STRIP  Roadway Information Miles AADT Truck Pct NHS 2.65 6,210 4.1 N			REHABILITATION - PAVEMENTS			
ILL 29  N OF FISHER RD S OF CANTRALL TO 0.1 MI S OF ANDREW RD (INCL INT AT ANDREW RD) INTERSECTION RECONSTN NEW SHOULDERS TRAF SIGNAL REPLACEMENT MILLED RUMBLE STRIP  Roadway Information Miles AADT Truck Pct NHS 2.65 6,210 4.1 N  PERMANDREW RD (INCL INT AT ANDREW RD) INTERSECTION RECONSTN NEW SHOULDERS TRAF SIGNAL REPLACEMENT MILLED RUMBLE STRIP  REHABILITATION - PAVEMENTS	ILL 29	MENARD CO LINE TO ANDREW RD	UTILITY ADJUSTMENT	\$200,000	SANGAMON	10 2025-2029
ANDREW RD (INCL INT AT ANDREW RD) Miles = 2.92  INTERSECTION RECONSTN NEW SHOULDERS TRAF SIGNAL REPLACEMENT MILLED RUMBLE STRIP  Roadway Information Miles AADT Truck Pct NHS 2.65 6,210 4.1 N  INTERSECTION RECONSTN NEW SHOULDERS TRAF SIGNAL REPLACEMENT MILLED RUMBLE STRIP  REHABILITATION - PAVEMENTS			REHABILITATION - PAVEMENTS			
Miles AADT Truck Pct NHS 2.65 6,210 4.1 N	ILL 29	ANDREW RD (INCL INT AT ANDREW RD)	INTERSECTION RECONSTN NEW SHOULDERS TRAF SIGNAL REPLACEMENT	\$5,300,000	SANGAMON	14 2025-2029
2.65 6,210 4.1 N		D.A. NIJO	REHABILITATION - PAVEMENTS			
0.27 Z,720 5.5 N	•	.5 N				

Route / Street	Location	Improvements	Est. Cost	County	MYP Years
		TAMP Category			Past Curre
ILL 29	N OF FISHER RD S OF CANTRALL TO 0.1 MI S OF ANDREW RD (INCL INT AT ANDREW RD)	LAND ACQUISITION	\$500,000	SANGAMON	10 <b>2024</b>
		REHABILITATION - PAVEMENTS			
ILL 29	0.1 MI S OF ANDREW RD TO ESTILL DR 1.6 MI N OF ILL 4 IN SPRINGFIELD	CRACK & JOINT SEALING	\$50,000	SANGAMON	2 <b>2024</b>
		PRESERVATION - PAVEMENTS			
ILL 29	AT SANGAMON RIVER 2.7 MI N OF ILL 4 (VETERANS PKWY) N OF SPRINGFIELD	BRIDGE DECK OVERLAY BRIDGE JOINT REPLACE/REPAIR	\$3,200,000	SANGAMON	2 2025-20
		PRESERVATION - BRIDGES			
ILL 29 SANGAMON AVE	AT DIRKSEN PKWY IN SPRINGFIELD	INTERSECTION RECONSTN LEFT TURN LANES TRAF SIGNAL REPLACEMENT BIKEWAY ADA IMPROVEMENTS	\$16,500,000	SANGAMON	5 2025-20
		SAFETY			

Route / St	reet	Location	Improvements	Est. Cost	County	MYP Y	
			TAMP Category			Past Cu	urrent
ILL 29 DIRKSEN PKW	Υ (	0.2 MI S OF CLEAR LAKE AVE TO 0.1 MI S OF S GRAND AVE IN SPRINGFIELD Miles = 1.07	DESIGNED OVERLAY	\$3,300,000	SANGAMON	8 202	25-2029
Roadway Info			REHABILITATION - PAVEMENTS				
Miles AAD 0.88 17,4							
0.11 13,1							
ILL 29	I	0.2 MI SE OF JOHNS ST TO 0.2 MI S OF CARDINAL HILL RD IN ROCHESTER Miles = 0.51	DESIGNED OVERLAY ADA IMPROVEMENTS	\$1,500,000	SANGAMON	5 2029	25-2029
Roadway Info	rmation		REHABILITATION - PAVEMENTS				
Miles AAD	T Truck P						
0.45 8,25		Υ					
0.06 7,90	9.5	Y					
ILL 29		0.2 MI S OF ILL 104 TO S OF JOHN ST IN TAYLORVILLE Miles = 1.04	DESIGNED OVERLAY ADA IMPROVEMENTS	\$2,200,000	CHRISTIAN	5 202	25-2029
Roadway Info	rmation		REHABILITATION - PAVEMENTS				
Miles AAD 1.04 12,8	T Truck P	et NHS Y		1			
ILL 29		AT CHENEY ST, BIDWELL ST & WILSON ST IN FAYLORVILLE	TRAF SIGNAL REPLACEMENT TRAF SIGNAL MODERNIZATION ADA IMPROVEMENTS	\$1,300,000	CHRISTIAN	2 202	25-2029
			MISCELLANEOUS IMPROVEMENTS				
ILL 29	-	S OF JOHN ST TO W OF MCADAM DR IN TAYLORVILLE Miles = 1.09	RECONSTRUCTION ADA IMPROVEMENTS	\$7,600,000	CHRISTIAN	2 202	25-2029
Roadway Info Miles AAD		et NHS	RECONSTRUCTION - PAVEMENTS				
1.09 11,6		Υ					

Rout	e / Street	Location	Improvements	Est. Cost	County		P Years
			TAMP Category			Pas	t Current
ILL 29		AT SPRESSER ST / PARK ST, WALNUT ST & CHEROKEE ST IN TAYLORVILLE	TRAF SIGNAL REPLACEMENT ADA IMPROVEMENTS	\$1,400,000	CHRISTIAN	2	2025-2029
			MISCELLANEOUS IMPROVEMENTS				
ILL 29		W OF MAIN CROSS ST IN TAYLORVILLE TO S OF VELMA RD S OF TAYLORVILLE Miles = 3.57	DESIGNED OVERLAY	\$3,400,000	CHRISTIAN	3	2025-2029
Roadwa	y Information		REHABILITATION - PAVEMENTS				
Miles 3.57	AADT Truck P 6,004 7.0	oct NHS O Y					
ILL 29		AT DITCH 0.2 MI S OF TR 255 (800 N) S OF OWANECO	CULVERT REPLACEMENT	\$570,000	CHRISTIAN	1	2025-2029
			MISCELLANEOUS IMPROVEMENTS				
ILL 29		LOCUST CREEK TRIB 0.3 MI SE OF 700N RD SE OF MILLERSVILLE	BRIDGE REPLACEMENT	\$2,000,000	CHRISTIAN	9	2024
			RECONSTRUCTION - BRIDGES		Structure Information Str Number AADT		Pct NHS
					0110012 4,300	11	Υ
ILL 48		AT S FORK SANGAMON RIVER 1.7 MI SW OF OLD ILL 48 (SPRESSER ST) SW OF TAYLORVILLE	BRIDGE DECK OVERLAY BRIDGE JOINT REPLACE/REPAIR	\$1,800,000	CHRISTIAN	2	2024
			PRESERVATION - BRIDGES				

Route / Street	Location	Improvements	Est. Cost	County	MYP Years
		TAMP Category		•	Past Current
	DEWITT CO LINE TO 0.1 MI S OF TR 197A (700TH ST) E OF MT PULASKI Miles = 6.94	DESIGNED OVERLAY ADA IMPROVEMENTS	\$4,700,000	LOGAN	1 2025-2029
Roadway Information		REHABILITATION - PAVEMENTS	]		
Miles AADT Truck F 6.94 1,058 15.4	Pot NHS 4 N				
	0.1 MI S OF TR 197A (700TH ST) E OF MT PULASKI TO N OF ILL 121 Miles = 1.43	DESIGNED OVERLAY	\$1,100,000	LOGAN	10 2025-2029
Roadway Information		REHABILITATION - PAVEMENTS	]		
Miles AADT Truck F 1.43 1,200 14.2	Pct NHS 2 N				
ILL 54 MCDONALD ST	AT MCDONALD ST SE OF MT PULASKI	INTERSECTION IMPROVEMENT LEFT TURN LANES RIGHT TURN LANE	\$500,000	LOGAN	13 2025-2029
		SAFETY	]		
			_		
	WOLF CREEK 1.6 MI E OF BARCLAY Miles = 0.26	CULVERT REPLACEMENT VERTICAL REALIGNMENT	\$3,500,000	SANGAMON	19 2025-2029
		RECONSTRUCTION - BRIDGES	1	Structure Information	
	'			Str Number         AADT           0842002         2,350	Truck Pct NHS 8 N
	0.1 MI W OF PRAIRIE SCHOOL RD TO N OF BISSELL RD IN SPRINGFIELD Miles = 5.42	DESIGNED OVERLAY  NEW SHOULDERS  ADA IMPROVEMENTS	\$4,700,000	SANGAMON	5 2025-2029
Roadway Information		REHABILITATION - PAVEMENTS	1		
Miles AADT Truck F 1.14 2,350 8.9			-		
4.28 4,714 6.2					

Route / Street	Location	Improvements	Est. Cost	County	MYP Years
		TAMP Category		•	Past Current
ILL 54	AT DITCH 0.1 MI SW OF TR 438A (TAFT RD) NE OF SPAULDING; AT DITCH 0.8 MI & 0.2 MI NE OF TR 137D (BISSELL RD) NE OF SPRINGFIELD	CULVERT REHABILITATION MISCELLANEOUS	\$215,000	SANGAMON	1 2025-2029
		MISCELLANEOUS IMPROVEMENTS			
ILL 54	AT MAIN ST IN SPAULDING	INTERSECTION RECONSTN LEFT TURN LANES TRAF SIGNAL INSTALLATION RR INTERCONNECT	\$3,300,000	SANGAMON	5 2025-2029
		SAFETY			
ILL 54	AT MAIN ST IN SPAULDING	RR ENGINEERING RR FLAGGER	\$200,000	SANGAMON	1 2024
		SAFETY			
ILL 54	AT MAIN ST IN SPAULDING	LAND ACQUISITION	\$100,000	SANGAMON	5 2025-2029
		SAFETY			
ILL 57	0.4 MI N TO 0.7 MI S OF MILL CREEK N OF MARBLEHEAD Miles = 1.11	RELOCATION	\$8,600,000	ADAMS	1 2025-2029
	5	INITIAL CONSTRUCTION - PAVEMENTS			

Route	e / Street	Location	Improvements	Est. Cost	County	MYP Years
			TAMP Category			Past Current
ILL 57	0.4 MI N TO 0.7 M MARBLEHEAD	IS OF MILL CREEK N OF	UTILITY ADJUSTMENT	\$450,000	ADAMS	1 2025-2029
			INITIAL CONSTRUCTION - PAVEMENTS			
ILL 57	MILL CREEK AT N	MARBLEHEAD	BRIDGE REPLACEMENT	\$6,700,000	ADAMS	8 2025-2029
			RECONSTRUCTION - BRIDGES		Structure Information           Str Number         AADT           0010015         4,150	Truck Pct NHS
ILL 57	MILL CREEK AT N	MARBLEHEAD	P.E. (PHASE I) P.E. (PHASE II) P.E. (CONSULTANT PLANS)	\$1,000,000	ADAMS	1 2024
			RECONSTRUCTION - BRIDGES			
ILL 57	0.3 MI S OF MILL SE OF I-172 Miles = 4.81	CREEK AT MARBLEHEAD TO 0.2 MI	STANDARD OVERLAY COLD MILLING PATCHING	\$2,500,000	ADAMS	2 2025-2029
	Information AADT Truck Pct NHS 4,086 19.9 Y		REHABILITATION - PAVEMENTS			
0.14	1,100 16.4 Y					
0.03	1,100 16.4 N					

Route / Street	Location	Improvements	Est. Cost	County	MYP Years
		TAMP Category			Past Current
ILL 57	HARKNESS CREEK AT BLUFF HALL	BRIDGE REPLACEMENT	\$2,100,000	ADAMS	5 2025-2029
		RECONSTRUCTION - BRIDGES		Structure Information Str Number AADT 0010016 4,000	Truck Pct NHS 18 Y
ILL 61	FLOUR CREEK 2.8 MI E OF ILL 94	BRIDGE REPLACEMENT	\$2,100,000	HANCOCK	5 2025-2029
		RECONSTRUCTION - BRIDGES		Structure Information Str Number AADT 0340006 1,350	Truck Pct NHS 14 N
ILL 61 ILL 94	BIG NECK CREEK 0.5 MI N ILL 94	BRIDGE REPLACEMENT	\$1,900,000	ADAMS	5 2025-2029
		RECONSTRUCTION - BRIDGES		Structure Information Str Number AADT 0010002 750	Truck Pct NHS 16 N
ILL 61	BIG NECK CREEK 0.1 MI W OF ILL 94	BRIDGE REPLACEMENT	\$1,800,000	ADAMS	8 2025-2029
		RECONSTRUCTION - BRIDGES		Structure Information Str Number AADT 0010003 625	Truck Pct NHS 7 N

Route / Street	Location	Improvements	Est. Cost	County	MY	P Years
	•	TAMP Category		•	Pas	t Current
ILL 78	S OF ILLINOIS ST TO 0.1 MI N OF IM RR IN HAVANA Miles = 0.82	STANDARD OVERLAY CURB AND GUTTER ADA IMPROVEMENTS	\$1,100,000	MASON	5	2025-2029
Roadway Information		REHABILITATION - PAVEMENTS				
Miles AADT Truck 0.82 2,894 11	Pct NHS .9 N					
ILL 78	SNAKE CREEK 3.4 MI N OF JACKSONVILLE NCL	BRIDGE REPLACEMENT	\$2,200,000	MORGAN	5	2025-2029
		RECONSTRUCTION - BRIDGES		Structure Information Str Number AADT		Pct NHS
				0690004 2,550	11	N
ILL 78	0.1 MI N OF OAK ST TO ILL 104 IN JACKSONVILLE Miles = 3.26	DESIGNED OVERLAY ADA IMPROVEMENTS	\$3,500,000	MORGAN	5	2025-2029
Roadway Information		REHABILITATION - PAVEMENTS				
Miles AADT Truck	Pct NHS .5 N					
ILL 94	AT DITCH 0.3 MI N OF TR 123 (2100N) N OF CARTHAGE	CULVERT REPLACEMENT	\$500,000	HANCOCK	1	2025-2029
		MISCELLANEOUS IMPROVEMENTS				
ILL 94	SHORT CREEK 3 MI N OF US 136 N OF CARTHAGE	BRIDGE (NEW)	\$1,800,000	HANCOCK	5	2024
		INITIAL CONSTRUCTION - BRIDGES				

Route / Street	Location	Improvements	Est. Cost	County	MYP Years
		TAMP Category		•	Past Current
	ILL 61/94 INT 6.3 MI S OF BOWEN TO 3.7 MI N OF US 24 Miles = 5.24	DESIGNED OVERLAY	\$3,200,000	ADAMS	2 2025-2029
Roadway Information		REHABILITATION - PAVEMENTS			
Miles         AADT         Truck F           5.24         850         18.8	Pct NHS 3 N				
	0.1 MI SW OF MEADOW ST IN NIOTA TO 0.1 MI N OF CH 24 (CONNABLE RD) 3 MI E OF NAUVOO ECL Miles = 4.46	DESIGNED OVERLAY	\$3,000,000	HANCOCK	4 2025-2029
Roadway Information		REHABILITATION - PAVEMENTS			
Miles         AADT         Truck F           4.46         1,750         3.7	P <u>ct NHS</u> 1 N				
GREAT RIVER RD	0.1 MI N OF CH 24 (CONNABLE RD) 3 MI E OF NAUVOO ECL TO W OF WINCHESTER ST IN NAUVOO Miles = 3.33	DESIGNED OVERLAY	\$2,200,000	HANCOCK	1 2025-2029
Roadway Information		REHABILITATION - PAVEMENTS			
Miles AADT Truck F 3.33 1,351 8.2	Pot NHS 2 N		'		
	US 24 TO 0.1 MI N OF KOCHS LN IN QUINCY Miles = 2.45	DESIGNED OVERLAY NEW SHOULDERS COLD MILLING CULVERT EXTENSION	\$3,900,000	ADAMS	7 2025-2029
	Pct NHS	REHABILITATION - PAVEMENTS			
0.42 3,050 4.6					
0.68 3,209 7.7 1.35 4,764 8.7					
1.00 4,704 0.	1 19				

Rout	e / Street	Location	Improvements	Est. Cost	County	MYP Years
			TAMP Category			Past Current
ILL 96		US 24 TO N OF KOCHS LN IN QUINCY	UTILITY ADJUSTMENT	\$750,000	ADAMS	5 <b>2024</b>
			REHABILITATION - PAVEMENTS			
ILL 96		DITCH 1 MI N OF KOCHS LN N OF QUINCY	UTILITY ADJUSTMENT	\$400,000	ADAMS	1 2024
			MISCELLANEOUS IMPROVEMENTS			
ILL 96		N OF KOCHS LN TO LOCUST ST IN QUINCY Miles = 1.12	STANDARD OVERLAY ADA IMPROVEMENTS	\$1,500,000	ADAMS	5 2025-2029
Roadwa	y Information		REHABILITATION - PAVEMENTS			
Miles 1.12	AADT Truck	Pct NHS 5.5 N				
ILL 96		LOCUST ST TO N OF VERMONT ST IN QUINCY Miles = 1.09	DESIGNED OVERLAY ADA IMPROVEMENTS	\$1,800,000	ADAMS	5 2025-2029
Roadwa Miles 1.09		Pct NHS .6 N	REHABILITATION - PAVEMENTS			
1.09	0,309 4	.0 N				
ILL 96		VERMONT ST TO S OF ALDO BLVD IN QUINCY Miles = 0.49	RECONSTRUCTION ADA IMPROVEMENTS	\$3,400,000	ADAMS	9 2025-2029
	y Information		RECONSTRUCTION - PAVEMENTS			
<u>Miles</u> 0.49		Pct NHS .0 N				

Rout	te / Street		Location	Improvements	Est. Cost	County	M.	YP Years
				TAMP Category		•	Pa	st Current
ILL 96			OF ALDO BLVD TO 0.1 MI S OF STATE ST IN QUINCY iles = 1.39	DESIGNED OVERLAY BI-DIRECT LEFT TURN LANE ADA IMPROVEMENTS	\$3,800,000	ADAMS	2	2025-2029
Roadwa	y Information			REHABILITATION - PAVEMENTS				
Miles		ck Pct						
1.12	10,272	3.4	N					
0.13	9,377	4.1	N					
0.14	11,050	4.0	N					
ILL 96			Γ 24TH & STATE ST, AT 30TH ST & AT STATE & 36TH Γ IN QUINCY	TRAF SIGNAL REPLACEMENT ADA IMPROVEMENTS	\$1,300,000	ADAMS	2	2025-2029
				MISCELLANEOUS IMPROVEMENTS				
ILL 96		S1	1 MI S OF STATE ST IN QUINCY TO 0.2 MI E OF 36TH I S OF QUINCY iles = 2.39	DESIGNED OVERLAY BI-DIRECT LEFT TURN LANE NEW SHOULDERS CURB AND GUTTER BRIDGE NEW DECK BRIDGE WIDENING SIDEWALKS COLD MILLING ADA IMPROVEMENTS	\$7,800,000	ADAMS	5	2025-2029
Miles		ck Pct		REHABILITATION - PAVEMENTS		Structure Information Str Number AADT		Pct NHS
1.90	7,644	3.5	N			0010503 10,100	2	N
0.22	5,500	4.6	N					

Route / Street	Location	Improvements	Est. Cost	County	MYP Years
		TAMP Category			Past Current
ILL 96	0.1 MI S OF STATE ST IN QUINCY TO 0.2 MI E OF 36TH ST S OF QUINCY	LAND ACQUISITION	\$750,000	ADAMS	1 2025-2029
		REHABILITATION - PAVEMENTS	]		
ILL 96	0.1 MI S OF STATE ST IN QUINCY TO 0.2 MI E OF 36TH ST S OF QUINCY	UTILITY ADJUSTMENT	\$400,000	ADAMS	1 2025-2029
		REHABILITATION - PAVEMENTS			
ILL 96	0.2 MI E OF 36TH ST TO MILL CREEK 0.3 MI S OF I-172 S OF QUINCY Miles = 2.20	DESIGNED OVERLAY NEW SHOULDERS CULVERT REPLACEMENT	\$4,500,000	ADAMS	1 2025-2029
Roadway Information	1	REHABILITATION - PAVEMENTS	1		
Miles AADT Truck	k Pct <u>NHS</u> 6.3 N		J		
ILL 96	0.2 MI E OF 36TH ST TO MILL CREEK 0.3 MI S OF I-172 S OF QUINCY	LAND ACQUISITION	\$600,000	ADAMS	1 2025-2029
		REHABILITATION - PAVEMENTS	]		

Route / Street	Location	Improvements	Est. Cost	County	MYP Years
	•	TAMP Category			Past Current
ILL 96	0.2 MI E OF 36TH ST TO MILL CREEK 0.3 MI S OF I-172 S OF QUINCY	UTILITY ADJUSTMENT	\$300,000	ADAMS	1 2025-2029
		REHABILITATION - PAVEMENTS	]		
ILL 96	AT HADLEY CREEK 0.7 MI S OF ILL 106 JCT IN KINDERHOOK	BRIDGE DECK OVERLAY BRIDGE DECK REPAIRS BRIDGE JOINT REPLACE/REPAIR BRIDGE REPAIR MISCELLANEOUS	\$1,200,000	PIKE	2 <b>2024</b>
		PRESERVATION - BRIDGES			
ILL 97 ILL 123	ILL 97: 0.1 MI NW OF WARING ST S OF ATTERBERRY TO C&IM RR IN PETERSBURG; ILL 123: C&IM RR IN PETERSBURG TO SANGAMON RIVER BRIDGE E OF PETERSBURG Miles = 3.60	STANDARD OVERLAY NEW SHOULDERS COLD MILLING PATCHING CULVERT REPAIR ADA IMPROVEMENTS	\$2,100,000	MENARD	7 2024
Roadway Information		REHABILITATION - PAVEMENTS	]		
	<u>ck Pct NHS</u> 10.7 N		d.		
	4.6 N				

Rout	te / Street	Location	Improvements	Est. Cost	County	MYF	Years
		•	TAMP Category		•	Past	Current
ILL 97		OVER C&IM RR IN PETERSBURG	BRIDGE DECK OVERLAY BRIDGE JOINT REPLACE/REPAIR MISCELLANEOUS BRIDGE REPAIR	\$1,100,000	MENARD	2	2024
		ILLINOIS SPECIAL BRIDGE PROGRAM PROJECT.					
			PRESERVATION - BRIDGES				
ILL 97 ILL 123 7TH ST		ILL 97: C&IM RR TO S OF ANTLE ST IN PETERSBURG; ILL 97/123: N OF JEFFERSON ST IN PETERSBURG TO 0.1 MI N OF NORTH SHORE DR 0.9 MI S OF PETERSBURG; 7TH ST: ILL 97 TO 0.1 MI S IN PETERSBURG Miles = 1.92	STANDARD OVERLAY DESIGNED OVERLAY HORIZONTAL REALIGNMENT NEW SHOULDERS CULVERT EXTENSION INTERSECTION RECONSTN COLD MILLING PATCHING SIDEWALKS ADA IMPROVEMENTS CULVERT REMOVAL	\$4,600,000	MENARD	14	2024
Roadwa	y Information		REHABILITATION - PAVEMENTS		Structure Information		
Miles		ck Pct NHS			Str Number AADT		ct NHS
0.64 1.19	3,400 4,926	8.4 N 4.8 N			0652008 4,750	4	N
ILL 97 ILL 123		ILL 97: S OF ANTLE ST TO ILL 123 (SANGAMON ST); ILL 97/123: ILL 123 (SANGAMON ST) TO N OF JEFFERSON ST; ILL 123: ILL 97 (6TH ST) TO C&IM RR (ALL IN PETERSBURG) Miles = 0.77	RECONSTRUCTION ADA IMPROVEMENTS TRAF SIGNAL REPLACEMENT INTERSECTION RECONSTN PARKING IMPROVEMENT	\$5,400,000	MENARD	2	2024
Roadwa	y Information		RECONSTRUCTION - PAVEMENTS				
Miles 0.65	<u>AADT True</u> 5,512	<u>ck Pct NHS</u> 4.4 N					
0.65	6,100	4.4 N					
U. 1Z	0,100	T.U IV					

Route / Stree	t Location	Improvements	Est. Cost	County	MYP Years
		TAMP Category		-	Past Current
ILL 97 ILL 123	0.1 MI N OF N SHORE DR TO 0.3 MI N OF BOY SCOUT RD & AT DITCH 0.4 MI S OF BOY SCOUT RD Miles = 1.86	STANDARD OVERLAY MISCELLANEOUS CULVERT EXTENSION COLD MILLING	\$2,900,000	MENARD	5 <b>2024</b>
Roadway Informa Miles AADT 1.86 4,566	tion Truck Pct NHS 6.9 N	REHABILITATION - PAVEMENTS			
ILL 97	MENARD CO LINE TO N OF ILL 125 Miles = 5.06	DESIGNED OVERLAY STANDARD OVERLAY COLD MILLING MISCELLANEOUS	\$5,000,000	SANGAMON	5 <b>2024</b>
Roadway Informa		REHABILITATION - PAVEMENTS	1		
Miles AADT 4.62 4,127	Truck Pct NHS 3.2 N		_		
0.44 4,300	2.3 N				
ILL 97	RICHLAND CREEK 0.8 MI N OF ILL 125	BRIDGE DECK OVERLAY BRIDGE REPAIR MISCELLANEOUS	\$500,000	SANGAMON	4 2024
		PRESERVATION - BRIDGES			

Route / Street	Location	Improvements	Est. Cost	County	MYP Years
ILL 97 ILL 125	0.5 MI W OF ILL 97/125 JCT TO OLD COVERED BRIDGE LN Miles = 2.19	TAMP Category  RECONSTRUCTION BRIDGE REPLACEMENT INTERSECTION RECONSTN	\$21,500,000	SANGAMON	Past   Current   5 2025-2029
	<u>k Pct NHS</u> 4.2 N	RECONSTRUCTION - PAVEMENTS		Structure Information Str Number AADT 0840046 9,850	Truck Pct NHS 4 N
ILL 97 ILL 125	0.5 MI W OF ILL 97/125 JCT TO OLD COVERED BRIDGE LN Miles = 0.01	ADDITIONAL LANES BRIDGE (NEW)	\$15,500,000	SANGAMON	5 2025-2029
		INITIAL CONSTRUCTION - PAVEMENTS			
ILL 97 ILL 125	0.5 MI W OF ILL 97/125 JCT TO OLD COVERED BRIDGE LN	UTILITY ADJUSTMENT	\$2,150,000	SANGAMON	5 2025-2029
		RECONSTRUCTION - PAVEMENTS			
ILL 97 ILL 125 JEFFERSON ST	0.5 MI W OF ILL 97/125 JCT TO 0.1 MI W OF ILL 4 IN SPRINGFIELD	CONSTRUCTION ENGINEERING	\$2,500,000	SANGAMON	5 <b>2024</b>
		RECONSTRUCTION - PAVEMENTS			

Route / Street	Location	Improvements	Est. Cost	County	MYP	Years
		TAMP Category			Past	Current
ILL 97	E OF LINCOLN TRAIL / N OLD COVERED BRIDGE LN TO 0.1 MI W OF N KOKE MILL RD IN SPRINGFIELD Miles = 2.33	NEW CONSTRUCTION TRAF SIGNAL INSTALLATION LIGHTING CULVERT (NEW)	\$26,500,000	SANGAMON	1	2024
		INITIAL CONSTRUCTION - PAVEMENTS				
ILL 97	0.1 MI W OF N KOKE MILL RD TO 0.1 MI W OF ILL 4 IN SPRINGFIELD Miles = 0.72	RECONSTRUCTION PEDESTRIAN OVERPASS BRIDGE REMOVAL/DEMOLITION	\$5,100,000	SANGAMON	5	2024
Roadway Informatio Miles AADT T 0.72 9,873	on F <u>ruck Pct NHS</u> 4.1 N	RECONSTRUCTION - PAVEMENTS				
ILL 97	0.1 MI W OF N KOKE MILL RD TO 0.2 MI W OF ILL 4 IN SPRINGFIELD Miles = 0.01	ADDITIONAL LANES NOISE BARRIERS LIGHTING	\$6,400,000	SANGAMON	5	2024
		INITIAL CONSTRUCTION - PAVEMENTS				
ILL 97 JEFFERSON ST	AT SPRING CREEK 0.1 MI E OF ILL 4 IN SPRINGFIELD	BRIDGE NEW DECK	\$4,400,000	SANGAMON	1 2	2025-2029
		REHABILITATION - BRIDGES		Structure Information           Str Number         AADT           0840180         13,600	Truck Po	ct NHS Y

Route / Street	Location	Improvements	Est. Cost	County	MYP Years
		TAMP Category		•	Past Current
ILL 99	0.3 MI N OF NCL OF MOUNT STERLING TO US 24 IN MOUNT STERLING Miles = 1.00	SMART OVERLAY	\$570,000	BROWN	2 2025-2029
		PRESERVATION - PAVEMENTS			
ILL 99 US 24	AT CROSS ST & PITTSFIELD RD IN MOUNT STERLING	TRAF SIGNAL REPLACEMENT ADA IMPROVEMENTS	\$750,000	BROWN	2 2025-2029
		MISCELLANEOUS IMPROVEMENTS			
ILL 99	US 24 IN MOUNT STERLING TO 1.6 MI S OF ILL 107 Miles = 2.28	STANDARD OVERLAY BI-DIRECT LEFT TURN LANE CURB AND GUTTER NEW SHOULDERS	\$3,300,000	BROWN	2 2025-2029
Roadway Information		REHABILITATION - PAVEMENTS	]		
	<u>ick Pct NHS</u> 13.0 N		1		
,	11.7 N				
ILL 99	S OF VERSAILLES NCL TO MCKEE DRAINAGE DITCH 0.1 MI N OF ILL 104 Miles = 6.40	DESIGNED OVERLAY MISCELLANEOUS STANDARD OVERLAY ADA IMPROVEMENTS PARKING IMPROVEMENT	\$5,200,000	BROWN PIKE	7 2025-2029
Roadway Information		REHABILITATION - PAVEMENTS			
-	<u>ick Pct NHS</u> 22.4 N				
	15.8 N				

Route / Street	Location	Improvements	Est. Cost	County	MYP Years
		TAMP Category			Past Current
ILL 99 ILL 106	ILL 99: DITCH 2 MI & 3.3 MI SW OF VERSAILLES SCL; ILL 106: DITCH 6.2 MI SE OF BARRY ECL	BRIDGE REPLACEMENT	\$5,300,000	BROWN PIKE	2 2025-2029
	BRIDGE BUNDLING PROJECT		-		
		RECONSTRUCTION - BRIDGES		Structure Information Str Number AADT	Truck Pct NHS
				0050003 1,950	22 N
				0050004 1,950	22 N
				0750009 1,750	8 N
ILL 99 ILL 106	ILL 99: DITCH 2 MI & 3.3 MI SW OF VERSAILLES SCL; ILL 106: DITCH 6.2 MI SE OF BARRY ECL	LAND ACQUISITION	\$180,000	BROWN PIKE	2 2025-2029
	BRIDGE BUNDLING PROJECT				
		RECONSTRUCTION - BRIDGES			
ILL 99	DITCH 2.1 MI N OF PIKE CO LINE	CULVERT REPLACEMENT	\$600,000	BROWN	5 2025-2029
		MISCELLANEOUS IMPROVEMENTS	]		
ILL 99	AT MCGEE DRAINAGE DITCH 0.1 MI N OF ILL 104	BRIDGE DECK OVERLAY BRIDGE PAINTING BRIDGE REPAIR BRIDGE JOINT REPLACE/REPAIR MISCELLANEOUS	\$500,000	PIKE	2 2025-2029
		PRESERVATION - BRIDGES	]		

Route / S	Street	Location	Improvements	Est. Cost	County		Years
			TAMP Category			Past	Current
ILL 100		ILLINOIS RIVER TRIB 0.7 MI, 1.1 MI & 3.7 MI E OF WALNUT ST IN BROWNING	BRIDGE REPLACEMENT	\$3,800,000	SCHUYLER	6	2024
			RECONSTRUCTION - BRIDGES		Structure Information           Str Number         AADT           0850008         575           0850010         575	24 24	ct NHS N N
					0850011 575	24	N
ILL 100		0.9 MI S OF OAK ST IN MILTON TO 0.5 MI W OF PEARL Miles = 5.92	DESIGNED OVERLAY	\$3,900,000	PIKE	1	2025-2029
Roadway Inf	formation		REHABILITATION - PAVEMENTS				
Miles AA		P <u>ct_NHS</u> 7N					
5.92	13.1	in in					
ILL 101		0.2 MI W OF FREEMAN MINE RD TO US 67 Miles = 5.71	STANDARD OVERLAY COLD MILLING PATCHING ADA IMPROVEMENTS	\$3,000,000	SCHUYLER	6	2024
			DELIABILITATION DAVEMENTO				
Roadway Inf Miles AA	<b>formation</b> ADT Truck F	Pct NHS	REHABILITATION - PAVEMENTS				
	144 18.5						
ILL 103		0.1 MI E OF US 24 TO 1.7 MI W OF US 67 Miles = 7.29	STANDARD OVERLAY DESIGNED OVERLAY MISCELLANEOUS SLOPE STABILIZATION COLD MILLING	\$10,100,000	SCHUYLER	6	2024
	formation ADT Truck F ,386 9.9	Pct NHS ) N	REHABILITATION - PAVEMENTS				

Route / Street	Location	Improvements	Est. Cost	County	MYP Years
	•	TAMP Category		•	Past Current
ILL 103	AT TOWN BRANCH 1.3 MI E OF US 24	BRIDGE DECK OVERLAY BRIDGE PAINTING BRIDGE REPAIR BRIDGE JOINT REPLACE/REPAIR	\$300,000	SCHUYLER	2 <b>2024</b>
		PRESERVATION - BRIDGES			
ILL 103	COAL CREEK DITCH 0.5 MI W OF US 67	BRIDGE REPLACEMENT	\$1,900,000	SCHUYLER	1 2025-2029
		RECONSTRUCTION - BRIDGES		Structure Information Str Number AADT 0850027 1,400	Truck Pct NHS 10 N
ILL 104	W OF 12TH ST TO W OF 38TH ST IN QUINCY Miles = 2.22	DESIGNED OVERLAY INTERSECTION IMPROVEMENT COLD MILLING ADA IMPROVEMENTS PATCHING	\$4,700,000	ADAMS	7 2025-2029
Roadway Information Miles AADT 2.22 22,682	tion Truck Pct NHS 3.3 Y	REHABILITATION - PAVEMENTS			
ILL 104	W OF 12TH ST TO W OF 38TH ST IN QUINCY (TRAFFIC SIGNALS)	TRAF SIGNAL REPLACEMENT ADA IMPROVEMENTS	\$3,200,000	ADAMS	2 2025-2029
		MISCELLANEOUS IMPROVEMENTS			

Rout	e / Street	Location	Improvements	Est. Cost	County	MYP Years
			TAMP Category			Past Current
ILL 104		W OF 38TH ST IN QUINCY TO 0.4 MI E OF I-172 Miles = 1.97	DESIGNED OVERLAY ADA IMPROVEMENTS	\$4,800,000	ADAMS	2 2025-2029
	y Information		REHABILITATION - PAVEMENTS			
Miles 1.76	AADT Truck P 18,243 4.2					
0.21	10,400 5.8					
ILL 104		W OF 38TH ST IN QUINCY TO 0.4 MI E OF I-172 (TRAFFIC SIGNALS)	TRAF SIGNAL REPLACEMENT TRAF SIGNAL MODERNIZATION ADA IMPROVEMENTS	\$2,530,000 ADA	ADAMS	2 2025-2029
			MISCELLANEOUS IMPROVEMENTS			
ILL 104		CAMP POINT BLKTP (E 2250TH ST) TO 0.2 MI W OF	DESIGNED OVERLAY	\$4,300,000	ADAMS	1 2025-2029
		FISHHOOK CREEK Miles = 5.59	MISCELLANEOUS			
	y Information		REHABILITATION - PAVEMENTS			
Miles 5.59	993 16.9					
ILL 104		1.8 MI W OF PIKE CO LINE TO ILL 107 Miles = 10.96	STANDARD OVERLAY MISCELLANEOUS COLD MILLING	\$8,800,000	ADAMS PIKE	5 <b>2024</b>
	y Information		REHABILITATION - PAVEMENTS			
Miles 1.82	AADT Truck P 800 16.3	P <u>ct NHS</u> B N				
9.14	800 16.3					

Route / Street	Location	Improvements	Est. Cost	County	MYP Years
ILL 104	AT DITCH 0.1 MI W OF PIKE CO LINE	TAMP Category  CULVERT REPLACEMENT	\$600,000	ADAMS	Past   Current   2 2024
		MISCELLANEOUS IMPROVEMENTS			
ILL 106	BLUFF CREEK 2.4 MI W OF WINCHESTER WCL	BRIDGE REPLACEMENT	\$2,500,000	SCOTT	6 2025-2029
		RECONSTRUCTION - BRIDGES		Structure Information Str Number AADT 0860002 1,800	Truck Pct NHS 15 N
ILL 107	0.2 MI N OF ILL 104 TO WALL ST IN GRIGGSVILLE Miles = 7.86	DESIGNED OVERLAY CULVERT REHABILITATION ADA IMPROVEMENTS PARKING IMPROVEMENT MISCELLANEOUS	\$5,950,000	PIKE	5 2025-2029
Roadway Information Miles AADT 7.86 1,870	on Truck Pct NHS 17.7 N	REHABILITATION - PAVEMENTS			
ILL 107	AT MIDDLE FORK MCKEE CREEK 0.1 MI S OF ILL 104	BRIDGE REPLACEMENT	\$3,400,000	PIKE	2 2025-2029
		RECONSTRUCTION - BRIDGES		Structure Information Str Number AADT 0750012 1,800	Truck Pct NHS 17 N

Rou	te / Street	Location	Improvements	Est. Cost	County	MYP Years
		•	TAMP Category			Past Current
ILL 107		QUINCY ST IN GRIGGSVILLE TO I-72 Miles = 3.28	DESIGNED OVERLAY ADA IMPROVEMENTS	\$2,500,000	PIKE	4 2025-2029
	y Information		REHABILITATION - PAVEMENTS			
Miles 3.19	3,100 16	Pct NHS .8 N				
0.09	3,100 16					
ILL 108 ILL 111		ILL 108 & ILL 111: 0.1 MI W & 0.1 MI N OF N JCT TO 0.1 MI S OF S JCT; ILL 108: ILL 111 S JCT TO 0.2 MI W OF HURRICANE CREEK W OF CARLINVILLE Miles = 8.72	CAPE SEAL GRINDING FOG SEAL	\$1,500,000	MACOUPIN	2 2024
			PRESERVATION - PAVEMENTS			
ILL 108		0.1 MI E OF ALTON RD IN CARLINVILLE TO ILL 4 AT W SIDE OF CARLINVILLE SQUARE Miles = 0.30	RECONSTRUCTION PARKING IMPROVEMENT ADA IMPROVEMENTS	\$2,400,000	MACOUPIN	6 2025-2029
Roadwa	y Information		RECONSTRUCTION - PAVEMENTS			
Miles 0.30	AADT Truck	Pct NHS .0 N	NEGSTOTIOG TO TAKE THE TAKE TH			
ILL 108		E OF ILL 4 (S) IN CARLINVILLE TO MONTGOMERY CO LINE Miles = 8.98	STANDARD OVERLAY COLD MILLING PATCHING	\$6,000,000	MACOUPIN	5 <b>2024</b>
	y Information	D.t. MIIO	REHABILITATION - PAVEMENTS			
Miles 0.81		<u>Pct NHS</u> .6 N				
8.17	1,988 11	.5 N				

Rout	te / Street	Location	Improvements	Est. Cost	County		'P Years
			TAMP Category			Pas	t Current
ILL 111		APPLE CREEK 2.1 MI S OF ILL 104 IN WAVERLY	BRIDGE REPLACEMENT	\$2,700,000	MORGAN	5	2024
			RECONSTRUCTION - BRIDGES		Structure Information Str Number AADT	Truck	Pct NHS
					0690023 1,850	16	
ILL 111		S OF SHERMAN ST IN PALMYRA TO DEEP ROCK STATION RD 1.4 MI N OF HETTICK Miles = 4.06	DESIGNED OVERLAY	\$2,800,000	MACOUPIN	4	2025-2029
Roadwa	y Information		REHABILITATION - PAVEMENTS				
Miles 4.06		<u>k Pct_NHS</u> 3.6 N		1			
ILL 111		DEEP ROCK STATION RD 1.4 MI N OF HETTICK TO 0.1 MI N OF ILL 108 (W) Miles = 5.22	DESIGNED OVERLAY CULVERT REPLACEMENT ADA IMPROVEMENTS	\$5,000,000	MACOUPIN	2	2025-2029
Roadwa	y Information		REHABILITATION - PAVEMENTS				
Miles 5.22		<u>k Pct NHS</u> 3.4 N					
ILL 111		0.1 MI S OF ILL 108 (E) TO S OF ALBANY RD 1.8 MI S OF CHESTERFIELD SCL Miles = 5.24	DESIGNED OVERLAY CULVERT REPLACEMENT	\$3,900,000	MACOUPIN	1	2025-2029
Roadwa	y Information		REHABILITATION - PAVEMENTS				
Miles 5.24		<u>k Pct NHS</u> 6.7 N		•			
ILL 111 ILL 267		0.1 MI S OF ILL 16 TO JERSEY CO LINE IN BRIGHTON Miles = 5.58	DESIGNED OVERLAY ADA IMPROVEMENTS	\$4,300,000	MACOUPIN	5	2025-2029
Roadwa	y Information	Γ	REHABILITATION - PAVEMENTS				
<u>Miles</u> 5.58	AADT Truck	<u>k Pct_NHS</u> 4.4 Y		ı			

Route / Street	Location	Improvements	Est. Cost	County	MYP Years
		TAMP Category			Past Current
ILL 111 ILL 267	PIASA CREEK 0.2 MI S OF ILL 16	BRIDGE REPLACEMENT	\$2,100,000	MACOUPIN	26 2025-2029
		RECONSTRUCTION - BRIDGES		Structure Information	
				Str Number         AADT           0590017         4,500	Truck Pct NHS 13 Y
ILL 111 ILL 267	LITTLE PIASA CREEK 3.7 MI S OF ILL 16	BRIDGE REPLACEMENT	\$2,000,000	MACOUPIN	26 2025-2029
		RECONSTRUCTION - BRIDGES		Structure Information	
				<u>Str Number AADT</u> 0590019 5,100	Truck Pct NHS 14 Y
				0590019 5,100	
ILL 111 ILL 267	LITTLE PIASA CREEK 4 MI S OF ILL 16	BRIDGE REPLACEMENT	\$2,000,000	MACOUPIN	26 2025-2029
		RECONSTRUCTION - BRIDGES		Structure Information	
				Str Number AADT	Truck Pct NHS
				0590020 5,100	14 Y
ILL 121	0.1 MI S OF IC RR IN MT PULASKI TO NW OF ILL 54 Miles = 0.55	DESIGNED OVERLAY SHOULDER RECONSTRUCTION MILLED RUMBLE STRIP	\$800,000	LOGAN	7 2025-2029
Roadway Information		REHABILITATION - PAVEMENTS			
	<u>k Pct NHS</u> 9.2 Y				
ILL 121 MCDONALD ST	AT MCDONALD ST SE OF MT PULASKI	INTERSECTION IMPROVEMENT LEFT TURN LANES RIGHT TURN LANE	\$1,100,000	LOGAN	13 2025-2029
		SAFETY			

Location	Improvements	Est. Cost	County	MYP Years
•	TAMP Category		•	Past Current
AT MCDONALD ST SE OF MT PULASKI	LAND ACQUISITION	\$200,000	LOGAN	11 2025-2029
	SAFETY			
AT MCDONALD ST SE OF MT PULASKI	UTILITY ADJUSTMENT	\$100,000	LOGAN	10 2025-2029
	SAFETY			
AT ILL 54 (OVERHEAD) AT SCL OF MT PULASKI	BRIDGE SUPERSTRUCTURE REPLACE	\$3,300,000	LOGAN	16 2025-2029
	REHABILITATION - BRIDGES		Structure Informa	ation
				ADT Truck Pct NHS
			0540030 1,2	200 14 N
0.2 MI W OF MAIN ST IN LATHAM TO MACON CO LINE Miles = 1.60	DESIGNED OVERLAY	\$1,300,000	LOGAN	4 2025-2029
	REHABILITATION - PAVEMENTS			
W OF VILLAGE GREEN RD (W INT) TO E OF CH 16 (CURTIS BLKTP RD) E OF PETERSBURG	NEW SHOULDERS DRAINAGE	\$700,000	MENARD	7 <b>2024</b>
	MAINTENANCE - PAVEMENTS			
	AT MCDONALD ST SE OF MT PULASKI  AT MCDONALD ST SE OF MT PULASKI  AT ILL 54 (OVERHEAD) AT SCL OF MT PULASKI  0.2 MI W OF MAIN ST IN LATHAM TO MACON CO LINE Miles = 1.60  ck Pct NHS 23.0 Y  W OF VILLAGE GREEN RD (W INT) TO E OF CH 16	AT MCDONALD ST SE OF MT PULASKI  AT MCDONALD ST SE OF MT PULASKI  AT MCDONALD ST SE OF MT PULASKI  AT ILL 54 (OVERHEAD) AT SCL OF MT PULASKI  BRIDGE SUPERSTRUCTURE REPLACE  REHABILITATION - BRIDGES  0.2 MI W OF MAIN ST IN LATHAM TO MACON CO LINE Miles = 1.60  REHABILITATION - PAVEMENTS  Ck Pct NHS 23.0 Y  W OF VILLAGE GREEN RD (W INT) TO E OF CH 16 (CURTIS BLKTP RD) E OF PETERSBURG  DRAINAGE	AT MCDONALD ST SE OF MT PULASKI  AT ILL 54 (OVERHEAD) AT SCL OF MT PULASKI  BRIDGE SUPERSTRUCTURE REPLACE  \$3,300,000  REHABILITATION - BRIDGES  0.2 MI W OF MAIN ST IN LATHAM TO MACON CO LINE Miles = 1.60  REHABILITATION - PAVEMENTS  CK PCL NHS 23.0 Y  W OF VILLAGE GREEN RD (W INT) TO E OF CH 16 (CURTIS BLKTP RD) E OF PETERSBURG  \$700,000	AT MCDONALD ST SE OF MT PULASKI  LAND ACQUISITION  \$200,000 LOGAN  SAFETY  AT MCDONALD ST SE OF MT PULASKI  UTILITY ADJUSTMENT  \$100,000 LOGAN  SAFETY  AT ILL 54 (OVERHEAD) AT SCL OF MT PULASKI  BRIDGE SUPERSTRUCTURE REPLACE  \$3,300,000 LOGAN  REHABILITATION - BRIDGES  STRUCTURE Information - BRIDGES  0.2 MI W OF MAIN ST IN LATHAM TO MACON CO LINE Miles = 1.60  REHABILITATION - PAVEMENTS  CK PCL NHS 23.0 Y  WOF VILLAGE GREEN RD (W INT) TO E OF CH 16 (CURTIS BLKTP RD) E OF PETERSBURG  NEW SHOULDERS DRAINAGE  \$700,000 MENARD

Route / Street	Location	Improvements	Est. Cost	County	MYP Years
ILL 123	0.4 MI E OF ILL 29 E OF ATHENS TO E OF WEST OUTER RD 0.3 MI W OF I-55 Miles = 6.05	TAMP Category  STANDARD OVERLAY  COLD MILLING  PATCHING	\$3,200,000	SANGAMON	Past   Current   12   2025-2029
Roadway Information Miles AADT Truck 6.05 2,086 12	Pct NHS 1 N	REHABILITATION - PAVEMENTS			
ILL 123	FANCY CREEK 2.7 MI E OF ILL 29	BRIDGE REPLACEMENT	\$3,900,000	SANGAMON	13 2025-2029
		RECONSTRUCTION - BRIDGES		Structure Information Str Number AADT 0840097 2,150	Truck Pct NHS 11 N
ILL 124	ILL 123 TO ANDREW RD JCT W OF SHERMAN Miles = 4.70	CAPE SEAL GRINDING FOG SEAL	\$700,000	SANGAMON	2 <b>2024</b>
		PRESERVATION - PAVEMENTS			
ILL 124	ANDREW RD JCT W OF SHERMAN TO I-55 BUS IN SHERMAN Miles = 0.98	SMART OVERLAY COLD MILLING FOG SEAL	\$500,000	SANGAMON	1 2025-2029
Roadway InformationMilesAADTTruck0.983,8422.	Pct NHS 7 N	PRESERVATION - PAVEMENTS			

Route / Street	Location	Improvements	Est. Cost	County	MYP	Years
		TAMP Category			Past	Current
ILL 125	0.3 MI E OF ARENZVILLE RD TO 0.3 MI W OF S BLUFF SPRINGS RD	NEW SHOULDERS MILLED RUMBLE STRIP	\$1,200,000	CASS	6	2024
		MISCELLANEOUS IMPROVEMENTS				
ILL 125 ILL 78	ILL 125: 0.5 MI E OF S BLUFF SPRINGS RD TO 0.1 MI SE OF ILL 78 IN VIRGINIA & ILL 78: 0.1 MI NE TO 0.1 MI SW OF ILL 125 Miles = 7.71	DESIGNED OVERLAY NEW SHOULDERS STANDARD OVERLAY COLD MILLING MILLED RUMBLE STRIP	\$7,900,000	CASS	9	2024
Roadway Information Miles AADT Tru	uck Pct NHS	REHABILITATION - PAVEMENTS	]			
7.58 3,608	11.6 N					
0.13 3,169	8.1 N					
ILL 125	AT DITCH 0.6 MI E OF WARRIOR HILL RD	CULVERT REPLACEMENT	\$1,500,000	CASS	8	2024
		MISCELLANEOUS IMPROVEMENTS				
ILL 127	BLUE GRASS CREEK 3.1 MI S OF RAYMOND SCL	BRIDGE DECK OVERLAY	\$340,000	MONTGOMERY	1 2	2025-2029
		PRESERVATION - BRIDGES				

Route / Street	Location	Improvements	Est. Cost	County	MYP Years
•	•	TAMP Category		•	Past Current
ILL 127	BLUE GRASS CREEK TO N OF BUTLER NCL Miles = 4.78	DESIGNED OVERLAY	\$3,100,000	MONTGOMERY	1 2025-2029
Roadway Information	1.0.4. 100	REHABILITATION - PAVEMENTS			
	<u>ck Pct NHS</u> 12.9 N				
ILL 127	N OF BUTLER NCL TO ILL 16 Miles = 2.36	DESIGNED OVERLAY ADA IMPROVEMENTS	\$3,700,000	MONTGOMERY	4 2025-2029
Roadway Information		REHABILITATION - PAVEMENTS			
<u>Miles AADT Truc</u> 2.36 2,221	ek Pct NHS 9.3 N				
ILL 138	8TH ST IN BENLD TO 0.3 MI W OF I-55 Miles = 3.16	DESIGNED OVERLAY ADA IMPROVEMENTS	\$2,400,000	MACOUPIN	1 2025-2029
Roadway Information		REHABILITATION - PAVEMENTS			
Miles AADT Truc 1.24 2,861	<u>sk Pct NHS</u> 5.8 N				
1.92 3,135	5.5 N				
ILL 159	ILL 16 IN ROYAL LAKES TO NORTH ST IN BUNKER HILL Miles = 4.53	DESIGNED OVERLAY CULVERT REPLACEMENT	\$4,000,000	MACOUPIN	1 2025-2029
Roadway Information	L D . Allie	REHABILITATION - PAVEMENTS			
<u>Miles AADT Trud</u> 4.53 2,129	ck Pct NHS 5.6 N				

Route / Street	Location	Improvements	Est. Cost	County	MYP Years
	•	TAMP Category		•	Past Current
ILL 159	NORTH ST TO ALTON ST IN BUNKER HILL Miles = 0.99	DESIGNED OVERLAY STORM SEWER (NEW) CURB AND GUTTER PARKING IMPROVEMENT ADA IMPROVEMENTS	\$3,000,000	MACOUPIN	5 2025-2029
Roadway Information Miles AADT 0.99 4,114	on Truck Pct NHS 6.3 N	REHABILITATION - PAVEMENTS			
ILL 159	NORTH ST TO ALTON ST IN BUNKER HILL	P.E. (PHASE I) P.E. (PHASE II)	\$300,000	MACOUPIN	1 2024
		REHABILITATION - PAVEMENTS			
ILL 159	NORTH ST TO ALTON ST IN BUNKER HILL	LAND ACQUISITION	\$300,000	MACOUPIN	5 <b>2024</b>
		REHABILITATION - PAVEMENTS			
ILL 159	NORTH ST TO ALTON ST IN BUNKER HILL	UTILITY ADJUSTMENT	\$150,000	MACOUPIN	5 2025-2029
		REHABILITATION - PAVEMENTS			

Route / Street	Location	Improvements	Est. Cost	County	MYP Years
		TAMP Category			Past Current
ILL 159	AT ALTON ST IN BUNKER HILL	DRAINAGE	\$100,000	MACOUPIN	11 2025-2029
		MISCELLANEOUS IMPROVEMENTS			
ILL 159	ALTON ST IN BUNKER HILL TO MADISON CO LINE Miles = 2.74	DESIGNED OVERLAY	\$1,700,000	MACOUPIN	1 2025-2029
Roadway Information		REHABILITATION - PAVEMENTS			
Miles AADT Truck 2.74 4,659 6	Pct NHS .6 N				
ILL 267 MAIN ST	S OF MORTON AVE IN JACKSONVILLE TO N OF SOUTHBROOK RD 0.6 MI N OF I-72 IN SOUTH JACKSONVILLE Miles = 1.94	DESIGNED OVERLAY ADA IMPROVEMENTS	\$4,700,000	MORGAN	3 2025-2029
Roadway Information	-	REHABILITATION - PAVEMENTS			
<u>Miles AADT Truck</u> 1.94 7,223 6	Pct NHS .8 Y				
ILL 267 MAIN ST	S OF MORTON AVE IN JACKSONVILLE TO N OF SOUTHBROOK RD 0.6 MI N OF I-72 IN SOUTH JACKSONVILLE	TRAF SIGNAL REPLACEMENT ADA IMPROVEMENTS	\$1,700,000	MORGAN	2 2025-2029
		MISCELLANEOUS IMPROVEMENTS			
800 E ST	0.3 MI N OF ILL 107 TO ILL 107 S OF MT STERLING Miles = 0.25	DESIGNED OVERLAY	\$250,000	BROWN	2 2025-2029
Roadway Information		REHABILITATION - PAVEMENTS			
Miles         AADT         Truck           0.25         25         0	Pct NHS .0 N				

Route / Street	Location	Improvements	Est. Cost	County	MYP Years
		TAMP Category			Past Curren
800TH AVE	$0.3\ \text{MI}\ \text{N}\ \text{TO}\ 0.3\ \text{MI}\ \text{S}\ \text{OF}\ \text{I-55}\ \text{AT}\ \text{BROADWELL}\ \text{INTCHG}$ Miles = $0.56$	STANDARD OVERLAY MEDIAN REPAIR COLD MILLING	\$1,500,000	LOGAN	1 <b>2024</b>
Roadway Information		REHABILITATION - PAVEMENTS			
Miles AADT Truck I 0.25 450 0.	Pct NHS 0 N				
0.05 1,010 10.	5 N				
ANDREW RD	ILL 29 TO ILL 124 Miles = 2.71	DESIGNED OVERLAY	\$1,700,000	SANGAMON	2 2025-202
Roadway Information	Γ	REHABILITATION - PAVEMENTS			
Miles AADT Truck I 2.71 2,911 7.					
BISSELL RD	0.2 MI W TO 0.2 MI E OF I-55 IN SPRINGFIELD Miles = 0.39	HORIZONTAL REALIGNMENT VERTICAL REALIGNMENT	\$2,000,000	SANGAMON	4 2025-202
		VERTIONETTE			
		RECONSTRUCTION - PAVEMENTS			
CH 1	E OF ZIMMERMAN RD TO W OF PINE DR IN SHERMAN	VERTICAL REALIGNMENT	\$1,400,000	SANGAMON	1 2025-202
E ANDREW RD	Miles = 0.22	BIKEWAY			
	Γ	RECONSTRUCTION - PAVEMENTS			
		NEGGINOTHOOTION - LAVEIMENTO			
DIRKSEN PKWY	0.1 MI N OF STEVENSON DR TO 0.1 MI S OF S GRAND	DESIGNED OVERLAY	\$4,400,000	SANGAMON	8 2025-202
	AVE IN SPRINGFIELD Miles = 1.88	ADA IMPROVEMENTS			
Roadway Information	Dot. NIJS	REHABILITATION - PAVEMENTS			
Miles AADT Truck I 1.88 12,140 5.	P <u>ct_NHS</u> 9 Y				

Route / Street	Location	Improvements	Est. Cost	County	MYP Years
		TAMP Category			Past Current
E COOK ST S GRAND AVE E TANSEY AVE	E COOK ST 0.4 MI E OF I-55 TO S GRAND AVE E / TANSEY AVE 0.2 MI N OF ILL 29 E OF SPRINGFIELD Miles = 0.12	NEW CONSTRUCTION	\$1,200,000	SANGAMON	1 2025-2029
		INITIAL CONSTRUCTION - PAVEMENTS			
E COOK ST S GRAND AVE E TANSEY AVE	E COOK ST 0.4 MI E OF I-55 TO S GRAND AVE E / TANSEY AVE 0.2 MI N OF ILL 29 E OF SPRINGFIELD	UTILITY ADJUSTMENT	\$300,000	SANGAMON	1 2025-2029
		INITIAL CONSTRUCTION - PAVEMENTS			
		INITIAL CONSTRUCTION - PAVEMENTS			
E LAKE SHORE DR PALM RD	E LAKE SHORE DR: OLD US 66 TO I-55; PALM RD: I-55 TO 0.6 MI N OF CHATHAM RD	CRACK & JOINT SEALING	\$24,000	SANGAMON	2 2024
		PRESERVATION - PAVEMENTS			
E LAKE SHORE DR	OVER IC RR & LAKE SPRINGFIELD SLOUGH 0.6 & 0.7 MI E OF I-55 IN SPRINGFIELD	BRIDGE DECK OVERLAY	\$1,400,000	SANGAMON	2 2024
		PRESERVATION - BRIDGES			
		TRESERVATION - BRIDGES			

Route / Street	Location	Improvements	Est. Cost	County	MYP Years
		TAMP Category			Past Current
HORSE FARM RD OLD ROUTE 66	AT I-55 INTCHG E OF GLENARM Miles = 0.79	DESIGNED OVERLAY	\$1,000,000	SANGAMON	5 2025-2029
Roadway Information		REHABILITATION - PAVEMENTS			
Miles AADT 0.79 455	Truck Pct NHS 0.0 N		•		
I 55 E FR	55 E FR N OF N 19TH AVE E OF I-55 / ILL 108 INTCHG TO S OI ILL 48/127 Miles = 3.27	CHIP SEAL-A1 SHOULDER REPAIR	\$300,000	MONTGOMERY	5 <b>2024</b>
	[	PRESERVATION - PAVEMENTS			
LINCOLN TRAIL	E OF ILL 48 IN TAYLORVILLE TO CH 6 (1350N RD) Miles = 2.53	DESIGNED OVERLAY ADA IMPROVEMENTS	\$1,600,000	CHRISTIAN	5 2025-2029
Roadway Information		REHABILITATION - PAVEMENTS	]		
Miles AADT 1.67 3,450	Truck Pct NHS 4.4 N		1		
0.74 1,859	7.3 N				
0.12	0.0 N				
LINCOLN TRAIL	FLAT BRANCH CREEK 1.1 MI E OF ILL 48/29 JCT & DITCH 0.1 MI E OF ROOSEVELT RD E OF TAYLORVILLE	BRIDGE DECK OVERLAY CULVERT REPLACEMENT	\$1,600,000	CHRISTIAN	1 2025-2029
		PRESERVATION - BRIDGES			
	L				

Route / Street	Location	Improvements	Est. Cost	County	MYP Years
	•	TAMP Category		•	Past Current
MACARTHUR BLVD	WABASH AVE / STANFORD AVE TO S GRAND AVE IN SPRINGFIELD Miles = 1.49	RECONSTRUCTION TRAF SIGNAL REPLACEMENT ADA IMPROVEMENTS	\$18,000,000	SANGAMON	5 2025-2029
	sk Pct NHS	RECONSTRUCTION - PAVEMENTS			
1.49 17,936	3.4 Y				
MACARTHUR BLVD	WABASH AVE / STANFORD AVE TO S GRAND AVE IN SPRINGFIELD	UTILITY ADJUSTMENT	\$1,000,000	SANGAMON	5 <b>2024</b>
		RECONSTRUCTION - PAVEMENTS			
MACARTHUR BLVD	WABASH AVE / STANFORD AVE TO S GRAND AVE IN SPRINGFIELD	CONSTRUCTION ENGINEERING	\$1,000,000	SANGAMON	5 2025-2029
		RECONSTRUCTION - PAVEMENTS			
MCDONALD ST	ILL 54 TO ILL 121 IN MT PULASKI Miles = 0.32	DESIGNED OVERLAY	\$300,000	LOGAN	13 2025-2029
	ck Pct NHS 16.5 N	REHABILITATION - PAVEMENTS			
MT AUBURN RD	S OF CH 21 (2100N RD) TO 2.2 MI S OF CH 4 (2000N RD) Miles = 3.12	DESIGNED OVERLAY	\$1,800,000	CHRISTIAN	1 2025-2029
	ok Pct NHS 7.7 N	REHABILITATION - PAVEMENTS			

Route / Street	Location	Improvements	Est. Cost	County	MYP Years
		TAMP Category			Past Current
MT AUBURN RD	2.2 MI S OF CH 4 (2000N RD) TO N OF NCL OF TAYLORVILLE Miles = 3.33	DESIGNED OVERLAY	\$1,800,000	CHRISTIAN	2 2025-2029
Roadway Information		REHABILITATION - PAVEMENTS	]		
Miles AADT Tru 2.78 1,245	<u>uck Pct NHS</u> 5.1 N		_		
0.55 1,550	5.2 N				
MT AUBURN RD	PAPER MILL BRANCH 3.2 MI N OF ILL 29 IN TAYLORVILLE	H 3.2 MI N OF ILL 29 IN BRIDGE DECK OVERLAY \$400,000 CHRISTIAN	CHRISTIAN	2 2025-2029	
		PRESERVATION - BRIDGES			
OLD US 36	WALNUT CREEK 1 MI N OF WINCHESTER	BRIDGE REPLACEMENT	\$1,700,000	SCOTT	5 2024
		RECONSTRUCTION - BRIDGES	1	Structure Information	
			1	Str Number         AADT           0860004         2,750	Truck Pct NHS 8 N
STEVENSON DR E LAKE SHORE DR DIRKSEN PKWY	STEVENSON DR: 0.1 MI E OF I-55 BUS (6TH ST) TO I-55; E LAKE SHORE DR: I-55 TO 0.3 MI E; DIRKSEN PKWY: STEVENSON DR TO 0.1 MI N (ALL IN SPRINGFIELD) Miles = 2.19	DESIGNED OVERLAY TRAF SIGNAL REPLACEMENT BIKEWAY SIDEWALKS ADA IMPROVEMENTS	\$7,800,000	SANGAMON	8 2025-2029
Roadway Information		REHABILITATION - PAVEMENTS	]		
Miles AADT Tru 0.15 13,633	uck Pct NHS 5.8 Y		-		
1.60 16,490	4.0 Y				
0.29 16,600	4.4 Y				
0.15 16,600	4.4 N				

R RD 0.1 MI W OF I-55 TO E OF BRITTIN RMAN SEALING AT VARIOUS INTERSTATE	TAMP Category  VERTICAL REALIGNMENT  RECONSTRUCTION - PAVEMENTS  BRIDGE DECK SEALING	\$2,000,000	SANGAMON	Pas 1	2025-2029
RMAN	RECONSTRUCTION - PAVEMENTS	\$2,000,000	SANGAMON	1	2025-2029
SEALING AT VARIOUS INTERSTATE		]			
SEALING AT VARIOUS INTERSTATE	BRIDGE DECK SEALING				
		\$200,000	PIKE SCOTT	3	2024
	PRESERVATION - BRIDGES				
SEALING AT VARIOUS INTERSTATE	BRIDGE DECK SEALING	\$75,000	ADAMS MORGAN	1	2025-2029
	PRESERVATION - BRIDGES				
SEALING AT VARIOUS TE LOCATIONS	BRIDGE DECK SEALING	\$125,000	CASS PIKE SCOTT	2	2024
	PRESERVATION - BRIDGES	]			
SEALING AT VARIOUS TE LOCATIONS	BRIDGE DECK SEALING	\$300,000	CASS ADAMS BROWN HANCOCK MASON MENARD MORGAN SCHUYLER	1	2025-2029
	PRESERVATION - BRIDGES				
	TE LOCATIONS  SEALING AT VARIOUS	PRESERVATION - BRIDGES  SEALING AT VARIOUS TE LOCATIONS  BRIDGE DECK SEALING	PRESERVATION - BRIDGES  SEALING AT VARIOUS TE LOCATIONS  BRIDGE DECK SEALING \$300,000	PRESERVATION - BRIDGES  BRIDGE DECK SEALING \$300,000 CASS ADAMS BROWN HANCOCK MASON MENARD MORGAN SCHUYLER	PRESERVATION - BRIDGES  BRIDGE DECK SEALING \$300,000 CASS 1 ADAMS BROWN HANCOCK MASON MENARD MORGAN SCHUYLER

Route / Street	Location	Improvements	Est. Cost	County	MY	P Years
		TAMP Category			Pas	t Current
VARIOUS	BRIDGE DECK SEALING	BRIDGE DECK SEALING	\$500,000	DISTRICT-WIDE	1	2025-2029
		PRESERVATION - BRIDGES				
VARIOUS	CHANGE ORDER RESERVE	CHANGE ORDERS	\$1,864,000	DISTRICT-WIDE	1	2024
		MISCELLANEOUS IMPROVEMENTS				
VARIOUS	DESIGN SURVEYS	P.E. SURVEYS (PHASE I) P.E. SURVEYS (PHASE II)	\$250,000	DISTRICT-WIDE	1	2024
		MISCELLANEOUS IMPROVEMENTS				
VARIOUS	DISTRICT MISCELLANEOUS	MISCELLANEOUS PROJECTS	\$500,000	DISTRICT-WIDE	3	2024
		MISCELLANEOUS IMPROVEMENTS	]			
VARIOUS	DISTRICT MISCELLANEOUS	MISCELLANEOUS PROJECTS	\$1,000,000	DISTRICT-WIDE	2	2025-2029
		MISCELLANEOUS IMPROVEMENTS				

Route / Street	Location	Improvements	Est. Cost	County		P Years
		TAMP Category			Past	Current
VARIOUS	HIGHWAY SAFETY IMPROVEMENT PROGRAM PROJECTS	SAFETY IMPROVEMENTS	\$3,907,000	DISTRICT-WIDE	6	2024
		SAFETY				
VARIOUS	HIGHWAY SAFETY IMPROVEMENT PROGRAM PROJECTS	SAFETY IMPROVEMENTS	\$21,159,000	DISTRICT-WIDE	5	2025-2029
		SAFETY				
VARIOUS	LAND ACQUISITION & DESIGN SURVEYS	P.E. (ROW)	\$500,000	DISTRICT-WIDE	5	2025-2029
		P.E. SURVEYS (ROW)				
		P.E. SURVEYS (PHASE I) P.E. SURVEYS (PHASE II)				
		MISCELLANEOUS IMPROVEMENTS				
VARIOUS	LAND ACQUISITION (PLATS & PLANS)	P.E. (ROW)	\$250,000	DISTRICT-WIDE	5	2024
		P.E. SURVEYS (ROW)				
		MISCELLANEOUS IMPROVEMENTS				
VARIOUS	LOCAL ROADS CONSULTANTS	P.E. PROJECT MANAGERS	\$750,000	DISTRICT-WIDE	1	2024
		MISCELLANEOUS IMPROVEMENTS				

Route / Street	Location	Improvements	Est. Cost	County	MYP Y	ears/
		TAMP Category			Past C	urrent
VARIOUS	MISCELLANEOUS LAND ACQUISITION	LAND ACQUISITION	\$1,000,000	DISTRICT-WIDE	5 2	2024
		MISCELLANEOUS IMPROVEMENTS				
VARIOUS	MISCELLANEOUS LAND ACQUISITION	LAND ACQUISITION	\$1,000,000	DISTRICT-WIDE	5 202	25-2029
		MISCELLANEOUS IMPROVEMENTS				
VARIOUS	MISCELLANEOUS RAILROAD AGREEMENTS	RR FLAGGER RR ENGINEERING	\$1,560,000	DISTRICT-WIDE	3 2	2024
		MISCELLANEOUS IMPROVEMENTS				
VARIOUS	MISCELLANEOUS RAILROAD AGREEMENTS	RR FLAGGER RR ENGINEERING	\$624,000	DISTRICT-WIDE	2 202	25-2029
		MISCELLANEOUS IMPROVEMENTS				
VARIOUS	ON-CALL ENGINEERING	CONSTRUCTION ENGINEERING	\$4,000,000	DISTRICT-WIDE	3 202	25-2029
		MISCELLANEOUS IMPROVEMENTS				

Route / Street	Location	Improvements	Est. Cost	County	MYP Years
		TAMP Category			Past Current
VARIOUS	ON-CALL ENGINEERING	P.E. (CONSULTANT PLANS)	\$800,000	DISTRICT-WIDE	2 2025-2029
	BRIDGE BUNDLING PROJECT				
		MISCELLANEOUS IMPROVEMENTS			
VARIOUS	ON-CALL ENGINEERING	PRELIMINARY ENGINEERING P.E. (CONSULTANT PLANS)	\$4,875,000	DISTRICT-WIDE	2 2024
		MISCELLANEOUS IMPROVEMENTS			
VARIOUS	ON-CALL ENGINEERING	PRELIMINARY ENGINEERING P.E. (CONSULTANT PLANS)	\$7,875,000	DISTRICT-WIDE	2 2025-2029
		MISCELLANEOUS IMPROVEMENTS			
VARIOUS	ON-CALL ENGINEERING (GEOTECHNICAL)	P.E. SOILS (PHASE I) P.E. SOILS (PHASE II)	\$500,000	DISTRICT-WIDE	2 2025-2029
		MISCELLANEOUS IMPROVEMENTS			
VARIOUS	PAVEMENT PRESERVATION	MISCELLANEOUS MICROSURFACING 1 PASS	\$26,000,000	DISTRICT-WIDE	4 2025-2029
		PRESERVATION - PAVEMENTS			

Route / Street	Location	Improvements	Est. Cost	County	MYP Years
		TAMP Category			Past Current
VARIOUS	STRUCTURE PRESERVATION	MISCELLANEOUS	\$26,000,000	DISTRICT-WIDE	2 2025-2029
		PRESERVATION - BRIDGES			
VARIOUS	UTILITY ADJUSTMENTS	UTILITY ADJUSTMENT	\$500,000	DISTRICT-WIDE	5 2024
		MISCELLANEOUS IMPROVEMENTS			
VARIOUS	UTILITY ADJUSTMENTS	UTILITY ADJUSTMENT	\$1,000,000	DISTRICT-WIDE	5 2025-2029
		MISCELLANEOUS IMPROVEMENTS			
W LAKE SHORE DR	S OF KENT DR TO N OF HAZEL DELL LN IN SPRINGFIELD Miles = 0.26	HORIZONTAL REALIGNMENT VERTICAL REALIGNMENT BIKEWAY	\$1,800,000	SANGAMON	1 2025-2029
		RECONSTRUCTION - PAVEMENTS			
WARSAW SPUR	CEDAR GLEN CREEK 0.7 MI W OF ILL 96	BRIDGE REPLACEMENT	\$1,800,000	HANCOCK	5 <b>2024</b>
		RECONSTRUCTION - BRIDGES		Structure Information Str Number AADT 0340043 1,650	Truck Pct NHS 18 N

**DISTRICT 6** 

FY 2024-2027

**PROPOSED LOCAL PROJECTS** 

Route / Street	Location	Improvements	Est. Cost	County	MYP Years
	•	TAMP Category		•	Past Curre
2ND ST	AT DIEHL CREEK W OF CLOYD ST IN MORRISONVILLE	BRIDGE REPLACEMENT	\$325,000	CHRISTIAN	4 2025-202
		RECONSTRUCTION - BRIDGES			
2ND ST	AT DIEHL CREEK W OF CLOYD ST IN MORRISONVILLE	CONSTRUCTION ENGINEERING	\$32,000	CHRISTIAN	4 2025-202
		RECONSTRUCTION - BRIDGES			
4TH ST	AT SPILLING CREEK W OF SCHULER ST IN PONTOOSUC	BRIDGE REPLACEMENT	\$1,500,000	HANCOCK	4 2024
		RECONSTRUCTION - BRIDGES			
4TH ST	AT SPILLING CREEK W OF SCHULER ST IN PONTOOSUC	CONSTRUCTION ENGINEERING	\$40,000	HANCOCK	4 2024
		RECONSTRUCTION - BRIDGES			
5TH ST 1550TH ST	LINCOLN QUARRY RD TO I-55 Miles = 2.44	RECONSTRUCTION	\$2,750,000	LOGAN	5 2025-202
		RECONSTRUCTION - PAVEMENTS			
5TH ST 1550TH ST	LINCOLN QUARRY RD TO I-55	CONSTRUCTION ENGINEERING	\$160,000	LOGAN	5 2025-202
		RECONSTRUCTION - PAVEMENTS			

Route / Street	Location	Improvements	Est. Cost	County	M	YP Years
	•	TAMP Category		•	Pas	st Current
5TH ST	I-55 TO LINCOLN PKWY IN LINCOLN Miles = 1.56	RECONSTRUCTION BIKEWAY	\$5,002,000	LOGAN	7	2024
	SAFETEA-LU TRANSPORTATION IMPROVEMENT PROJECT. TO FULLY IMPLEMENT. THIS EARMARK WILL BE FUNDED SEPARATELY.	STATE AND OR LOCAL MATCH REQUIRED. PROJ	ECT REQUIRES ADDITI	IONAL STATE OR LOCAL FUNDS		
		RECONSTRUCTION - PAVEMENTS				
9TH ST	RIDGLEY AVE TO CARPENTER ST ALONG THE NS RR CORRIDOR IN SPRINGFIELD	BRIDGE (NEW)	\$30,200,000	SANGAMON	4	2024
		INITIAL CONSTRUCTION - BRIDGES				
1500TH AVE	AT LAKE FORK DITCH (FLOODPLAIN) 1.2 MI N OF SANGAMON CO LINE	P.E. (PHASE I) P.E. (PHASE II)	\$108,000	LOGAN	1	2024
		RECONSTRUCTION - BRIDGES				
1500TH AVE	AT LAKE FORK DITCH (FLOODPLAIN) 1.2 MI N OF SANGAMON CO LINE	BRIDGE REPLACEMENT	\$1,350,000	LOGAN	1	2025-2029
		RECONSTRUCTION - BRIDGES				
1500TH AVE	AT LAKE FORK DITCH (FLOODPLAIN) 1.2 MI N OF SANGAMON CO LINE	CONSTRUCTION ENGINEERING	\$86,000	LOGAN	1	2025-2029
		RECONSTRUCTION - BRIDGES				

Route / Street	Location	Improvements	Est. Cost	County	MYP Years
	•	TAMP Category			Past Current
1900 E RD	AT BIG MEADOW DITCH 2.5 MI S OF CARTHAGE	BRIDGE REPLACEMENT	\$750,000	HANCOCK	1 2025-2029
		RECONSTRUCTION - BRIDGES			
1900 E RD	AT BIG MEADOW DITCH 2.5 MI S OF CARTHAGE	CONSTRUCTION ENGINEERING	\$50,000	HANCOCK	1 2025-2029
		RECONSTRUCTION - BRIDGES			
2200TH ST	AT PRAIRIE CREEK 0.2 MI W OF 100TH AVE	P.E. (PHASE I) P.E. (PHASE II)	\$48,000	LOGAN	1 2024
		REHABILITATION - BRIDGES			
2200TH ST	AT PRAIRIE CREEK 0.2 MI W OF 100TH AVE	BRIDGE NEW DECK	\$675,000	LOGAN	1 2025-2029
		REHABILITATION - BRIDGES			
2200TH ST	AT PRAIRIE CREEK 0.2 MI W OF 100TH AVE	CONSTRUCTION ENGINEERING	\$38,000	LOGAN	1 2025-2029
		REHABILITATION - BRIDGES			
2850 N RD	AT MOSQUITO CREEK 3 MI E OF MT AUBURN	BRIDGE REPLACEMENT	\$850,000	CHRISTIAN	13 2025-2029
		RECONSTRUCTION - BRIDGES			

Route / Street	Location	Improvements	Est. Cost	County	MYP Years
	•	TAMP Category		•	Past Current
2850 N RD	AT MOSQUITO CREEK 3 MI E OF MT AUBURN	CONSTRUCTION ENGINEERING	\$40,000	CHRISTIAN	13 2025-2029
		RECONSTRUCTION - BRIDGES			
BENLD RD	AT BEAR CREEK W OF EAGARVILLE	P.E. (PHASE I) P.E. (PHASE II)	\$40,000	MACOUPIN	1 2024
		PRESERVATION - BRIDGES			
BENLD RD	AT BEAR CREEK W OF EAGARVILLE	SCOUR MITIGATION	\$500,000	MACOUPIN	1 2025-2029
		PRESERVATION - BRIDGES			
BENLD RD	AT BEAR CREEK W OF EAGARVILLE	CONSTRUCTION ENGINEERING	\$40,000	MACOUPIN	1 2025-2029
		PRESERVATION - BRIDGES			
BUFFALO HART RD	AT DITCH 0.1 MI S OF ILL 54	CULVERT REPLACEMENT	\$275,000	SANGAMON	3 2025-2029
		RECONSTRUCTION - BRIDGES			
BURNSIDE - DURHAM RD 2100E RD	AT DEER CREEK 0.5 MI N OF BURNSIDE	BRIDGE REPLACEMENT	\$750,000	HANCOCK	1 2024
		RECONSTRUCTION - BRIDGES			

Route / Street	Location	Improvements	Est. Cost	County	MYP Year	
		TAMP Category			Past Curr	ent
BURNSIDE - DURHAM RD 2100E RD	AT DEER CREEK 0.5 MI N OF BURNSIDE	CONSTRUCTION ENGINEERING	\$36,000	HANCOCK	1 2024	4
		RECONSTRUCTION - BRIDGES				
CARLINVILLE CUTOFF RD	AT E FORK OTTER CREEK 3 MI NW OF NILWOOD	BRIDGE REPLACEMENT	\$1,500,000	MACOUPIN	4 2024	.4
		RECONSTRUCTION - BRIDGES				
CASCADE RD	AT S FORK SANGAMON RIVER N OF CASCADE	BRIDGE REPLACEMENT	\$2,863,000	SANGAMON	1 202	4
		RECONSTRUCTION - BRIDGES				
CH 2 CH 8 PEA RIDGE RD SCOTTS MILL RD	CH 2 / PEA RIDGE RD: US 24 TO ILL 99; CH 8 / SCOTTS MILL RD: ILL 99 TO BROWN-SCHUYLER CO LINE Miles = 14.94	CHIP SEAL-A1	\$369,000	BROWN	1 2025-2	<u></u>
SCOTTS WILL RD		PRESERVATION - PAVEMENTS				
CH 2 ATHENS BLKTP RD	CANTRALL RD TO KENT ST Miles = 1.75	RECONSTRUCTION	\$1,030,000	MENARD	2 <b>202</b> 4	4
		RECONSTRUCTION - PAVEMENTS				

Route / Street	Location	Improvements	Est. Cost	County	MYP Years
		TAMP Category			Past Current
CH 2 ATHENS BLKTP RD	CANTRALL RD TO KENT ST	CONSTRUCTION ENGINEERING	\$160,000	MENARD	2 <b>2024</b>
		RECONSTRUCTION - PAVEMENTS			
CH 3 CH 3A RIPLEY /	1215 E ST TO 825 N AVE Miles = 3.13	CHIP SEAL-A1	\$105,000	BROWN	1 2025-2029
VERSAILLES RD		PRESERVATION - PAVEMENTS			
CH 4 FOREST CITY BLKTP	SCL OF FOREST CITY TO US 136 Miles = 4.32	CAPE SEAL	\$340,000	MASON	6 2025-2029
		PRESERVATION - PAVEMENTS			
CH 4 NEWMANSVILLE RD	AT COX CREEK 1.5 MI SW OF NEWMANSVILLE	BRIDGE REPLACEMENT	\$1,000,000	CASS	6 2024
		RECONSTRUCTION - BRIDGES			
CH 4 NEWMANSVILLE RD	AT COX CREEK 1.5 MI SW OF NEWMANSVILLE	CONSTRUCTION ENGINEERING	\$40,000	CASS	6 2024
		RECONSTRUCTION - BRIDGES			

Route / Street	Location	Improvements	Est. Cost	County	MYP Years
		TAMP Category			Past Current
CH 5 EDINBURG - KINCAID RD	AT S FORK SANGAMON RIVER 2.3 MI N OF BULPITT	BRIDGE REPLACEMENT	\$700,000	CHRISTIAN	16 2025-2029
		RECONSTRUCTION - BRIDGES			
CH 6	ADAMS CO LINE TO PIKE CO LINE Miles = 12.84	CHIP SEAL-A1	\$320,000	BROWN	4 2024
		PRESERVATION - PAVEMENTS			
CH 8 ARENZVILLE RD	AT CLEAR CREEK 3 MI SE OF BEARDSTOWN	BRIDGE REPLACEMENT	\$1,000,000	CASS	6 2025-2029
		RECONSTRUCTION - BRIDGES	1		
			_		
CH 8 ARENZVILLE RD	AT CLEAR CREEK 3 MI SE OF BEARDSTOWN	CONSTRUCTION ENGINEERING	\$48,000	CASS	6 2025-2029
		RECONSTRUCTION - BRIDGES			
			_		
CH 9 CH 6 BAYLIS - FISHHOOK RD	CH 9: ADAMS CO LINE TO CH 6; CH 6 / BAYLIS - FISHHOOK RD: ILL 104 TO BAYLIS SCL (CH 2)	COLD IN-PLACE RECYCLING	\$2,250,000	PIKE ADAMS	3 2025-2029
		REHABILITATION - PAVEMENTS	1		
			_		

Route / Street	Location	Improvements	Est. Cost	County	MYP Years
		TAMP Category		-	Past Current
CH 9 BUCKHORN RD	0.2 MI S OF 800 N RD TO CH 6 Miles = 2.77	CHIP SEAL-A3	\$487,000	BROWN	3 2025-2029
		PRESERVATION - PAVEMENTS			
CH 9 BUCKHORN RD	0.2 MI S OF 800 N RD TO CH 6	CONSTRUCTION ENGINEERING	\$39,000	BROWN	3 2025-2029
		PRESERVATION - PAVEMENTS			
CH 10 SWEETWATER AVE	ILL 29 TO ENGEL ST Miles = 3.06	DESIGNED OVERLAY	\$2,000,000	MENARD	3 2025-2029
		REHABILITATION - PAVEMENTS			
CH 10 SWEETWATER AVE	ILL 29 TO ENGEL ST	CONSTRUCTION ENGINEERING	\$80,000	MENARD	3 2025-2029
		REHABILITATION - PAVEMENTS			
CH 10 KENNEDY RD	I-55 TO OLD ROUTE 66 Miles = 0.58	DESIGNED OVERLAY	\$150,000	LOGAN	2 2025-2029
		REHABILITATION - PAVEMENTS			
CH 10 KENNEDY RD	I-55 TO OLD ROUTE 66	CONSTRUCTION ENGINEERING	\$10,000	LOGAN	2 2025-2029
		REHABILITATION - PAVEMENTS			

Route / Street	Location	Improvements	Est. Cost	County	MYP Years
		TAMP Category		-	Past Current
CH 10 CHAPEL RD	E TAYLOR ST IN ELKHART TO 800TH AVE (TR 92) Miles = 2.00	DESIGNED OVERLAY	\$750,000	LOGAN	2 2025-2029
		REHABILITATION - PAVEMENTS			
CH 10 CHAPEL RD	E TAYLOR ST IN ELKHART TO 800TH AVE (TR 92)	CONSTRUCTION ENGINEERING	\$48,000	LOGAN	2 2025-2029
		REHABILITATION - PAVEMENTS			
CH 11 E 2300TH ST	ILL 61/94 TO N 2400TH AVE Miles = 2.01	DESIGNED OVERLAY	\$500,000	ADAMS	5 2025-2029
		REHABILITATION - PAVEMENTS			
CH 11 RICHIE RD	AT MASSA CREEK S OF 2700 N RD	BRIDGE REPLACEMENT	\$1,692,000	MACOUPIN	2 2025-2029
	ILLINOIS SPECIAL BRIDGE PROGRAM LOCAL PROJECT; C	ONTINGENT UPON LOCAL AGENCY PROVIDING N	MATCHING FUNDS.		
		RECONSTRUCTION - BRIDGES			
CH 11 RICHIE RD	AT MASSA CREEK S OF 2700 N RD	CONSTRUCTION ENGINEERING	\$72,000	MACOUPIN	2 2025-2029
	ILLINOIS SPECIAL BRIDGE PROGRAM LOCAL PROJECT; C	CONTINGENT UPON LOCAL AGENCY PROVIDING I	MATCHING FUNDS.		
		RECONSTRUCTION - BRIDGES			

Route / Street	Location	Improvements	Est. Cost	County	MYI	P Years
		TAMP Category		•	Past	Current
CH 11 WALSHVILLE TRAIL	SW OF MIDDLE FORK SHOAL CREEK BRIDGE TO 0.2 MI NE OF CARLS LN Miles = 0.52 ILLINOIS SPECIAL BRIDGE PROGRAM LOCAL PROJECT; CO	BRIDGE REPLACEMENT RECONSTRUCTION ONTINGENT UPON LOCAL AGENCY PROVIDING M	\$3,600,000 NATCHING FUNDS.	MONTGOMERY	13	2024
		RECONSTRUCTION - BRIDGES				
CH 11 CARDINAL HILL RD	E 1800TH N RD TO ILL 104 Miles = 1.55	STANDARD OVERLAY	\$900,000	CHRISTIAN	5	2024
		REHABILITATION - PAVEMENTS				
CH 12 EMMERSON AIRLINE RD	QUARTON RD TO CARLINVILLE CUTOFF RD Miles = 3.04	RECONSTRUCTION	\$2,500,000	MACOUPIN	3	2025-2029
		RECONSTRUCTION - PAVEMENTS				
CH 12 EMMERSON AIRLINE RD	QUARTON RD TO CARLINVILLE CUTOFF RD	CONSTRUCTION ENGINEERING	\$250,000	MACOUPIN	3	2025-2029
AIRLINE ND		RECONSTRUCTION - PAVEMENTS				
CH 13 ATTERBERRY ST	ILL 97 TO NEWMANSVILLE RD Miles = 3.49	DESIGNED OVERLAY	\$500,000	MENARD	5	2025-2029
		REHABILITATION - PAVEMENTS				

Route / Street	Location	Improvements	Est. Cost	County	MYP Years
		TAMP Category			Past Current
CH 14	CH 2 TO NCL OF DETROIT Miles = 7.08	STANDARD OVERLAY	\$1,850,000	PIKE	4 2025-2029
		REHABILITATION - PAVEMENTS			
CH 14 POST ST	SCL OF ATHENS TO DIGIOVANNA AVE Miles = 2.00	DESIGNED OVERLAY	\$320,000	MENARD	5 2025-2029
		REHABILITATION - PAVEMENTS			
CH 15 N36TH ST	WISMAN LN TO QUINCY NCL Miles = 0.51	RECONSTRUCTION	\$850,000	ADAMS	1 2025-2029
		RECONSTRUCTION - PAVEMENTS			
CH 15 FISH HATCHERY RD	0.1 MI E OF TR 106 TO E MANITO RD Miles = 8.68	CAPE SEAL	\$660,000	MASON	2 2025-2029
		PRESERVATION - PAVEMENTS			
CH 15 MIDDLETOWN RD	ILL 10 TO 5TH ST Miles = 6.14	DESIGNED OVERLAY	\$2,500,000	LOGAN	6 2024
		REHABILITATION - PAVEMENTS			
CH 15 MIDDLETOWN RD	ILL 10 TO 5TH ST	CONSTRUCTION ENGINEERING	\$160,000	LOGAN	6 2024
		REHABILITATION - PAVEMENTS			

Route / Street	Location	Improvements	Est. Cost	County	MYP Years
	•	TAMP Category			Past Current
CH 16 WALSHVILLE RD	MT. OLIVE ECL TO MONTGOMERY CO LINE Miles = 1.06	RECONSTRUCTION	\$1,000,000	MACOUPIN	3 <b>2024</b>
		RECONSTRUCTION - PAVEMENTS			
CH 16 WALSHVILLE RD	MT. OLIVE ECL TO MONTGOMERY CO LINE	CONSTRUCTION ENGINEERING	\$80,000	MACOUPIN	3 2024
		RECONSTRUCTION - PAVEMENTS			
CH 17 BRADFORDTON RD	WASHINGTON ST TO OLD JACKSONVILLE RD Miles = 1.01	RECONSTRUCTION	\$3,118,000	SANGAMON	12 2025-2029
		RECONSTRUCTION - PAVEMENTS			
CH 17 BRADFORDTON RD	WASHINGTON ST TO OLD JACKSONVILLE RD Miles = 0.01	ADDITIONAL LANES	\$1,882,000	SANGAMON	5 2025-2029
		INITIAL CONSTRUCTION - PAVEMENTS			
CH 20 CENTER ST	ILL 101 TO 150 N RD S OF AUGUSTA Miles = 1.02	DESIGNED OVERLAY	\$200,000	HANCOCK	10 2025-2029
		REHABILITATION - PAVEMENTS			
CH 20 CENTER ST	ILL 101 TO 150 N RD S OF AUGUSTA	CONSTRUCTION ENGINEERING	\$20,000	HANCOCK	8 2025-2029
		REHABILITATION - PAVEMENTS			

Route / Street	Location	Improvements	Est. Cost	County	MYP Years
		TAMP Category			Past Current
CH 20 MANITO RD	1950 E RD TO 2450 E RD Miles = 4.96	CAPE SEAL	\$435,000	MASON	4 2025-2029
		PRESERVATION - PAVEMENTS			
CH 20 MANITO RD	2450 E RD TO WCL OF FOREST CITY Miles = 3.69	COLD IN-PLACE RECYCLING CAPE SEAL	\$285,000	MASON	3 2025-2029
		REHABILITATION - PAVEMENTS			
CH 20 2550TH ST	AT SUGAR CREEK 2 MI E OF UNION	BRIDGE REPLACEMENT	\$1,200,000	LOGAN	4 2024
		RECONSTRUCTION - BRIDGES			
CH 20 2550TH ST	AT SUGAR CREEK 2 MI E OF UNION	CONSTRUCTION ENGINEERING	\$67,000	LOGAN	4 2024
		RECONSTRUCTION - BRIDGES			
CH 22 MT AUBURN RD	SANGAMON CO LINE TO W ARCH ST (CH 19) Miles = 2.86	STANDARD OVERLAY	\$1,200,000	CHRISTIAN	5 2025-2029
		REHABILITATION - PAVEMENTS			
CH 23 N EDINBURG RD	CH 2 (ROBY RD) TO S OF TR 57 (E 2400N RD) Miles = 2.80	RECONSTRUCTION	\$1,100,000	CHRISTIAN	15 2025-2029
		RECONSTRUCTION - PAVEMENTS			

Route / Street	Location	Improvements	Est. Cost	County	MYP Years
		TAMP Category			Past Current
CH 28 WAYNESVILLE RD	AT KICKAPOO CREEK 1.2 MI W OF DEWITT CO LINE	BRIDGE REPLACEMENT	\$2,500,000	LOGAN	3 2025-2029
		RECONSTRUCTION - BRIDGES			
CH 28 WAYNESVILLE RD	AT KICKAPOO CREEK 1.2 MI W OF DEWITT CO LINE	CONSTRUCTION ENGINEERING	\$80,000	LOGAN	3 2025-2029
		RECONSTRUCTION - BRIDGES			
CH 28	AT HORSE CREEK 1 MI S OF PAWNEE & AT HORSE	BRIDGE REPLACEMENT	\$1,920,000	SANGAMON	4 2025-2029
BLACK DIAMOND RD	CREEK 2 MI S OF PAWNEE	BRIDGE NEI EAGEMENT	Ψ1,520,000	CANCAMON	4 2020-2023
		RECONSTRUCTION - BRIDGES			
CH 34 HAGAMAN RD	AT SOLOMON CREEK 1.8 MI E OF HILLCREST RD	BRIDGE REPLACEMENT	\$1,600,000	MACOUPIN	1 2025-2029
		RECONSTRUCTION - BRIDGES			
CH 34 HAGAMAN RD	AT SOLOMON CREEK 1.8 MI E OF HILLCREST RD	CONSTRUCTION ENGINEERING	\$128,000	MACOUPIN	1 2025-2029
		RECONSTRUCTION - BRIDGES			
CH 37 48TH ST	COLUMBUS RD TO BROADWAY ST Miles = 0.67	STANDARD OVERLAY	\$500,000	ADAMS	5 2025-2029
		REHABILITATION - PAVEMENTS			

Route / Street	Location	Improvements	Est. Cost	County	MYP Years
		TAMP Category	40-000		Past Current
CH 37 NINE MILE RD	AT SUGAR CREEK 3.8 MI W OF VIRDEN	CULVERT REPLACEMENT	\$650,000	MACOUPIN	16 2025-2029
		RECONSTRUCTION - BRIDGES			
CH 37 NINE MILE RD	AT SUGAR CREEK 3.8 MI W OF VIRDEN	CONSTRUCTION ENGINEERING	\$42,000	MACOUPIN	9 2025-2029
		RECONSTRUCTION - BRIDGES			
CH 37 CARDINAL HILL RD	1.2 MI S OF ILL 29 TO 0.3 MI N OF ST HILAIRE RD & NEW CITY RD TO CHRISTIAN CO LINE Miles = 4.00	COLD IN-PLACE RECYCLING CAPE SEAL	\$2,400,000	SANGAMON	11 2024
		REHABILITATION - PAVEMENTS			
CH 37 CARDINAL HILL RD	AT S FORK SANGAMON RIVER 1.5 MI N OF NEW CITY	BRIDGE REPLACEMENT	\$2,620,000	SANGAMON	7 2024
	ILLINOIS SPECIAL BRIDGE PROGRAM LOCAL PROJECT; CO	ONTINGENT UPON LOCAL AGENCY PROVIDING M.	ATCHING FUNDS.		
		RECONSTRUCTION - BRIDGES			
CH 40 FOSTERBURG RD	BRIGHTON-BUNKER HILL RD TO MADISON CO LINE Miles = 3.62	RECONSTRUCTION	\$3,000,000	MACOUPIN	3 2024
		RECONSTRUCTION - PAVEMENTS			
CH 40 FOSTERBURG RD	BRIGHTON-BUNKER HILL RD TO MADISON CO LINE	CONSTRUCTION ENGINEERING	\$300,000	MACOUPIN	3 2024
		RECONSTRUCTION - PAVEMENTS			

Route / Street	Location	Improvements	Est. Cost	County	MYP Years
	•	TAMP Category		•	Past Current
CH 48 KELLERVILLE BLKTP N 1200TH AVE	E 2200TH ST TO E 2385TH ST	COLD IN-PLACE RECYCLING	\$1,000,000	ADAMS	3 2025-2029
		REHABILITATION - PAVEMENTS			
CH 59 BROWNING RD	AT SPRING CREEK 0.5 MI SE OF ILL 4	BRIDGE REPLACEMENT	\$1,500,000	SANGAMON	9 2025-2029
		RECONSTRUCTION - BRIDGES			
CH 123 (FORMER ILL 123)	CASS CO LINE TO OLD US 36 Miles = 10.61	STANDARD OVERLAY	\$3,700,000	MORGAN	4 2024
		REHABILITATION - PAVEMENTS			
CHANDLERVILLE RD	N BLUFF SPRINGS RD TO HICKORY RD Miles = 4.94	DESIGNED OVERLAY	\$700,000	CASS	17 2025-2029
		REHABILITATION - PAVEMENTS			
CHANDLERVILLE RD	N BLUFF SPRINGS RD TO HICKORY RD	CONSTRUCTION ENGINEERING	\$60,000	CASS	8 2025-2029
		REHABILITATION - PAVEMENTS			
CHANDLERVILLE RD	HICKORY RD TO ILL 78 Miles = 4.42	DESIGNED OVERLAY	\$730,000	CASS	17 2025-2029
		REHABILITATION - PAVEMENTS			

Route / Street	Location	Improvements	Est. Cost	County	MYP Years
		TAMP Category			Past Current
CHANDLERVILLE RD	HICKORY RD TO ILL 78	CONSTRUCTION ENGINEERING	\$60,000	CASS	8 2025-2029
		REHABILITATION - PAVEMENTS	]		
COCKRELL LN	AT UNION PACIFIC RR 0.3 MI S OF I-72 IN SPRINGFIELD	BRIDGE REPLACEMENT	\$1,714,000	SANGAMON	11 2025-2029
	TEA-21 HIGH PRIORITY PROJECT: LOCAL PARTICIPATION	N REQUIRED			
		RECONSTRUCTION - BRIDGES			
E 1025 N RD	AT BRUSH CREEK 2 MI S OF TAYLORVILLE	BRIDGE REPLACEMENT	\$600,000	CHRISTIAN	14 2025-2029
		RECONSTRUCTION - BRIDGES	]		
E 1025 N RD	AT BRUSH CREEK 2 MI S OF TAYLORVILLE	CONSTRUCTION ENGINEERING	\$32,000	CHRISTIAN	12 2025-2029
		RECONSTRUCTION - BRIDGES			
E 450 N RD	AT LAKE FORK 2 MI NW OF PANA	BRIDGE REPLACEMENT	\$500,000	CHRISTIAN	5 2024
		RECONSTRUCTION - BRIDGES			

Route / Street	Location	Improvements	Est. Cost	County		P Years
		TAMP Category			Pas	t Current
EXETER RD	CHAPIN RD TO PHILLIPS FERRY RD Miles = 1.44	STANDARD OVERLAY	\$600,000	SCOTT	2	2025-2029
		REHABILITATION - PAVEMENTS				
FERDON ST	PALMER TRAIL TO E COLUMBIA BLVD IN LITCHFIELD	MISCELLANEOUS	\$730,000	MONTGOMERY	1	2024
		MISCELLANEOUS IMPROVEMENTS				
FOUNTAIN GREEN RD	AT LA HARPE CREEK 5.3 MI S OF LA HARPE	BRIDGE REPLACEMENT	\$1,500,000	HANCOCK	1	2025-2029
		RECONSTRUCTION - BRIDGES				
FOUNTAIN GREEN RD	AT LA HARPE CREEK 5.3 MI S OF LA HARPE	CONSTRUCTION ENGINEERING	\$40,000	HANCOCK	1	2025-2029
		RECONSTRUCTION - BRIDGES				
HALL RD	AT LITTLE INDIAN CREEK 2 MI SW OF PHILADELPHIA	BRIDGE REPLACEMENT	\$600,000	CASS	4	2024
		RECONSTRUCTION - BRIDGES				
HALL RD	AT LITTLE INDIAN CREEK 2 MI SW OF PHILADELPHIA	CONSTRUCTION ENGINEERING	\$32,000	CASS	4	2024
		RECONSTRUCTION - BRIDGES				

Route / Street	Location	Improvements	Est. Cost	County	MYP Years
		TAMP Category			Past Current
HAMPSHIRE ST	N 8TH ST TO N 10TH ST IN QUINCY Miles = 0.18	STANDARD OVERLAY PATCHING SIDEWALKS	\$500,000	ADAMS	7 2024
		REHABILITATION - PAVEMENTS			
KOKE MILL RD	WASHINGTON ST TO OLD JACKSONVILLE RD IN SPRINGFIELD	LAND ACQUISITION	\$500,000	SANGAMON	1 <b>2024</b>
		RECONSTRUCTION - PAVEMENTS	1		
			J		
KOKE MILL RD	WASHINGTON ST TO OLD JACKSONVILLE RD IN SPRINGFIELD Miles = 0.98	RECONSTRUCTION	\$625,000	SANGAMON	5 2025-2029
		RECONSTRUCTION - PAVEMENTS	1		
			1		
MCQUEEN RD	AT SPRING CREEK 4 MI E OF BERLIN	BRIDGE REPLACEMENT	\$660,000	SANGAMON	4 2025-2029
		RECONSTRUCTION - BRIDGES	1		
		REGENETION - BRIDGE			
MIDDLE RD	AT SHUHART CREEK DIVERSION DITCH 0.1 MI W OF ZIEGLER RD IN WARSAW	BRIDGE REPLACEMENT	\$750,000	HANCOCK	2 2025-2029
		RECONSTRUCTION - BRIDGES	1		
			1		
MIDDLE RD	AT SHUHART CREEK DIVERSION DITCH 0.1 MI W OF ZIEGLER RD IN WARSAW	CONSTRUCTION ENGINEERING	\$50,000	HANCOCK	2 2025-2029
		RECONSTRUCTION - BRIDGES	]		

Route / Street	Location	Improvements	Est. Cost	County	MYP Years
•		TAMP Category		-	Past Current
MIDDLETOWN BLKTP	ILL 29 TO LOGAN CO LINE Miles = 7.47	STANDARD OVERLAY	\$1,200,000	MENARD	9 2025-2029
		REHABILITATION - PAVEMENTS			
N 24TH AVE	AT BEAR CREEK 2.5 MI E OF HARVEL	BRIDGE REPLACEMENT	\$310,000	CHRISTIAN MONTGOMERY	24 2025-2029
		RECONSTRUCTION - BRIDGES			
N 24TH AVE	AT BEAR CREEK 2.5 MI E OF HARVEL	CONSTRUCTION ENGINEERING	\$32,000	CHRISTIAN MONTGOMERY	13 2025-2029
		RECONSTRUCTION - BRIDGES			
N 2500 E RD	AT CORBETT BRANCH 1.5 MI NE OF PANA	BRIDGE REPLACEMENT	\$250,000	CHRISTIAN	3 2024
		RECONSTRUCTION - BRIDGES			
N 700 E RD	AT ACHENBACH BRANCH 3.5 MI N OF PALMER	BRIDGE REPLACEMENT	\$260,000	CHRISTIAN	17 2025-2029
		RECONSTRUCTION - BRIDGES			
N 700 E RD	AT ACHENBACH BRANCH 3.5 MI N OF PALMER	CONSTRUCTION ENGINEERING	\$32,000	CHRISTIAN	13 2025-2029
		RECONSTRUCTION - BRIDGES			

Route / Street	Location	Improvements	Est. Cost	County	MY	P Years
		TAMP Category			Pas	st Current
OAK CREST RD	AT SANGAMON RIVER 0.1 MI E OF I-72	BRIDGE REPLACEMENT	\$3,013,000	SANGAMON	12	2024
	ILLINOIS SPECIAL BRIDGE PROGRAM LOCAL PROJECT; CO	ONTINGENT UPON LOCAL AGENCY PROVIDING MA	ATCHING FUNDS.			
		RECONSTRUCTION - BRIDGES				
OLD JACKSONVILLE RD BRADFORDTON RD	OLD JACKSONVILLE RD: E OF MCKIBBIN LN TO 0.2 MI E OF BRADFORDTON RD; BRADFORDTON RD: N OF OLD JACKSONVILLE RD TO 0.1 MI S OF OLD JACKSONVILLE RD Miles = 0.65	ADDITIONAL LANES	\$2,900,000	SANGAMON	14	2025-2029
		INITIAL CONSTRUCTION - PAVEMENTS				
PATTERSON RD	AT LITTLE SANDY CREEK 1 MI S OF GLASGOW	BRIDGE REPLACEMENT	\$975,000	SCOTT	2	2025-2029
		RECONSTRUCTION - BRIDGES				
S 18TH ST	STATE ST TO HARRISON ST IN QUINCY Miles = 0.89	STANDARD OVERLAY	\$1,000,000	ADAMS	2	2025-2029
		REHABILITATION - PAVEMENTS				
SEWARD ST	AT DITCH 0.1 MI W OF ICE PLANT RD IN HILLSBORO	P.E. (PHASE I) P.E. (PHASE II)	\$115,000	MONTGOMERY	1	2024
	ILLINOIS SPECIAL BRIDGE PROGRAM LOCAL PROJECT; CO	ONTINGENT UPON LOCAL AGENCY PROVIDING M,	ATCHING FUNDS.			
		RECONSTRUCTION - BRIDGES				

Route / Street	Location	Improvements	Est. Cost	County	MYP '	Years
		TAMP Category			Past 0	Current
SEWARD ST	AT DITCH 0.1 MI W OF ICE PLANT RD IN HILLSBORO	BRIDGE REPLACEMENT	\$1,025,000	MONTGOMERY	4 20	)25-2029
	ILLINOIS SPECIAL BRIDGE PROGRAM LOCAL PROJECT; CO	ONTINGENT UPON LOCAL AGENCY PROVIDING M	ATCHING FUNDS.			
		RECONSTRUCTION - BRIDGES				
SEWARD ST	AT DITCH 0.1 MI W OF ICE PLANT RD IN HILLSBORO	CONSTRUCTION ENGINEERING	\$64,000	MONTGOMERY	4 20	)25-2029
	ILLINOIS SPECIAL BRIDGE PROGRAM LOCAL PROJECT; C	ONTINGENT UPON LOCAL AGENCY PROVIDING M	ATCHING FUNDS.			
		RECONSTRUCTION - BRIDGES				
TR 6 E 0 ST	AT BAPTIST CREEK 3.5 MI NE OF FOUNTAIN GREEN	BRIDGE REPLACEMENT	\$160,000	HANCOCK	3 20	)25-2029
		RECONSTRUCTION - BRIDGES				
TR 350 E 2050TH ST	AT MCCRANEY CREEK 4 MI E OF PLAINVILLE	BRIDGE REPLACEMENT	\$1,200,000	ADAMS	6	2024
		RECONSTRUCTION - BRIDGES				
TURTLE LAKE RD	AT S QUINCY DITCH W OF ILL 57	BRIDGE SUPERSTRUCTURE REPLACE	\$350,000	ADAMS	1 20	)25-2029
		MISCELLANEOUS IMPROVEMENTS				_

Route / Street	Location	Improvements	Est. Cost	County	MYI	P Years
		TAMP Category			Past	Current
VANDALIA RD	LINCOLN AVE TO S DIAMOND ST IN JACKSONVILLE Miles = 0.49	RECONSTRUCTION	\$275,000	MORGAN	11	2025-2029
		RECONSTRUCTION - PAVEMENTS				
VARIOUS	VARIOUS LOCATIONS IN HANCOCK CO	P.E. (BRIDGE INSPECTION)	\$120,000	HANCOCK	1	2024
		MISCELLANEOUS IMPROVEMENTS				
VARIOUS	VARIOUS LOCATIONS IN HANCOCK CO	CHIP SEAL-A1	\$500,000	HANCOCK	1	2024
		PRESERVATION - PAVEMENTS				
VARIOUS	VARIOUS LOCATIONS IN HANCOCK CO	CHIP SEAL-A1	\$500,000	HANCOCK	1	2025-2029
		PRESERVATION - PAVEMENTS				
W DIVERNON RD	AT SUGAR CREEK 1 MI E OF ILL 4	BRIDGE REPLACEMENT	\$1,100,000	SANGAMON	1	2024
		RECONSTRUCTION - BRIDGES				
W FAIRGROUNDS AVE	S OAK ST TO ILL 127 IN HILLSBORO	P.E. (PHASE I) P.E. (PHASE II)	\$72,000	MONTGOMERY	1	2024
		RECONSTRUCTION - PAVEMENTS				

Route / Street	Location	Improvements	Est. Cost	County	MYP Years
		TAMP Category			Past Current
W FAIRGROUNDS AVE	S OAK ST TO ILL 127 IN HILLSBORO Miles = 0.21	RECONSTRUCTION	\$1,250,000	MONTGOMERY	1 2025-2029
		RECONSTRUCTION - PAVEMENTS			
W FAIRGROUNDS AVE	S OAK ST TO ILL 127 IN HILLSBORO	CONSTRUCTION ENGINEERING	\$50,000	MONTGOMERY	1 2025-2029
		RECONSTRUCTION - PAVEMENTS			
W NICHOLAS ST	CHILES ST TO N OAK ST IN CARLINVILLE	P.E. (PHASE I) P.E. (PHASE II)	\$106,000	MACOUPIN	4 2025-2029
		REHABILITATION - PAVEMENTS			
W NICHOLAS ST	CHILES ST TO N OAK ST IN CARLINVILLE Miles = 0.19	DESIGNED OVERLAY WIDENING EXISTING PAVEMENT DRAINAGE	\$326,000	MACOUPIN	2 2025-2029
		REHABILITATION - PAVEMENTS			
W NICHOLAS ST	CHILES ST TO N OAK ST IN CARLINVILLE	CONSTRUCTION ENGINEERING	\$62,000	MACOUPIN	2 2025-2029
		REHABILITATION - PAVEMENTS			
WALSHVILLE TRAIL	LOCUST ST TO HAMBY LN IN WALSHVILLE Miles = 0.44	RELOCATION	\$750,000	MONTGOMERY	4 2025-2029
		RECONSTRUCTION - PAVEMENTS			

Route / Street	Location	Improvements	Est. Cost	County	MYP Years
		TAMP Category			Past Current
WARSAW-HAMILTON RD	US 136 TO 4 MI S OF US 136 Miles = 4.01	CAPE SEAL	\$500,000	HANCOCK	1 2025-2029
		PRESERVATION - PAVEMENTS			
WINCHESTER GLASGOW RD	0.8 MI N OF BIG SANDY CREEK TO BIG SANDY CREEK Miles = 0.80	STANDARD OVERLAY	\$450,000	SCOTT	2 2024
		REHABILITATION - PAVEMENTS			

## **DISTRICT OVERVIEW** FY 2024-2029



## **DISTRICT 7**

**(H)** 1

**1,621** MILES OF HIGHWAYS



776 BRIDGES



9.7 MILLION
MILES OF TRAVEL

MILES OF TRAVEL DAILY



# MAJOR DISTRICT HIGHWAY PROJECTS BY COUNTY

#### **COLES**

• **I-57:** \$74.6 million for reconstruction of 10.9 miles from Illinois 16 to the Douglas County line.

#### **CLARK**

- **U.S. 40:** \$18.5 million for resurfacing 26.6 miles, traffic signalization, new shoulders and safety improvements from Illinois 49 to the Indiana state line.
- Illinois 1: \$10.2 million for resurfacing 10.3 miles, ADA improvements, traffic signal modernization and pedestrian signals from the Edgar County line to Grand Turn Road.

#### **CLAY & EFFINGHAM**

 U.S. 45: \$26.9 million for resurfacing 17.8 miles, bridge deck repairs, retaining wall and vertical and horizontal realignment from Illinois 37 to Vandalia Road.

#### **CUMBERLAND**

• I-57: \$31.8 million to replace four bridges and additional improvements at Eastern Illinois Railroad south of Neoga interchange and U.S. 45 at Neoga.

#### **CUMBERLAND & SHELBY**

• I-57: \$19.7 million for resurfacing 8.9 miles from the Effingham County line to U.S. 45 at Neoga.

#### **EFFINGHAM**

- **U.S. 40/Illinois 33/Fayette Avenue:** \$12.5 million for reconstruction and additional lanes of 1.2 miles, ADA improvements, and curb, gutter and storm sewer from Banker Street to Salt Creek in Effingham.
- I-70: \$18 million for reconstructing 1 mile, bridge replacement, bridge removal and bridge raising at Altamont interchange to 0.8 mile east.

#### **FAYETTE**

I-70: \$20.9 million for resurfacing 15.2 miles from the Bond County line to U.S. 40.

#### LAWRENCE

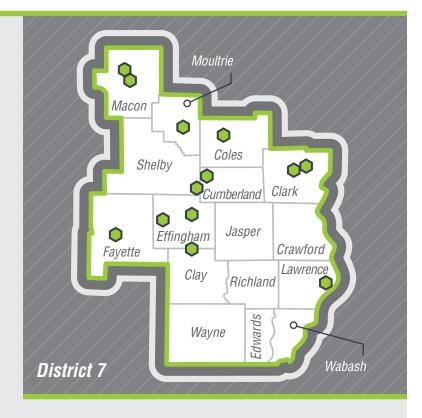
U.S. 50: \$47 million for bridge replacements and median crossovers from Beaver Pond Ditch to Sun and Sand Drive.

#### **MOULTRIE**

• Illinois 121: \$3.4 million for resurfacing on 2.6 miles, ADA improvements, traffic signal modernization and pedestrian signals from Illinois 32 to Fastlawn Drive.

#### MACON

- I-72/U.S. 36/U.S. 51: \$25.8 million for resurfacing 10.2 miles and ramp repairs from west of U.S. 51 in Decatur to west of U.S. 51 in Forsyth.
- Old U.S. 51 Business: \$15.4 million for resurfacing 4.3 miles and ADA improvements from Illinois 121 to U.S. 36 in Decatur.





Route / Street	Location	Improvements	Est. Cost	County	MYP Years
	•	TAMP Category		•	Past Current
l 57	AT ILL 185 (OVERHEAD) IN FARINA	BRIDGE DECK OVERLAY BRIDGE JOINT REPLACE/REPAIR BRIDGE DECK REPAIRS	\$840,000	FAYETTE	2 <b>2024</b>
		PRESERVATION - BRIDGES			
I 57 (NORTHBOUND)	FAYETTE CO LINE TO 0.1 MI N OF LITTLE WABASH RIVER Miles = 7.86	SMART OVERLAY	\$6,190,000	EFFINGHAM CLAY	1 2025-2029
		PRESERVATION - PAVEMENTS			
l 57	(SB): CLAY CO LINE TO I-70 & (NB): LITTLE WABASH RIVER TO I-70	CRACK & JOINT SEALING	\$650,000	EFFINGHAM	1 2025-2029
		PRESERVATION - PAVEMENTS			
I 57 (NORTHBOUND)	AT GREEN CREEK 1.5 MI S OF SHELBY CO LINE	BRIDGE REPLACEMENT MEDIAN CROSSOVER	\$4,740,000	EFFINGHAM	5 2025-2029
		RECONSTRUCTION - BRIDGES		Structure Information Str Number AADT	Truck Pct NHS
				0250003 9,700	40 Y
I 57 (SOUTHBOUND)	AT GREEN CREEK 1.5 MI S OF SHELBY CO LINE	BRIDGE REPLACEMENT	\$3,180,000	EFFINGHAM	4 2025-2029
		RECONSTRUCTION - BRIDGES	]	Structure Information	
			-	<u>Str Number AADT</u> 0250004 9,700	Truck Pct NHS 40 Y

Route / S	treet Location	Improvements	Est. Cost	County	MYP Years
	•	TAMP Category		•	Past Current
I 57	AT NEOGA RD (OVERHEAD) 0.8 MI E OF US 45	BRIDGE DECK REPAIRS BRIDGE JOINT REPLACE/REPAIR BRIDGE DECK OVERLAY	\$600,000	CUMBERLAND	1 2025-2029
		PRESERVATION - BRIDGES			
I 57	OVER EASTERN ILLINOIS RR 0.3 MI S OF NEOGA INTCHG & OVER US 45 AT NEOGA INTCHG  ILLINOIS SPECIAL BRIDGE PROGRAM PROJECT.	BRIDGE REPLACEMENT MEDIAN CROSSOVER	\$31,830,000	CUMBERLAND	6 2024
		RECONSTRUCTION - BRIDGES	1	Structure Information	
		TAZOGROTION ZIAZOZO		Str Number AADT	Truck Pct NHS
				0180001 9,700	40 Y
				0180002 9,700	40 Y
				0180003 10,700	39 Y
				0180004 10,700	39 Y
l 57	EFFINGHAM CO LINE TO US 45 AT NEOGA Miles = 8.58	STANDARD OVERLAY	\$19,700,000	SHELBY CUMBERLAND	1 2025-2029
Roadway Info	nrmation	REHABILITATION - PAVEMENTS	7		
Miles AAL		TELLINGIA LA			
4.99 19,4	400 40.2 Y				
3.59 19,4	400 40.2 Y				
l 57	AT BUSH CREEK 0.7 MI S OF COLES CO LINE	BRIDGE REPLACEMENT	\$10,860,000	CUMBERLAND	5 2025-2029
		RECONSTRUCTION - BRIDGES		Structure Information Str Number AADT	Truck Pct NHS
				0180005 10,700	39 Y
				0180006 10,700	39 Y

Route / Street	Location	Improvements	Est. Cost	County	MYP Years
	·	TAMP Category		•	Past Current
I 57	AT ETNA RD (OVERHEAD)	BRIDGE REPLACEMENT	\$3,610,000	COLES	10 2025-2029
		RECONSTRUCTION - BRIDGES		Structure Information Str Number AADT 0150037 650	Truck Pct NHS 4 N
I 57	OVER IC RR & TR 86 AT JONES SWITCH	BRIDGE SUPERSTRUCTURE REPLACE BRIDGE WIDENING BRIDGE RAISING	\$9,480,000	COLES	7 2025-2029
		REHABILITATION - BRIDGES		Structure Information	
				<u>Str Number AADT</u> 0150004 10,100	Truck Pct NHS 41 Y
				0150003 10,100	41 Y
I 57	AT OLD STATE RD (OVERHEAD) E OF MATTOON	BRIDGE NEW DECK	\$2,080,000	COLES	5 2025-2029
		REHABILITATION - BRIDGES		Structure Information Str Number AADT 0150032 3,300	Truck Pct NHS 7 N
I 57	0.5 MI W OF US 45 AT MATTOON TO 0.5 MI S OF ILL 16 Miles = 6.73	DESIGNED OVERLAY RAMP REPAIR	\$18,750,000	COLES	5 2025-2029
Roadway Information Miles AADT 5.30 20,300	on Truck Pct NHS 41.8 Y	REHABILITATION - PAVEMENTS			

Route / Stre	eet Location	Improvements	Est. Cost	County	MYP Years
		TAMP Category			Past Current
I 57	AT CR 1200N (OVERHEAD)	BRIDGE REPLACEMENT	\$3,260,000	COLES	5 2025-2029
		RECONSTRUCTION - BRIDGES		Structure Information Str Number AADT 0150044 125	Truck Pct NHS 11 N
l 57	1 MI N OF ILL 16 TO DOUGLAS CO LINE Miles = 10.87	RUBBLIZATION	\$74,620,000	COLES	5 2025-2029
Roadway Inform Miles AADT 10.87 23,079	Truck Pct NHS	RECONSTRUCTION - PAVEMENTS			
I 64	AT CR 1200E (OVERHEAD)	BRIDGE REPLACEMENT	\$3,450,000	WAYNE	2 2025-2029
		RECONSTRUCTION - BRIDGES		Structure Information Str Number AADT 0960031 50	Truck Pct NHS 26 N
I 64	OVER ABANDONED RR 0.5 MI W OF US 45 & OVER US 45 N OF MILL SHOALS  ILLINOIS SPECIAL BRIDGE PROGRAM PROJECT.	BRIDGE REPLACEMENT BRIDGE REMOVAL/DEMOLITION MEDIAN CROSSOVER	\$10,820,000	WAYNE	1 2025-2029
		RECONSTRUCTION - BRIDGES		Structure Information Str Number AADT	Truck Pct NHS
				0960053 6,050	40 Y

Route / Street	Location	Improvements	Est. Cost	County	MYP Years
		TAMP Category			Past Current
I 64	OVER ABANDONED RR 0.5 MI W OF US 45 & OVER US 45 N OF MILL SHOALS  ILLINOIS SPECIAL BRIDGE PROGRAM PROJECT.	P.E. (CONSULTANT TSL) P.E. (CONSULTANT PLANS) P.E. (PHASE I) P.E. (PHASE II)	\$1,600,000	WAYNE	1 2024
	ILLINGIO DI LOIAL BRIBGET ROCKAMIT ROCCOT.	RECONSTRUCTION - BRIDGES	1		
	L	RECONCINCOTION - BRIDGES			
I 70	AT HURRICANE CREEK 2.9 MI E OF BOND CO LINE	BRIDGE DECK OVERLAY BRIDGE JOINT REPLACE/REPAIR BRIDGE DECK REPAIRS	\$1,560,000	FAYETTE	5 2025-2029
	Γ	PRESERVATION - BRIDGES	1		
	L		J		
I 70	BOND CO LINE TO KASKASKIA RIVER E OF VANDALIA Miles = 11.57	SMART OVERLAY RAMP REPAIR	\$15,860,000	FAYETTE	1 2025-2029
		PRESERVATION - PAVEMENTS	]		
I 70	KASKASKIA RIVER E OF VANDALIA TO 1 MI W OF US 40 Miles = 3.66	SMART OVERLAY	\$5,000,000	FAYETTE	5 <b>2024</b>
	[	PRESERVATION - PAVEMENTS			

Route / Street	Location	Improvements	Est. Cost	County	MYP Years
	•	TAMP Category			Past Current
I 70	ABANDONED RR BRIDGE AT ALTAMONT TO 0.8 MI E OF ALTAMONT INTCHG Miles = 1.00	RECONSTRUCTION BRIDGE REPLACEMENT BRIDGE REMOVAL/DEMOLITION	\$18,010,000	EFFINGHAM	9 2024
Roadway Information	on Truck Pct NHS	RECONSTRUCTION - PAVEMENTS		Structure Information Str Number AADT	Truck Pct NHS
1.00 24,695	40.7 Y			0250007 12,150	40 Y
				0250008 12,400	40 Y
I 70 I 57	AT ILL 32/33 (OVERHEAD) IN EFFINGHAM	BRIDGE REPLACEMENT	\$13,240,000	EFFINGHAM	2 2025-2029
	ILLINOIS SPECIAL BRIDGE PROGRAM PROJECT.				
		RECONSTRUCTION - BRIDGES		Structure Information	
			1	<u>Str Number AADT</u> 0250034 24,100	Truck Pct NHS 10 Y
				0230034 24,100	10 1
I 70 I 57	AT ILL 32/33 (OVERHEAD) IN EFFINGHAM	UTILITY ADJUSTMENT	\$300,000	EFFINGHAM	2 2025-2029
	ILLINOIS SPECIAL BRIDGE PROGRAM PROJECT.				
		RECONSTRUCTION - BRIDGES			
I 70 (WESTBOUND)	EFFINGHAM CO LINE TO 1.8 MI E Miles = 1.76	SMART OVERLAY	\$1,440,000	CUMBERLAND	2 2025-2029
		PRESERVATION - PAVEMENTS			

Route / Street	Location	Improvements	Est. Cost	County	MYP Years
	•	TAMP Category		•	Past Current
I 70	AT COTTONWOOD CREEK 0.1 MI E OF CR 1125E (OVERHEAD)	BRIDGE DECK OVERLAY BRIDGE JOINT REPLACE/REPAIR BRIDGE APPROACH ROADWAY BRIDGE DECK REPAIRS	\$1,560,000	CUMBERLAND	2 <b>2024</b>
		PRESERVATION - BRIDGES			
I 70	7.5 MI E OF EFFINGHAM CO LINE TO 1.8 MI E OF ILL 130	CRACK & JOINT SEALING	\$560,000	CUMBERLAND	2 2024
		PRESERVATION - PAVEMENTS			
1 70	N CLEONE RD (OVERHEAD) AT MARTINSVILLE INTCHG	BRIDGE JOINT REPLACE/REPAIR BRIDGE DECK OVERLAY BRIDGE DECK REPAIRS	\$960,000	CLARK	1 2025-2029
		PRESERVATION - BRIDGES			
I 70	0.7 MI E OF MARTINSVILLE INTCHG TO 0.8 MI E OF CLARKSVILLE RD	MICROSURFACING JOINT REPAIR	\$760,000	CLARK	3 2024
		PRESERVATION - PAVEMENTS			

## State Highways

Route / Street	Location	Improvements	Est. Cost	County	MYP Years
		TAMP Category		<u> </u>	Past Current
I 70	AT CSX RR (OVERHEAD) 0.8 MI E OF ILL 1 NE OF MARSHALL	BRIDGE REPLACEMENT	\$10,400,000	CLARK	2 2025-2029
		RECONSTRUCTION - BRIDGES			
I 70	AT CSX RR (OVERHEAD) 0.8 MI E OF ILL 1 NE OF MARSHALL	RR FLAGGER	\$2,000,000	CLARK	2 2025-2029
		RECONSTRUCTION - BRIDGES			
I 70	AT E LITTLE CREEK 2.5 MI E OF ILL 1	BRIDGE SUPERSTRUCTURE REPLACE MEDIAN CROSSOVER	\$7,950,000	CLARK	4 2025-2029
	ILLINOIS SPECIAL BRIDGE PROGRAM PROJECT.				
		REHABILITATION - BRIDGES		Structure Information Str Number AADT	Truck Pct NHS
				0120006 14,000	52 Y
				0120007 14,000	52 Y
I 70 US 40	AT US 40 (OVERHEAD)	BRIDGE DECK OVERLAY BRIDGE JOINT REPLACE/REPAIR	\$840,000	CLARK	2 2024

PRESERVATION - BRIDGES

Route / Street	Location	Improvements	Est. Cost	County	MYP Years
		TAMP Category			Past Current
I 72	AT ACOM RD, LINCOLN MEMORIAL PKWY & TWIN LAKES RD (ALL OVERHEAD)	BRIDGE DECK OVERLAY BRIDGE JOINT REPLACE/REPAIR BRIDGE DECK REPAIRS	\$1,560,000	MACON	2 <b>2024</b>
		PRESERVATION - BRIDGES			
I 72 US 51	OVER ILL 121 & IC RR NW OF DECATUR	BRIDGE REPLACEMENT	\$15,190,000	MACON	6 2024
	ILLINOIS SPECIAL BRIDGE PROGRAM PROJECT.				
		RECONSTRUCTION - BRIDGES		Structure Information Str Number AADT	Truck Pct NHS
				0580074 6,500	29 Y
				0580075 6,850	26 Y
I 72	AT US 36 (WB) (OVERHEAD) & US 51 (SB) (OVERHEAD) AT HARRISTOWN INTCHG	BRIDGE JOINT REPLACE/REPAIR BRIDGE DECK OVERLAY BRIDGE DECK REPAIRS	\$1,000,000	MACON	1 2025-2029
		PRESERVATION - BRIDGES			
I 72 US 51	AT OAKLAND AVE (OVERHEAD) IN DECATUR	BRIDGE NEW DECK	\$1,930,000	MACON	2 2025-2029
		REHABILITATION - BRIDGES		Structure Information	
				<u>Str Number AADT</u> 0580076 3,500	Truck Pct NHS 2 N
				0560076 5,500	

Route / Street	Location	Improvements	Est. Cost	County	MYP Years
		TAMP Category			Past Current
I 72 US 36 US 51	1.4 MI W OF US 51 W OF DECATUR TO 0.5 MI W OF US 51 AT FORSYTH Miles = 10.23	STANDARD OVERLAY RAMP REPAIR	\$25,820,000	MACON	8 2025-2029
Roadway Information Miles AADT Truck	Pct NHS	REHABILITATION - PAVEMENTS			
8.45 13,129 27.					
I 72	AT SPRING CREEK 1.3 MI E OF FORSYTH	BRIDGE JOINT REPLACE/REPAIR BRIDGE DECK OVERLAY BRIDGE APPROACH ROADWAY BRIDGE DECK REPAIRS DRAINS (REPLACE/REPAIR)	\$1,430,000	MACON	2 <b>2024</b>
		PRESERVATION - BRIDGES			
l 72	AT KIRBY RD (OVERHEAD) NE OF DECATUR	BRIDGE DECK OVERLAY BRIDGE JOINT REPLACE/REPAIR	\$610,000	MACON	2 2024
		PRESERVATION - BRIDGES			
US 36 ELDORADO ST	CHURCH ST TO 19TH ST IN DECATUR Miles = 1.40	DESIGNED OVERLAY ADA IMPROVEMENTS	\$3,800,000	MACON	5 2025-2029
Roadway Information	D. A. NILIO	REHABILITATION - PAVEMENTS			
	Pct NHS 8 Y				

Route / Street	Location	Improvements	Est. Cost	County	MYP Years
	<u> </u>	TAMP Category		•	Past Current
US 36 ELDORADO ST	CHURCH ST TO 19TH ST IN DECATUR	TRAF SIGNAL MODERNIZATION TRAF SIGNAL REPLACEMENT SAFETY IMPROVEMENTS	\$2,330,000	MACON	2 2025-2029
		MISCELLANEOUS IMPROVEMENTS			
US 36 ILL 121	OVER LAKE SHORE DR IN DECATUR	BRIDGE REPLACEMENT	\$2,360,000	MACON	6 2024
		RECONSTRUCTION - BRIDGES		Structure Information Str Number AADT	Truck Pct NHS
				0580019 22,200	3 Y
US 36	AT LONG CREEK TRIB W OF ESTHER AVE	BRIDGE REPLACEMENT	\$1,140,000	MACON	5 2025-2029
		RECONSTRUCTION - BRIDGES		Structure Information Str Number AADT 0580021 5,900	Truck Pct NHS 7 Y
US 36	AT LONG CREEK 0.4 MI E OF S 70TH ST	BRIDGE REPLACEMENT	\$1,140,000	MACON	5 2025-2029
		RECONSTRUCTION - BRIDGES		Structure Information Str Number AADT 0580022 4,000	Truck Pct NHS 7 Y
US 40	HURRICANE CREEK 2.3 MI W OF ILL 140 TO 0.5 MI W OF I-70 INTCHG Miles = 4.73	DESIGNED OVERLAY	\$3,020,000	FAYETTE	4 2025-2029
Roadway Information           Miles         AADT         Tr           3.82         1,491           0.91         1,438	n ruck Pct NHS 11.9 N 18.2 N	REHABILITATION - PAVEMENTS			

Route / Street	Location	Improvements	Est. Cost	County	MYP Years
	•	TAMP Category		•	Past Current
US 40 ILL 185 VETERANS AVE	HILLSBORO RD TO US 51 IN VANDALIA Miles = 1.13	DESIGNED OVERLAY ADA IMPROVEMENTS TRAF SIGNAL MODERNIZATION PEDESTRIAN SIGNALS	\$1,540,000	FAYETTE	4 2025-2029
Roadway Information		REHABILITATION - PAVEMENTS			
	<u>k Pct NHS</u> 6.9 Y		1		
US 40	AT STREAM 0.7 MI E OF I-70 RAMPS (WB) W OF BROWNSTOWN	BRIDGE (NEW)	\$710,000	FAYETTE	5 2025-2029
		INITIAL CONSTRUCTION - BRIDGES			
US 40	AT BRICKYARD BRANCH 0.2 MI W OF INTERSTATE DR IN ST. ELMO	BRIDGE REPLACEMENT	\$850,000	FAYETTE	5 2025-2029
		RECONSTRUCTION - BRIDGES		Structure Information Str Number AADT 0262006 2,450	Truck Pct NHS 8 N
US 40	AT STREAM 0.2 MI W OF CR 2300E	CULVERT REPLACEMENT	\$210,000	FAYETTE	2 2025-2029
		MISCELLANEOUS IMPROVEMENTS			

Route / Street	Location	Improvements	Est. Cost	County	MYP Years
	•	TAMP Category			Past Current
US 40	I-70 W OF BROWNSTOWN TO EFFINGHAM CO LINE Miles = 11.37	DESIGNED OVERLAY ADA IMPROVEMENTS	\$7,440,000	FAYETTE	5 2025-2029
Roadway Information	D-4 All IC	REHABILITATION - PAVEMENTS			
Miles AADT Truck I 11.37 2,805 8.	Pct NHS 4 N				
US 40	AT SECOND CREEK 0.4 MI E OF 500TH ST	BRIDGE REPLACEMENT	\$1,460,000	EFFINGHAM	9 2025-2029
		RECONSTRUCTION - BRIDGES		Structure Information Str Number AADT 0252008 4,950	Truck Pct NHS 4 N
US 40	DIVISION ST IN ALTAMONT TO 0.3 MI W OF LAKE SARA RD	CRACK & JOINT SEALING	\$140,000	EFFINGHAM	2 <b>2024</b>
		PRESERVATION - PAVEMENTS			
US 40 US 45 ILL 33 FAYETTE AVE	BANKER ST TO SALT CREEK IN EFFINGHAM Miles = 0.01	ADDITIONAL LANES STORM SEWER (NEW) CURB AND GUTTER ADA IMPROVEMENTS	\$2,210,000	EFFINGHAM	5 2025-2029
		INITIAL CONSTRUCTION - PAVEMENTS			

Route / Street	Location	Improvements	Est. Cost	County	MYP Years
	•	TAMP Category		-	Past Current
US 40 US 45 ILL 33 FAYETTE AVE	BANKER ST TO SALT CREEK IN EFFINGHAM Miles = 1.18	RECONSTRUCTION	\$8,820,000	EFFINGHAM	5 2025-2029
0.18 10,611 9	7.3 Y 9.4 N 6.6 N	RECONSTRUCTION - PAVEMENTS			
US 40 US 45 ILL 33 FAYETTE AVE	BANKER ST TO SALT CREEK IN EFFINGHAM	UTILITY ADJUSTMENT	\$1,500,000	EFFINGHAM	5 2024
		RECONSTRUCTION - PAVEMENTS			
US 40	FARMWELD AVE E OF TEUTOPOLIS TO 0.4 MI E OF CUMBERLAND CO LINE Miles = 6.17	DESIGNED OVERLAY ADA IMPROVEMENTS	\$3,990,000	EFFINGHAM CUMBERLAND	5 2025-2029
	Pct NHS 0.4 N 1.2 N	REHABILITATION - PAVEMENTS			

Route / Street	Location	Improvements	Est. Cost	County	MY	P Years
	•	TAMP Category		•	Pas	t Current
US 40	AT EMBARRAS RIVER 0.5 MI E OF CUMBERLAND RD W OF GREENUP	BRIDGE REPLACEMENT	\$6,390,000	CUMBERLAND	5	2024
		RECONSTRUCTION - BRIDGES		Structure Information Str Number AADT		Pct NHS
				0180008 1,400	10	N
US 40	0.4 MI E OF EFFINGHAM CO LINE TO ILL 130 Miles = 12.26	DESIGNED OVERLAY	\$8,180,000	CUMBERLAND	4	2025-2029
Roadway Information		REHABILITATION - PAVEMENTS				
Miles AADT Truc	ck Pct NHS					
12.26 1,721 1	10.2 N					
US 40	AT N FORK EMBARRAS RIVER 0.6 MI W OF WASHINGTON ST IN MARTINSVILLE	BRIDGE REPLACEMENT	\$4,010,000	CLARK	5	2024
		RECONSTRUCTION - BRIDGES		Structure Information Str Number AADT	Truck	Pct NHS
				0120018 2,150	6	N
US 40	ILL 49 TO ILL 1 IN MARSHALL Miles = 17.52	DESIGNED OVERLAY	\$10,910,000	CLARK	1	2025-2029
	ok Pct NHS 8.3 N	REHABILITATION - PAVEMENTS				
US 40	ILL 1 IN MARSHALL TO MT MORIAH RD	NEW SHOULDERS SAFETY IMPROVEMENTS	\$1,470,000	CLARK	1	2025-2029
		SAFETY				

Route / Street	Location	Improvements	Est. Cost	County	MYP Years
		TAMP Category			Past Current
	ILL 1 IN MARSHALL TO INDIANA STATE LINE Miles = 9.11	DESIGNED OVERLAY TRAF SIGNAL MODERNIZATION	\$6,150,000	CLARK	2 2025-2029
Roadway Information Miles AADT Truck F		REHABILITATION - PAVEMENTS			
9.11 4,098 9.2	2 N				
	DOUGLAS CO LINE TO ILL 121 IN MATTOON Miles = 11.92	DESIGNED OVERLAY ADA IMPROVEMENTS TRAF SIGNAL MODERNIZATION PEDESTRIAN SIGNALS	\$8,080,000	COLES	2 2025-2029
Roadway Information		REHABILITATION - PAVEMENTS			
Miles AADT Truck F 11.92 2,652 10.3					
	DEWITT AVE TO ILL 16 IN MATTOON Miles = 0.52	DESIGNED OVERLAY ADA IMPROVEMENTS TRAF SIGNAL MODERNIZATION PEDESTRIAN SIGNALS	\$2,270,000	COLES	1 2025-2029
Roadway Information		REHABILITATION - PAVEMENTS			
Miles AADT Truck F 0.52 6,344 7.2			1		
	ILL 16 TO RUDY AVE IN MATTOON Miles = 0.84	STANDARD OVERLAY ADA IMPROVEMENTS TRAF SIGNAL MODERNIZATION PEDESTRIAN SIGNALS	\$2,470,000	COLES	6 2025-2029
Roadway Information		REHABILITATION - PAVEMENTS			
Miles AADT Truck F 0.84 8,226 5.9					

Route	e / Street	Location	Improvements	Est. Cost	County	MY	P Years
<u></u>			TAMP Category			Pas	t Current
US 45 ILL 121		RUDY AVE IN MATTOON TO 250N Miles = 4.03	DESIGNED OVERLAY TRAF SIGNAL MODERNIZATION PEDESTRIAN SIGNALS	\$6,500,000	COLES	2	2025-2029
Roadway	Information		REHABILITATION - PAVEMENTS				
	AADT Truck P 7,153 9.9						
	5,514 12.0						
US 45		0.3 MI S OF ILL 121 TO I-57 Miles = 3.39	CAPE SEAL	\$380,000	CUMBERLAND	1	2025-2029
			PRESERVATION - PAVEMENTS				
US 45	;	-57 TO 9TH ST IN NEOGA & 5TH ST IN NEOGA TO SHELBY CO LINE Miles = 4.05	CAPE SEAL	\$450,000	CUMBERLAND	1	2025-2029
			PRESERVATION - PAVEMENTS				
US 45		AT STREAMS 0.6, 1.1, 1.7, 3.3, 4.3 & 6.2 MI S OF 4TH ST IN NEOGA	CULVERT (NEW) CULVERT REPLACEMENT CULVERT EXTENSION	\$1,040,000	CUMBERLAND SHELBY	8	2025-2029
			INITIAL CONSTRUCTION - BRIDGES				
US 45		SHELBY CO LINE TO 0.2 MI N OF RICKLEMAN AVE IN EFFINGHAM	NEW SHOULDERS SAFETY IMPROVEMENTS	\$990,000	EFFINGHAM	2	2024
			SAFETY				

Rout	te / Street	Location	Improvements	Est. Cost	County	MYP Years
			TAMP Category			Past Current
US 45		ILL 37 TO BIBLE GROVE RD Miles = 11.20	DESIGNED OVERLAY VERTICAL REALIGNMENT HORIZONTAL REALIGNMENT BRIDGE DECK REPAIRS RETAINING WALL	\$20,860,000	EFFINGHAM CLAY	20 2025-2029
Roadwa Miles	y Information AADT Truck P	ct_NHS	REHABILITATION - PAVEMENTS			
3.09	2,600 13.9					
1.70	3,755 11.4	Υ				
5.49	2,905 13.5					
0.92	50 0.0	N N				
US 45		BIBLE GROVE RD TO 0.1 MI N OF VANDALIA RD IN LOUISVILLE Miles = 6.55	DESIGNED OVERLAY	\$6,010,000	CLAY	2 <b>2024</b>
	y Information		REHABILITATION - PAVEMENTS			
Miles 6.55	AADT Truck P 3,212 14.8	ct NHS Y				
US 45	,	AT STREAM 0.7 MI N OF US 50	CULVERT REPLACEMENT	\$210,000	CLAY	2 2025-2029
			MISCELLANEOUS IMPROVEMENTS			
US 45		AT STREAM 0.1 MI N OF CR 2250N	CULVERT REPLACEMENT	\$210,000	WAYNE	2 2025-2029
			MISCELLANEOUS IMPROVEMENTS			

Route / Stree	et Location	Improvements	Est. Cost	County	MYP Years
•		TAMP Category		•	Past Current
US 45	S OF NS RR IN FAIRFIELD TO 0.1 MI S OF CR 150N	NEW SHOULDERS SAFETY IMPROVEMENTS	\$1,026,000	WAYNE	2 2024
		SAFETY			
US 45	ILL 15 IN FAIRFIELD TO WHITE CO LINE Miles = 8.76	DESIGNED OVERLAY ADA IMPROVEMENTS	\$6,640,000	WAYNE	1 2025-2029
Roadway Informa	ation	REHABILITATION - PAVEMENTS	1		
Miles AADT 8.16 4,326	Truck Pct NHS 14.2 Y		J		
0.60 2,350	18.9 N				
	10.0				
US 50	AT IC RR AT MARION CO LINE	BRIDGE DECK OVERLAY SLOPEWALL REPAIR	\$750,000	CLAY	1 2025-2029
		PRESERVATION - BRIDGES	1		
	ı		1		
US 50 CHURCH ST	US 50: CHURCH ST IN XENIA TO US 45 W OF FLORA & CHURCH ST: US 50 TO OLD US 50 Miles = 7.97	DESIGNED OVERLAY	\$8,130,000	CLAY	2 2025-2029
Roadway Informa		REHABILITATION - PAVEMENTS	]		
Miles AADT 7.58 2,814	Truck Pct NHS 24.0 Y		d		
0.39 1,000	12.2 N				

Route / Street	Location	Improvements	Est. Cost	County	MYF	Years
		TAMP Category			Past	Current
	4 MI W OF LAWRENCE CO LINE TO 0.1 MI E OF RICHLAND CO LINE Miles = 4.13	DESIGNED OVERLAY	\$4,250,000	RICHLAND LAWRENCE	5	2024
Roadway Information		REHABILITATION - PAVEMENTS				
Miles AADT Truck F 0.13 4,500 15.0	P <u>ct NHS</u> D Y					
4.00 5,263 14.9						
	0.1 MI E OF RICHLAND CO LINE TO 0.2 MI E OF ILL 250 Miles = 2.34	DESIGNED OVERLAY	\$2,950,000	LAWRENCE	5	2024
Roadway Information		REHABILITATION - PAVEMENTS				
	P <u>ct_NHS</u> DY					
2.34 4,407 15.0	) f					
US 50	AT MUDDY CREEK 0.5 MI E OF SUMNER RD	BRIDGE REPLACEMENT	\$3,480,000	LAWRENCE	5	2024
	[	RECONSTRUCTION - BRIDGES		Structure Information Str Number AADT	Truck P	ct NHS
				0510009 4,050	15	Υ
	0.2 MI E OF ILL 250 TO EMBARRAS RIVER Miles = 9.40	SMART OVERLAY	\$4,020,000	LAWRENCE	1 :	2025-2029
		PRESERVATION - PAVEMENTS				

Route / Street	Location	Improvements	Est. Cost	County	MYP Years
	•	TAMP Category		•	Past Current
US 50	BEAVER POND DITCH TO SUN & SAND DR (VARIOUS STRUCTURES)	BRIDGE REPLACEMENT MEDIAN CROSSOVER	\$40,990,000	LAWRENCE	2 2025-2029
	ILLINOIS SPECIAL BRIDGE PROGRAM PROJECT.				
		RECONSTRUCTION - BRIDGES		Structure Information	
				Str Number AADT	Truck Pct NHS
				0510018 4,025	14 Y
				0510019 4,025 0510020 4,025	14 Y 14 Y
				0510020 4,025 0510021 4,025	14 Y
				0510021 4,025	14 Y
US 50	BEAVER POND DITCH TO SUN & SAND DR (VARIOUS STRUCTURES)	P.E. (PHASE I) P.E. (PHASE II) P.E. (CONSULTANT TSL) P.E. (CONSULTANT PLANS)	\$6,000,000	LAWRENCE	1 2024
	ILLINOIS SPECIAL BRIDGE PROGRAM PROJECT.				
		RECONSTRUCTION - BRIDGES			
US 50	OVER TR 262 2.4 MI E OF AIRPORT INTCHG	BRIDGE SUPERSTRUCTURE REPLACE	\$4,140,000	LAWRENCE	5 2024
		REHABILITATION - BRIDGES		Structure Information	T
				<u>Str Number AADT</u> 0510023 4,025	Truck Pct NHS 14 Y
				0510023 4,025	14 Y
US 50	OVER CR 1500 E (AIRPORT RD)	BRIDGE REPLACEMENT	\$5,290,000	LAWRENCE	2 2025-2029
		RECONSTRUCTION - BRIDGES		Structure Information	
				Str Number AADT	Truck Pct NHS
				0510016 4,025	14 Y
-				0510017 4,025	14 Y

Route / Street	Location	Improvements	Est. Cost	County	MYP Years
		TAMP Category			Past Current
US 50	RED SKELTON WABASH RIVER BRIDGES AT VINCENNES, INDIANA	BRIDGE PAINTING	\$1,562,000	LAWRENCE	13 <b>2024</b>
	INDIANA LEAD AGENCY; ILLINOIS' SHARE OF THE COST.				
		PRESERVATION - BRIDGES			
US 50	RED SKELTON WABASH RIVER BRIDGES AT VINCENNES, INDIANA (DEBRIS REMOVAL)  INDIANA LEAD AGENCY; ILLINOIS' SHARE OF THE COST.	MISCELLANEOUS	\$150,000	LAWRENCE	1 2025-2029
		PRESERVATION - BRIDGES			
	l	THESERWINGIN BRIDGES			
US 50 BUS STATE ST	US 50 TO ILL 250 / US 50 BUS IN LAWRENCEVILLE Miles = 0.77	SMART OVERLAY	\$310,000	LAWRENCE	1 2025-2029
		PRESERVATION - PAVEMENTS			
	'		1		
US 50 BUS ILL 250	0.2 MI W OF JAMES ST IN LAWRENCEVILLE TO 0.1 MI W OF 990N E OF LAWRENCEVILLE Miles = 2.83	STANDARD OVERLAY ADA IMPROVEMENTS TRAF SIGNAL MODERNIZATION PEDESTRIAN SIGNALS	\$5,180,000	LAWRENCE	5 2025-2029
Roadway Information		REHABILITATION - PAVEMENTS			
	Pct NHS .4 N				
	.9 N				
US 51	AT NORTH FORK CREEK 0.5 MI S OF DEWITT CO LINE	BRIDGE DECK OVERLAY BRIDGE JOINT REPLACE/REPAIR	\$1,000,000	MACON	1 2025-2029
		PRESERVATION - BRIDGES			

Route / Street	Location	Improvements	Est. Cost	County	MYP Years
		TAMP Category			Past Current
US 51	AT STEVENS CREEK 0.2 MI N OF EMERY RD	BRIDGE DECK OVERLAY BRIDGE JOINT REPLACE/REPAIR BRIDGE APPROACH ROADWAY	\$1,320,000	MACON	2 <b>2024</b>
		PRESERVATION - BRIDGES			
US 51	CHRISTIAN CO LINE TO FAYETTE CO LINE Miles = 9.32	DESIGNED OVERLAY	\$6,550,000	SHELBY	3 2025-2029
	ick Pct NHS 17.0 Y	REHABILITATION - PAVEMENTS			
US 51 US 40 ILL 185	IMCO DR (1700N) IN VANDALIA TO KASKASKIA RIVER BRIDGE Miles = 1.90	DESIGNED OVERLAY ADA IMPROVEMENTS TRAF SIGNAL MODERNIZATION PEDESTRIAN SIGNALS	\$3,830,000	FAYETTE	4 2025-2029
	lck Pct NHS 10.6 Y	REHABILITATION - PAVEMENTS			
ILL 1	EDGAR CO LINE TO 0.1 MI S OF GRAND TURN RD Miles = 10.32	DESIGNED OVERLAY ADA IMPROVEMENTS TRAF SIGNAL MODERNIZATION PEDESTRIAN SIGNALS	\$10,160,000	CLARK	4 2025-2029
Roadway Information	lek Det MUS	REHABILITATION - PAVEMENTS	]		
	ick Pct NHS 15.2 Y				

Route / Street	Location	Improvements	Est. Cost	County	MYP Years
		TAMP Category			Past Current
ILL 1	AT STREAM 0.2 MI S OF CR 350N AT FLAT ROCK	CULVERT REPLACEMENT	\$210,000	CRAWFORD	2 2025-2029
		MISCELLANEOUS IMPROVEMENTS			
ILL 1	AT STREAM 0.1 MI N OF CR 100N	CULVERT REPLACEMENT	\$210,000	CRAWFORD	2 2025-2029
		MISCELLANEOUS IMPROVEMENTS			
ILL 1	ILL 33 TO LAWRENCE CO LINE Miles = 10.76	DESIGNED OVERLAY	\$7,980,000	CRAWFORD	2 2025-2029
	ck Pct NHS 15.7 Y	REHABILITATION - PAVEMENTS			
ILL 1	AT STREAM 0.3 MI N OF BIRDS RD	BRIDGE REPLACEMENT	\$2,200,000	LAWRENCE	6 2024
		RECONSTRUCTION - BRIDGES		Structure Information           Str Number         AADT           0510001         3,750	Truck Pct NHS 16 Y
ILL 1	AT RACCOON CREEK S OF LAWRENCE CO LINE	BRIDGE DECK OVERLAY BRIDGE JOINT REPLACE/REPAIR BRIDGE DECK REPAIRS	\$520,000	WABASH	2 <b>2024</b>
		PRESERVATION - BRIDGES			

Route / Street	Location	Improvements	Est. Cost	County	MYP Years
		TAMP Category			Past Current
	LAWRENCE CO LINE TO 9TH ST IN MT CARMEL Miles = 11.66	DESIGNED OVERLAY ADA IMPROVEMENTS	\$8,600,000	WABASH	2 2025-2029
Roadway Information Miles AADT Truck F	Pct NHS	REHABILITATION - PAVEMENTS			
11.66 2,762 13.5					
	JEFFERSON CO LINE TO 0.1 MI W OF 870E N OF SIMS Miles = 10.09	DESIGNED OVERLAY ADA IMPROVEMENTS	\$8,700,000	WAYNE	5 2025-2029
Roadway Information		REHABILITATION - PAVEMENTS			
Miles AADT Truck F 10.09 3,260 9.6	Pot NHS 3 Y				
ILL 15	AT STREAM 0.2 MI E OF CR 715E W OF SIMS	CULVERT REPLACEMENT	\$330,000	WAYNE	2 2025-2029
		MISCELLANEOUS IMPROVEMENTS			
ILL 15	AT STREAM 0.5 MI E OF CR 1225E	BRIDGE REPLACEMENT	\$1,340,000	WAYNE	5 2025-2029
		RECONSTRUCTION - BRIDGES		Structure Information Str Number AADT 0962000 3,150	Truck Pct NHS
ILL 15	AT POND CREEK 0.4 MI W OF 2095E E OF FAIRFIELD	BRIDGE SUPERSTRUCTURE REPLACE	\$2,410,000	WAYNE	6 2024
		REHABILITATION - BRIDGES		Structure Information Str Number AADT	Truck Pct NHS
				0960064 3,850	9 Y

Route / Street	Location	Improvements	Est. Cost	County	MYP Years
		TAMP Category			Past Current
ILL 15	AT LITTLE WABASH RIVER 0.3 MI E OF CR 2500E	BRIDGE DECK OVERLAY BRIDGE JOINT REPLACE/REPAIR BRIDGE DECK REPAIRS	\$2,600,000	WAYNE	5 2025-2029
		PRESERVATION - BRIDGES			
ILL 15	AT STREAM 1 MI W OF CH 3	BRIDGE DECK OVERLAY BRIDGE JOINT REPLACE/REPAIR	\$420,000	WAYNE	2 2024
		PRESERVATION - BRIDGES			
ILL 15	AT STREAM 0.1 MI E OF CR 400 N OF BELMONT	BRIDGE REPLACEMENT	\$1,060,000	WABASH	5 2025-2029
		RECONSTRUCTION - BRIDGES		Structure Information           Str Number         AADT           0930010         3,000	Truck Pct NHS 6 Y
ILL 15	EDWARDS CO LINE TO 0.2 MI E OF EMPIRE ST IN MT CARMEL Miles = 10.53	DESIGNED OVERLAY	\$8,120,000	WABASH	2 2025-2029
	ck Pct NHS 7.4 Y	REHABILITATION - PAVEMENTS			

Route / Stree	et Location	Improvements	Est. Cost	County	MYF	Years
		TAMP Category			Past	Current
ILL 15 ILL 1	0.2 MI E OF EMPIRE ST TO CHERRY ST IN MT CARMEL Miles = 1.58	STANDARD OVERLAY DESIGNED OVERLAY ADA IMPROVEMENTS TRAF SIGNAL MODERNIZATION PEDESTRIAN SIGNALS	\$4,360,000	WABASH	6	2024
Roadway Inform		REHABILITATION - PAVEMENTS				
Miles AADT 1.21 7,320	Truck Pct NHS 6.3 Y		•			
0.37 7,168	5.9 Y					
ILL 16	AT STREAM 0.5 MI E OF CHRISTIAN CO LINE	CULVERT REPLACEMENT	\$210,000	SHELBY	3	2025-2029
		MISCELLANEOUS IMPROVEMENTS				
ILL 16	AT STREAM 0.8 MI W OF ROBINSON CREEK	CULVERT REPLACEMENT	\$360,000	SHELBY	2	2025-2029
	[	RECONSTRUCTION - BRIDGES		Structure Information Str Number AADT	Truck P	ct NHS
				0872003 4,800	15	Y
ILL 16 ILL 128	0.2 MI E OF SYLVESTER DR TO E WASHINGTON ST IN SHELBYVILLE Miles = 2.69	DESIGNED OVERLAY ADA IMPROVEMENTS TRAF SIGNAL MODERNIZATION PEDESTRIAN SIGNALS	\$5,220,000	SHELBY	4	2025-2029
Roadway Inform	ation Truck Pct NHS	REHABILITATION - PAVEMENTS				
2.69 9,644	8.2 Y					

ILL 16	CO LINE	STANDARD OVERLAY ADA IMPROVEMENTS  REHABILITATION - PAVEMENTS	\$3,620,000	SHELBY		Current 2025-2029
ILL 32   Miles = 5.69	CO LINE	ADA IMPROVEMENTS	\$3,620,000	SHELBY	1 :	2025-2029
Miles         AADT         Truck Pct         NHS           5.69         3,772         11.0         Y   ILL 16 MOULTRIE CO LINE TO		REHABILITATION - PAVEMENTS				
ILL 16 MOULTRIE CO LINE TO						
Ivilles – 3.00	DE OF 36TH ST IN MATTOON	SMART OVERLAY	\$2,000,000	COLES	1	2024
		PRESERVATION - PAVEMENTS				
ILL 16 E OF 36TH ST TO US 4 Miles = 1.42	15 IN MATTOON	DESIGNED OVERLAY ADA IMPROVEMENTS TRAF SIGNAL MODERNIZATION PEDESTRIAN SIGNALS	\$3,080,000	COLES	2	2025-2029
Roadway Information		REHABILITATION - PAVEMENTS				
Miles AADT Truck Pct NHS 1.42 6,459 4.7 Y						
ILL 16 0.4 MI E OF MADISON MI E OF INDIANA ST IN Miles = 6.17	ST E OF CHARLESTON TO 0.1 NASHMORE	DESIGNED OVERLAY ADA IMPROVEMENTS	\$4,530,000	COLES	3	2025-2029
Roadway Information		REHABILITATION - PAVEMENTS				
Miles AADT Truck Pct NHS 6.17 4,739 12.6 N						
ILL 32 W OF ALLEN AVE TO II Miles = 1.01	LL 133 IN LOVINGTON	STANDARD OVERLAY ADA IMPROVEMENTS	\$1,110,000	MOULTRIE	1 :	2025-2029
Roadway Information  Miles AADT Truck Pct NHS  1.01 2,757 15.3 N		REHABILITATION - PAVEMENTS				

Route / Street	Location	Improvements	Est. Cost	County	M	P Years
		TAMP Category			Pas	t Current
	ILL 121 TO 1200N IN SULLIVAN Miles = 1.52	STANDARD OVERLAY ADA IMPROVEMENTS	\$2,050,000	MOULTRIE	5	2025-2029
Roadway Information Miles AADT Truck F 1.52 7,993 9.7	Pct NHS N	REHABILITATION - PAVEMENTS				
	1200N IN SULLIVAN TO 0.5 MI S OF LAKE SHELBYVILLE Miles = 3.57	STANDARD OVERLAY	\$1,930,000	MOULTRIE	1	2025-2029
Roadway Information Miles AADT Truck F 3.57 5,078 11.5	Pot NHS 5 N	REHABILITATION - PAVEMENTS				
ILL 32	HYDRO GEAR DR IN SULLIVAN TO ILL 16 IN WINDSOR	NEW SHOULDERS SAFETY IMPROVEMENTS	\$1,870,000	MOULTRIE SHELBY	1	2025-2029
		SAFETY				
	SHELBY CO LINE TO ILL 33 Miles = 3.68	DESIGNED OVERLAY INTERSECTION RECONSTN	\$4,090,000	EFFINGHAM	5	2025-2029
Roadway Information Miles AADT Truck F 3.68 4,439 13.0	Pct NHS D N	REHABILITATION - PAVEMENTS				

Route / Street	Location	Improvements	Est. Cost	County	MYP Years
		TAMP Category		•	Past Current
ILL 32	AT STREAMS 0.5, 2.1, 3 & 3.4 MI S OF SHELBY CO LINE	BRIDGE REPLACEMENT CULVERT REPAIR	\$650,000	EFFINGHAM	6 2025-2029
		CULVERT REPLACEMENT			
		RECONSTRUCTION - BRIDGES		Structure Information Str Number AADT	Truck Pct NHS
				0250048 4,300	11 N
ILL 33	AT STREAM 0.3 MI E OF JENNINGS ST E OF BEECHER CITY	CULVERT REPLACEMENT	\$280,000	EFFINGHAM	2 2025-2029
		RECONSTRUCTION - BRIDGES		Structure Information	
				Str Number         AADT           0252020         2,950	Truck Pct NHS 11 N
ILL 33	AT STREAM AT 225TH ST E OF BEECHER CITY	CULVERT REPLACEMENT	\$740,000	EFFINGHAM	5 2025-2029
		RECONSTRUCTION - BRIDGES		Structure Information	
				Str Number         AADT           0252012         2,950	Truck Pct NHS 11 N
ILL 33	AT STREAM 0.4 MI W OF 400TH ST E OF BEECHER CITY	CULVERT REPLACEMENT	\$210,000	EFFINGHAM	2 2025-2029
		MISCELLANEOUS IMPROVEMENTS			

### District 7

Rout	te / Street	Location	Improvements	Est. Cost	County	MYP Years
			TAMP Category		•	Past Current
ILL 33		AT MORRIS CREEK 0.3 MI W OF 500TH ST	BRIDGE DECK OVERLAY	\$310,000	EFFINGHAM	1 2025-2029
			PRESERVATION - BRIDGES	]		
ILL 33		ILL 128 TO 0.2 MI W OF ILL 32 Miles = 10.26	DESIGNED OVERLAY ADA IMPROVEMENTS	\$6,850,000	EFFINGHAM	4 2025-2029
	y Information		REHABILITATION - PAVEMENTS	]		
Miles 10.26	3,202 Truck P	ct NHS N		4		
ILL 33 ILL 32		0.2 MI W OF ILL 32 TO W OF FORD AVE IN EFFINGHAM Miles = 3.27	STANDARD OVERLAY	\$5,770,000	EFFINGHAM	3 <b>2024</b>
Roadwa	y Information		REHABILITATION - PAVEMENTS	]		
<u>Miles</u> 3.27	AADT Truck P 10,566 7.7	ct NHS N				
ILL 33 ILL 32		W OF FORD AVE TO 0.1 MI W OF EVERGREEN AVE IN EFFINGHAM Miles = 0.45	DESIGNED OVERLAY ADA IMPROVEMENTS	\$990,000	EFFINGHAM	4 2025-2029
	y Information		REHABILITATION - PAVEMENTS			
Miles 0.30	AADT Truck P 12,167 7.2					
0.15	23,480 5.1	Υ				
ILL 33		CSX RR TO SALT CREEK IN EFFINGHAM Miles = 0.87	STANDARD OVERLAY ADA IMPROVEMENTS	\$850,000	EFFINGHAM	1 2025-2029
Roadwa	y Information		REHABILITATION - PAVEMENTS	]		
Miles 0.87	AADT Truck P 6,655 14.8	ct NHS N		4		

Route	e / Street	Location	Improvements	Est. Cost	County		P Years
			TAMP Category			Past	Current
ILL 33		W OF PINE ST IN DIETERICH TO JASPER CO LINE Miles = 1.29	DESIGNED OVERLAY ADA IMPROVEMENTS TRAF SIGNAL MODERNIZATION PEDESTRIAN SIGNALS	\$1,370,000	EFFINGHAM	2	2025-2029
	y Information	D.A. All IO	REHABILITATION - PAVEMENTS				
Miles 1.29	AADT         Truck           5,906         14.						
ILL 33		EFFINGHAM CO LINE TO W OF WEST END AVE IN NEWTON Miles = 11.31	SMART OVERLAY	\$4,690,000	JASPER	1	2025-2029
			PRESERVATION - PAVEMENTS				
ILL 33 ILL 130		ILL 33: W OF WEST END AVE TO N VAN BUREN ST IN NEWTON & ILL 130: EMBARRAS RIVER N OF NEWTON TO EDWARDS ST IN NEWTON Miles = 2.53	DESIGNED OVERLAY ADA IMPROVEMENTS TRAF SIGNAL MODERNIZATION PEDESTRIAN SIGNALS	\$4,490,000	JASPER	4	2025-2029
	y Information		REHABILITATION - PAVEMENTS				
Miles 0.69 1.84	AADT         Truck           8,343         14.           6,381         14.						
ILL 33		0.2 MI E OF ROOSEVELT ST IN OBLONG TO 0.2 MI E OF N GLENDALE RD IN ROBINSON Miles = 7.19	SMART OVERLAY	\$2,890,000	CRAWFORD	2	2024
			PRESERVATION - PAVEMENTS				

Route / Street	Location	Improvements	Est. Cost	County	MYF	Years
		TAMP Category			Past	Current
	0.2 MI E OF N GLENDALE RD TO PARK FOREST DR IN ROBINSON Miles = 0.80	STANDARD OVERLAY	\$960,000	CRAWFORD	5	2024
Roadway Information Miles AADT Truck F 0.80 9,366 6.0	Pct NHS D N	REHABILITATION - PAVEMENTS				
	W OF JACKSON ST IN ROBINSON TO 1 MI W OF ILL 1 Miles = 1.61	DESIGNED OVERLAY ADA IMPROVEMENTS TRAF SIGNAL MODERNIZATION PEDESTRIAN SIGNALS	\$2,460,000	CRAWFORD	2	2025-2029
Roadway InformationMilesAADTTruck F1.617,9566.0		REHABILITATION - PAVEMENTS				
	1 MI W OF ILL 1 TO INDIANA RR IN PALESTINE Miles = 4.47	DESIGNED OVERLAY	\$2,960,000	CRAWFORD	2 :	2025-2029
Roadway Information Miles AADT Truck F 4.47 3,761 10.2		REHABILITATION - PAVEMENTS				
	INDIANA RR IN PALESTINE TO LAWRENCE CO LINE Miles = 12.50	DESIGNED OVERLAY ADA IMPROVEMENTS	\$8,440,000	CRAWFORD	4 :	2025-2029
Roadway Information Miles AADT Truck F 12.50 966 10.2		REHABILITATION - PAVEMENTS				

Route / Stre	et Location	Improvements	Est. Cost	County	MYP Years
	·	TAMP Category		•	Past Current
ILL 37	AT LITTLE WABASH RIVER 0.5 MI S OF I-57	BRIDGE DECK OVERLAY BRIDGE JOINT REPLACE/REPAIR DRAINS (REPLACE/REPAIR) BRIDGE DECK REPAIRS	\$780,000	EFFINGHAM	2 2024
		PRESERVATION - BRIDGES			
ILL 37	AT STREAM 0.1 MI NE OF IOWA ST NE OF EDGEWOOD	CULVERT REPLACEMENT	\$420,000	EFFINGHAM	5 2024
		MISCELLANEOUS IMPROVEMENTS			
ILL 37	ILL 37: US 45 TO CLAY CO LINE & 750TH ST: 0.2 MI N OF I-57 TO ILL 37 IN EDGEWOOD Miles = 12.31	DESIGNED OVERLAY ADA IMPROVEMENTS	\$8,130,000	EFFINGHAM	1 2025-2029
Roadway Inform		REHABILITATION - PAVEMENTS			
Miles AADT 11.39 1,731	Truck Pct NHS 7.8 N				
0.92 879	6.1 N				
ILL 37	AT DISMAL CREEK 0.5 MI S OF CLAY CO LINE	BRIDGE DECK OVERLAY BRIDGE DECK REPAIRS	\$500,000	FAYETTE	1 2025-2029
		PRESERVATION - BRIDGES			

TAMP Category   TAMP Categor	Past   Current
Readway Information	1 2025-2029
ILL 48	
ILL 48	
Roadway Information   Miles = 1.90   ADA IMPROVEMENTS	
Miles	4 2025-2029
ILL 48  AT KING ST & AT RAVINA PARK RD IN DECATUR  TRAF SIGNAL MODERNIZATION TRAF SIGNAL REPLACEMENT SAFETY IMPROVEMENTS  MISCELLANEOUS IMPROVEMENTS  MISCELLANEOUS IMPROVEMENTS  TRAF SIGNAL MODERNIZATION TRAF SIGNAL MODERNIZATION ADA IMPROVEMENTS  TRAF SIGNAL MODERNIZATION PEDESTRIAN SIGNAL MODERNIZATION PEDESTRIAN SIGNALS  Roadway Information Miles AADT Truck Pct NHS 1.91 10,226 3.8 Y	
ILL 48  S OF MARIETTA ST TO SOUTHSIDE DR IN DECATUR Miles = 1.91  Roadway Information Miles AADT Truck Pct NHS 1.91 10,226 3.8 Y  TRAF SIGNAL REPLACEMENT SAFETY IMPROVEMENTS  MISCELLANEOUS IMPROVEMENTS STANDARD OVERLAY ADA IMPROVEMENTS TRAF SIGNAL MODERNIZATION PEDESTRIAN SIGNALS  REHABILITATION - PAVEMENTS	
ILL 48 S OF MARIETTA ST TO SOUTHSIDE DR IN DECATUR Miles = 1.91 STANDARD OVERLAY ADA IMPROVEMENTS TRAF SIGNAL MODERNIZATION PEDESTRIAN SIGNALS  Roadway Information Miles	2 2025-2029
Miles = 1.91  ADA IMPROVEMENTS TRAF SIGNAL MODERNIZATION PEDESTRIAN SIGNALS  Roadway Information Miles AADT Truck Pct NHS 1.91 10,226 3.8 Y  ADA IMPROVEMENTS TRAF SIGNAL MODERNIZATION PEDESTRIAN SIGNALS REHABILITATION - PAVEMENTS	
Miles AADT Truck Pct NHS 1.91 10,226 3.8 Y	1 2025-2029
1.91 10,226 3.8 Y	
ILL 48       ILL 105: OLD US 51 BUS IN DECATUR TO ILL 48 & ILL       DESIGNED OVERLAY       \$4,890,000       MACON         ILL 105       48: ILL 105 TO 0.5 MI NE OF US 51       ADA IMPROVEMENTS         Miles = 3.19       TRAF SIGNAL MODERNIZATION         PEDESTRIAN SIGNALS	4 2025-2029
Roadway Information REHABILITATION - PAVEMENTS	
Miles AADT Truck Pct NHS 2.87 7,145 6.3 Y	

Route / Street	Location	Improvements	Est. Cost	County	MYP Years
11.1 40	AT STREAM AT ELWIN DD	TAMP Category	\$220,000	MACON	Past Current
ILL 48	AT STREAM AT ELWIN RD	CULVERT REPLACEMENT	\$220,000	MACON	2 2025-2029
		MISCELLANEOUS IMPROVEMENTS			
ILL 48	0.5 MI N OF US 51 TO S OF BOWMAN RD Miles = 1.07	DESIGNED OVERLAY	\$2,420,000	MACON	2 2024
Roadway Information           Miles         AADT           0.62         4,198           0.45         4,380	on Truck Pct NHS 10.6 Y 13.7 N	REHABILITATION - PAVEMENTS			
ILL 49	AT STREAM 0.4 MI E OF CUMBERLAND CO LINE	BRIDGE DECK OVERLAY	\$250,000	CLARK	1 2025-2029
		PRESERVATION - BRIDGES			
ILL 49	CLARK CO LINE TO JASPER CO LINE Miles = 2.80	DESIGNED OVERLAY CULVERT (NEW)	\$3,540,000	CUMBERLAND	4 2024
Roadway Information Miles AADT 2.80 656	on Truck Pct NHS 16.5 N	REHABILITATION - PAVEMENTS			

Route / Street	Location	Improvements	Est. Cost	County	MYP Years
		TAMP Category		•	Past Current
WILLIAM STREET RD COUNTRY CLUB RD	ILL 105: ILL 121 IN DECATUR TO 0.3 MI E OF BENDER DR; COUNTRY CLUB RD: ILL 105 TO WILLIAM ST RD; WILLIAM ST RD: COUNTRY CLUB RD TO BENDER DR; BENDER DR: WILLIAM ST RD TO ILL 105 Miles = 4.38	DESIGNED OVERLAY ADA IMPROVEMENTS	\$5,910,000	MACON	4 2025-2029
Roadway Information		REHABILITATION - PAVEMENTS			
Miles AADT Truck F 3.70 7,413 10.2	Pct NHS 2 N				
0.53 151 0.0					
0.11 525 0.0	) N				
0.04 250 0.0	) N				
ILL 105	AT LONG CREEK 0.5 MI E OF OAKLEY ROAD	BRIDGE REPLACEMENT	\$1,890,000	MACON	17 2025-2029
		RECONSTRUCTION - BRIDGES		Structure Information Str Number AADT	Truck Pct NHS
				0580044 2,500	22 N
	ILL 121 TO OLD US 51 BUS IN DECATUR Miles = 2.60	STANDARD OVERLAY ADA IMPROVEMENTS TRAF SIGNAL MODERNIZATION PEDESTRIAN SIGNALS	\$5,060,000	MACON	1 2025-2029
Roadway Information		REHABILITATION - PAVEMENTS			
	Pot NHS D Y				
ILL 121	AT CREEK 0.5 MI W OF HEMAN	BRIDGE REPLACEMENT	\$1,090,000	MACON	5 2025-2029
		RECONSTRUCTION - BRIDGES		Structure Information           Str Number         AADT           0580040         3,800	Truck Pct NHS 23 Y

Route / Street	Location	Improvements	Est. Cost	County	M,	YP Years
		TAMP Category			Pa	st Current
ILL 121	AT SOUTH FORK CREEK 0.7 MI E OF LOGAN CO LINE	BRIDGE DECK OVERLAY	\$320,000	MACON	2	2024
		PRESERVATION - BRIDGES				
ILL 121	AT WYCKLES RD NW OF DECATUR	INTERSECTION RECONSTN TURNING LANES SAFETY	\$3,500,000	MACON	1	2025-2029
ILL 121 ILL 48	AT PERSHING RD & 22ND ST INT IN DECATUR Miles = 0.84	DESIGNED OVERLAY	\$1,280,000	MACON	2	2025-2029
Roadway Information		REHABILITATION - PAVEMENTS				
Miles         AADT         Truc           0.50         10,393           0.08         4,650	9.3 Y 4.3 N 2.3 Y		1			
ILL 121	0.2 MI E OF BURGENER DR IN MT ZION TO 0.4 MI W OF ILL 128 Miles = 3.98	STANDARD OVERLAY	\$4,530,000	MACON	2	2024
	k Pct NHS 8.1 Y	REHABILITATION - PAVEMENTS				

Route	e / Street	Location	Improvements	Est. Cost	County	MYP Years
			TAMP Category		•	Past Current
ILL 121		AT WEST OKAW RIVER 0.6 MI E OF 475E SE OF BETHANY	BRIDGE REPLACEMENT	\$7,220,000	MOULTRIE	5 2025-2029
			RECONSTRUCTION - BRIDGES		Structure Information Str Number AADT 0700002 5,150	Truck Pct NHS 13 Y
ILL 121 ILL 32		0.2 MI W OF ILL 32 W OF SULLIVAN TO E OF EASTLAWN DR IN SULLIVAN Miles = 2.61	DESIGNED OVERLAY ADA IMPROVEMENTS TRAF SIGNAL MODERNIZATION PEDESTRIAN SIGNALS	\$3,380,000	MOULTRIE	5 2025-2029
Roadway	y Information		REHABILITATION - PAVEMENTS			
Miles 2.61	7,320 Truck P	P <u>ct NHS</u> 7 Y		-		
ILL 121		AT STREAM 0.1 MI N OF ILLINI AVE IN ALLENVILLE	CULVERT REPLACEMENT	\$290,000	MOULTRIE	2 2025-2029
			MISCELLANEOUS IMPROVEMENTS			
ILL 121		AT MILLER CREEK 0.4 MI S OF CR 1200N	BRIDGE REPLACEMENT	\$860,000	CUMBERLAND	5 2025-2029
			MISCELLANEOUS IMPROVEMENTS			
ILL 121		US 45 TO MONTROSE BLKTP Miles = 5.89	SMART OVERLAY	\$2,640,000	CUMBERLAND	1 2024
			PRESERVATION - PAVEMENTS			

Route / Street	Location	Improvements	Est. Cost	County	MYP Years
		TAMP Category			Past Current
ILL 121	AT OTTER CREEK W OF 800E	CULVERT REPLACEMENT	\$420,000	CUMBERLAND	2 2025-2029
	BRIDGE BUNDLING PROJECT				
		RECONSTRUCTION - BRIDGES		Structure Information	
				<u>Str Number AADT</u> 0182004 1,700	Truck Pct NHS 13 N
				0102004 1,700	
ILL 121	MONTROSE BLKTP TO W SIDE OF COURTHOUSE SQUARE IN TOLEDO Miles = 7.19	DESIGNED OVERLAY	\$4,930,000	CUMBERLAND	1 2025-2029
Roadway Information		REHABILITATION - PAVEMENTS			
Miles AADT Truck F 7.19 1,806 11.	Pct NHS 1 N				
ILL 121	AT EMBARRAS RIVER 0.1 MI S OF I-70	BRIDGE DECK OVERLAY BRIDGE JOINT REPLACE/REPAIR BRIDGE DECK REPAIRS	\$750,000	CUMBERLAND	1 2025-2029
		PRESERVATION - BRIDGES			
ILL 121	W SIDE OF COURTHOUSE SQUARE IN TOLEDO TO	DESIGNED OVERLAY	\$4,370,000	CUMBERLAND	2 2025-2029
	0.1 MI W OF JEFFERSON ST IN GREENUP Miles = 5.13	ADA IMPROVEMENTS			
Roadway Information		REHABILITATION - PAVEMENTS			
Miles AADT Truck F 5.01 3,186 6.9					
0.12 1,575 7.0					
ILL 121	S OF W PLEASANT ST TO ILL 130 IN GREENUP Miles = 0.94	DESIGNED OVERLAY ADA IMPROVEMENTS	\$1,200,000	CUMBERLAND	5 2025-2029
Roadway Information		REHABILITATION - PAVEMENTS			
	<u>Pct NHS</u> 4 N				

Rout	e / Street	Location	Improvements	Est. Cost	County	M	P Years
			TAMP Category			Pas	st Current
ILL 128		AT ABANDONED RR 0.5 MI S OF ILL 16	BRIDGE REMOVAL/DEMOLITION	\$900,000	SHELBY	2	2025-2029
			MISCELLANEOUS IMPROVEMENTS				
ILL 128		AT STREAM 0.4 MI N OF CR 400N N OF COWDEN	BRIDGE REPLACEMENT	\$870,000	SHELBY	9	2025-2029
			RECONSTRUCTION - BRIDGES		Structure Information           Str Number         AADT           0870015         2,650	Truck 14	Pct NHS N
ILL 128		ILL 16 TO FAYETTE CO LINE Miles = 13.89	DESIGNED OVERLAY ADA IMPROVEMENTS	\$10,740,000	SHELBY	4	2025-2029
Roadway	y Information		REHABILITATION - PAVEMENTS				
Miles 13.89	AADT Truck F 2,706 15.0	Pot NHS D N					
ILL 128 ILL 33		SHELBY CO LINE TO ILL 33 Miles = 2.61	CAPE SEAL	\$400,000	FAYETTE EFFINGHAM	1	2024
			PRESERVATION - PAVEMENTS				
ILL 130		AT STREAM 0.2 MI S OF CR 1700N	CULVERT REPLACEMENT	\$230,000	COLES	2	2025-2029
			MISCELLANEOUS IMPROVEMENTS				

Route / Stree	t Location	Improvements	Est. Cost	County	MYP Years
		TAMP Category			Past Current
ILL 130	AT STREAM 0.9 MI N OF CUMBERLAND CO LINE	CULVERT REPLACEMENT	\$210,000	COLES	2 2025-2029
		MISCELLANEOUS IMPROVEMENTS			
ILL 130	AT HURRICANE CREEK S OF CR 925N	BRIDGE JOINT REPLACE/REPAIR BRIDGE DECK OVERLAY	\$590,000	CUMBERLAND	2 <b>2024</b>
		PRESERVATION - BRIDGES			
ILL 130	COLES CO LINE TO S OF ELIZABETH ST IN GREENUP Miles = 8.77	DESIGNED OVERLAY	\$6,300,000	CUMBERLAND	2 2025-2029
Roadway Informa	tion	REHABILITATION - PAVEMENTS			
Miles AADT 8.77 2,735	Truck Pct NHS 19.2 N				
ILL 130 ILL 33	CUMBERLAND CO LINE TO EMBARRAS RIVER AT NEWTON NCL Miles = 12.23	DESIGNED OVERLAY	\$7,800,000	JASPER	2 2025-2029
Roadway Informa		REHABILITATION - PAVEMENTS			
Miles AADT 12.23 2,421	Truck Pct NHS 22.4 N				
ILL 130 ILL 33	AT STREAM 0.1 MI S OF ILL 33	BRIDGE DECK OVERLAY BRIDGE JOINT REPLACE/REPAIR	\$750,000	JASPER	1 2025-2029
		PRESERVATION - BRIDGES			

Route / Street	Location	Improvements	Est. Cost	County	MYP Years
		TAMP Category			Past Current
ILL 130 ILL 33	AT EMBARRAS RIVER AT NEWTON NCL	BRIDGE SUPERSTRUCTURE REPLACE	\$12,750,000	JASPER	5 2025-2029
		REHABILITATION - BRIDGES		Structure Information Str Number AADT 0400016 5,350	Truck Pct NHS 14 N
ILL 130	AT FOX RIVER 0.5 MI N OF STE MARIE RD	CULVERT REPLACEMENT	\$430,000	JASPER	2 2025-2029
	BRIDGE BUNDLING PROJECT				
		RECONSTRUCTION - BRIDGES		Structure Information Str Number AADT 0402001 4,450	Truck Pct NHS 22 N
ILL 130	JASPER CO LINE TO 0.1 MI N OF PARKER ST IN OLNEY Miles = 7.46	DESIGNED OVERLAY	\$5,660,000	RICHLAND	4 2025-2029
Roadway Information		REHABILITATION - PAVEMENTS			
	k Pct NHS 1.0 N		<u> </u>		
ILL 130	AT E FORK FOX RIVER 0.4 MI N OF CR 1275N N OF OLNEY	BRIDGE DECK OVERLAY BRIDGE JOINT REPLACE/REPAIR BRIDGE DECK REPAIRS	\$820,000	RICHLAND	5 2025-2029
		PRESERVATION - BRIDGES			

Route / Street	Location	Improvements	Est. Cost	County	MYP Years
		TAMP Category			Past Current
II I 250	0.1 MI N OF PARKER ST TO N OF CSXT RR OVERPASS IN OLNEY Miles = 1.06	DESIGNED OVERLAY ADA IMPROVEMENTS TRAF SIGNAL MODERNIZATION PEDESTRIAN SIGNALS	\$2,340,000	RICHLAND	4 2025-2029
Roadway Information		REHABILITATION - PAVEMENTS			
Miles AADT Truck F 1.06 9,523 12.2	Pot NHS 2 N				
ILL 130	AT STREAM 1 MI N OF EDWARDS CO LINE	CULVERT REPLACEMENT	\$210,000	RICHLAND	2 2025-2029
		MISCELLANEOUS IMPROVEMENTS			
ILL 130	AT STREAM 0.4 MI S OF RICHLAND CO LINE	CULVERT REPLACEMENT	\$290,000	EDWARDS	2 2025-2029
		RECONSTRUCTION - BRIDGES		Structure Information Str Number AADT	Truck Pct NHS
				0242000 3,450	22 N
ILL 130	AT STREAM AT CR 2000N	CULVERT REPLACEMENT	\$320,000	EDWARDS	4 2025-2029
		RECONSTRUCTION - BRIDGES		Structure Information	
				Str Number AADT	Truck Pct NHS
				0242001 3,450	22 N
ILL 130	AT STREAM 0.1 MI N OF CR 1500N	CULVERT (NEW)	\$210,000	EDWARDS	4 2025-2029
		INITIAL CONSTRUCTION - BRIDGES			

Route / Street	Location	Improvements	Est. Cost	County	MYP Years
	•	TAMP Category		•	Past Current
ILL 130	AT STREAM 0.6 MI S OF CR 1375N	CULVERT REPLACEMENT	\$210,000	EDWARDS	2 2025-2029
		MISCELLANEOUS IMPROVEMENTS			
ILL 130	AT STREAM 0.2 MI N OF CR 1100N	CULVERT REPLACEMENT	\$210,000	EDWARDS	2 2025-2029
		MISCELLANEOUS IMPROVEMENTS			
ILL 130 ILL 15	PINE ST TO NS RR IN ALBION Miles = 1.12	STANDARD OVERLAY ADA IMPROVEMENTS	\$1,330,000	EDWARDS	5 2025-2029
Roadway Information Miles AADT True	ck Pct NHS	REHABILITATION - PAVEMENTS			
0.21 5,100	17.4 N				
•	14.8 Y 21.1 N				
ILL 133	DOUGLAS CO LINE TO EDGAR CO LINE Miles = 5.33	DESIGNED OVERLAY ADA IMPROVEMENTS	\$3,610,000	COLES	5 2025-2029
	ck Pct NHS 21.1 N	REHABILITATION - PAVEMENTS			

Route / Street	Location	Improvements	Est. Cost	County	MYP Years
		TAMP Category	j		Past Current
ILL 140 OLD ILL 140	ILL 140: BOND CO LINE TO US 40 & OLD ILL 140: US 40 TO GALLATIN ST IN VANDALIA Miles = 9.80	DESIGNED OVERLAY ADA IMPROVEMENTS	\$6,120,000	FAYETTE	1 2025-2029
Roadway Information		REHABILITATION - PAVEMENTS	]		
	Pct NHS 3 N		-		
2.99 1,192 6					
0.22 1,750 5					
0.40 400 0	.0 N				
ILL 185	US 40 TO 1225N Miles = 7.85	DESIGNED OVERLAY	\$5,520,000	FAYETTE	1 2025-2029
Roadway Information	Γ	REHABILITATION - PAVEMENTS	1		
Miles AADT Truck	Pct NHS		1		
7.85 996 16	.5 N				
ILL 185	AT LONE GROVE BRANCH 0.5 MI N OF ST PETER	BRIDGE REPLACEMENT	\$900,000	FAYETTE	5 2025-2029
	Γ	RECONSTRUCTION - BRIDGES	1	Structure Information	
	L		1	Str Number         AADT           0260067         1,000	Truck Pct NHS 20 N
ILL 185	AT LONE GROVE BRANCH E OF CR 2300E	BRIDGE REPLACEMENT	\$840,000	FAYETTE	8 2025-2029
	[	RECONSTRUCTION - BRIDGES	]	Structure Information Str Number AADT	Truck Pct NHS
				0260068 1,300	16 N

Route / St	reet Location	Improvements	Est. Cost	County	MYP Years
		TAMP Category		•	Past Current
ILL 185	AT LONE GROVE BRANCH 0.2 MI E OF CR 2300E	BRIDGE REPLACEMENT	\$830,000	FAYETTE	2 2025-2029
		RECONSTRUCTION - BRIDGES		Structure Information Str Number AADT	Truck Pct NHS
				0260069 1,300	16 N
ILL 185	1225N TO I-57 Miles = 10.74	DESIGNED OVERLAY ADA IMPROVEMENTS	\$8,380,000	FAYETTE	4 2025-2029
Roadway Info	rmation	REHABILITATION - PAVEMENTS			
Miles AAD 10.74 1,16					
ILL 185	I-57 TO ILL 37 IN FARINA Miles = 0.78	DESIGNED OVERLAY ADA IMPROVEMENTS	\$610,000	FAYETTE	2 2025-2029
Roadway Info	rmation	REHABILITATION - PAVEMENTS			
Miles AAD 0.78 2,6					
ILL 242	AT STREAM 0.6 MI S OF ILL 15	CULVERT REPLACEMENT	\$320,000	WAYNE	4 2025-2029
		MISCELLANEOUS IMPROVEMENTS			
ILL 242	AT STREAM AT CR 500N	CULVERT REPLACEMENT	\$210,000	WAYNE	4 2025-2029
		MISCELLANEOUS IMPROVEMENTS			

Route / Street	Location	Improvements	Est. Cost	County	MYP Years
	•	TAMP Category		•	Past Current
ILL 242	ILL 15 TO SECTION LINE RD IN WAYNE CITY Miles = 0.27	DESIGNED OVERLAY ADA IMPROVEMENTS	\$430,000	WAYNE	1 2025-2029
Roadway Information	, Det. NUC	REHABILITATION - PAVEMENTS			
	<u>c Pot NHS</u> 1.3 N				
ILL 242	0.3 MI N OF I-64 TO HAMILTON CO LINE Miles = 1.31	DESIGNED OVERLAY	\$1,070,000	WAYNE	1 2025-2029
Roadway Information		REHABILITATION - PAVEMENTS			
	<u>c Pct NHS</u> 2.9 N				
ILL 250	AT STREAM 0.2 MI E OF DAYTON LN E OF NOBLE	CULVERT REPLACEMENT	\$210,000	RICHLAND	2 2025-2029
		MISCELLANEOUS IMPROVEMENTS			
ILL 250 NOBLE RD	ILL 250: US 50 TO ILL 130 IN OLNEY & NOBLE RD: ILL 250 TO US 50 Miles = 9.79	DESIGNED OVERLAY ADA IMPROVEMENTS	\$6,730,000	RICHLAND	1 2025-2029
Roadway Information		REHABILITATION - PAVEMENTS			
	<u>k Pct NHS</u> 6.0 N				
•	3.1 N				
0.74 2,667	6.8 N				
1.49 1,016	0.0 N				
ILL 250	US 50 W OF NOBLE TO NORTH AVE IN OLNEY	MILLED RUMBLE STRIP SAFETY IMPROVEMENTS	\$90,000	RICHLAND	2 <b>2024</b>
		SAFETY			

Route / Street	Location	Improvements	Est. Cost	County	MYP Years
•	•	TAMP Category			Past Current
1100N	AT STREAM 0.2 MI W OF BRIDGEPORT RD	BRIDGE REPLACEMENT	\$630,000	LAWRENCE	9 2025-2029
		RECONSTRUCTION - BRIDGES		Structure Information Str Number AADT 0510060 225	Truck Pct NHS 5 N
BROWNS LOOP	AT STREAM 0.1 MI W OF FRONT ST IN BROWNS	BRIDGE REPLACEMENT	\$1,670,000	EDWARDS	5 2025-2029
		RECONSTRUCTION - BRIDGES		Structure Information Str Number AADT 0240006 550	Truck Pct NHS 8 N
CADWELL RD	ILL 133 TO ILL 121 (VARIOUS STRUCTURES)	BRIDGE DECK OVERLAY BRIDGE JOINT REPLACE/REPAIR	\$2,000,000	MOULTRIE	1 2025-2029
		PRESERVATION - BRIDGES			
CH 4 BRUCE / FINDLAY RD	AT WHITLEY CREEK 1 MI & 1.5 MI E OF ILL 32	BRIDGE REPLACEMENT	\$6,740,000	MOULTRIE	7 2025-2029
		RECONSTRUCTION - BRIDGES		Structure Information           Str Number         AADT           0700030         1,950           0700031         1,950	Truck Pct NHS 10 N 10 N

Route / Street	Location	Improvements	Est. Cost	County	MYP Years
		TAMP Category			Past Current
CH 4 BRUCE / FINDLAY RD	ILL 32 TO 4.3 MI E Miles = 4.30	STANDARD OVERLAY	\$2,110,000	MOULTRIE	1 2025-2029
Roadway Information		REHABILITATION - PAVEMENTS			
	Pct NHS 0.2 N				
CH 31	AT LITTLE WABASH RIVER 0.8 MI S OF PARADISE RD	BRIDGE REPLACEMENT	\$1,630,000	COLES	5 2025-2029
		RECONSTRUCTION - BRIDGES		Structure Information Str Number AADT	Truck Pct NHS
				0150034 1,100	6 N
DEWITT AVE	AT STREAM 0.4 MI E OF LOGAN ST IN MATTOON	CULVERT REPLACEMENT	\$420,000	COLES	4 2025-2029
	BRIDGE BUNDLING PROJECT				
		MISCELLANEOUS IMPROVEMENTS			
DIETERICH BLKTP	AT STREAM 0.8 MI S OF US 40 S OF MONTROSE	CULVERT REPLACEMENT	\$420,000	EFFINGHAM	2 2025-2029
		RECONSTRUCTION - BRIDGES		Structure Information Str Number AADT	Truck Pct NHS
				0252019 2,900	18 N
DIETERICH BLKTP	N OF WILLOW AVE IN MONTROSE TO 1100TH AVE N OF DIETERICH	NEW SHOULDERS SAFETY IMPROVEMENTS	\$1,190,000	EFFINGHAM	2 <b>2024</b>
		SAFETY			

Route / Street	Location	Improvements	Est. Cost	County	MYP Years
		TAMP Category			Past Current
DIETERICH BLKTP	ILL 33 TO CHURCH ST IN DIETERICH Miles = 0.29	DESIGNED OVERLAY ADA IMPROVEMENTS	\$520,000	EFFINGHAM	5 2025-2029
Roadway Information Miles AADT Truck I	Pct NHS	REHABILITATION - PAVEMENTS			
0.29 3,172 12.					
DIETERICH BLKTP	AT LITTLE MUDDY OVERFLOW 0.5 MI N OF LAPIS DR (CR 800N)	BRIDGE REPLACEMENT	\$2,580,000	CLAY	5 2025-2029
		RECONSTRUCTION - BRIDGES		Structure Information	
			ı	Str Number         AADT           0130017         1,600	Truck Pct NHS 17 N
DIETERICH BLKTP	AT LITTLE MUDDY CREEK 0.3 MI N OF LAPIS DR (CR 800N)	BRIDGE REPLACEMENT	\$2,710,000	CLAY	2 2025-2029
		RECONSTRUCTION - BRIDGES		Structure Information	
			'	Str Number         AADT           0130018         1,600	Truck Pct NHS 17 N
DIETERICH BLKTP	AT LITTLE WABASH RIVER 0.7 MI S OF CR 800N N OF CLAY CITY	BRIDGE DECK OVERLAY BRIDGE JOINT REPLACE/REPAIR BRIDGE DECK REPAIRS	\$2,600,000	CLAY	5 2025-2029
		PRESERVATION - BRIDGES			

Route / Street	Location	Improvements	Est. Cost	County	MY	P Years
		TAMP Category			Past	Current
E LINCOLN HWY CR 80N	AT STREAM 0.2 MI W OF CR 1300E	CULVERT REPLACEMENT	\$420,000	COLES	2	2025-2029
	BRIDGE BUNDLING PROJECT					
		MISCELLANEOUS IMPROVEMENTS				
HUTSONVILLE RD	ILL 1 TO INDIANA STATE LINE Miles = 1.64	STANDARD OVERLAY ADA IMPROVEMENTS	\$920,000	CRAWFORD	1	2025-2029
Roadway Information		REHABILITATION - PAVEMENTS				
Miles AADT Tru 1.64 2,681	ick Pct NHS 9.8 N					
KINMUNDY RD	AT STREAM 0.5 MI E OF PHEASANT RD / CR 100E	CULVERT REPLACEMENT	\$250,000	CLAY	2	2025-2029
		RECONSTRUCTION - BRIDGES		Structure Information Str Number AADT	Truck F	Pct NHS
				0132002 500	18	N
LAKE PARADISE RD	ILL 16 TO CUMBERLAND CO LINE Miles = 8.10	DESIGNED OVERLAY	\$5,270,000	COLES	5	2024
<b>Roadway Information</b> Miles AADT Tru	ick Pct NHS	REHABILITATION - PAVEMENTS				
8.10 1,433	5.1 N					

Rou	te / Stree	t		Location	Improvements	Est. Cost	County	MY	P Years
					TAMP Category		•	Pas	t Current
LERNA S LERNA S JANESVI	PUR	 	LINE; LERN LERNA; JAI	1.5 MI S OF ILL 16 TO CUMBERLAND CO IA SPUR: LERNA RD TO W OF 5TH ST IN NESVILLE RD: LERNA RD TO E OF S N ST IN JANESVILLE 7	STANDARD OVERLAY ADA IMPROVEMENTS	\$5,340,000	COLES CUMBERLAND	6	2025-2029
Roadwa	ay Informa	ition			REHABILITATION - PAVEMENTS				
Miles	AADT	Truck P							
3.60	2,425	5.4							
0.98	1,900	4.7							
1.03 4.30	725	0.0 5.9							
4.30 0.44	1,621 137	0.0							
MADISO	N AVE	(	LL 130 IN 0 CHARLEST Miles = 1.74		STANDARD OVERLAY	\$1,370,000	COLES	1	2025-2029
Roadwa	ay Informa	ition			REHABILITATION - PAVEMENTS				
Miles	AADT	Truck P							
1.29 0.45	1,529 1,300	13.4 13.1	N						
MAIN ST		(	0.1 MI N OF GLASGOW Miles = 2.26		DESIGNED OVERLAY	\$1,520,000	MACON	5	2024
Roadwa Miles 2.26	ay Informa AADT 733	ntion Truck P 4.2			REHABILITATION - PAVEMENTS				

Route / Street	Location	Improvements	Est. Cost	County	MYP Years
		TAMP Category			Past Current
MONTROSE BLKTP	AT STREAM 0.3 MI N OF EFFINGHAM CO LINE	CULVERT (NEW)	\$720,000	CUMBERLAND	5 2025-2029
	BRIDGE BUNDLING PROJECT				
		INITIAL CONSTRUCTION - BRIDGES		Structure Information Str Number AADT 0182003 2,650	Truck Pct NHS 20 N
				0102000 2,000	
OAKLAND / ASHMORE RD	AT STREAM 1.4 MI N OF ILL 16	CULVERT REPLACEMENT	\$420,000	COLES	4 2025-2029
	BRIDGE BUNDLING PROJECT				
		MISCELLANEOUS IMPROVEMENTS			
OAKLAND/ASHMORE RD	ILL 133 TO ILL 16 Miles = 8.35	DESIGNED OVERLAY ADA IMPROVEMENTS	\$5,260,000	COLES	1 2025-2029
Roadway Information Miles AADT Truck	<u>c Pct NHS</u>	REHABILITATION - PAVEMENTS			
	0.7 N				
OLD ILL 130	ILL 130 TO WHITE CO LINE Miles = 2.55	DESIGNED OVERLAY	\$1,240,000	EDWARDS	1 2025-2029
Roadway Information Miles AADT Truck		REHABILITATION - PAVEMENTS			
2.55 513 3	3.9 N				

Route / Street	Location	Improvements	Est. Cost	County	MYP Years
		TAMP Category		•	Past Current
	AT STREAM 0.2 MI E OF CR N 475 ST E OF HAGARSTOWN	BRIDGE REPLACEMENT	\$700,000	FAYETTE	11 2025-2029
		RECONSTRUCTION - BRIDGES		Structure Information Str Number AADT 0260058 900	Truck Pct NHS
OLD ILL 316	AT STREAM 0.3 MI E OF CR 980E	CULVERT REPLACEMENT	\$420,000	COLES	2 2025-2029
	BRIDGE BUNDLING PROJECT				
		MISCELLANEOUS IMPROVEMENTS			
	D ST TO 5TH ST IN CHARLESTON Miles = 0.48	DESIGNED OVERLAY ADA IMPROVEMENTS	\$700,000	COLES	1 2025-2029
Roadway Information		REHABILITATION - PAVEMENTS			
Miles         AADT         Truck F           0.48         6,979         4.5	Pot NHS 5 N		1		
	US 50 BUS TO ILL 33 Miles = 5.64	DESIGNED OVERLAY	\$3,810,000	LAWRENCE	1 2025-2029
Roadway Information		REHABILITATION - PAVEMENTS			
Miles         AADT         Truck F           5.64         2,735         2.7	Pct NHS 7 N		1		
OLD US 51	AT LONG GROVE CREEK 0.5 MI N OF MOWEAQUA	BRIDGE REPLACEMENT	\$1,710,000	SHELBY	9 2025-2029
		RECONSTRUCTION - BRIDGES		Structure Information Str Number AADT	Truck Pct NHS
				0870001 1,350	5 N

Route / Street	Location	Improvements	Est. Cost	County	MYP Years
	•	TAMP Category		•	Past Current
OLD US 51	AT STREAM 0.5 MI N OF MOWEAQUA	CULVERT REPLACEMENT	\$210,000	SHELBY	2 2025-2029
		MISCELLANEOUS IMPROVEMENTS			
OLD US 51 BUS N MAIN ST FRANKLIN ST N WATER ST	ILL 121 TO US 36 IN DECATUR Miles = 4.27	DESIGNED OVERLAY ADA IMPROVEMENTS	\$15,420,000	MACON	9 2025-2029
Roadway Information           Miles         AADT         True           2.13         10,517           2.14         10,734	2.5 Y 3.0 Y	REHABILITATION - PAVEMENTS			
S 4TH ST RD LINCOLN LOG CABIN RD 100 N	S 4TH ST RD: UNIVERSITY DR IN CHARLESTON TO LINCOLN LOG CABIN RD; LINCOLN LOG CABIN RD: S 4TH ST RD TO 0.6 MI E & 100 N: TR 1200 E TO S 4TH ST RD Miles = 9.29	DESIGNED OVERLAY	\$7,590,000	COLES	5 <b>2024</b>
Roadway Information		REHABILITATION - PAVEMENTS			
Miles AADT Truc 0.56 2,350	<u>ck Pct NHS</u> 3.4 N				
6.07 1,377	3.2 N				
0.58 50	0.0 N				
2.01 673	10.4 N				
SAILOR SPRINGS RD	CR 1150 (SAILOR SPRINGS RD) TO CR 1850 (DIETERICH BLKTP) Miles = 1.73	DESIGNED OVERLAY	\$850,000	CLAY	1 2025-2029
Roadway Information Miles AADT True 1.73 82	ok Pct NHS 0.0 N	REHABILITATION - PAVEMENTS			

Route / Street	Location	Improvements	Est. Cost	County	MYP Years
		TAMP Category		-	Past Current
SPUR	ILL 1 TO W OF HAYES RD (1350E) IN ST FRANCISVILLE Miles = 2.04	SMART OVERLAY	\$730,000	LAWRENCE	1 2025-2029
		PRESERVATION - PAVEMENTS			
	ILL 130 TO MAIN ST IN STE MARIE Miles = 4.96	DESIGNED OVERLAY ADA IMPROVEMENTS	\$3,270,000	JASPER	2 2025-2029
Roadway Information		REHABILITATION - PAVEMENTS			
Miles AADT Truck F 4.96 917 11.6	Pot NHS 6 N				
	1150TH AVE (HIGHLAND AVE) TO ILL 33 IN ROBINSON Miles = 1.45	DESIGNED OVERLAY	\$920,000	CRAWFORD	1 2025-2029
Roadway Information		REHABILITATION - PAVEMENTS			
Miles         AADT         Truck F           1.45         3,866         8.7	Pot NHS 1 N				
US 50 FR	AT STREAM 0.2 MI E OF STE MARIE RD	CULVERT REPLACEMENT	\$210,000	RICHLAND	2 2025-2029
		MISCELLANEOUS IMPROVEMENTS			
	·				
US 50 FR	AT STREAMS 1.1 MI W & 0.8 MI E OF BRIDGEPORT RD	CULVERT REPLACEMENT	\$440,000	LAWRENCE	5 2025-2029
		MISCELLANEOUS IMPROVEMENTS			

Route / Street	Location	Improvements	Est. Cost	County	MYP Years
	•	TAMP Category			Past Current
US 50 FR	AT ALLISON DITCH 2 MI E OF AIRPORT INTCHG	BRIDGE SUPERSTRUCTURE REPLACE	\$1,090,000	LAWRENCE	5 2025-2029
		REHABILITATION - BRIDGES		Structure Information Str Number AADT 0510033 20	Truck Pct NHS 5 N
VARIOUS	ON-CALL ENGINEERING	P.E. (PHASE I) P.E. (PHASE II) PRELIMINARY ENGINEERING P.E. (CONSULTANT TSL) P.E. (CONSULTANT PLANS)	\$6,000,000	DISTRICT-WIDE	6 2024
		MISCELLANEOUS IMPROVEMENTS			
VARIOUS	ON-CALL ENGINEERING	P.E. (PHASE I) P.E. (PHASE II) PRELIMINARY ENGINEERING P.E. (CONSULTANT TSL) P.E. (CONSULTANT PLANS)	\$15,000,000	DISTRICT-WIDE	9 2025-2029
		MISCELLANEOUS IMPROVEMENTS			
VARIOUS	ON-CALL ENGINEERING	CONSTRUCTION ENGINEERING	\$3,000,000	DISTRICT-WIDE	5 <b>2024</b>
		MISCELLANEOUS IMPROVEMENTS			

Route / Street	Location	Improvements	Est. Cost	County	MYP Years
		TAMP Category			Past Current
VARIOUS	ON-CALL ENGINEERING	CONSTRUCTION ENGINEERING	\$10,000,000	DISTRICT-WIDE	5 2025-2029
		MISCELLANEOUS IMPROVEMENTS			
VARIOUS	ON-CALL ENGINEERING  BRIDGE BUNDLING PROJECT	P.E. (PHASE I) P.E. (PHASE II) PRELIMINARY ENGINEERING P.E. (CONSULTANT TSL) P.E. (CONSULTANT PLANS)	\$750,000	DISTRICT-WIDE	2 2024
		MISCELLANEOUS IMPROVEMENTS			
VARIOUS	ON-CALL ENGINEERING	CONSTRUCTION ENGINEERING	\$1,000,000	DISTRICT-WIDE	2 2025-2029
	BRIDGE BUNDLING PROJECT	MISCELLANEOUS IMPROVEMENTS			
VARIOUS	PAVEMENT PRESERVATION	MISCELLANEOUS PROJECTS MICROSURFACING 1 PASS	\$25,000,000	DISTRICT-WIDE	4 2025-2029
		PRESERVATION - PAVEMENTS			
VARIOUS	STRUCTURE PRESERVATION	MISCELLANEOUS	\$18,810,000	DISTRICT-WIDE	4 2025-2029
		PRESERVATION - BRIDGES			

Route / Street	Location	Improvements	Est. Cost	County		P Years
		TAMP Category			Pas	t Current
VARIOUS	HIGHWAY SAFETY IMPROVEMENT PROGRAM PROJECTS	SAFETY IMPROVEMENTS	\$298,000	DISTRICT-WIDE	6	2024
		SAFETY				
VARIOUS	HIGHWAY SAFETY IMPROVEMENT PROGRAM PROJECTS	SAFETY IMPROVEMENTS	\$9,596,000	DISTRICT-WIDE	5	2025-2029
		SAFETY				
VARIOUS	BRIDGE DECK SEALING	BRIDGE DECK SEALING	\$100,000	EDWARDS LAWRENCE WABASH	6	2024
		PRESERVATION - BRIDGES				
VARIOUS	BRIDGE DECK SEALING	BRIDGE DECK SEALING	\$250,000		1	2024
		PRESERVATION - BRIDGES				
		THESERVITION BRIDGES				
VARIOUS	BRIDGE DECK SEALING	BRIDGE DECK SEALING	\$1,750,000	MACON MOULTRIE SHELBY	5	2025-2029
		PRESERVATION - BRIDGES		DISTRICT-WIDE		
		FRESERVATION - BRIDGES				
VARIOUS	TREE MITIGATION	MISCELLANEOUS	\$50,000	DISTRICT-WIDE	1	2024
		MISCELLANEOUS IMPROVEMENTS				

Route / Street	Location	Improvements	Est. Cost	County	MYP	Years
		TAMP Category			Past	Current
VARIOUS	TREE MITIGATION	MISCELLANEOUS	\$250,000	DISTRICT-WIDE	1 2	025-2029
		MISCELLANEOUS IMPROVEMENTS				
VARIOUS	DISTRICT MISCELLANEOUS	MISCELLANEOUS PROJECTS	\$500,000	DISTRICT-WIDE	5	2024
		MISCELLANEOUS IMPROVEMENTS				
VARIOUS	DISTRICT MISCELLANEOUS	MISCELLANEOUS PROJECTS	\$2,500,000	DISTRICT-WIDE	4 2	2025-2029
		MISCELLANEOUS IMPROVEMENTS				
VARIOUS	MISCELLANEOUS UTILITY ADJUSTMENTS	UTILITY ADJUSTMENT	\$500,000	DISTRICT-WIDE	6	2024
		MISCELLANEOUS IMPROVEMENTS				
VARIOUS	MISCELLANEOUS UTILITY ADJUSTMENTS	UTILITY ADJUSTMENT	\$2,100,000	DISTRICT-WIDE	5 2	025-2029
		MISCELLANEOUS IMPROVEMENTS				
VARIOUS	MISCELLANEOUS RAILROAD FLAGGERS	RR FLAGGER	\$500,000	DISTRICT-WIDE	6	2024
		MISCELLANEOUS IMPROVEMENTS				

Route / Street	Location	Improvements	Est. Cost	County	MYP Years
		TAMP Category			Past Current
VARIOUS	MISCELLANEOUS RAILROAD FLAGGERS	RR FLAGGER	\$1,700,000	DISTRICT-WIDE	5 2025-2029
		MISCELLANEOUS IMPROVEMENTS			
VARIOUS	WETLAND BANK IN WAYNE CO	LAND ACQUISITION WETLAND CREDITS	\$1,500,000	WAYNE	2 2025-2029
		MISCELLANEOUS IMPROVEMENTS			
VARIOUS	MISCELLANEOUS LAND ACQUISITION	LAND ACQUISITION	\$800,000	DISTRICT-WIDE	6 2024
		MISCELLANEOUS IMPROVEMENTS			
VARIOUS	MISCELLANEOUS LAND ACQUISITION	LAND ACQUISITION	\$2,400,000	DISTRICT-WIDE	5 2025-2029
		MISCELLANEOUS IMPROVEMENTS			
WATER ST	MACON CO LINE TO ILL 121 IN DALTON CITY Miles = 1.29	DESIGNED OVERLAY ADA IMPROVEMENTS	\$760,000	MOULTRIE	1 2025-2029
Roadway Information Miles AADT Tr 1.29 344	n ruck Pct NHS 0.0 N	REHABILITATION - PAVEMENTS			

Rout	te / Street	t		Location	Improvement	s	Est. Cost	County	MYP Years
					TAMP Catego	ory			Past Current
WEST SA	ALEM RD		L 130 TO iles = 2.8	MAIN ST IN WEST SALEM	DESIGNED OV ADA IMPROVE		\$1,710,000	EDWARDS	1 2025-2029
Roadwa	ay Informa	tion			REHABILITATION - I	PAVEMENTS			
Miles	AADT	Truck Pc	NHS						
2.06	1,972	7.5	Ν						
0.79	1,326	0.0	Ν						

**DISTRICT 7** 

FY 2024-2027

**PROPOSED LOCAL PROJECTS** 

Route / Street	Location	Improvements	Est. Cost	County	MYP Years
	•	TAMP Category			Past Current
1050 E RD	AT DRAINAGE DITCH 2 MI SE OF BONE GAP	BRIDGE REPLACEMENT	\$135,000	EDWARDS	11 2025-2029
		RECONSTRUCTION - BRIDGES			
1100 E RD	AT MUD CREEK 1.6 MI W OF HENTON	BRIDGE REPLACEMENT	\$600,000	SHELBY	5 2025-2029
		RECONSTRUCTION - BRIDGES			
1100 E RD	AT BEAR CREEK 4 MI NW OF RINARD	BRIDGE REPLACEMENT	\$650,000	WAYNE	4 2025-2029
		RECONSTRUCTION - BRIDGES			
1100 E RD	AT BEAR CREEK 4 MI NW OF RINARD	CONSTRUCTION ENGINEERING	\$35,000	WAYNE	4 2025-2029
		RECONSTRUCTION - BRIDGES			
1200 E RD	3.5 MI N OF NCL OF TOLEDO TO NCL OF TOLEDO	P.E. (PHASE I) P.E. (PHASE II)	\$45,000	CUMBERLAND	3 2024
		RECONSTRUCTION - PAVEMENTS			
1200 E RD	3.5 MI N OF NCL OF TOLEDO TO NCL OF TOLEDO Miles = 3.50	RECONSTRUCTION	\$1,300,000	CUMBERLAND	4 2025-2029
		RECONSTRUCTION - PAVEMENTS			

Route / Street	Location	Improvements	Est. Cost	County	MYP Years
	•	TAMP Category		•	Past Current
1400 N RD	AT WILBORN CREEK 4.3 MI SW OF BETHANY	BRIDGE REPLACEMENT	\$340,000	MOULTRIE	5 <b>2024</b>
		RECONSTRUCTION - BRIDGES			
1550 E RD	0.4 MI E OF 1300 E RD TO 0.6 MI E OF 1300 E RD Miles = 0.19	RECONSTRUCTION	\$250,000	MOULTRIE	1 2025-2029
		RECONSTRUCTION - PAVEMENTS			
1600 N RD	AT THE SLOUGH 4 MI SE OF CHAUNCEY	BRIDGE REPLACEMENT	\$700,000	LAWRENCE	4 2025-2029
		RECONSTRUCTION - BRIDGES			
1600 N RD	AT THE SLOUGH 4 MI SE OF CHAUNCEY	CONSTRUCTION ENGINEERING	\$32,000	LAWRENCE	4 2025-2029
		RECONSTRUCTION - BRIDGES			
2000 E RD	300 N RD TO WAYNE CO LINE Miles = 3.07	STANDARD OVERLAY	\$600,000	CLAY	11 2025-2029
		REHABILITATION - PAVEMENTS			
225 N RD	AT BECKS CREEK 2.6 MI NW OF HERRICK	BRIDGE REPLACEMENT	\$440,000	SHELBY	8 2025-2029
		RECONSTRUCTION - BRIDGES			

Route / Street	Location	Improvements	Est. Cost	County	MYP Years
		TAMP Category			Past Current
2300 N RD	AT JONATHAN CREEK 3.5 MI NE OF LOVINGTON	BRIDGE REPLACEMENT	\$400,000	MOULTRIE	2 2025-2029
		RECONSTRUCTION - BRIDGES			
250 N RD	AT POND CREEK 4.5 MI S OF GOLDEN GATE	BRIDGE REPLACEMENT	\$400,000	WAYNE	1 2024
		RECONSTRUCTION - BRIDGES			
2800 E RD	AT NEWTON BRANCH 2 MI E OF MT. ERIE	BRIDGE REPLACEMENT	\$400,000	WAYNE	6 2025-2029
		RECONSTRUCTION - BRIDGES			
350 N RD	AT BECK'S CREEK 5.4 MI SE OF OCONEE	BRIDGE REPLACEMENT	\$440,000	SHELBY	17 2025-2029
		RECONSTRUCTION - BRIDGES			
375 N RD	AT MATNEY BRANCH 1.2 MI SE OF OCONEE	BRIDGE REPLACEMENT	\$350,000	SHELBY	2 2024
		RECONSTRUCTION - BRIDGES			
400 E RD	WABASH 17 AVE TO 1400 N BLVD Miles = 3.52	RECONSTRUCTION	\$1,184,000	WABASH	15 2025-2029
		RECONSTRUCTION - PAVEMENTS			

Route / Street	Location	Improvements	Est. Cost	County	MYP Years
		TAMP Category			Past Currer
400 E RD	AT CREEK 2 MI NE OF COWLING	BRIDGE REPLACEMENT	\$475,000	WABASH	3 2024
		RECONSTRUCTION - BRIDGES			
400TH RD 420TH ST	400TH RD: ILL 49 TO 420TH ST; 420TH ST: 400TH RD TO CRAWFORD CO LINE Miles = 5.34	RECONSTRUCTION	\$3,400,000	CLARK	10 2025-202
		RECONSTRUCTION - PAVEMENTS			
600 N RD	AT UNNAMED STREAM 1 MI S OF COLES CO AIRPORT	BRIDGE REPLACEMENT	\$500,000	COLES	3 2025-202
		RECONSTRUCTION - BRIDGES			
900 N RD	AT RICHLAND CREEK 1.9 MI W OF STRASBURG	BRIDGE REPLACEMENT	\$450,000	SHELBY	7 2025-202
		RECONSTRUCTION - BRIDGES			
	ı	REGULATION BRIDGES			
ARCHERY CLUB RD	AT MOSQUITO CREEK 1.9 MI NE OF BLUE MOUND	BRIDGE REPLACEMENT	\$750,000	MACON	4 2025-202
		RECONSTRUCTION - BRIDGES			
	'				
BETHANY / FINDLAY RD	MOULTRIE CO LINE TO FINDLAY NCL Miles = 3.53	STANDARD OVERLAY	\$3,000,000	SHELBY	7 2025-202
		REHABILITATION - PAVEMENTS			

Route / Street	Location	Improvements	Est. Cost	County	MYP Years
	•	TAMP Category		•	Past Current
BIRDS LN	200 E RD TO 550 E RD Miles = 3.58	STANDARD OVERLAY	\$1,825,000	LAWRENCE	2 2025-2029
		REHABILITATION - PAVEMENTS			
BIRDS LN	AT MAD CREEK 1 MI E OF CHAUNCEY	BRIDGE REPLACEMENT	\$600,000	LAWRENCE	3 2025-2029
		RECONSTRUCTION - BRIDGES			
BIRDS LN	AT MAD CREEK 1 MI E OF CHAUNCEY	CONSTRUCTION ENGINEERING	\$32,000	LAWRENCE	2 2025-2029
		RECONSTRUCTION - BRIDGES			
BIRDS LN	AT BRUSHY FORK SYSTEM AT ECL OF BIRDS	BRIDGE REPLACEMENT	\$600,000	LAWRENCE	2 2025-2029
		RECONSTRUCTION - BRIDGES			
BONE GAP RD	E 1300 N RD TO ILL 15 Miles = 4.10	STANDARD OVERLAY	\$1,000,000	EDWARDS	12 2025-2029
		REHABILITATION - PAVEMENTS			
CALHOUN LN	ILL 130 TO ECL OF CALHOUN Miles = 2.90	RECONSTRUCTION	\$1,400,000	RICHLAND	1 2024
		RECONSTRUCTION - PAVEMENTS			

Route / Street	Location	Improvements	Est. Cost	County	MYP Years
		TAMP Category			Past Current
CH 1 E 2600 AVE	MONTGOMERY CO LINE TO US 51 Miles = 8.72	DESIGNED OVERLAY	\$2,000,000	FAYETTE	1 2025-2029
		REHABILITATION - PAVEMENTS			
CH 1 E 2600 AVE	MONTGOMERY CO LINE TO US 51	CONSTRUCTION ENGINEERING	\$100,000	FAYETTE	1 2025-2029
		REHABILITATION - PAVEMENTS			
CH 1 FRIENDSVILLE AVE	N 1950 BLVD TO MT. CARMEL NCL Miles = 5.47	STANDARD OVERLAY	\$2,275,000	WABASH	2 2025-2029
		REHABILITATION - PAVEMENTS	]		
CH 3 N 1800 ST	AT LYNN CREEK 2 MI N OF AVENA	BRIDGE REPLACEMENT	\$400,000	FAYETTE	1 2025-2029
		RECONSTRUCTION - BRIDGES			
CH 3 N 1800 ST	AT LYNN CREEK 2 MI N OF AVENA	CONSTRUCTION ENGINEERING	\$70,000	FAYETTE	1 2025-2029
		RECONSTRUCTION - BRIDGES			
CH 3 LANCASTER RD	WEST SALEM WCL TO WABASH CO LINE Miles = 4.71	STANDARD OVERLAY	\$1,425,000	EDWARDS	2 2024
		REHABILITATION - PAVEMENTS			

AT LITTLE CREEK 1 MI S OF STOY	TAMP Category  BRIDGE REPLACEMENT	\$500,000	004445000	Pas	t Current
AT LITTLE CREEK 1 MI S OF STOY	BRIDGE REPLACEMENT	\$500,000	00414/5000		
			CRAWFORD	1	2025-2029
	RECONSTRUCTION - BRIDGES				
ANNAPOLIS RD TO N 800TH ST (CH 13) Miles = 4.81	STANDARD OVERLAY	\$1,000,000	CRAWFORD	5	2025-2029
	REHABILITATION - PAVEMENTS				
SCL OF SUMNER TO 800 N RD Miles = 1.53	STANDARD OVERLAY	\$800,000	LAWRENCE	1	2025-2029
	REHABILITATION - PAVEMENTS				
US 36 TO 2500 N RD Miles = 1.61	RECONSTRUCTION	\$525,000	MOULTRIE	2	2024
	RECONSTRUCTION - PAVEMENTS				
ILL 130 TO ST. MARIE RD Miles = 3.76	RECONSTRUCTION	\$572,000	JASPER	2	2025-2029
	RECONSTRUCTION - PAVEMENTS				
ILL 133 TO CH 11 Miles = 2.02	STANDARD OVERLAY	\$1,750,000	MOULTRIE DOUGLAS	3	2025-2029
	REHABILITATION - PAVEMENTS				
	Miles = 4.81  SCL OF SUMNER TO 800 N RD  Miles = 1.53  US 36 TO 2500 N RD  Miles = 1.61  ILL 130 TO ST. MARIE RD  Miles = 3.76	Miles = 4.81  REHABILITATION - PAVEMENTS  SCL OF SUMNER TO 800 N RD  Miles = 1.53  REHABILITATION - PAVEMENTS  RECONSTRUCTION  RECONSTRUCTION - PAVEMENTS  ILL 130 TO ST. MARIE RD  RECONSTRUCTION - PAVEMENTS  ILL 133 TO CH 11  Miles = 2.02	REHABILITATION - PAVEMENTS	REHABILITATION - PAVEMENTS	REHABILITATION - PAVEMENTS   STANDARD OVERLAY   \$800,000   LAWRENCE   1

Route / Street	Location	Improvements	Est. Cost	County	MYP Years
		TAMP Category			Past Current
CH 13 HARRISON ST	ILL 130 TO ILL 49 Miles = 6.27	RECONSTRUCTION	\$748,000	JASPER	11 2025-2029
		RECONSTRUCTION - PAVEMENTS			
CH 13 MT. ERIE RD	WAYNE CO LINE TO ILL 130 Miles = 4.95	STANDARD OVERLAY	\$1,550,000	EDWARDS	2 2025-2029
		REHABILITATION - PAVEMENTS			
CH 16 N 300 ST	AT MAGGOT CREEK 0.7 MI E OF CARLYLE LAKE	BRIDGE REPLACEMENT	\$400,000	FAYETTE	1 2025-2029
		RECONSTRUCTION - BRIDGES			
CH 16 N 300 ST	AT MAGGOT CREEK 0.7 MI E OF CARLYLE LAKE	CONSTRUCTION ENGINEERING	\$70,000	FAYETTE	1 2025-2029
		RECONSTRUCTION - BRIDGES			
CH 16 INGRAHAM LN	SYLVITE DR TO RICHLAND CO LINE Miles = 3.01	STANDARD OVERLAY	\$600,000	CLAY	11 2025-2029
		REHABILITATION - PAVEMENTS			
CH 19 ILLINOIS ST	AT WILLOW BRANCH 4.1 MI S OF LOGAN CO LINE	BRIDGE REPLACEMENT	\$400,000	MACON	3 2024
		RECONSTRUCTION - BRIDGES			

•			County	MYP Years
	TAMP Category		•	Past Current
CH 6 TO 1100 E RD Miles = 8.22	RECONSTRUCTION	\$1,201,000	CLAY	2 2025-2029
	RECONSTRUCTION - PAVEMENTS			
3.5 MI W OF SHOBONIER TO 1.7 MI E Miles = 1.72	RECONSTRUCTION	\$800,000	FAYETTE	1 2025-2029
	RECONSTRUCTION - PAVEMENTS			
3.5 MI W OF SHOBONIER TO 1.7 MI E	CONSTRUCTION ENGINEERING	\$80,000	FAYETTE	1 2025-2029
	RECONSTRUCTION - PAVEMENTS			
ILL 48 TO I-72 RAMP (WB) Miles = 1.45	RECONSTRUCTION	\$1,600,000	MACON	14 2025-2029
	RECONSTRUCTION - PAVEMENTS			
CLARK CO LINE TO E 2000TH AVE (CH 2) Miles = 2.22	STANDARD OVERLAY	\$900,000	CRAWFORD	4 2025-2029
	REHABILITATION - PAVEMENTS			
US 51 TO S BALTIMORE AVE Miles = 4.69	STANDARD OVERLAY	\$2,500,000	MACON	2 2025-2029
	REHABILITATION - PAVEMENTS			
	3.5 MI W OF SHOBONIER TO 1.7 MI E Miles = 1.72  3.5 MI W OF SHOBONIER TO 1.7 MI E  ILL 48 TO I-72 RAMP (WB) Miles = 1.45  CLARK CO LINE TO E 2000TH AVE (CH 2) Miles = 2.22  US 51 TO S BALTIMORE AVE	Miles = 8.22  RECONSTRUCTION - PAVEMENTS  3.5 MI W OF SHOBONIER TO 1.7 MI E  RECONSTRUCTION - PAVEMENTS  RECONSTRUCTION - PAVEMENTS  3.5 MI W OF SHOBONIER TO 1.7 MI E  CONSTRUCTION ENGINEERING  RECONSTRUCTION - PAVEMENTS  ILL 48 TO I-72 RAMP (WB)  Miles = 1.45  RECONSTRUCTION - PAVEMENTS  CLARK CO LINE TO E 2000TH AVE (CH 2)  STANDARD OVERLAY  Wiles = 2.22  REHABILITATION - PAVEMENTS  US 51 TO S BALTIMORE AVE  Miles = 4.69	RECONSTRUCTION - PAVEMENTS	RECONSTRUCTION - PAVEMENTS

Route / Street	Location	Improvements	Est. Cost	County	MY	P Years
	•	TAMP Category		•	Past	Current
CH 30 ELWIN RD	AT SAND CREEK TRIB 1.5 MI E OF ELWIN	BRIDGE REPLACEMENT	\$1,200,000	MACON	3	2024
		RECONSTRUCTION - BRIDGES				
CH 30 MAIN ST	AT FINLEY CREEK 0.1 MI E OF WESTLAND DR IN MT ZION	BRIDGE REPLACEMENT	\$600,000	MACON	12	2025-2029
		RECONSTRUCTION - BRIDGES				
CH 49 WALMSLEY RD	AT SAND CREEK 2.7 MI W OF MT ZION	BRIDGE REPLACEMENT	\$500,000	MACON	3	2025-2029
		RECONSTRUCTION - BRIDGES				
COAL SHAFT BRIDGE RD	AT LAKE SHELBYVILLE 2 MI S OF KIRKSVILLE	BRIDGE JOINT REPLACE/REPAIR	\$200,000	MOULTRIE	1	2025-2029
		PRESERVATION - BRIDGES				
CRAWFORD LN	AT BRUSHY FORK 1 MI NW OF BIRDS	BRIDGE REPLACEMENT	\$750,000	LAWRENCE CRAWFORD	1	2025-2029
		RECONSTRUCTION - BRIDGES				
DOUGLAS ST COOLIDGE AVE	DOUGLAS ST: HAYES AVE TO COOLIDGE AVE; COOLIDGE AVE: DOUGLAS ST TO FOX LAKE DR Miles = 1.05	RECONSTRUCTION	\$3,000,000	COLES	3	2024
		RECONSTRUCTION - PAVEMENTS				

Route / Street	Location	Improvements	Est. Cost	County	MYF	P Years
	•	TAMP Category			Past	Current
DRUMMER RD	AT LAKE FORK 6 MI N OF WARRENSBURG	BRIDGE REPLACEMENT	\$400,000	MACON	4	2025-2029
		RECONSTRUCTION - BRIDGES				
E 100 N RD	AT STINKING CREEK 7 MI W OF GRAYVILLE	BRIDGE REPLACEMENT	\$441,000	EDWARDS	2	2024
		RECONSTRUCTION - BRIDGES				
E 1320 N RD	AT DRAINAGE DITCH 3 MI E OF GEFF	BRIDGE REPLACEMENT	\$400,000	WAYNE	10	2025-2029
		RECONSTRUCTION - BRIDGES				
E 1800 AVE	AT HUTSON CREEK 2 MI W OF HUTSONVILLE	BRIDGE REPLACEMENT	\$500,000	CRAWFORD	2	2024
		RECONSTRUCTION - BRIDGES				
E 1800 N RD	N 2075 E RD TO N 1875 E RD Miles = 3.66	STANDARD OVERLAY	\$1,179,000	SHELBY	2	2024
		REHABILITATION - PAVEMENTS				
E 2125 AVE	AT WILLOW CREEK 3 MI NE OF BELLAIR	BRIDGE REPLACEMENT	\$520,000	CRAWFORD	2	2025-2029
		RECONSTRUCTION - BRIDGES				

Route / Street	Location	Improvements	Est. Cost	County	N	YP Years
		TAMP Category		-	Р	ast Current
E 2800 AVE	US 51 TO N 1400 ST Miles = 6.25	DESIGNED OVERLAY	\$4,000,000	FAYETTE	2	2024
		REHABILITATION - PAVEMENTS				
E 2800 AVE	US 51 TO N 1400 ST	CONSTRUCTION ENGINEERING	\$125,000	FAYETTE	2	2024
		REHABILITATION - PAVEMENTS				
E 3200 AVE	AT RAMSEY CREEK 3.5 MI NW OF RAMSEY	BRIDGE REPLACEMENT	\$700,000	FAYETTE	6	2024
		RECONSTRUCTION - BRIDGES				
E 400TH RD	N 420TH ST TO N 820TH ST Miles = 4.06	RECONSTRUCTION	\$3,340,000	CLARK	3	2025-2029
		RECONSTRUCTION - PAVEMENTS				
E 675 N RD	AT RICHLAND CREEK 5 MI SW OF STRASBURG	BRIDGE REPLACEMENT	\$750,000	SHELBY	3	2025-2029
		RECONSTRUCTION - BRIDGES				
E 700 RD	AT STREAM 4 MI S OF LANCASTER	BRIDGE REPLACEMENT	\$440,000	WABASH	2	2025-2029
		RECONSTRUCTION - BRIDGES				

Route / Street	Location	Improvements	Est. Cost	County	MY	P Years
		TAMP Category			Pas	t Current
EBENEZER LN	AT E FORK BONPAS CREEK 4.5 MI E OF CALHOUN	BRIDGE REPLACEMENT	\$500,000	RICHLAND	5	2025-2029
		RECONSTRUCTION - BRIDGES				
FORD AVE EXT	0.3 MI E OF CHARLOTTE ST TO 4TH ST	P.E. (PHASE I) P.E. (PHASE II)	\$261,000	EFFINGHAM	3	2025-2029
		INITIAL CONSTRUCTION - PAVEMENTS				
GADDEY LN	AT RACCOON CREEK 6 MI S OF BRIDGEPORT	BRIDGE REPLACEMENT	\$750,000	LAWRENCE	1	2025-2029
		RECONSTRUCTION - BRIDGES				
GOLDENEYE RD	AT BUCK CREEK 3.5 MI SE OF OSKALOOSA	BRIDGE REPLACEMENT	\$180,000	CLAY	9	2025-2029
		RECONSTRUCTION - BRIDGES				
GOLDENEYE RD	AT BUCK CREEK 3.5 MI SE OF OSKALOOSA	CONSTRUCTION ENGINEERING	\$16,000	CLAY	6	2025-2029
		RECONSTRUCTION - BRIDGES				
HADLEY RD	AT SHIRLEY CREEK 1 MI W OF SUMNER	BRIDGE REPLACEMENT	\$600,000	LAWRENCE	3	2024
		RECONSTRUCTION - BRIDGES				

Route / Street	Location	Improvements	Est. Cost	County	MYP Years
		TAMP Category			Past Current
HADLEY RD	AT SHIRLEY CREEK 1 MI W OF SUMNER	CONSTRUCTION ENGINEERING	\$32,000	LAWRENCE	2 <b>2024</b>
		RECONSTRUCTION - BRIDGES			
HIGGIN SWITCH RD	SUGAR CREEK TRIB 2.5 MI E OF NOBLE	BRIDGE REPLACEMENT	\$500,000	RICHLAND	11 2025-2029
		RECONSTRUCTION - BRIDGES			
LAKE FORK RD	AT DITCH AT DEWITT CO LINE	BRIDGE REPLACEMENT	\$300,000	MACON DEWITT	2 2025-2029
		RECONSTRUCTION - BRIDGES			
LION LN	AT SUTTON CREEK 2.5 MI SW OF OSKALOOSA	BRIDGE REPLACEMENT	\$300,000	CLAY	3 2025-2029
		RECONSTRUCTION - BRIDGES			
LION LN	AT SUTTON CREEK 2.5 MI SW OF OSKALOOSA	CONSTRUCTION ENGINEERING	\$20,000	CLAY	3 2025-2029
		RECONSTRUCTION - BRIDGES			
MARIGOLD LN	AT ELM CREEK 2.5 MI SE OF FLORA	BRIDGE REPLACEMENT	\$420,000	CLAY	12 2025-2029
		RECONSTRUCTION - BRIDGES			

Route / Street	Location	Improvements	Est. Cost	County	MY	P Years
		TAMP Category			Past	t Current
MT GILEAD LN	AT FOX RIVER 2.5 MI SW OF DUNDAS	BRIDGE REPLACEMENT	\$1,400,000	RICHLAND	18	2025-2029
		RECONSTRUCTION - BRIDGES				
N 100 E RD	AT LAKE MATTOON 2.5 MI N OF NEOGA	P.E. (PHASE I) P.E. (PHASE II)	\$40,000	CUMBERLAND	3	2025-2029
		RECONSTRUCTION - BRIDGES				
N 100 E RD	AT LAKE MATTOON 2.5 MI N OF NEOGA	BRIDGE REPLACEMENT	\$780,000	CUMBERLAND	3	2025-2029
		RECONSTRUCTION - BRIDGES				
N 1160 ST	AT CUP CREEK 2.5 MI SE OF VANDALIA	BRIDGE REPLACEMENT	\$350,000	FAYETTE	2	2025-2029
		RECONSTRUCTION - BRIDGES				
N 1275 E RD	AT STREAM 0.3 MI NW OF HENTON	BRIDGE REPLACEMENT	\$350,000	SHELBY	4	2024
		RECONSTRUCTION - BRIDGES				
N 1400 E RD	AT WHITLEY CREEK 2.5 MI E OF BRUCE	BRIDGE REPLACEMENT	\$600,000	MOULTRIE	4	2024
		RECONSTRUCTION - BRIDGES				

Route / Street	Location	Improvements	Est. Cost	County	MYP Years
	·	TAMP Category		•	Past Current
N 1600 ST	AT CAMP CREEK 1.5 MI N OF BROWNSTOWN	BRIDGE REPLACEMENT	\$700,000	FAYETTE	1 2025-2029
		RECONSTRUCTION - BRIDGES			
N 1600 ST	AT CAMP CREEK 1.5 MI N OF BROWNSTOWN	CONSTRUCTION ENGINEERING	\$80,000	FAYETTE	1 2025-2029
		RECONSTRUCTION - BRIDGES			
N 1900 BLVD	AT UNNAMED CREEK 3 MI S OF LANCASTER	BRIDGE REPLACEMENT	\$138,000	WABASH	12 2025-2029
		RECONSTRUCTION - BRIDGES			
N 2100 ST	AT DIETERCH CREEK 2 MI SW OF DIETERICH	BRIDGE REPLACEMENT	\$400,000	EFFINGHAM	1 2025-2029
		RECONSTRUCTION - BRIDGES			
N 2200 ST	AT HOG CREEK 2.5 MI N OF WRIGHTS CORNER	BRIDGE REPLACEMENT	\$350,000	FAYETTE	2 2025-2029
		RECONSTRUCTION - BRIDGES			
N 2450 E RD	AT HOG BRANCH AT NCL OF OAKLAND	BRIDGE REPLACEMENT	\$500,000	COLES	2 2025-2029
		RECONSTRUCTION - BRIDGES			

Route / Street	Location	Improvements	Est. Cost	County	MYP	Years
		TAMP Category			Past	Current
N 300 E RD	AT VILLAGE CREEK 3 MI NW OF ALBION	BRIDGE REPLACEMENT	\$440,000	EDWARDS	2 2	2025-2029
		RECONSTRUCTION - BRIDGES				
N 400 ST	AT WOLF CREEK 2.5 MI NE OF BEECHER CITY	BRIDGE REPLACEMENT	\$600,000	EFFINGHAM	3	2024
		RECONSTRUCTION - BRIDGES				
N 600 ST	AT MORRIS CREEK 2 MI NW OF SHUMWAY	BRIDGE REPLACEMENT	\$400,000	EFFINGHAM	1	2024
		RECONSTRUCTION - BRIDGES				
N 900 E RD	AT INDIAN CREEK 2 MI N OF BROWNS	BRIDGE REPLACEMENT	\$410,000	EDWARDS	2 2	2025-2029
		RECONSTRUCTION - BRIDGES				
N BROADWAY ST	N 12TH ST TO N 9TH ST IN SHELBYVILLE Miles = 0.27	STANDARD OVERLAY	\$400,000	SHELBY	2	2024
		REHABILITATION - PAVEMENTS				
POOR FARM RD N 1550 BLVD	FRIENDSVILLE AVE TO ILL 1 Miles = 1.32	STANDARD OVERLAY	\$601,000	WABASH	2	2024
		REHABILITATION - PAVEMENTS				

Route / Street	Location	Improvements	Est. Cost	County	MYP Year
		TAMP Category			Past Curre
S BALTIMORE AVE	FULTON AVE TO LOST BRIDGE RD Miles = 1.25	RECONSTRUCTION	\$3,000,000	MACON	3 2025-20
		RECONSTRUCTION - PAVEMENTS			
STRAWN RD	AT SOUTH FORK CREEK 3.9 MI NW OF WARRENSBURG	BRIDGE REPLACEMENT	\$300,000	MACON	1 2025-20
		RECONSTRUCTION - BRIDGES	]		
TR 30 STRAWN RD	AT LAKE FORK CREEK 9 MI W OF MAROA	BRIDGE REPLACEMENT	\$620,000	MACON	1 2025-20
		RECONSTRUCTION - BRIDGES			
TR 92 700 E RD	OVER B&O RR 0.5 MI W OF BRIDGEPORT	BRIDGE REPLACEMENT	\$2,000,000	LAWRENCE	5 2025-20
	ILLINOIS SPECIAL BRIDGE PROGRAM LOCAL PROJEC	T; CONTINGENT UPON JOINT FUNDING AGREEMENT	BETWEEN IDOT, ICC, F	RAILROAD AND LOCAL AGEN	CY.
		RECONSTRUCTION - BRIDGES	]		
TR 92 700 E RD	OVER B&O RR 0.5 MI W OF BRIDGEPORT	CONSTRUCTION ENGINEERING	\$140,000	LAWRENCE	5 2025-20
	ILLINOIS SPECIAL BRIDGE PROGRAM LOCAL PROJEC		BETWEEN IDOT, ICC, F	RAILROAD AND LOCAL AGEN	CY.
		RECONSTRUCTION - BRIDGES			

Route / Street	Location	Improvements	Est. Cost	County		P Years
		TAMP Category			Pas	st Current
TRIMBLE RD ROBINSON RD	ILL 1 TO E 1150 AVE Miles = 3.86	DESIGNED OVERLAY	\$1,200,000	CRAWFORD	1	2024
		REHABILITATION - PAVEMENTS				
VARIOUS	VARIOUS LOCATIONS IN LAWRENCE CO	P.E. (BRIDGE INSPECTION)	\$40,000	LAWRENCE	1	2024
		MISCELLANEOUS IMPROVEMENTS				
VARIOUS	VARIOUS LOCATIONS IN OREANA	MISCELLANEOUS	\$1,500,000	MACON	11	2025-2029
	SAFETEA-LU TRANSPORTATION IMPROVEMENT PROJECT TO FULLY IMPLEMENT. THIS EARMARK WILL BE FUNDED SEPARATELY.	T. STATE AND OR LOCAL MATCH REQUIRED. PROJI	ECT REQUIRES ADDITI	ONAL STATE OR LOCAL FUNDS	5	
		MISCELLANEOUS IMPROVEMENTS				
VARIOUS	VARIOUS LOCATIONS IN FAYETTE CO	CULVERT REPLACEMENT	\$750,000	FAYETTE	3	2024
		RECONSTRUCTION - BRIDGES				
VARIOUS	VARIOUS LOCATIONS IN FAYETTE CO	CONSTRUCTION ENGINEERING	\$100,000	FAYETTE	3	2024
		RECONSTRUCTION - BRIDGES				

Route / Street	Location	Improvements	Est. Cost	County	MYP Years
	•	TAMP Category		•	Past Currer
VARIOUS	VARIOUS LOCATIONS IN JASPER CO Miles = 20.00	CHIP SEAL-A1	\$375,000	JASPER	4 2024
		PRESERVATION - PAVEMENTS			
VARIOUS	VARIOUS LOCATIONS IN JASPER CO Miles = 53.90	CHIP SEAL-A1	\$1,140,000	JASPER	1 2025-202
		PRESERVATION - PAVEMENTS			
VARIOUS	VARIOUS LOCATIONS IN JASPER CO Miles = 21.25	CHIP SEAL-A2	\$450,000	JASPER	2 2025-202
		PRESERVATION - PAVEMENTS			
VARIOUS	VARIOUS LOCATIONS IN RICHLAND CO Miles = 15.00	CHIP SEAL-A1	\$325,000	RICHLAND	4 2024
		PRESERVATION - PAVEMENTS			
W ANDREWS ST	AT TRIB WILLOW BRANCH 0.3 MI E OF MACON	CULVERT REPLACEMENT	\$150,000	MACON	4 2025-202
		RECONSTRUCTION - BRIDGES			
W EVERGREEN AVE EXT	LAKE SARA RD TO NAZARENE RD Miles = 1.00	NEW CONSTRUCTION	\$3,500,000	EFFINGHAM	15 2025-202
		INITIAL CONSTRUCTION - PAVEMENTS			

Route / Street	Location	Improvements	Est. Cost	County	MY	P Years
		TAMP Category			Pas	t Current
W TERMINAL ST	AT BUTTER CREEK E OF RED HILL RD IN ALBION	BRIDGE REPLACEMENT	\$377,000	EDWARDS	2	2024
		RECONSTRUCTION - BRIDGES				
WABASH 12 AVE 1610 RD	AT DRAINAGE DITCH 0.7 MI SE OF E 400 RD	BRIDGE REPLACEMENT	\$315,000	WABASH	2	2025-2029
		RECONSTRUCTION - BRIDGES				
WESTFIELD RD	LINCOLN NATL MEMORIAL HWY TO CLARK CO LINE Miles = 6.33	STANDARD OVERLAY	\$1,500,000	COLES	1	2025-2029
		REHABILITATION - PAVEMENTS				

# **DISTRICT OVERVIEW** FY 2024-2029



# **DISTRICT 8**

**1,806** MILES OF HIGHWAYS



**1,014** BRIDGES



**17.4 MILLION** 

MILES OF TRAVEL DAILY



\$3 BILLION

DURING FY 2024-2029

# **MAJOR DISTRICT HIGHWAY** PROJECTS BY COUNTY

#### **CALHOUN**

Joe Page Bridge: \$245 million for a bridge replacement and 1.6 miles of pavement replacement at Hardin.

#### **CLINTON**

**Illinois 161:** \$7.4 million for reconstruction of 0.7 mile and ADA improvements from Charles Street to Meadow Lark Drive in Albers.

#### **GREENE**

**U.S. 67:** \$33.5 million for bridge replacement over Apple Creek Overflow, 3.5 miles south of White Hall.

#### **MADISON**

- **I-270:** \$101.9 million for interchange reconstruction, 1.2 miles of pavement replacement and additional lanes, bridge replacement and bridge superstructure work from Chain of Rocks Canal to St. Thomas Road in Granite City.
- Greene Jersev Madison Bond Calhoun Marion Clinton St. Clair Washington Monroe Randolph District 8
- Illinois 4: \$53 million for resurfacing 10 miles, new shoulders and drainage from I-55 to Illinois 143.
- Illinois 162/157: \$28.4 million for intersection relocation and reconstruction, as well as a bridge replacement at Illinois 157.

#### **MONROE & ST. CLAIR**

I-255/U.S. 50: \$188.3 million for resurfacing 20.9 miles, bridge deck overlay, bridge repair, bridge joint replacement/ repair, bridge deck repairs and bridge painting from Illinois 3 to Illinois 15.

#### ST. CLAIR

- **Illinois 3:** \$305.5 million for new construction of 4 miles, grading, paving, new bridges, drainage, retaining wall and new signage from River Park Connector to Monsanto Avenue.
- I-55/I-64/U.S. 40/Illinois 3: \$288.3 million for reconstruction of 2.7 miles, bridge replacement, bridge repair and other improvements from the Mississippi River to the I-64 interchange.
- Illinois 3 Connector: \$104 million for new construction of 1.4 miles from Collinsville Road to Illinois 3/203.
- I-64: \$64.8 million for resurfacing 13.7 miles from Illinois 157 to west of Greenmount Road.
- Illinois 158: \$26 million for new construction of 1.2 miles, new bridges and new culverts from Illinois 177 to Illinois 161.

**I-64:** \$112 million for resurfacing 20.2 miles, bridge joint replacement/repair, bridge deck overlay, new bridge deck and bridge deck repairs from Beaver Pond Creek to the Jefferson County line.



Route / Street	Location	Improvements	Est. Cost	County	MYP Years
	•	TAMP Category		•	Past Current
I 55 I 64 ILL 3 RAMP FROM EB I-55/64 TO	POPLAR ST COMPLEX - ILL 3 RAMPS IN EAST ST LOUIS	BRIDGE REPLACEMENT	\$58,000,000	ST. CLAIR	3 2025-2029
SB ILL 3	III INOIC OPECIAL PRIDOS PROCEDAM PROJECT				
	ILLINOIS SPECIAL BRIDGE PROGRAM PROJECT. POTENTIAL INNOVATIVE PROJECT DELIVERY METHOD PR	OJECT			
		RECONSTRUCTION - BRIDGES		Structure Information Str Number AADT	Truck Pct NHS
				0820143 18,000	
				0820202 5,500 0820205 18,000	9 Y 15 Y
				0020200 10,000	
I 55 I 64 ILL 3 RAMP FROM EB I-55/64 TO	POPLAR ST COMPLEX - ILL 3 RAMPS IN EAST ST LOUIS	LAND ACQUISITION	\$1,000,000	ST. CLAIR	3 2025-2029
SB ILL 3	ILLINOIS SPECIAL BRIDGE PROGRAM PROJECT.				
	ELINGIG OF LOTAL BRIDGE FROGRAMM FROGLOT.	RECONSTRUCTION - BRIDGES			
I 55 I 64 ILL 3	POPLAR ST COMPLEX - ILL 3 RAMPS IN EAST ST LOUIS	UTILITY ADJUSTMENT	\$1,000,000	ST. CLAIR	3 2025-2029
RAMP FROM EB I-55/64 TO SB ILL 3	ILLINOIS SPECIAL BRIDGE PROGRAM PROJECT.	RECONSTRUCTION - BRIDGES			

Route / Street	Location	Improvements	Est. Cost	County	MYP Years
		TAMP Category			Past Current
I 55 I 64 ILL 3	POPLAR ST COMPLEX - ILL 3 RAMPS IN EAST ST LOUIS	BRIDGE REPLACEMENT	\$26,000,000	ST. CLAIR	3 2025-2029
RAMP FROM					
WB I-55/64 TO					
SB ILL 3					
	ILLINOIS SPECIAL BRIDGE PROGRAM PROJECT.  POTENTIAL INNOVATIVE PROJECT DELIVERY METHOD PRO	DJECT			
		RECONSTRUCTION - BRIDGES		Structure Information           Str Number         AADT           0820201         5,300	Truck Pct NHS 16 Y
I 55 I 64 ILL 3	POPLAR ST COMPLEX - ILL 3 RAMPS IN EAST ST LOUIS	BRIDGE REPLACEMENT	\$65,000,000	ST. CLAIR	3 2025-2029
RAMP FROM NB ILL 3 TO EB I-55/64					
	ILLINOIS SPECIAL BRIDGE PROGRAM PROJECT. POTENTIAL INNOVATIVE PROJECT DELIVERY METHOD PRO	DJECT			
		RECONSTRUCTION - BRIDGES	]	Structure Information Str Number AADT	Truck Pct NHS
				0820203 3,350	18 Y
				0820204 18,000	15 Y
I 55 I 64 ILL 3	POPLAR ST COMPLEX - ILL 3 RAMPS IN EAST ST LOUIS	LAND ACQUISITION	\$1,000,000	ST. CLAIR	3 2025-2029
RAMP FROM NB ILL 3					
TO EB I-55/64	ILLINOIS SPECIAL BRIDGE PROGRAM PROJECT.				
		RECONSTRUCTION - BRIDGES			

Route / Street	Location	Improvements	Est. Cost	County	MYP Years
		TAMP Category		•	Past Current
I 55 I 64 ILL 3 RAMP FROM NB ILL 3	POPLAR ST COMPLEX - ILL 3 RAMPS IN EAST ST LOUIS	UTILITY ADJUSTMENT	\$1,000,000	ST. CLAIR	3 2025-2029
TO EB I-55/64	ILLINOIS SPECIAL BRIDGE PROGRAM PROJECT.				
	ILLINOIS SI LOIAL BRIDGE I ROGIVAM I ROSLOT.	RECONSTRUCTION - BRIDGES			
I 55 I 64 ILL 3 RAMP FROM NB ILL 3	POPLAR ST COMPLEX - ILL 3 RAMPS IN EAST ST LOUIS	BRIDGE REPLACEMENT	\$40,000,000	ST. CLAIR	3 2025-2029
TO WB I-55/64	ILLINOIS SPECIAL BRIDGE PROGRAM PROJECT.				
	POTENTIAL INNOVATIVE PROJECT DELIVERY METHOD PRO	OJECT			
		RECONSTRUCTION - BRIDGES		Structure Information	
			'	<u>Str Number AADT</u> 0820145 8,700	Truck Pct NHS 10 Y
I 55 I 64 ILL 3 RAMP FROM EB I-55/64 TO	POPLAR ST COMPLEX - ILL 3 RAMPS IN EAST ST LOUIS	CONSTRUCTION ENGINEERING	\$1,000,000	ST. CLAIR	3 2025-2029
SB ILL 3					
	ILLINOIS SPECIAL BRIDGE PROGRAM PROJECT.				
		RECONSTRUCTION - BRIDGES			

POPLAR ST COMPLEX - ILL 3 RAMPS IN EAST ST LOUIS	TAMP Category  CONSTRUCTION ENGINEERING	\$1,000,000	ST. CLAIR	Past   Current   3   2025-2029
	CONSTRUCTION ENGINEERING	\$1,000,000	ST. CLAIR	3 2025-2029
				0 2020-2020
ILLINOIS SPECIAL BRIDGE PROGRAM PROJECT.				
	RECONSTRUCTION - BRIDGES			
MISSISSIPPI RIVER TO I-64 (TRI-LEVEL) INTCHG IN EAST ST LOUIS Miles = 2.73	PAVEMENT REPLACEMENT	\$29,000,000	ST. CLAIR	6 2025-2029
POTENTIAL INNOVATIVE PROJECT DELIVERY METHOD PR	O IFCT			
POTENTIAL INNOVATIVE PROJECT DELIVERY METHOD PR				
	RECONSTRUCTION - PAVEMENTS			
MISSISSIPPI RIVER TO I-64 (TRI-LEVEL) INTCHG IN EAST ST LOUIS (VARIOUS STRUCTURES)	BRIDGE DECK OVERLAY BRIDGE JOINT REPLACE/REPAIR BRIDGE REPAIR BRIDGE PAINTING BRIDGE DECK REPAIRS BRIDGE APPROACH ROADWAY	\$55,300,000	ST. CLAIR	7 2025-2029
POTENTIAL INNOVATIVE PROJECT DELIVERY METHOD PR				
	PRESERVATION - BRIDGES			
MISSISSIPPI RIVER TO I-64 (TRI-LEVEL) INTCHG IN EAST ST. LOUIS	CONSTRUCTION ENGINEERING	\$9,000,000	ST. CLAIR	1 2025-2029
	RECONSTRUCTION - PAVEMENTS			
	MISSISSIPPI RIVER TO I-64 (TRI-LEVEL) INTCHG IN EAST ST LOUIS Miles = 2.73  POTENTIAL INNOVATIVE PROJECT DELIVERY METHOD PR  MISSISSIPPI RIVER TO I-64 (TRI-LEVEL) INTCHG IN EAST ST LOUIS (VARIOUS STRUCTURES)  POTENTIAL INNOVATIVE PROJECT DELIVERY METHOD PR  MISSISSIPPI RIVER TO I-64 (TRI-LEVEL) INTCHG IN	MISSISSIPPI RIVER TO I-64 (TRI-LEVEL) INTCHG IN EAST ST LOUIS Miles = 2.73  POTENTIAL INNOVATIVE PROJECT DELIVERY METHOD PROJECT  RECONSTRUCTION - PAVEMENTS  MISSISSIPPI RIVER TO I-64 (TRI-LEVEL) INTCHG IN EAST ST LOUIS (VARIOUS STRUCTURES)  BRIDGE DECK OVERLAY BRIDGE PAINT BRIDGE PAINTING BRIDGE PAINTING BRIDGE DECK REPAIR BRIDGE PAINTING BRIDGE DECK REPAIR BRIDGE APPROACH ROADWAY POTENTIAL INNOVATIVE PROJECT DELIVERY METHOD PROJECT  PRESERVATION - BRIDGES  MISSISSIPPI RIVER TO I-64 (TRI-LEVEL) INTCHG IN EAST ST. LOUIS  CONSTRUCTION ENGINEERING	MISSISSIPPI RIVER TO I-64 (TRI-LEVEL) INTCHG IN  PAVEMENT REPLACEMENT  \$29,000,000  EAST ST LOUIS  Miles = 2.73   POTENTIAL INNOVATIVE PROJECT DELIVERY METHOD PROJECT  RECONSTRUCTION - PAVEMENTS  MISSISSIPPI RIVER TO I-64 (TRI-LEVEL) INTCHG IN EAST ST LOUIS (VARIOUS STRUCTURES)  BRIDGE DECK OVERLAY BRIDGE PAINTING BRIDGE PAINTING BRIDGE PAINTING BRIDGE DECK REPAIRS BRIDGE DECK REPAIRS BRIDGE DECK REPAIRS BRIDGE APPROACH ROADWAY  POTENTIAL INNOVATIVE PROJECT DELIVERY METHOD PROJECT  PRESERVATION - BRIDGES  MISSISSIPPI RIVER TO I-64 (TRI-LEVEL) INTCHG IN EAST ST. LOUIS  S29,000,000  \$55,300,000  \$5	MISSISSIPPI RIVER TO I-64 (TRI-LEVEL) INTCHG IN  PAVEMENT REPLACEMENT  \$29,000,000 ST. CLAIR  \$29,000,000 ST. CLAIR

Route / Street	Location	Improvements	Est. Cost	County	MYP Years
		TAMP Category			Past Current
I 55 I 70 US 40	I-64 (TRI-LEVEL) INTCHG IN EAST ST LOUIS TO 0.5 MI W OF ILL 203 IN MADISON Miles = 1.02	DESIGNED OVERLAY	\$2,000,000	ST. CLAIR	3 2025-2029
Roadway Information		REHABILITATION - PAVEMENTS			
	k Pct NHS 6.4 Y				
I 55 I 70 US 40	0.5 MI W OF ILL 203 IN MADISON TO 0.5 MI W OF BLACK LN IN COLLINSVILLE Miles = 8.58	DESIGNED OVERLAY RAMP REPAIR CULVERT REPAIR BRIDGE NEW DECK BRIDGE PAINTING BRIDGE REPAIR	\$60,000,000	MADISON ST. CLAIR	10 2025-2029
Roadway Information		REHABILITATION - PAVEMENTS		Structure Informati	
	<u>k Pct_NHS</u> 6.4 Y			Str Number AAD 0820029 4,00	
<i>'</i>	6.6 Y			0820029 4,00	
1.00 07,000 1	0.0			0820019 33,6	
				0820022 7,60	0 16 Y
I 55 I 70 US 40	0.5 MI W OF ILL 203 IN MADISON TO 0.5 MI W OF BLACK LN IN COLLINSVILLE (VARIOUS STRUCTURES)	BRIDGE DECK OVERLAY BRIDGE JOINT REPLACE/REPAIR BRIDGE PAINTING BRIDGE REPAIR BRIDGE DECK SEALING	\$9,000,000	MADISON ST. CLAIR	4 2025-2029
		PRESERVATION - BRIDGES			

Route / Street	Location	Improvements	Est. Cost	County	MYP Years
	•	TAMP Category		•	Past Current
I 55 I 70 US 40	0.5 MI W OF ILL 203 IN MADISON TO 0.5 MI W OF BLACK LN IN COLLINSVILLE (VARIOUS STRUCTURES)	BRIDGE DECK OVERLAY BRIDGE JOINT REPLACE/REPAIR BRIDGE PAINTING BRIDGE REPAIR	\$11,000,000	MADISON ST. CLAIR	5 2025-2029
		PRESERVATION - BRIDGES			
I 55 I 70 US 40	B & O, CONRAIL & TRRA RR IN EAST ST LOUIS	BRIDGE DECK OVERLAY BRIDGE JOINT REPLACE/REPAIR BRIDGE PAINTING BRIDGE REPAIR BRIDGE APPROACH ROADWAY	\$23,000,000	ST. CLAIR	8 2025-2029
		PRESERVATION - BRIDGES			
I 55 I 70 US 40	I-255 IN COLLINSVILLE TO I-270  ILLINOIS COMPETITIVE FREIGHT PROGRAM PROJECT.	P.E. (PHASE I)  INITIAL CONSTRUCTION - PAVEMENTS	\$12,500,000	MADISON	1 2025-2029
I 55 I 70	KEEBLER RD IN COLLINSVILLE	BRIDGE REPLACEMENT	\$20,000,000	MADISON	8 2025-2029
US 40	ILLINOIS SPECIAL BRIDGE PROGRAM PROJECT.				
		RECONSTRUCTION - BRIDGES		Structure Information           Str Number         AADT           0600016         22,900           0600017         22,900	Truck Pct NHS 25 Y 25 Y

Route / Street	Location	Improvements	Est. Cost	County	MYP Years
		TAMP Category			Past Current
I 55 I 70 US 40	KEEBLER RD IN COLLINSVILLE	P.E. (PHASE I)	\$1,000,000	MADISON	1 2024
	ILLINOIS SPECIAL BRIDGE PROGRAM PROJECT.				
		RECONSTRUCTION - BRIDGES			
I 55 I 70 US 40	KEEBLER RD IN COLLINSVILLE	P.E. (PHASE II)	\$2,000,000	MADISON	1 2025-2029
05 40	ILLINOIS SPECIAL BRIDGE PROGRAM PROJECT.				
		RECONSTRUCTION - BRIDGES			
I 55 I 70 US 40	KEEBLER RD IN COLLINSVILLE	LAND ACQUISITION	\$500,000	MADISON	1 2025-2029
03 40	ILLINOIS SPECIAL BRIDGE PROGRAM PROJECT.				
		RECONSTRUCTION - BRIDGES			
I 55 I 70 US 40	KEEBLER RD IN COLLINSVILLE	UTILITY ADJUSTMENT	\$500,000	MADISON	1 2025-2029
	ILLINOIS SPECIAL BRIDGE PROGRAM PROJECT.				
		RECONSTRUCTION - BRIDGES			

Route / Street	Location	Improvements	Est. Cost	County	MYP Years
		TAMP Category			Past Current
I 55	KEEBLER RD IN COLLINSVILLE	CONSTRUCTION ENGINEERING	\$2,000,000	MADISON	1 2025-2029
I 70					
US 40	ILLINOIS SPECIAL BRIDGE PROGRAM PROJECT.				
	ILLINOIS SPECIAL BRIDGE PROGRAM PROJECT.	DECONCEDITOTION PRINCES	1		
		RECONSTRUCTION - BRIDGES			
I 55 I 70 US 40	PLEASANT RIDGE RD (OVERHEAD) 0.7 MI W OF ILL 159 IN MARYVILLE	BRIDGE REPLACEMENT	\$7,600,000	MADISON	5 2025-2029
		RECONSTRUCTION - BRIDGES	]	Structure Information	
			1	Str Number         AADT           0600172         600	Truck Pct NHS 6 N
I 55 I 70 US 40	PLEASANT RIDGE RD (OVERHEAD) 0.7 MI W OF ILL 159 IN MARYVILLE	UTILITY ADJUSTMENT	\$500,000	MADISON	5 2025-2029
		RECONSTRUCTION - BRIDGES			
I 57	AT ILL 161 (OVERHEAD)	BRIDGE NEW DECK	\$3,300,000	MARION	2 2025-2029
		REHABILITATION - BRIDGES		Structure Information	
				<u>Str Number AADT</u> 0610017 5,150	Truck Pct NHS 8 Y
				5,150	U I

Route / Street	Location	Improvements	Est. Cost	County	MYP Years
		TAMP Category			Past Current
I 64	AT ILL 111 (OVERHEAD) IN WASHINGTON PARK	INTERCHANGE RECONSTRUCTION BRIDGE REPLACEMENT RAMP REPAIR	\$35,000,000	ST. CLAIR	7 2025-2029
	ILLINOIS SPECIAL BRIDGE PROGRAM PROJECT.				
		RECONSTRUCTION - PAVEMENTS		Structure Information Str Number AADT	Truck Pct NHS
				0820166 10,950	7 N
I 64	AT ILL 111 (OVERHEAD) IN WASHINGTON PARK	MISCELLANEOUS	\$14,300,000	ST. CLAIR	2 2025-2029
		RECONSTRUCTION - PAVEMENTS			
I 64	AT ILL 111 (OVERHEAD) IN WASHINGTON PARK	CONSTRUCTION ENGINEERING	\$2,500,000	ST. CLAIR	7 2025-2029
	ILLINOIS SPECIAL BRIDGE PROGRAM PROJECT.				
		RECONSTRUCTION - PAVEMENTS			
I 64 US 50	0.2 MI W OF ILL 157 IN CASEYVILLE TO 0.4 MI W OF GREEN MOUNT RD IN O'FALLON Miles = 13.73	DESIGNED OVERLAY RAMP REPAIR	\$64,800,000	ST. CLAIR	2 2025-2029
Roadway Information		REHABILITATION - PAVEMENTS			
Miles AADT T 7.08 81,237	ruck Pct NHS 13.4 Y				
I 64	SILVER CREEK 1.8 MI E OF ILL 158 & LITTLE SILVER CREEK 1.5 MI W OF ILL 4	BRIDGE DECK OVERLAY BRIDGE JOINT REPLACE/REPAIR BRIDGE PAINTING BRIDGE REPAIR	\$10,000,000	ST. CLAIR	2 2025-2029
	ILLINOIS SPECIAL BRIDGE PROGRAM PROJECT.				
		PRESERVATION - BRIDGES			

Route / Street	Location	Improvements	Est. Cost	County	MYP Years
		TAMP Category		-	Past Current
I 64	0.5 MI W OF BEAVER POND CREEK TO 0.9 MI W OF CH 11 Miles = 11.04	DESIGNED OVERLAY RAMP REPAIR	\$50,000,000	WASHINGTON	5 2025-2029
Roadway Information Miles AADT Truck 9.38 26,131 30	Pct NHS .3 Y	REHABILITATION - PAVEMENTS			
I 64	0.5 MI W OF BEAVER POND CREEK TO 0.9 MI W OF CH 11 (VARIOUS STRUCTURES)	BRIDGE JOINT REPLACE/REPAIR BRIDGE DECK OVERLAY SCOUR MITIGATION BRIDGE REPAIR	\$8,500,000	WASHINGTON	4 2025-2029
		PRESERVATION - BRIDGES			
I 64	0.9 MI W OF CH 11 TO JEFFERSON CO LINE Miles = 9.14	DESIGNED OVERLAY BRIDGE NEW DECK RAMP REPAIR RIP RAP	\$51,600,000	WASHINGTON	1 2025-2029
Roadway Information		REHABILITATION - PAVEMENTS		Structure Information	
	Pct NHS		ı	Str Number AADT	Truck Pct NHS
7.97 26,943 30	.6 Y			0950061 13,550 0950062 13,550	29 Y 29 Y
I 64	0.9 MI W OF CH 11 TO JEFFERSON CO LINE (VARIOUS STRUCTURES)	BRIDGE JOINT REPLACE/REPAIR BRIDGE DECK OVERLAY BRIDGE DECK REPAIRS	\$1,900,000	WASHINGTON	1 2025-2029
	_	PRESERVATION - BRIDGES	1		

Route / Street	Location	Improvements	Est. Cost	County		MYI	P Years
		TAMP Category				Past	Current
I 70	MISSISSIPPI RIVER AT BROOKLYN	BRIDGE JOINT REPLACE/REPAIR	\$1,200,000	ST. CLAIR		2	2025-2029
	MISSOURI LEAD AGENCY; ILLINOIS' SHARE OF THE COST.						
		PRESERVATION - BRIDGES					
I 70	MADISON CO LINE TO 0.3 MI W OF SUGAR LOAF RD Miles = 7.80	DESIGNED OVERLAY RAMP REPAIR BRIDGE NEW DECK BRIDGE REPAIR BRIDGE SUPERSTRUCTURE REPLACE CULVERT REPAIR WING WALL REPAIR MISCELLANEOUS SCOUR MITIGATION	\$55,900,000	BOND		8	2025-2029
Roadway Informati	ion	REHABILITATION - PAVEMENTS		Structure In	formation		
Miles AADT	Truck Pct NHS			Str Number			ct NHS
6.39 26,076	38.3 Y			0030015	1,300	10	N
				0030003 0030004	13,400 13,400	40 40	Y
I 70	MADISON CO LINE TO 0.3 MI W OF SUGAR LOAF RD (VARIOUS STRUCTURES)	BRIDGE DECK OVERLAY BRIDGE JOINT REPLACE/REPAIR BRIDGE PAINTING BRIDGE DECK SEALING BRIDGE REPAIR SCOUR MITIGATION PRESERVATION - BRIDGES	\$5,000,000	BOND		7	2025-2029

Route / Street	Location	Improvements	Est. Cost	County	MYP Years
	•	TAMP Category			Past Current
I 255 US 50 ILL 3	0.5 MI S OF ILL 3 IN COLUMBIA TO ILL 3 IN DUPO Miles = 8.50	DESIGNED OVERLAY RAMP REPAIR MISCELLANEOUS	\$45,300,000	MONROE ST. CLAIR	4 2025-2029
Roadway Information		REHABILITATION - PAVEMENTS			
Miles AADT Truck I 1.40 53,391 11.	Pct NHS 0 Y				
2.82 43,129 12.	4 Y				
I 255 US 50 ILL 3	0.5 MI S OF ILL 3 IN COLUMBIA TO ILL 3 IN DUPO (VARIOUS STRUCTURES)	BRIDGE DECK OVERLAY BRIDGE JOINT REPLACE/REPAIR BRIDGE REPAIR BRIDGE DECK REPAIRS	\$15,200,000	MONROE ST. CLAIR	2 2025-2029
		PRESERVATION - BRIDGES			
I 255 US 50	0.5 MI S OF ILL 3 IN DUPO TO 0.2 MI N OF ILL 157 IN CAHOKIA HEIGHTS Miles = 4.99	DESIGNED OVERLAY RAMP REPAIR	\$30,000,000	ST. CLAIR	5 2025-2029
Roadway Information		REHABILITATION - PAVEMENTS			
Miles         AADT         Truck I           3.08         34,472         16.	P <u>ct NHS</u> 5 Y				
I 255 US 50	0.5 MI S OF ILL 3 IN DUPO TO 0.2 MI N OF ILL 157 IN CAHOKIA HEIGHTS (VARIOUS STRUCTURES)	BRIDGE DECK OVERLAY BRIDGE JOINT REPLACE/REPAIR BRIDGE PAINTING BRIDGE DECK REPAIRS BRIDGE REPAIR	\$13,000,000	ST. CLAIR	5 2025-2029
		PRESERVATION - BRIDGES			

Route / Street	Location	Improvements	Est. Cost	County	MYP Years
•		TAMP Category			Past Current
	PRAIRIE DUPONT CREEK & BLUE WATERS 0.5 MI W OF ILL 157 IN CAHOKIA HEIGHTS	BRIDGE DECK OVERLAY BRIDGE PAINTING BRIDGE REPAIR	\$10,500,000	ST. CLAIR	4 2025-2029
		PRESERVATION - BRIDGES			
	0.2 MI N OF ILL 157 TO ILL 15 IN CAHOKIA HEIGHTS Miles = 7.44	DESIGNED OVERLAY BRIDGE REPAIR RAMP REPAIR	\$45,000,000	ST. CLAIR	8 2024
Roadway InformationMilesAADTTruck F3.5142,08016.8	P <u>ct NHS</u> B Y	REHABILITATION - PAVEMENTS			
	0.2 MI N OF ILL 157 TO ILL 15 IN CAHOKIA HEIGHTS (VARIOUS STRUCTURES)	BRIDGE DECK OVERLAY BRIDGE JOINT REPLACE/REPAIR BRIDGE PAINTING BRIDGE REPAIR	\$29,300,000	ST. CLAIR	5 <b>2024</b>
		PRESERVATION - BRIDGES			
I 255 US 50	AT ILL 15 IN CAHOKIA HEIGHTS	LIGHTING	\$635,000	ST. CLAIR	2 2024
		MISCELLANEOUS IMPROVEMENTS			
I 255	AT I-64 IN CASEYVILLE	LIGHTING	\$740,000	ST. CLAIR	2 2024
		MISCELLANEOUS IMPROVEMENTS			

Route / Street	Location	Improvements	Est. Cost	County	MYP Years
•	•	TAMP Category			Past Current
I 270	MISSISSIPPI RIVER BRIDGE	CONSTRUCTION ENGINEERING	\$1,500,000	MADISON	6 <b>2024</b>
	ILLINOIS LEAD AGENCY; MISSOURI AND ILLINOIS WILL SHA	ARE COST.			
		RECONSTRUCTION - BRIDGES			
I 270	CHAIN OF ROCKS CANAL IN MADISON	BRIDGE DECK SEALING	\$200,000	MADISON	6 2024
		PRESERVATION - BRIDGES	]		
I 270	CHAIN OF ROCKS CANAL IN GRANITE CITY TO 0.1 MI E OF ST. THOMAS RD	INTERCHANGE RECONSTRUCTION	\$20,000,000	MADISON	5 2025-2029
	DATA DRIVEN DECISIONS PROJECT				
		RECONSTRUCTION - PAVEMENTS	]		
I 270	CHAIN OF ROCKS CANAL IN GRANITE CITY TO 0.1 MI E OF ST. THOMAS RD Miles = 1.15 DATA DRIVEN DECISIONS PROJECT	PAVEMENT REPLACEMENT	\$37,400,000	MADISON	1 2025-2029
		RECONSTRUCTION - PAVEMENTS			
I 270	CHAIN OF ROCKS CANAL IN GRANITE CITY TO 0.1 MI E OF ST. THOMAS RD Miles = 0.01 DATA DRIVEN DECISIONS PROJECT	ADDITIONAL LANES	\$10,000,000	MADISON	1 2025-2029
		RECONSTRUCTION - PAVEMENTS			

Route / Street	Location	Improvements	Est. Cost	County	MYP Years
		TAMP Category			Past Current
I 270	ILL 3 IN GRANITE CITY & ST. THOMAS RD	BRIDGE REPLACEMENT BRIDGE SUPERSTRUCTURE REPLACE	\$33,000,000	MADISON	1 2025-2029
	DATA DRIVEN DECISIONS PROJECT				
		RECONSTRUCTION - BRIDGES		Structure Information	
				<u>Str Number AADT</u> 0600038 23,300	Truck Pct NHS 21 Y
				0600038 23,300	21 Y
				0600039 23,300	21 Y
				0600040 23,300	21 Y
I 270	CHAIN OF ROCKS CANAL IN GRANITE CITY TO 0.1 MI E OF ST. THOMAS RD	LAND ACQUISITION	\$1,000,000	MADISON	5 2025-2029
	DATA DRIVEN DECISIONS PROJECT				
		RECONSTRUCTION - PAVEMENTS			
I 270	CHAIN OF ROCKS CANAL IN GRANITE CITY TO 0.1 MI E OF ST. THOMAS RD	UTILITY ADJUSTMENT	\$500,000	MADISON	5 2025-2029
	DATA DRIVEN DECISIONS PROJECT				
		RECONSTRUCTION - PAVEMENTS			
		RECONSTRUCTION - PAVEIMENTS			
I 270	0.2 MI E OF ILL 111 IN PONTOON BEACH TO 0.5 MI E	DESIGNED OVERLAY	\$68,500,000	MADISON	2 2025-2029
1 270	OF 1-55/70	BRIDGE REPLACEMENT	φ00,300,000	WADISON	2 2025-2029
	Miles = 12.37	RAMP REPAIR			
		SIGN MAINTENANCE			
	POTENTIAL INNOVATIVE PROJECT DELIVERY METHOD PR	OJECT			
Roadway Information		REHABILITATION - PAVEMENTS		Structure Information	T   D   NII:
Miles AADT Tr 8.85 44,684	ruck Pct NHS 21.0 Y			<u>Str Number AADT</u> 0600175 800	Truck Pct NHS 5 N
	21.U I			000 6710000	J N

Route / Street	Location	Improvements	Est. Cost	County	MYP Years
		TAMP Category		•	Past Current
I 270	0.2 MI E OF ILL 111 IN PONTOON BEACH TO 0.5 MI E OF I-55/70 (VARIOUS STRUCTURES)  POTENTIAL INNOVATIVE PROJECT DELIVERY METHOD PR	BRIDGE DECK OVERLAY BRIDGE JOINT REPLACE/REPAIR BRIDGE REPAIR BRIDGE DECK REPAIRS BRIDGE PAINTING BRIDGE DECK SEALING	\$15,200,000	MADISON	2 2025-2029
		PRESERVATION - BRIDGES			
I 270	0.2 MI E OF ILL 111 IN PONTOON BEACH TO 0.5 MI E OF I-55/70	P.E. (PHASE I) P.E. (PHASE II)	\$3,000,000	MADISON	2 2024
		REHABILITATION - PAVEMENTS			
US 40	E OF FORMOSA RD IN TROY TO BETHANY DR Miles = 2.90	ADDITIONAL LANES INTERSECTION RECONSTN BI-DIRECT LEFT TURN LANE	\$40,000,000	MADISON	5 2025-2029
		INITIAL CONSTRUCTION - PAVEMENTS			
US 40	E OF FORMOSA RD IN TROY TO BETHANY DR	P.E. (PHASE II)	\$2,000,000	MADISON	5 2025-2029
		INITIAL CONSTRUCTION - PAVEMENTS			

MYP Years	County	Est. Cost	Improvements	Location	Route / Street
Past Current			TAMP Category		
5 2025-2029	MADISON	\$2,000,000	LAND ACQUISITION	E OF FORMOSA RD IN TROY TO BETHANY DR	US 40
			INITIAL CONSTRUCTION - PAVEMENTS		
5 2025-2029	MADISON	\$2,000,000	UTILITY ADJUSTMENT	E OF FORMOSA RD IN TROY TO BETHANY DR	US 40 E OF
			INITIAL CONSTRUCTION - PAVEMENTS		
5 2025-2029	MADISON	\$2,000,000	CONSTRUCTION ENGINEERING	E OF FORMOSA RD IN TROY TO BETHANY DR	US 40 E OF FORMOSA RD IN TROY TO BETH
			INITIAL CONSTRUCTION - PAVEMENTS		
9 2025-2029	CLINTON	\$6,000,000	DESIGNED OVERLAY STANDARD OVERLAY ADA IMPROVEMENTS	11TH ST IN CARLYLE TO MCNAIR CAMPGROUND RD & HUEY RD TO SHATTUC RD Miles = 6.91	•
			REHABILITATION - PAVEMENTS		Roadway Information
				o <u>rt NHS</u> D Y	Miles AADT Truck P 1.80 6,465 12.0
					5.11 4,240 17.4
6 2025-2029	CLINTON	\$400,000	BRIDGE JOINT REPLACE/REPAIR	KASKASKIA RIVER 0.1 MI E OF 1ST ST IN CARLYLE	US 50
			PRESERVATION - BRIDGES		
	CLINTON	\$400,000			

Route / Street	Location	Improvements	Est. Cost	County	MYP Years
	•	TAMP Category			Past Current
US 50	11TH ST IN CARLYLE TO SHATTUC RD	LAND ACQUISITION	\$220,000	CLINTON	8 2025-2029
		REHABILITATION - PAVEMENTS			
US 50	MCNAIR CAMPGROUND RD TO HUEY RD Miles = 2.56	PAVEMENT REPLACEMENT	\$13,000,000	CLINTON	5 2025-2029
		RECONSTRUCTION - PAVEMENTS			
US 50	PRAIRIE BRANCH CREEK 1.3 MI E OF HUEY RD	CULVERT REPLACEMENT	\$200,000	CLINTON	3 2025-2029
		MISCELLANEOUS IMPROVEMENTS			
US 50	TRIB TURKEY CREEK 1 MI E OF ODIN	CULVERT REPLACEMENT	\$1,500,000	MARION	5 2025-2029
		RECONSTRUCTION - BRIDGES		Structure Information Str Number AADT	Truck Pct NHS
				0612008 6,300	14 Y
US 50	TRIB TURKEY CREEK 1 MI E OF ODIN	LAND ACQUISITION	\$50,000	MARION	5 2025-2029
		RECONSTRUCTION - BRIDGES			
US 50	TRIB TURKEY CREEK 1 MI E OF ODIN	UTILITY ADJUSTMENT	\$50,000	MARION	5 2025-2029
		RECONSTRUCTION - BRIDGES			

Route / Street	Location	Improvements	Est. Cost	County	MYP Years
		TAMP Category			Past Current
US 51	LOUSE RUN 7.5 MI S OF FAYETTE CO LINE	BRIDGE REPLACEMENT	\$6,900,000	MARION	11 2025-2029
	BRIDGE BUNDLING PROJECT				
	BNB 32 BONDEING / NGOZO/	RECONSTRUCTION - BRIDGES		Structure Information	
				Str Number AADT	Truck Pct NHS
				0610003 2,800	18 Y
US 51	LOUSE RUN 7.5 MI S OF FAYETTE CO LINE	LAND ACQUISITION	\$50,000	MARION	5 2025-2029
	BRIDGE BUNDLING PROJECT				
		RECONSTRUCTION - BRIDGES			
	LOUISE BUILT SAME OF FAVETTE OF UNIT	LITH IT (AD HIGTMENT	<b>#</b> 50.000	MARION	5 0005 0000
US 51	LOUSE RUN 7.5 MI S OF FAYETTE CO LINE	UTILITY ADJUSTMENT	\$50,000	MARION	5 2025-2029
	BRIDGE BUNDLING PROJECT				
		RECONSTRUCTION - BRIDGES	]		
	MISSISSIPPLENTED (CLARK PRIPOS) IN ALTON	DDIDGE DECK SEALING	#300 000	MADISON	4 2025 2020
US 67	MISSISSIPPI RIVER (CLARK BRIDGE) IN ALTON	BRIDGE DECK SEALING	\$300,000	MADISON	4 2025-2029
	ILLINOIS LEAD AGENCY; MISSOURI AND ILLINOIS WILL SHA	ARE COST EQUALLY.			
		PRESERVATION - BRIDGES			
US 67	0.5 MI N OF FULKERSON DR TO CRYSTAL LAKE RD IN	PAVEMENT REPLACEMENT	\$33,300,000	JERSEY	4 2025-2029
	JERSEYVILLE Miles = 5.20	ADA IMPROVEMENTS			
		RECONSTRUCTION - PAVEMENTS			
			ı		

Route / Street	Location	Improvements	Est. Cost	County	MYP Years
		TAMP Category			Past Current
US 67	MACOUPIN CREEK 4.8 MI S OF JCT ILL 108	BRIDGE REPLACEMENT	\$21,000,000	GREENE	5 2025-2029
		RECONSTRUCTION - BRIDGES		Structure Information Str Number AADT 0310022 4,650	Truck Pct NHS 16 Y
US 67	MACOUPIN CREEK 4.8 MI S OF JCT ILL 108	LAND ACQUISITION	\$1,000,000	GREENE	5 2025-2029
		RECONSTRUCTION - BRIDGES			
US 67	MACOUPIN CREEK 4.8 MI S OF JCT ILL 108	UTILITY ADJUSTMENT	\$1,000,000	GREENE	5 2025-2029
		RECONSTRUCTION - BRIDGES			
US 67	MACOUPIN CREEK 4.8 MI S OF JCT ILL 108	CONSTRUCTION ENGINEERING	\$1,000,000	GREENE	5 2025-2029
		RECONSTRUCTION - BRIDGES			

Route / Street	Location	Improvements	Est. Cost	County	MYP Years
		TAMP Category		•	Past Current
US 67	APPLE CREEK OVERFLOW 3.5 MI S OF WHITE HALL	BRIDGE REPLACEMENT	\$32,000,000	GREENE	5 2025-2029
	ILLINOIS SPECIAL BRIDGE PROGRAM PROJECT.				
		RECONSTRUCTION - BRIDGES		Structure Information	
				<u>Str Number AADT</u> 0310030 3,150	Truck Pct NHS 15 Y
				0310031 3,150	15 Y
US 67	APPLE CREEK OVERFLOW 3.5 MI S OF WHITE HALL	CONSTRUCTION ENGINEERING	\$1,500,000	GREENE	5 2025-2029
	ILLINOIS SPECIAL BRIDGE PROGRAM PROJECT.				
		RECONSTRUCTION - BRIDGES			
ILL 3	NEW POAG RD IN HARTFORD TO INDUSTRIAL DR IN GRANITE CITY Miles = 4.50	PAVEMENT REPLACEMENT ADA IMPROVEMENTS	\$54,000,000	MADISON	5 2025-2029
		DESCRIPTION DAYENERITO			
		RECONSTRUCTION - PAVEMENTS			
ILL 3	NEW POAG RD IN HARTFORD TO INDUSTRIAL DR IN GRANITE CITY	P.E. (PHASE I) P.E. (PHASE II)	\$1,500,000	MADISON	2 2024
		RECONSTRUCTION - PAVEMENTS			
ILL 3	NEW POAG RD IN HARTFORD TO INDUSTRIAL DR IN GRANITE CITY	LAND ACQUISITION	\$3,000,000	MADISON	5 2025-2029
		RECONSTRUCTION - PAVEMENTS			

Location	Improvements	Est. Cost	County	MYP Years
	TAMP Category			Past Current
NEW POAG RD IN HARTFORD TO INDUSTRIAL DR IN GRANITE CITY	UTILITY ADJUSTMENT	\$5,000,000	MADISON	5 2025-2029
	RECONSTRUCTION - PAVEMENTS			
NEW POAG RD IN HARTFORD TO INDUSTRIAL DR IN GRANITE CITY	CONSTRUCTION ENGINEERING	\$2,000,000	MADISON	5 2025-2029
	RECONSTRUCTION - PAVEMENTS			
RR YARD AT ARMY DEPOT 0.2 MI S OF NIEDRINGHAUS AVE IN GRANITE CITY	BRIDGE SUPERSTRUCTURE REPLACE	\$24,500,000	MADISON	4 2025-2029
ILLINOIS SPECIAL BRIDGE PROGRAM PROJECT.				
	REHABILITATION - BRIDGES		Structure Information	Towards Data NUIC
			0600202 11,700	Truck Pct NHS 17 Y
RR YARD AT ARMY DEPOT 0.2 MI S OF NIEDRINGHAUS AVE IN GRANITE CITY	LAND ACQUISITION	\$500,000	MADISON	4 2024
ILLINOIS SPECIAL BRIDGE PROGRAM PROJECT.				
	REHABILITATION - BRIDGES			
RR YARD AT ARMY DEPOT 0.2 MI S OF NIEDRINGHAUS AVE IN GRANITE CITY	UTILITY ADJUSTMENT	\$500,000	MADISON	4 2024
ILLINOIS SPECIAL BRIDGE PROGRAM PROJECT.				
	REHABILITATION - BRIDGES			
	NEW POAG RD IN HARTFORD TO INDUSTRIAL DR IN GRANITE CITY  NEW POAG RD IN HARTFORD TO INDUSTRIAL DR IN GRANITE CITY  RR YARD AT ARMY DEPOT 0.2 MI S OF NIEDRINGHAUS AVE IN GRANITE CITY  ILLINOIS SPECIAL BRIDGE PROGRAM PROJECT.  RR YARD AT ARMY DEPOT 0.2 MI S OF NIEDRINGHAUS AVE IN GRANITE CITY  ILLINOIS SPECIAL BRIDGE PROGRAM PROJECT.  RR YARD AT ARMY DEPOT 0.2 MI S OF NIEDRINGHAUS AVE IN GRANITE CITY	NEW POAG RD IN HARTFORD TO INDUSTRIAL DR IN GRANITE CITY  RECONSTRUCTION - PAVEMENTS  NEW POAG RD IN HARTFORD TO INDUSTRIAL DR IN GRANITE CITY  RECONSTRUCTION ENGINEERING  RECONSTRUCTION ENGINEERING  RECONSTRUCTION ENGINEERING  RECONSTRUCTION - PAVEMENTS  BRIDGE SUPERSTRUCTURE REPLACE  BRIDGE SUPERSTRUCTURE REPLACE  REHABILITATION - BRIDGES  RR YARD AT ARMY DEPOT 0.2 MI S OF NIEDRINGHAUS AVE IN GRANITE CITY  ILLINOIS SPECIAL BRIDGE PROGRAM PROJECT.  REHABILITATION - BRIDGES  RR YARD AT ARMY DEPOT 0.2 MI S OF NIEDRINGHAUS AVE IN GRANITE CITY  ILLINOIS SPECIAL BRIDGE PROGRAM PROJECT.  UTILITY ADJUSTMENT  UTILITY ADJUSTMENT	NEW POAG RD IN HARTFORD TO INDUSTRIAL DR IN GRANITE CITY  RECONSTRUCTION - PAVEMENTS  RELABILITATION - PAVEMENTS  PRIVATE REPLACE  \$24,500,000  REPLABBILITATION - BRIDGES  REPLABBILITATION - BRIDGES	NEW POAG RD IN HARTFORD TO INDUSTRIAL DR IN GRANITE CITY  RECONSTRUCTION - PAVEMENTS  RECONSTRUCTION ENGINEERING S2,000,000 MADISON  RECONSTRUCTION - PAVEMENTS  REPLACE S24,500,000 MADISON  MADISON  RECONSTRUCTION - PAVEMENTS  STRUCTURE REPLACE STRUCTURE REPLACE STRUCTURE REPLACE STRUCTURE INFORMATION SIX Number ADIT 0600202 11.700  REPLACE REPLACE STRUCTURE REPLACE STR

Route / Street	Location	Improvements	Est. Cost	County	MYP Years
	•	TAMP Category		•	Past Current
ILL 3	RR YARD AT ARMY DEPOT 0.2 MI S OF NIEDRINGHAUS AVE IN GRANITE CITY	CONSTRUCTION ENGINEERING	\$2,000,000	MADISON	4 2025-2029
	ILLINOIS SPECIAL BRIDGE PROGRAM PROJECT.				
		REHABILITATION - BRIDGES			
ILL 3 RELOCATION	0.1 MI S OF RIVER PARK CONNECTOR TO 0.1 MI S OF TRENDLEY AVE CONNECTOR IN EAST ST LOUIS Miles = 0.64	NEW CONSTRUCTION BRIDGE (NEW) GRADING PAVING DRAINAGE RETAINING WALL SIGNING (NEW)	\$95,000,000	ST. CLAIR	5 2025-2029
		INITIAL CONSTRUCTION - PAVEMENTS			
ILL 3 RELOCATION	0.1 MI S OF RIVER PARK CONNECTOR TO 0.1 MI S OF TRENDLEY AVE CONNECTOR IN EAST ST LOUIS Miles = 0.64	NEW CONSTRUCTION BRIDGE (NEW) GRADING PAVING DRAINAGE	\$75,000,000	ST. CLAIR	1 2025-2029
	DATA DRIVEN DECISIONS PROJECT	INITIAL CONSTRUCTION - PAVEMENTS			
ILL 3 RELOCATION	0.1 MI S OF RIVER PARK CONNECTOR TO 0.1 MI S OF TRENDLEY AVE CONNECTOR IN EAST ST LOUIS	LAND ACQUISITION	\$1,500,000	ST. CLAIR	5 2025-2029
		INITIAL CONSTRUCTION - PAVEMENTS			

Route / Street	Location	Improvements	Est. Cost	County	MYP Years
		TAMP Category			Past Current
ILL 3 RELOCATION	0.1 MI S OF RIVER PARK CONNECTOR TO 0.1 MI S OF TRENDLEY AVE CONNECTOR IN EAST ST LOUIS	UTILITY ADJUSTMENT	\$1,500,000	ST. CLAIR	5 2025-2029
		INITIAL CONSTRUCTION - PAVEMENTS			
ILL 3 RELOCATION	0.1 MI S OF RIVER PARK CONNECTOR TO 0.1 MI S OF TRENDLEY AVE CONNECTOR IN EAST ST LOUIS	CONSTRUCTION ENGINEERING	\$2,500,000	ST. CLAIR	5 2025-2029
		INITIAL CONSTRUCTION - PAVEMENTS			
ILL 3 RELOCATION	0.1 MI S OF TRENDLEY AVE CONNECTOR IN EAST ST LOUIS TO MONSANTO AVE IN SAUGET Miles = 1.38	NEW CONSTRUCTION PAVING GRADING BRIDGE (NEW)	\$68,000,000	ST. CLAIR	5 2025-2029
		INITIAL CONSTRUCTION - PAVEMENTS			
ILL 3 RELOCATION	0.1 MI S OF TRENDLEY AVE CONNECTOR IN EAST ST LOUIS TO MONSANTO AVE IN SAUGET Miles = 1.38	NEW CONSTRUCTION PAVING GRADING BRIDGE (NEW)	\$45,000,000	ST. CLAIR	1 2025-2029
		INITIAL CONSTRUCTION - PAVEMENTS			

Route / Street	Location	Improvements	Est. Cost	County	MYP Years
		TAMP Category			Past Current
ILL 3 RELOCATION	0.1 MI S OF TRENDLEY AVE CONNECTOR IN EAST ST LOUIS TO MONSANTO AVE IN SAUGET	LAND ACQUISITION	\$10,000,000	ST. CLAIR	5 2025-2029
		INITIAL CONSTRUCTION - PAVEMENTS			
ILL 3 RELOCATION	0.1 MI S OF TRENDLEY AVE CONNECTOR IN EAST ST LOUIS TO MONSANTO AVE IN SAUGET	UTILITY ADJUSTMENT	\$5,000,000	ST. CLAIR	5 2025-2029
		INITIAL CONSTRUCTION - PAVEMENTS			
ILL 3 RELOCATION	0.1 MI S OF TRENDLEY AVE CONNECTOR IN EAST ST LOUIS TO MONSANTO AVE IN SAUGET	CONSTRUCTION ENGINEERING	\$2,000,000	ST. CLAIR	5 2025-2029
		INITIAL CONSTRUCTION - PAVEMENTS			
ILL 3 ILL 150 ILL 4	ILL 3: MONROE CO LINE TO JACKSON CO LINE; ILL 150: MISSISSIPPI RIVER IN CHESTER TO PERRY CO LINE	PATCHING	\$1,000,000	RANDOLPH	2 2024
		MAINTENANCE - PAVEMENTS			
ILL 3	HORSE CREEK OVERFLOW 2.6 MI S OF RED BUD	BRIDGE NEW DECK BRIDGE WIDENING	\$2,000,000	RANDOLPH	2 2025-2029
		REHABILITATION - BRIDGES		Structure Information Str Number AADT 0790002 4,750	Truck Pct NHS 10 Y

Route / Street	Location	Improvements	Est. Cost	County	MYP Years
		TAMP Category			Past Current
ILL 3 STATE ST	HOLMES ST: NW OF SWANWICK ST TO STATE ST; SWANWICK ST: HOLMES ST TO STACEY ST; STACEY ST: SWANWICK ST TO STATE ST IN CHESTER Miles = 0.17	PAVEMENT REPLACEMENT INTERSECTION RECONSTN ADA IMPROVEMENTS	\$2,000,000	RANDOLPH	5 2025-2029
		RECONSTRUCTION - PAVEMENTS			
ILL 3 ILL 150 STATE ST	ILL 3 (OPDYKE ST) TO MURPHYSBORO RD IN CHESTER Miles = 0.96	PAVEMENT REPLACEMENT ADA IMPROVEMENTS	\$10,000,000	RANDOLPH	7 2025-2029
		RECONSTRUCTION - PAVEMENTS			
ILL 3 ILL 150 STATE ST	ILL 3 (OPDYKE ST) TO MURPHYSBORO RD IN CHESTER	LAND ACQUISITION	\$200,000	RANDOLPH	7 2025-2029
		RECONSTRUCTION - PAVEMENTS			
ILL 3 ILL 150 STATE ST	ILL 3 (OPDYKE ST) TO MURPHYSBORO RD IN CHESTER	UTILITY ADJUSTMENT	\$200,000	RANDOLPH	7 2025-2029
		RECONSTRUCTION - PAVEMENTS			

Route / Street	Location	Improvements	Est. Cost	County	MYP Years
		TAMP Category			Past Current
ILL 3	ILL 150 TO CROSBY ST IN CHESTER Miles = 0.35	PAVEMENT REPLACEMENT ADA IMPROVEMENTS	\$5,000,000	RANDOLPH	5 2025-2029
		RECONSTRUCTION - PAVEMENTS			
ILL 3	ILL 150 TO CROSBY ST IN CHESTER	LAND ACQUISITION	\$100,000	RANDOLPH	5 2025-2029
		RECONSTRUCTION - PAVEMENTS			
ILL 3	ILL 150 TO CROSBY ST IN CHESTER	UTILITY ADJUSTMENT	\$100,000	RANDOLPH	5 2025-2029
		RECONSTRUCTION - PAVEMENTS			
ILL 3	CROSBY ST TO RIVERVIEW BLVD IN CHESTER Miles = 0.92	PAVEMENT REPLACEMENT	\$7,000,000	RANDOLPH	5 2025-2029
		RECONSTRUCTION - PAVEMENTS			

Route / Street	Location	Improvements	Est. Cost	County	MYP Years
	•	TAMP Category		•	Past Current
ILL 3	RIVERVIEW BLVD IN CHESTER TO 0.1 MI S OF WATER ST Miles = 1.56	PAVEMENT REPLACEMENT	\$11,000,000	RANDOLPH	7 2025-2029
		RECONSTRUCTION - PAVEMENTS			
ILL 3	RIVERVIEW BLVD IN CHESTER TO 0.1 MI S OF WATER ST	LAND ACQUISITION	\$100,000	RANDOLPH	6 2025-2029
		RECONSTRUCTION - PAVEMENTS			
ILL 3	RIVERVIEW BLVD IN CHESTER TO 0.1 MI S OF WATER ST	UTILITY ADJUSTMENT	\$100,000	RANDOLPH	6 2025-2029
		RECONSTRUCTION - PAVEMENTS			
ILL 3	0.1 MI S OF WATER ST TO PLEASANT RIDGE RD Miles = 1.04	PAVEMENT REPLACEMENT	\$7,000,000	RANDOLPH	5 2025-2029
		RECONSTRUCTION - PAVEMENTS			

Route / Street	Location	Improvements	Est. Cost	County	MYP Years
		TAMP Category			Past Current
ILL 3	PLEASANT RIDGE RD TO 1 MI S Miles = 1.00	PAVEMENT REPLACEMENT	\$6,300,000	RANDOLPH	5 2025-2029
		RECONSTRUCTION - PAVEMENTS			
ILL 3	1 MI S OF PLEASANT RIDGE RD TO JACKSON CO LINE Miles = 5.52	PAVEMENT REPLACEMENT	\$32,000,000	RANDOLPH	5 2025-2029
		RECONSTRUCTION - PAVEMENTS			
ILL 3	ILL 150 IN CHESTER TO JACKSON CO LINE	LAND ACQUISITION	\$2,000,000	RANDOLPH	5 2025-2029
		RECONSTRUCTION - PAVEMENTS			
ILL 3	ILL 150 IN CHESTER TO JACKSON CO LINE	UTILITY ADJUSTMENT	\$2,000,000	RANDOLPH	5 2025-2029
		RECONSTRUCTION - PAVEMENTS			
ILL 4	0.3 MI S OF I-55 TO 0.3 MI N OF ILL 143	SMART OVERLAY	\$4,100,000	MADISON	1 2024
		MAINTENANCE - PAVEMENTS			

Route / Street	Location	Improvements	Est. Cost	County	MYP Years
		TAMP Category			Past Current
ILL 4	0.3 MI S OF I-55 TO 0.3 MI S OF ILL 140 Miles = 2.97	DESIGNED OVERLAY NEW SHOULDERS DRAINAGE	\$16,000,000	MADISON	3 2025-2029
Roadway Information		REHABILITATION - PAVEMENTS			
<u>Miles AADT Truck</u> 2.97 3,335 17	Pct NHS 7.4 Y		'		
ILL 4	0.3 MI S OF I-55 TO 0.3 MI S OF ILL 140	LAND ACQUISITION	\$1,000,000	MADISON	2 2025-2029
	REHABILITATION - PAVEMENTS				
ILL 4	0.3 MI S OF I-55 TO 0.3 MI S OF ILL 140	UTILITY ADJUSTMENT	\$3,000,000	MADISON	2 2025-2029
		REHABILITATION - PAVEMENTS			
ILL 4	0.3 MI S OF ILL 140 TO 0.3 MI S OF ILL 143 Miles = 7.04	DESIGNED OVERLAY NEW SHOULDERS DRAINAGE	\$33,000,000	MADISON	5 2025-2029
Roadway Information		REHABILITATION - PAVEMENTS			
Miles AADT Truck 7.04 3,800 17	Pct NHS 7.0 Y				
ILL 4	MADISON CO LINE TO CENTER ST IN LEBANON Miles = 3.51	DESIGNED OVERLAY ADA IMPROVEMENTS	\$4,100,000	ST. CLAIR	5 2025-2029
Roadway Information Miles AADT Truck 3.51 5,938 20	Pct NHS .3 Y	REHABILITATION - PAVEMENTS			

Route / Street	Location	Improvements	Est. Cost	County	MYP Yea	
		TAMP Category			Past Cur	rrent
ILL 4	AT US 50 S JCT IN LEBANON	LAND ACQUISITION	\$150,000	ST. CLAIR	1 20	)24
		MISCELLANEOUS IMPROVEMENTS				
ILL 4	AT US 50 S JCT IN LEBANON	UTILITY ADJUSTMENT	\$50,000	ST. CLAIR	1 20	)24
		MISCELLANEOUS IMPROVEMENTS				
	MASCOUTAH PLAZA DR IN MASCOUTAH TO ILL 15 IN FAYETTEVILLE Miles = 8.43	DESIGNED OVERLAY ADA IMPROVEMENTS	\$12,100,000	ST. CLAIR	2 2025-	-2029
Roadway Information		REHABILITATION - PAVEMENTS				
Miles         AADT         Truck F           8.43         3,387         10.6	Pot NHS 6 N					
	ILL 15 IN ST. LIBORY TO ILL 13 IN MARISSA Miles = 8.37	DESIGNED OVERLAY	\$8,000,000	ST. CLAIR	5 2025-	-2029
Roadway Information Miles AADT Truck F 8.37 2,359 17.4	<del>Pct NHS</del> 4 N	REHABILITATION - PAVEMENTS				
	MIDDLE TRIB LITTLE MARY'S RIVER 3 MI S OF SPARTA	CULVERT REPLACEMENT	\$250,000	RANDOLPH	2 2025-	-2029
		MISCELLANEOUS IMPROVEMENTS				

Route / Street	Location	Improvements	Est. Cost	County	MYP Years
ILL 13	ILL 157 IN CAHOKIA HEIGHTS TO 23RD ST IN BELLEVILLE Miles = 5.88	TAMP Category  DESIGNED OVERLAY ADA IMPROVEMENTS	\$96,000,000	ST. CLAIR	Past   Current   5 2025-2029
Roadway Information Miles AADT Truck 5.88 6,242 6.	Pct NHS 3 N	REHABILITATION - PAVEMENTS			
ILL 13	ILL 157 IN CAHOKIA HEIGHTS TO 23RD ST IN BELLEVILLE	LAND ACQUISITION	\$10,000,000	ST. CLAIR	5 2025-2029
		REHABILITATION - PAVEMENTS			
ILL 13	ILL 157 IN CAHOKIA HEIGHTS TO 23RD ST IN BELLEVILLE	UTILITY ADJUSTMENT	\$6,000,000	ST. CLAIR	5 2025-2029
		REHABILITATION - PAVEMENTS			
ILL 13	ILL 157 IN CAHOKIA HEIGHTS TO 23RD ST IN BELLEVILLE	CONSTRUCTION ENGINEERING	\$4,000,000	ST. CLAIR	5 2025-2029
		REHABILITATION - PAVEMENTS			

Route / Street	Location	Improvements	Est. Cost	County	MYP Years
•		TAMP Category		•	Past Current
ILL 15 ILL 4	KASKASKIA RIVER 0.2 MI E OF JCT ILL 4 IN FAYETTEVILLE	BRIDGE REPLACEMENT	\$62,000,000	ST. CLAIR	5 2025-2029
	POTENTIAL INNOVATIVE PROJECT DELIVERY METHOD PR	OJECT			
		RECONSTRUCTION - BRIDGES		Structure Information	
		RECONSTRUCTION - BRIDGES		Structure information Str Number AADT	Truck Pct NHS
				0820077 3,750	9 N
ILL 15 ILL 4	KASKASKIA RIVER 0.2 MI E OF JCT ILL 4 IN FAYETTEVILLE	P.E. (PHASE II)	\$3,000,000	ST. CLAIR	5 2025-2029
		RECONSTRUCTION - BRIDGES			
ILL 15 ILL 4	KASKASKIA RIVER 0.2 MI E OF JCT ILL 4 IN FAYETTEVILLE	LAND ACQUISITION	\$1,000,000	ST. CLAIR	5 2025-2029
		RECONSTRUCTION - BRIDGES			
ILL 15 ILL 4	KASKASKIA RIVER 0.2 MI E OF JCT ILL 4 IN FAYETTEVILLE	UTILITY ADJUSTMENT	\$1,000,000	ST. CLAIR	5 2025-2029
		RECONSTRUCTION - BRIDGES			

Route / Street	Location	Improvements	Est. Cost	County	MYP Years
		TAMP Category			Past Current
ILL 15 ILL 4	KASKASKIA RIVER 0.2 MI E OF JCT ILL 4 IN FAYETTEVILLE	CONSTRUCTION ENGINEERING	\$3,000,000	ST. CLAIR	5 2025-2029
		RECONSTRUCTION - BRIDGES			
ILL 15	NASHVILLE CREEK IN NASHVILLE	BRIDGE REPLACEMENT	\$2,500,000	WASHINGTON	8 2025-2029
		RECONSTRUCTION - BRIDGES		Structure Information           Str Number         AADT           0950009         3,700	Truck Pct NHS
ILL 15	NASHVILLE CREEK IN NASHVILLE	LAND ACQUISITION	\$50,000	WASHINGTON	8 2025-2029
		RECONSTRUCTION - BRIDGES			
ILL 15	NASHVILLE CREEK IN NASHVILLE	UTILITY ADJUSTMENT	\$50,000	WASHINGTON	8 2025-2029
		RECONSTRUCTION - BRIDGES			
ILL 16 ILL 100	JOE PAGE BRIDGE AT HARDIN Miles = 1.55	BRIDGE REPLACEMENT PAVEMENT REPLACEMENT	\$225,000,000	GREENE CALHOUN	5 2025-2029
		RECONSTRUCTION - BRIDGES		Structure Information Str Number AADT 0310001 2,500	Truck Pct NHS

Route / Street	Location	Improvements	Est. Cost	County	MYP Years
	•	TAMP Category		•	Past Current
ILL 16 ILL 100	JOE PAGE BRIDGE AT HARDIN	P.E. (PHASE II)	\$5,000,000	GREENE CALHOUN	5 2025-2029
		RECONSTRUCTION - BRIDGES			
ILL 16 ILL 100	JOE PAGE BRIDGE AT HARDIN	LAND ACQUISITION	\$2,000,000	GREENE CALHOUN	5 2025-2029
		RECONSTRUCTION - BRIDGES			
ILL 16 ILL 100	JOE PAGE BRIDGE AT HARDIN	UTILITY ADJUSTMENT	\$3,000,000	GREENE CALHOUN	5 2025-2029
		RECONSTRUCTION - BRIDGES			
ILL 16 ILL 100	JOE PAGE BRIDGE AT HARDIN	CONSTRUCTION ENGINEERING	\$10,000,000	GREENE CALHOUN	5 2025-2029
		RECONSTRUCTION - BRIDGES			

Rout	te / Street	Location	Improvements	Est. Cost	County	MY	P Years
•			TAMP Category		•	Pas	t Current
ILL 37		CHERRY ST IN KINMUNDY TO MADISON ST IN SALEM Miles = 11.50	DESIGNED OVERLAY ADA IMPROVEMENTS	\$13,000,000	MARION	5	2024
Miles		<u>Pct NHS</u>	REHABILITATION - PAVEMENTS				
11.03	2,113 8.8						
0.47	3,490 6.6	6 N					
ILL 37		ICC RR 4.5 MI N OF SALEM	BRIDGE JOINT REPLACE/REPAIR BRIDGE DECK REPAIRS BRIDGE DECK SEALING	\$400,000	MARION	1	2024
			PRESERVATION - BRIDGES				
ILL 100		OTTER CREEK TRIB 1.7 MI S OF JCT ILL 16	BRIDGE REPLACEMENT  RECONSTRUCTION - BRIDGES	\$3,200,000	JERSEY  Structure Information Str Number AADT	5 Truck	2025-2029 Pct NHS
					0420011 950	8	N
ILL 100		OTTER CREEK TRIB 1.7 MI S OF JCT ILL 16	LAND ACQUISITION	\$50,000	JERSEY	5	2025-2029
			RECONSTRUCTION - BRIDGES				
ILL 100		OTTER CREEK TRIB 1.7 MI S OF JCT ILL 16	UTILITY ADJUSTMENT	\$50,000	JERSEY	5	2025-2029
			RECONSTRUCTION - BRIDGES				

Route / Street	Location	Improvements	Est. Cost	County	MYP Years
		TAMP Category			Past Current
ILL 100 ILL 108	AT BRUSSELS FERRY & KAMPSVILLE FERRY	DREDGING RETAINING WALL MISCELLANEOUS	\$1,602,000	GREENE JERSEY	2 <b>2024</b>
		MISCELLANEOUS IMPROVEMENTS			
ILL 100 ILL 108	AT BRUSSELS FERRY & KAMPSVILLE FERRY	MISCELLANEOUS	\$2,181,000	GREENE JERSEY CALHOUN	1 2025-2029
		MISCELLANEOUS IMPROVEMENTS			
ILL 100	PIASA BIRD MONUMENT IN ALTON TO LOCKHAVEN RD	BIKEWAY	\$5,500,000	JERSEY MADISON	3 2025-2029
		MISCELLANEOUS IMPROVEMENTS			
ILL 111 ILL 3	ROGERS AVE & BLOOMER DR 1 MI N OF JCT ILL 111/140 IN ALTON	BRIDGE NEW DECK	\$9,700,000	MADISON	2 2025-2029
	ILLINOIS SPECIAL BRIDGE PROGRAM PROJECT.				
		REHABILITATION - BRIDGES		Structure Information Str Number AADT	Truck Pct NHS
				0600120 16,800	3 Y
ILL 111	POAG RD IN EDWARDSVILLE TO DENHAM DR IN PONTOON BEACH Miles = 0.88	PAVEMENT REPLACEMENT	\$15,500,000	MADISON	5 2025-2029
		RECONSTRUCTION - PAVEMENTS			

Route / Street	Location	Improvements	Est. Cost	County	MYP Years
		TAMP Category			Past Current
ILL 111	POAG RD IN EDWARDSVILLE TO DENHAM DR IN PONTOON BEACH	LAND ACQUISITION	\$1,000,000	MADISON	5 2025-2029
		RECONSTRUCTION - PAVEMENTS			
ILL 111	POAG RD IN EDWARDSVILLE TO DENHAM DR IN PONTOON BEACH	UTILITY ADJUSTMENT	\$1,000,000	MADISON	5 2025-2029
		RECONSTRUCTION - PAVEMENTS			
ILL 111	POAG RD IN EDWARDSVILLE TO DENHAM DR IN PONTOON BEACH	CONSTRUCTION ENGINEERING	\$1,000,000	MADISON	5 2025-2029
		RECONSTRUCTION - PAVEMENTS			
ILL 111	AT CHAIN OF ROCKS RD IN PONTOON BEACH	INTERSECTION RECONSTN	\$18,500,000	MADISON	5 2025-2029
		SAFETY			

Location	Improvements	Est. Cost	County	MYP Years
•	TAMP Category			Past Current
AT CHAIN OF ROCKS RD IN PONTOON BEACH	LAND ACQUISITION	\$2,000,000	MADISON	2 <b>2024</b>
	SAFETY	]		
NW & CNW RR & BIKE TRAIL 0.2 MI N OF ILL 162	BRIDGE DECK OVERLAY BRIDGE JOINT REPLACE/REPAIR	\$2,000,000	MADISON	2 2025-2029
ILLINOIS SPECIAL BRIDGE PROGRAM PROJECT.		1		
	PRESERVATION - BRIDGES			
NW & CNW RR & BIKE TRAIL 0.2 MI N OF ILL 162	BRIDGE SUBSTRUCTURE REHAB	\$200,000	MADISON	1 2025-2029
	REHABILITATION - BRIDGES		Structure Information Str Number AADT	Truck Pct NHS
			0600124 10,000	7 N
CAHOKIA CANAL 0.2 MI N OF I-55/70 INTCHG	BRIDGE REPLACEMENT	\$8,700,000	MADISON	7 <b>2024</b>
	RECONSTRUCTION - BRIDGES		Structure Information Str Number AADT	Truck Pct NHS
			0600127 2,050	10 N
CAHOKIA CANAL 0.2 MI N OF I-55/70 INTCHG	LAND ACQUISITION	\$50,000	MADISON	7 2024
	RECONSTRUCTION - BRIDGES			
	AT CHAIN OF ROCKS RD IN PONTOON BEACH  NW & CNW RR & BIKE TRAIL 0.2 MI N OF ILL 162  ILLINOIS SPECIAL BRIDGE PROGRAM PROJECT.  NW & CNW RR & BIKE TRAIL 0.2 MI N OF ILL 162  CAHOKIA CANAL 0.2 MI N OF I-55/70 INTCHG	AT CHAIN OF ROCKS RD IN PONTOON BEACH  SAFETY  NW & CNW RR & BIKE TRAIL 0.2 MI N OF ILL 162  BRIDGE DECK OVERLAY BRIDGE JOINT REPLACE/REPAIR  PRESERVATION - BRIDGES  NW & CNW RR & BIKE TRAIL 0.2 MI N OF ILL 162  BRIDGE SUBSTRUCTURE REHAB  REHABILITATION - BRIDGES  CAHOKIA CANAL 0.2 MI N OF I-55/70 INTCHG  BRIDGE REPLACEMENT  RECONSTRUCTION - BRIDGES  CAHOKIA CANAL 0.2 MI N OF I-55/70 INTCHG  LAND ACQUISITION	AT CHAIN OF ROCKS RD IN PONTOON BEACH  SAFETY  NW & CNW RR & BIKE TRAIL 0.2 MI N OF ILL 162  ILLINOIS SPECIAL BRIDGE PROGRAM PROJECT.  PRESERVATION - BRIDGES  NW & CNW RR & BIKE TRAIL 0.2 MI N OF ILL 162  BRIDGE SUBSTRUCTURE REHAB  \$2,000,000  REHABILITATION - BRIDGES  CAHOKIA CANAL 0.2 MI N OF I-55/70 INTCHG  RECONSTRUCTION - BRIDGES  CAHOKIA CANAL 0.2 MI N OF I-55/70 INTCHG  RECONSTRUCTION - BRIDGES  CAHOKIA CANAL 0.2 MI N OF I-55/70 INTCHG  LAND ACQUISITION \$50,000	AT CHAIN OF ROCKS RD IN PONTOON BEACH  SAFETY  NW & CNW RR & BIKE TRAIL 0.2 MI N OF ILL 162  ILLINOIS SPECIAL BRIDGE PROGRAM PROJECT.  PRESERVATION - BRIDGES  STructure Information SIR Number AADT 0600127 2,050  CAHOKIA CANAL 0.2 MI N OF I-55/70 INTCHG  LAND ACQUISITION \$50,000 MADISON  TAMP Category  \$2,000,000 MADISON  MADISON  MADISON  MADISON  STructure Information Sir Number AADT 0600127 2,050  CAHOKIA CANAL 0.2 MI N OF I-55/70 INTCHG  LAND ACQUISITION \$50,000 MADISON  STructure Information Sir Number AADT 0600127 2,050  CAHOKIA CANAL 0.2 MI N OF I-55/70 INTCHG  LAND ACQUISITION \$50,000 MADISON

Route / Street	Location	Improvements	Est. Cost	County	MYP Years
		TAMP Category			Past Current
ILL 111 (SOUTHBOUND)	CAHOKIA CANAL 0.2 MI N OF I-55/70 INTCHG	UTILITY ADJUSTMENT	\$50,000	MADISON	7 <b>2024</b>
		RECONSTRUCTION - BRIDGES			
ILL 111	CONRAIL & B&O RR IN FAIRMONT CITY	BRIDGE REPLACEMENT	\$35,000,000	ST. CLAIR	2 2025-2029
	ILLINOIS SPECIAL BRIDGE PROGRAM PROJECT.				
		RECONSTRUCTION - BRIDGES		Structure Information Str Number AADT	Truck Pct NHS
				0820098 3,050	6 N
ILL 111	CONRAIL & B&O RR IN FAIRMONT CITY	P.E. (PHASE I) P.E. (PHASE II)	\$1,500,000	ST. CLAIR	2 <b>2024</b>
	ILLINOIS SPECIAL BRIDGE PROGRAM PROJECT.				
		RECONSTRUCTION - BRIDGES			
ILL 111	CONRAIL & B&O RR IN FAIRMONT CITY	LAND ACQUISITION	\$1,000,000	ST. CLAIR	2 2025-2029
	ILLINOIS SPECIAL BRIDGE PROGRAM PROJECT.				
		RECONSTRUCTION - BRIDGES			
ILL 111	CONRAIL & B&O RR IN FAIRMONT CITY	UTILITY ADJUSTMENT	\$1,000,000	ST. CLAIR	2 2025-2029
	ILLINOIS SPECIAL BRIDGE PROGRAM PROJECT.				
		RECONSTRUCTION - BRIDGES			

Route / Street	Location	Improvements	Est. Cost	County	MYP Years
		TAMP Category			Past Current
ILL 111	CONRAIL & B&O RR IN FAIRMONT CITY	CONSTRUCTION ENGINEERING	\$1,000,000	ST. CLAIR	2 2025-2029
	ILLINOIS SPECIAL BRIDGE PROGRAM PROJECT.				
		RECONSTRUCTION - BRIDGES			
ILL 111	A&S RR 0.1 MI S OF I-64 IN WASHINGTON PARK	BRIDGE SUPERSTRUCTURE REPLACE	\$3,500,000	ST. CLAIR	2 2025-2029
		REHABILITATION - BRIDGES		Structure Information Str Number AADT	Truck Pct NHS
				0820207 14,100	6 N
ILL 127	ELM POINT BRANCH 0.2 MI S OF POWDER AVE	CULVERT REPLACEMENT	\$900,000	BOND	5 2025-2029
		MISCELLANEOUS IMPROVEMENTS			
ILL 127	ELM POINT BRANCH 0.2 MI S OF POWDER AVE	LAND ACQUISITION	\$50,000	BOND	5 2024
		MISCELLANEOUS IMPROVEMENTS			
ILL 127	I-64 RAMP (WB) TO ILL 15 IN NASHVILLE	P.E. (PHASE I)	\$5,000,000	WASHINGTON	1 2024
	ILLINOIS COMPETITIVE FREIGHT PROGRAM PROJECT.	INITIAL CONSTRUCTION - PAVEMENTS			

Route / Street	Location	Improvements	Est. Cost	County	MYP Years
		TAMP Category			Past Current
ILL 127	S MIDDLE TRIB LOCUST CREEK 6.7 MI S OF ILL 15	CULVERT REPLACEMENT	\$800,000	WASHINGTON	5 <b>2024</b>
		MISCELLANEOUS IMPROVEMENTS			
ILL 127	S MIDDLE TRIB LOCUST CREEK 6.7 MI S OF ILL 15	LAND ACQUISITION	\$50,000	WASHINGTON	5 2024
		MISCELLANEOUS IMPROVEMENTS			
ILL 127	S MIDDLE TRIB LOCUST CREEK 6.7 MI S OF ILL 15	UTILITY ADJUSTMENT	\$50,000	WASHINGTON	5 <b>2024</b>
		MISCELLANEOUS IMPROVEMENTS			
ILL 140	TERRA DR TO ANNEX ST IN ALTON Miles = 1.44	PAVEMENT REPLACEMENT ADA IMPROVEMENTS	\$35,000,000	MADISON	7 2025-2029
		RECONSTRUCTION - PAVEMENTS			
ILL 140	TERRA DR TO ANNEX ST IN ALTON	P.E. (PHASE II)	\$1,500,000	MADISON	5 2025-2029
		RECONSTRUCTION - PAVEMENTS			

Route / Street	Location	Improvements	Est. Cost	County	MYP Years
		TAMP Category		•	Past Current
ILL 140	TERRA DR TO ANNEX ST IN ALTON	LAND ACQUISITION	\$3,000,000	MADISON	5 2025-2029
		RECONSTRUCTION - PAVEMENTS			
ILL 140	TERRA DR TO ANNEX ST IN ALTON	UTILITY ADJUSTMENT	\$2,000,000	MADISON	5 2025-2029
		RECONSTRUCTION - PAVEMENTS			
ILL 140	TERRA DR TO ANNEX ST IN ALTON	CONSTRUCTION ENGINEERING	\$3,000,000	MADISON	5 2025-2029
		RECONSTRUCTION - PAVEMENTS			
ILL 140	TRIB INDIAN CREEK 1.9 MI E OF ILL 255 IN BETHALTO	CULVERT REPLACEMENT	\$800,000	MADISON	2 2025-2029
		RECONSTRUCTION - BRIDGES		Structure Information Str Number AADT 0602055 7,750	Truck Pct NHS 5 Y

Route / Street	Location	Improvements	Est. Cost	County	MYP Years
		TAMP Category		•	Past Current
ILL 143	WOOD RIVER CREEK 1.3 MI W OF ILL 3 IN EAST ALTON	BRIDGE DECK OVERLAY BRIDGE JOINT REPLACE/REPAIR BRIDGE PAINTING BRIDGE REPAIR	\$11,000,000	MADISON	2 2025-2029
	ILLINOIS SPECIAL BRIDGE PROGRAM PROJECT.				
		PRESERVATION - BRIDGES			
ILL 143	SILVER CREEK E TRIB 0.1 MI W OF MARINE	BRIDGE (NEW)	\$1,600,000	MADISON	5 2025-2029
		INITIAL CONSTRUCTION - BRIDGES			
ILL 143	SILVER CREEK E TRIB 0.1 MI W OF MARINE	LAND ACQUISITION	\$50,000	MADISON	5 2025-2029
		INITIAL CONSTRUCTION - BRIDGES			
ILL 143	SILVER CREEK E TRIB 0.1 MI W OF MARINE	UTILITY ADJUSTMENT	\$50,000	MADISON	5 2025-2029
		INITIAL CONSTRUCTION - BRIDGES			

Route / Street	Location	Improvements	Est. Cost	County	MYP Years
		TAMP Category		•	Past Current
ILL 150	MISSISSIPPI RIVER AT CHESTER	BRIDGE REPLACEMENT	\$59,800,000	RANDOLPH	3 <b>2024</b>
	MISSOURI LEAD AGENCY; ILLINOIS' SHARE OF THE COST.				
		RECONSTRUCTION - BRIDGES		Structure Information	
				<u>Str Number AADT</u> 0796001 5,900	Truck Pct NHS 16 Y
ILL 150	MISSISSIPPI RIVER AT CHESTER	BRIDGE REPLACEMENT	\$59,800,000	RANDOLPH	2 2025-2029
	MISSOURI LEAD AGENCY; ILLINOIS' SHARE OF THE COST.				
		RECONSTRUCTION - BRIDGES		Structure Information	
	L			Str Number AADT	Truck Pct NHS
				0796001 5,900	16 Y
ILL 150 ILL 4	AT ILL 4	INTERSECTION IMPROVEMENT	\$2,000,000	RANDOLPH	5 2025-2029
	Г	0.1555			
		SAFETY			
ILL 150 ILL 4	ILL 4 TO GREEN ST IN STEELEVILLE Miles = 3.03	PAVEMENT REPLACEMENT ADA IMPROVEMENTS	\$20,000,000	RANDOLPH	5 2025-2029
		RECONSTRUCTION - PAVEMENTS			

Route / Street	Location	Improvements	Est. Cost	County	MYP Years
		TAMP Category			Past Current
ILL 150 ILL 4	ILL 4 TO GREEN ST IN STEELEVILLE	LAND ACQUISITION	\$200,000	RANDOLPH	5 2025-2029
		RECONSTRUCTION - PAVEMENTS			
ILL 150 ILL 4	ILL 4 TO GREEN ST IN STEELEVILLE	UTILITY ADJUSTMENT	\$200,000	RANDOLPH	5 2025-2029
		RECONSTRUCTION - PAVEMENTS			
ILL 150 ILL 4	GREEN ST IN STEELEVILLE TO CLYDE STEELE ST IN PERCY Miles = 1.32	PAVEMENT REPLACEMENT	\$8,000,000	RANDOLPH	5 2025-2029
		RECONSTRUCTION - PAVEMENTS			
ILL 150 ILL 4	CLYDE STEELE ST TO HOWARD AVE IN PERCY Miles = 1.06	PAVEMENT REPLACEMENT ADA IMPROVEMENTS	\$11,000,000	RANDOLPH	5 2025-2029
		RECONSTRUCTION - PAVEMENTS			

Route / Street	Location	Improvements	Est. Cost	County	MYP Years
		TAMP Category			Past Current
ILL 150 ILL 4	CLYDE STEELE ST TO HOWARD AVE IN PERCY	LAND ACQUISITION	\$200,000	RANDOLPH	5 2025-2029
		RECONSTRUCTION - PAVEMENTS			
ILL 150 ILL 4	CLYDE STEELE ST TO HOWARD AVE IN PERCY	UTILITY ADJUSTMENT	\$200,000	RANDOLPH	5 2025-2029
		RECONSTRUCTION - PAVEMENTS			
ILL 150 ILL 4	HOWARD AVE IN PERCY TO PERRY CO LINE Miles = 0.82	PAVEMENT REPLACEMENT	\$5,000,000	RANDOLPH	5 2025-2029
		RECONSTRUCTION - PAVEMENTS			
ILL 153	MARY'S RIVER 1 MI N OF EDEN	BRIDGE REPLACEMENT	\$2,300,000	RANDOLPH	8 2025-2029
		RECONSTRUCTION - BRIDGES		Structure Information Str Number AADT 0790018 1,650	Truck Pct NHS
ILL 153	MARY'S RIVER 1 MI N OF EDEN	LAND ACQUISITION	\$50,000	RANDOLPH	8 2025-2029
		RECONSTRUCTION - BRIDGES			

Route / Street	Location	Improvements	Est. Cost	County	MYP Years
		TAMP Category			Past Current
ILL 153	MARY'S RIVER 1 MI N OF EDEN	UTILITY ADJUSTMENT	\$50,000	RANDOLPH	8 2025-2029
		RECONSTRUCTION - BRIDGES			
ILL 154	KASKASKIA RIVER  ILLINOIS SPECIAL BRIDGE PROGRAM PROJECT.	BRIDGE JOINT REPLACE/REPAIR BRIDGE DECK OVERLAY BRIDGE PAINTING BRIDGE REPAIR	\$9,000,000	RANDOLPH	1 2025-2029
	ELINOIS SI ESIAL BRIDGE I ROGRAMI I ROSEST.	PRESERVATION - BRIDGES			
ILL 157	LITTLE CANTEEN CREEK 0.1 MI S OF O'FALLON DR IN CASEYVILLE  ILLINOIS SPECIAL BRIDGE PROGRAM PROJECT.	BRIDGE REPLACEMENT SCOUR MITIGATION BRIDGE APPROACH ROADWAY	\$9,000,000	ST. CLAIR	9 2025-2029
		RECONSTRUCTION - BRIDGES		Structure Information Str Number AADT	Truck Pct NHS 4 Y
				0820123 9,450	4 Y
ILL 157	LITTLE CANTEEN CREEK 0.1 MI S OF O'FALLON DR IN CASEYVILLE	P.E. (PHASE II)	\$2,000,000	ST. CLAIR	1 <b>2024</b>
	ILLINOIS SPECIAL BRIDGE PROGRAM PROJECT.				
		RECONSTRUCTION - BRIDGES			
ILL 157 MAIN ST	LITTLE CANTEEN CREEK 0.1 MI S OF O'FALLON DR IN CASEYVILLE	LAND ACQUISITION	\$100,000	ST. CLAIR	1 2025-2029
	ILLINOIS SPECIAL BRIDGE PROGRAM PROJECT.				
		RECONSTRUCTION - BRIDGES			

Location	Improvements	Est. Cost	County	MYP Years
	TAMP Category			Past Current
LITTLE CANTEEN CREEK 0.1 MI S OF O'FALLON DR IN CASEYVILLE	UTILITY ADJUSTMENT	\$500,000	ST. CLAIR	1 2025-2029
ILLINOIS SPECIAL BRIDGE PROGRAM PROJECT.		-		
	RECONSTRUCTION - BRIDGES			
LITTLE CANTEEN CREEK 0.1 MI S OF O'FALLON DR IN CASEYVILLE	CONSTRUCTION ENGINEERING	\$1,000,000	ST. CLAIR	1 2025-2029
ILLINOIS SPECIAL BRIDGE PROGRAM PROJECT.				
	RECONSTRUCTION - BRIDGES	]		
-		-		
ILL 3 TO LOUISE AVE IN CAHOKIA HEIGHTS Miles = 2.49	STANDARD OVERLAY ADA IMPROVEMENTS	\$6,000,000	ST. CLAIR	5 2025-2029
Г	PEHARII ITATION - DAVEMENTS	1		
Pct NHS	KEHABIEHAHON-TAVEWENTO			
7.6 Y				
AT BELTLINE RD IN COLLINSVILLE	INTERSECTION RECONSTN ADA IMPROVEMENTS	\$4,000,000	MADISON	5 2025-2029
		1		
	SAFETY			
AT BELTLINE RD IN COLLINSVILLE	LAND ACQUISITION	\$1,000,000	MADISON	5 2025-2029
	SAFETY	]		
	LITTLE CANTEEN CREEK 0.1 MI S OF O'FALLON DR IN CASEYVILLE  ILLINOIS SPECIAL BRIDGE PROGRAM PROJECT.  LITTLE CANTEEN CREEK 0.1 MI S OF O'FALLON DR IN CASEYVILLE  ILLINOIS SPECIAL BRIDGE PROGRAM PROJECT.  LLL 3 TO LOUISE AVE IN CAHOKIA HEIGHTS  Miles = 2.49  Pct NHS  .6 Y  AT BELTLINE RD IN COLLINSVILLE	LITTLE CANTEEN CREEK 0.1 MI S OF O'FALLON DR IN CASEYVILLE  ILLINOIS SPECIAL BRIDGE PROGRAM PROJECT.  RECONSTRUCTION - BRIDGES  LITTLE CANTEEN CREEK 0.1 MI S OF O'FALLON DR IN CASEYVILLE  ILLINOIS SPECIAL BRIDGE PROGRAM PROJECT.  RECONSTRUCTION ENGINEERING  CONSTRUCTION ENGINEERING  RECONSTRUCTION - BRIDGES  ILL 3 TO LOUISE AVE IN CAHOKIA HEIGHTS  Miles = 2.49  AT BELTLINE RD IN COLLINSVILLE  AT BELTLINE RD IN COLLINSVILLE  AT BELTLINE RD IN COLLINSVILLE  LAND ACQUISITION  LAND ACQUISITION	LITTLE CANTEEN CREEK 0.1 MI S OF O'FALLON DR IN CASEYVILLE  ***ILINOIS SPECIAL BRIDGE PROGRAM PROJECT.**  LITTLE CANTEEN CREEK 0.1 MI S OF O'FALLON DR IN CASEYVILLE  ***ILINOIS SPECIAL BRIDGE PROGRAM PROJECT.**  LITTLE CANTEEN CREEK 0.1 MI S OF O'FALLON DR IN CASEYVILLE  ***ILINOIS SPECIAL BRIDGE PROGRAM PROJECT.**  RECONSTRUCTION ENGINEERING  \$1,000,000  ***ILINOIS SPECIAL BRIDGE PROGRAM PROJECT.**  RECONSTRUCTION - BRIDGES  ***ILINOIS SPECIAL BRIDGE PROGRAM PROJECT.**  ***RECONSTRUCTION - BRIDGES  ***ILI 3 TO LOUISE AVE IN CAHOKIA HEIGHTS STANDARD OVERLAY ADA IMPROVEMENTS  ***REHABILITATION - PAVEMENTS  ***POT NHS** 6.000,000  AT BELTLINE RD IN COLLINSVILLE  ***INTERSECTION RECONSTN ADA IMPROVEMENTS**  ***SAFETY**  AT BELTLINE RD IN COLLINSVILLE  ***LAND ACQUISITION**  \$1,000,000  \$1,000,000	LITTLE CANTEEN CREEK 0.1 MI S OF O'FALLON DR IN CASEYVILLE  ILLINOIS SPECIAL BRIDGE PROGRAM PROJECT.  RECONSTRUCTION - BRIDGES  LITTLE CANTEEN CREEK 0.1 MI S OF O'FALLON DR IN CASEYVILLE  ILLINOIS SPECIAL BRIDGE PROGRAM PROJECT.  RECONSTRUCTION ENGINEERING  \$1,000,000  \$T. CLAIR  ST. C

Route / Street	Location	Improvements	Est. Cost	County	MYP Years
	·	TAMP Category			Past Current
ILL 159	AT BELTLINE RD IN COLLINSVILLE	UTILITY ADJUSTMENT	\$1,000,000	MADISON	5 2025-2029
		SAFETY			
ILL 159	CSX RR IN COLLINSVILLE  ILLINOIS SPECIAL BRIDGE PROGRAM PROJECT.	BRIDGE PAINTING BRIDGE JOINT REPLACE/REPAIR BRIDGE DECK OVERLAY	\$11,000,000	ST. CLAIR	1 2025-2029
	ILLINOIS SPECIAL BRIDGE PROGRAM PROJECT.	PRESERVATION - BRIDGES			
ILL 159	DOUGLAS CREEK IN SMITHTON	BRIDGE REPLACEMENT	\$3,700,000	ST. CLAIR	13 2025-2029
		RECONSTRUCTION - BRIDGES		Structure Information Str Number AADT 0820071 9,400	Truck Pct NHS 6 Y
ILL 160	S OF SILVER LAKE RD TO 0.1 MI N OF US 40 / ILL 143 IN HIGHLAND Miles = 3.02	DESIGNED OVERLAY	\$4,200,000	MADISON	2 2025-2029
Roadway Information Miles AADT Tru 3.02 3,315	ick Pct NHS 5.4 N	REHABILITATION - PAVEMENTS			

Route / S	treet	Location	Improvements	Est. Cost	County	M,	P Years
			TAMP Category			Pas	st Current
ILL 160	,	AT WESCLIN RD	LEFT TURN LANES RIGHT TURN LANE	\$3,000,000	CLINTON	5	2024
			MISCELLANEOUS IMPROVEMENTS				
ILL 160 ILL 177	(	QUEEN'S LAKE AT WCL OF NEW MEMPHIS	BRIDGE REPLACEMENT	\$3,000,000	CLINTON	2	2025-2029
			RECONSTRUCTION - BRIDGES		Structure Information Str Number AADT 0140003 2,050	Truck 7	Pct NHS N
ILL 160 ILL 177		CLINTON CO LINE TO 0.1 MI E OF R & R DR IN OKAWVILLE Miles = 5.38	DESIGNED OVERLAY ADA IMPROVEMENTS	\$7,800,000	WASHINGTON	5	2025-2029
Roadway Info Miles AAL 5.38 2,2	OT Truck P	ct NHS N	REHABILITATION - PAVEMENTS				
ILL 160 ILL 177		CLINTON CO LINE TO 0.1 MI E OF R & R DR IN OKAWVILLE	LAND ACQUISITION	\$500,000	WASHINGTON	5	2025-2029
			REHABILITATION - PAVEMENTS				
ILL 161		CHARLES ST TO MEADOW LARK DR IN ALBERS Miles = 0.68	PAVEMENT REPLACEMENT ADA IMPROVEMENTS	\$6,900,000	CLINTON	2	2025-2029
			RECONSTRUCTION - PAVEMENTS				

Route / Street	Location	Improvements	Est. Cost	County	MYF	Years
		TAMP Category			Past	Current
ILL 161	CHARLES ST TO MEADOW LARK DR IN ALBERS	LAND ACQUISITION	\$500,000	CLINTON	2 2	2025-2029
		RECONSTRUCTION - PAVEMENTS				
ILL 161	W TRIB RACCOON CREEK E OF EDGEWOOD LN IN CENTRALIA	CULVERT REPLACEMENT	\$1,400,000	MARION	5	2024
		RECONSTRUCTION - BRIDGES		Structure Information		
				<u>Str Number AADT</u> 0612013 8,700	Truck P 5	ct NHS Y
				0012013 8,700		
ILL 161	W TRIB RACCOON CREEK E OF EDGEWOOD LN IN CENTRALIA	LAND ACQUISITION	\$50,000	MARION	5	2024
		RECONSTRUCTION - BRIDGES				
		REGENETION - ENDOLG				
ILL 161	W TRIB RACCOON CREEK E OF EDGEWOOD LN IN CENTRALIA	UTILITY ADJUSTMENT	\$50,000	MARION	5	2024
		RECONSTRUCTION - BRIDGES				
		REGONS TROCTION - BRIDGES				
ILL 162 ILL 157	JUDY'S BRANCH CREEK AT JCT ILL 157/162 IN GLEN CARBON	BRIDGE REPLACEMENT	\$5,800,000	MADISON	7	2024
		RECONSTRUCTION - BRIDGES		Structure Information		
		REGORGINGOTION - BRIDGEO		Str Number AADT		ct NHS
				0600087 10,100	6	Υ
ILL 162 ILL 157	JUDY'S BRANCH CREEK AT JCT ILL 157/162 IN GLEN CARBON	LAND ACQUISITION	\$350,000	MADISON	7	2024
		RECONSTRUCTION - BRIDGES				

Route / Street	Location	Improvements	Est. Cost	County	1	MYP	Years
	•	TAMP Category			P	ast	Current
ILL 162 ILL 157	JUDY'S BRANCH CREEK AT JCT ILL 157/162 IN GLEN CARBON	UTILITY ADJUSTMENT	\$250,000	MADISON	7	7	2024
		RECONSTRUCTION - BRIDGES					
ILL 162 ILL 157	ILL 157 (N JCT) RELOCATION TO ILL 157 (S JCT) IN GLEN CARBON	INTERSECTION RECONSTN BRIDGE (NEW) PEDESTRIAN OVERPASS	\$18,000,000	MADISON	(	6	2024
		INITIAL CONSTRUCTION - PAVEMENTS					
ILL 162 ILL 157	ILL 157 (N JCT) RELOCATION TO ILL 157 (S JCT) IN GLEN CARBON	LAND ACQUISITION	\$1,500,000	MADISON	3	3	2024
		INITIAL CONSTRUCTION - PAVEMENTS					
ILL 162 ILL 157	ILL 157 (N JCT) RELOCATION TO ILL 157 (S JCT) IN GLEN CARBON	UTILITY ADJUSTMENT	\$1,500,000	MADISON	3	3	2024
		INITIAL CONSTRUCTION - PAVEMENTS					
ILL 162 ILL 157	ILL 157 (N JCT) RELOCATION TO ILL 157 (S JCT) IN GLEN CARBON	CONSTRUCTION ENGINEERING	\$1,000,000	MADISON	6	6	2024
		INITIAL CONSTRUCTION - PAVEMENTS					

Route / Street	Location	Improvements	Est. Cost	County	MY	P Years
•		TAMP Category			Pas	t Current
ILL 177	COUNTY RD TO MINE RD IN MASCOUTAH Miles = 1.66	PAVEMENT REPLACEMENT ADA IMPROVEMENTS	\$17,000,000	ST. CLAIR	5	2025-2029
		RECONSTRUCTION - PAVEMENTS				
ILL 177	W TRIB GRAND POINT CREEK 4.2 MI E OF HOYLETON	CULVERT (NEW)	\$900,000	WASHINGTON	5	2024
		INITIAL CONSTRUCTION - BRIDGES				
ILL 177	W TRIB GRAND POINT CREEK 4.2 MI E OF HOYLETON	LAND ACQUISITION	\$50,000	WASHINGTON	5	2024
		INITIAL CONSTRUCTION - BRIDGES				
ILL 177	W TRIB GRAND POINT CREEK 4.2 MI E OF HOYLETON	UTILITY ADJUSTMENT	\$50,000	WASHINGTON	5	2024
		INITIAL CONSTRUCTION - BRIDGES				
ILL 203	MAVERICK DR TO EAGLE PARK RD IN MADISON	P.E. (PHASE I)	\$2,000,000	MADISON	1	2024
	ILLINOIS COMPETITIVE FREIGHT PROGRAM PROJECT.	RECONSTRUCTION - PAVEMENTS				

Route	/ Street	Location	Improvements	Est. Cost	County	MYP Years
<u>,                                    </u>			TAMP Category			Past Current
ILL 203		MADISON CO LINE IN MADISON TO COLLINSVILLE RD IN FAIRMONT CITY Miles = 1.42	DESIGNED OVERLAY ADA IMPROVEMENTS	\$4,100,000	ST. CLAIR	2 2025-2029
	Information AADT Truck P	of NILIS	REHABILITATION - PAVEMENTS			
	13,995 12.4					
	4,000 16.3	Υ				
26TH ST CH 52		SOUTHERN RR 0.2 MI E OF MCCASLAND AVE IN EAST ST. LOUIS	BRIDGE REPLACEMENT	\$26,000,000	ST. CLAIR	2 2025-2029
		ILLINOIS SPECIAL BRIDGE PROGRAM PROJECT.				
		[	RECONSTRUCTION - BRIDGES		Structure Information Str Number AADT	Truck Pct NHS
					0820131 7,900	10 N
26TH ST CH 52		SOUTHERN RR 0.2 MI E OF MCCASLAND AVE IN EAST ST. LOUIS	P.E. (PHASE II)	\$1,000,000	ST. CLAIR	2 2025-2029
		ILLINOIS SPECIAL BRIDGE PROGRAM PROJECT.				
		[	RECONSTRUCTION - BRIDGES			
26TH ST CH 52		SOUTHERN RR 0.2 MI E OF MCCASLAND AVE IN EAST ST. LOUIS	LAND ACQUISITION	\$1,000,000	ST. CLAIR	2 2025-2029
		ILLINOIS SPECIAL BRIDGE PROGRAM PROJECT.				
			RECONSTRUCTION - BRIDGES			
26TH ST CH 52		SOUTHERN RR 0.2 MI E OF MCCASLAND AVE IN EAST ST. LOUIS	UTILITY ADJUSTMENT	\$1,000,000	ST. CLAIR	2 2025-2029
		ILLINOIS SPECIAL BRIDGE PROGRAM PROJECT.				
			RECONSTRUCTION - BRIDGES			

Route / Street	Location	Improvements	Est. Cost	County	MYP Years
		TAMP Category			Past Current
26TH ST CH 52	SOUTHERN RR 0.2 MI E OF MCCASLAND AVE IN EAST ST. LOUIS	CONSTRUCTION ENGINEERING	\$1,000,000	ST. CLAIR	2 2025-2029
	ILLINOIS SPECIAL BRIDGE PROGRAM PROJECT.				
		RECONSTRUCTION - BRIDGES			
AMERICAN LEGION RD	AT AMERICAN LEGION ENT IN EDWARDSVILLE Miles = 0.10	BRIDGE REPLACEMENT PAVING GRADING	\$1,700,000	MADISON	4 2025-2029
		MISCELLANEOUS IMPROVEMENTS			
BOND AVE	10TH ST IN E ST. LOUIS TO ILL 163 IN CAHOKIA	STANDARD OVERLAY	\$4,700,000	ST. CLAIR	4 2025-2029
BOND AVE	HEIGHTS Miles = 4.69	ADA IMPROVEMENTS	φ+,700,000	OT. OLAIR	4 2020-2020
Roadway Information	, Det. NUC	REHABILITATION - PAVEMENTS			
	<u>k Pct NHS</u> 3.5 N				
CH 65 NEW DOUGLAS RD	E TRIB SILVER CREEK 3 MI E OF I-55	BRIDGE REPLACEMENT	\$2,500,000	MADISON	5 <b>2024</b>
		RECONSTRUCTION - BRIDGES			
CH 65 NEW DOUGLAS RD	E TRIB SILVER CREEK 3 MI E OF I-55	LAND ACQUISITION	\$50,000	MADISON	5 2024
		RECONSTRUCTION - BRIDGES			

Route / Street	Location	Improvements	Est. Cost	County	MYP Years
		TAMP Category			Past Current
CH 65 NEW DOUGLAS RD	E TRIB SILVER CREEK 3 MI E OF I-55	UTILITY ADJUSTMENT	\$50,000	MADISON	5 <b>2024</b>
		RECONSTRUCTION - BRIDGES			
COLLINSVILLE RD	SCHOENBERGER CREEK 0.5 MI E OF ILL 203 IN FAIRMONT CITY	BRIDGE REPLACEMENT	\$6,600,000	ST. CLAIR	8 2025-2029
		RECONSTRUCTION - BRIDGES		Structure Information Str Number AADT 0820031 3,600	Truck Pct NHS 16 Y
COLLINSVILLE RD	SCHOENBERGER CREEK 0.5 MI E OF ILL 203 IN FAIRMONT CITY	LAND ACQUISITION	\$100,000	ST. CLAIR	5 2025-2029
		RECONSTRUCTION - BRIDGES			
COLLINSVILLE RD	SCHOENBERGER CREEK 0.5 MI E OF ILL 203 IN FAIRMONT CITY	UTILITY ADJUSTMENT	\$100,000	ST. CLAIR	5 2025-2029
		RECONSTRUCTION - BRIDGES			

Route / Street	Location	Improvements	Est. Cost	County	MYP Years
		TAMP Category			Past Current
DUBOIS BLKTP RD	ENTRANCE CULVERTS AT TOWNSHIP LINE RD, AT 0.2 MI & 0.7 MI W OF TOWNSHIP LINE RD & AT ILL 127	BRIDGE REPLACEMENT	\$1,100,000	WASHINGTON	4 2025-2029
	BRIDGE BUNDLING PROJECT				
		RECONSTRUCTION - BRIDGES			
FOREST BLVD CH 12	SCHOENBERGER CREEK 0.3 MI W OF ILL 111 IN WASHINGTON PARK	BRIDGE REPLACEMENT	\$3,500,000	ST. CLAIR	5 2025-2029
		RECONSTRUCTION - BRIDGES	1	Structure Information	
	ı		1	Str Number         AADT           0829951         950	Truck Pct NHS 11 N
FOREST BLVD CH 12	SCHOENBERGER CREEK 0.3 MI W OF ILL 111 IN WASHINGTON PARK	LAND ACQUISITION	\$50,000	ST. CLAIR	5 2025-2029
		DECONOTRUCTION DRIPOSO	1		
		RECONSTRUCTION - BRIDGES			
FOREST BLVD CH 12	SCHOENBERGER CREEK 0.3 MI W OF ILL 111 IN WASHINGTON PARK	UTILITY ADJUSTMENT	\$50,000	ST. CLAIR	5 2025-2029
		RECONSTRUCTION - BRIDGES	]		

Route / Street	Location	Improvements	Est. Cost	County	MYP Years
	•	TAMP Category			Past Current
GREENMOUNT RD	ILL 161 TO ILL 158/177 IN BELLEVILLE Miles = 0.01	ADDITIONAL LANES	\$11,000,000	ST. CLAIR	11 2025-2029
	CONTINGENT UPON A JURISDICTIONAL TRANSFER.				
		INITIAL CONSTRUCTION - PAVEMENTS			
GREENMOUNT RD	ILL 161 TO ILL 158/177 IN BELLEVILLE Miles = 1.00	STANDARD OVERLAY ADA IMPROVEMENTS	\$4,200,000	ST. CLAIR	6 2025-2029
	CONTINGENT UPON A JURISDICTIONAL TRANSFER.				
Roadway Information Miles AADT True	ck Pct NHS	REHABILITATION - PAVEMENTS			
1.00 17,002	6.8 N				
GREENMOUNT RD	ILL 161 TO ILL 158/177 IN BELLEVILLE	BRIDGE REPLACEMENT	\$3,800,000	ST. CLAIR	4 2025-2029
	CONTINGENT UPON A JURISDICTIONAL TRANSFER.				
		RECONSTRUCTION - BRIDGES		Structure Information Str Number AADT	Truck Pct NHS
-				0820147 17,800	7 N
GREENMOUNT RD	ILL 161 TO ILL 158/177 IN BELLEVILLE	LAND ACQUISITION	\$1,000,000	ST. CLAIR	8 2025-2029
	CONTINGENT UPON A JURISDICTIONAL TRANSFER.				
		INITIAL CONSTRUCTION - PAVEMENTS			
GREENMOUNT RD	ILL 161 TO ILL 158/177 IN BELLEVILLE	UTILITY ADJUSTMENT	\$1,500,000	ST. CLAIR	8 2025-2029
	CONTINGENT UPON A JURISDICTIONAL TRANSFER.	INITIAL CONSTRUCTION - PAVEMENTS			

Route / Street	Location	Improvements	Est. Cost	County	MYP Years
		TAMP Category			Past Current
ILL 158 RELOCATED	ILL 177 TO ILL 161 Miles = 1.15	NEW CONSTRUCTION	\$12,700,000	ST. CLAIR	5 <b>2024</b>
		INITIAL CONSTRUCTION - PAVEMENTS			
ILL 158 RELOCATED	ILL 177 TO ILL 161 (VARIOUS STRUCTURES)	BRIDGE (NEW) CULVERT (NEW)	\$13,300,000	ST. CLAIR	1 2024
		INITIAL CONSTRUCTION - BRIDGES			
ILL 3 CONNECTOR	COLLINSVILLE RD IN EAST ST LOUIS TO ILL 3/203 IN MADISON Miles = 1.40	NEW CONSTRUCTION	\$80,000,000	ST. CLAIR	5 2025-2029
		INITIAL CONSTRUCTION - PAVEMENTS			
ILL 3 CONNECTOR	COLLINSVILLE RD IN EAST ST. LOUIS TO ILL 3/203 IN MADISON	P.E. (PHASE II)	\$4,000,000	ST. CLAIR	3 2024
		INITIAL CONSTRUCTION - PAVEMENTS			

Route / Street	Location	Improvements	Est. Cost	County	MYP Years
	•	TAMP Category			Past Current
ILL 3 CONNECTOR	COLLINSVILLE RD IN EAST ST. LOUIS TO ILL 3/203 IN MADISON	LAND ACQUISITION	\$1,000,000	ST. CLAIR	5 <b>2024</b>
		INITIAL CONSTRUCTION - PAVEMENTS			
ILL 3 CONNECTOR	COLLINSVILLE RD IN EAST ST LOUIS TO ILL 3/203 IN MADISON	LAND ACQUISITION	\$9,000,000	ST. CLAIR	5 2025-2029
		INITIAL CONSTRUCTION - PAVEMENTS			
ILL 3 CONNECTOR	COLLINSVILLE RD IN EAST ST LOUIS TO ILL 3/203 IN MADISON	UTILITY ADJUSTMENT	\$5,000,000	ST. CLAIR	5 2025-2029
		INITIAL CONSTRUCTION - PAVEMENTS			
ILL 3 CONNECTOR	COLLINSVILLE RD IN EAST ST LOUIS TO ILL 3/203 IN MADISON	CONSTRUCTION ENGINEERING	\$5,000,000	ST. CLAIR	5 2025-2029
		INITIAL CONSTRUCTION - PAVEMENTS			
ILLINOIS AVE	MLK BRIDGE IN EAST ST. LOUIS	P.E. (PHASE I)	\$10,000,000	ST. CLAIR	1 2025-2029
	ILLINOIS LEAD AGENCY; MISSOURI AND ILLINOIS WILL SH	HARE COST EQUALLY.  RECONSTRUCTION - BRIDGES			

Route / Street	Location	Improvements	Est. Cost	County	MYP Years
		TAMP Category			Past Current
LEBANON BYP	ILL 4 TO US 50 0.1 MI W OF OLD US 50 Miles = 3.00	GRADING PAVING BRIDGE (NEW)	\$50,000,000	ST. CLAIR	5 2025-2029
		INITIAL CONSTRUCTION - PAVEMENTS			
LEBANON BYP	ILL 4 TO US 50 0.1 MI W OF OLD US 50	LAND ACQUISITION	\$500,000	ST. CLAIR	5 2025-2029
		INITIAL CONSTRUCTION - PAVEMENTS			
LEBANON BYP	ILL 4 TO US 50 0.1 MI W OF OLD US 50	UTILITY ADJUSTMENT	\$4,000,000	ST. CLAIR	5 2025-2029
		INITIAL CONSTRUCTION - PAVEMENTS			
LEBANON BYP	ILL 4 TO US 50 0.1 MI W OF OLD US 50	CONSTRUCTION ENGINEERING	\$2,500,000	ST. CLAIR	5 2025-2029
		INITIAL CONSTRUCTION - PAVEMENTS			

Route / Street	Location	Improvements	Est. Cost	County	MYP Years
		TAMP Category			Past Current
MCKINLEY BRIDGE	MISSISSIPPI RIVER AT VENICE  ILLINOIS SPECIAL BRIDGE PROGRAM PROJECT.	BRIDGE PAINTING BRIDGE REPAIR BRIDGE JOINT REPLACE/REPAIR BRIDGE DECK OVERLAY RIP RAP	\$50,000,000	MADISON	1 2025-2029
		PRESERVATION - BRIDGES			
MCKINLEY BRIDGE	MISSISSIPPI RIVER AT VENICE	BRIDGE DECK SEALING	\$175,000	MADISON	4 2025-2029
		PRESERVATION - BRIDGES			
OLD US 50	W TRIB E BRANCH SILVER CREEK 0.1 MI E OF SUMMERFIELD RD	CULVERT REPLACEMENT	\$650,000	ST. CLAIR	5 2024
		MISCELLANEOUS IMPROVEMENTS			
OLD US 50	W TRIB E BRANCH SILVER CREEK 0.1 MI E OF SUMMERFIELD RD	LAND ACQUISITION	\$50,000	ST. CLAIR	5 <b>2024</b>
		MISCELLANEOUS IMPROVEMENTS			
OLD US 50	W TRIB E BRANCH SILVER CREEK 0.1 MI E OF SUMMERFIELD RD	UTILITY ADJUSTMENT	\$50,000	ST. CLAIR	5 <b>2024</b>
		MISCELLANEOUS IMPROVEMENTS			

Route / Street	Location	Improvements	Est. Cost	County	MYP Years
		TAMP Category			Past Current
	0.6 MI E OF PIPELINE RD TO 13TH ST IN CARLYLE Miles = 1.29	STANDARD OVERLAY ADA IMPROVEMENTS	\$1,290,000	CLINTON	4 2025-2029
Roadway Information		REHABILITATION - PAVEMENTS			
Miles AADT Truck F 1.29 5,469 7.9	P <u>ct NHS</u> 9 N				
OLD US 51	CROOKED CREEK 0.3 MI N OF CENTRAL CITY	BRIDGE REPLACEMENT	\$6,000,000	MARION	5 2025-2029
		RECONSTRUCTION - BRIDGES		Structure Information Str Number AADT 0610007 1,450	Truck Pct NHS 4 N
OLD US 51	CROOKED CREEK 0.3 MI N OF CENTRAL CITY	LAND ACQUISITION	\$200,000	MARION	5 2025-2029
		RECONSTRUCTION - BRIDGES			
OLD US 51	CROOKED CREEK 0.3 MI N OF CENTRAL CITY	UTILITY ADJUSTMENT	\$50,000	MARION	5 2025-2029
		RECONSTRUCTION - BRIDGES			

Route / Street		Location	Improvements	Est. Cost	County	MY	P Years
	•		TAMP Category		•	Pas	t Current
ST. CLAIR AVE	(	B3RD ST IN E ST. LOUIS TO ILL 157 IN CASEYVILLE/EAST ST. LOUIS Miles = 3.81	STANDARD OVERLAY ADA IMPROVEMENTS	\$6,300,000	ST. CLAIR	4	2025-2029
Roadway Information			REHABILITATION - PAVEMENTS				
Miles AADT 3.71 10,267	Truck Po 4.5	<u>ct NHS</u> N					
0.10 11,400	3.2						
VARIOUS	\	/ARIOUS ADA RAMPS	ADA IMPROVEMENTS	\$435,000	DISTRICT-WIDE	6	2024
			MISCELLANEOUS IMPROVEMENTS				
VARIOUS	\	/ARIOUS ADA RAMPS	ADA IMPROVEMENTS	\$300,000	DISTRICT-WIDE	5	2025-2029
			MISCELLANEOUS IMPROVEMENTS				
VARIOUS	F	PAVEMENT PRESERVATION	MICROSURFACING 1 PASS	\$4,650,000	DISTRICT-WIDE	3	2025-2029
			PRESERVATION - PAVEMENTS				
VARIOUS		HIGHWAY SAFETY IMPROVEMENT PROGRAM PROJECTS	SAFETY IMPROVEMENTS	\$5,839,000	DISTRICT-WIDE	6	2024
			SAFETY				

Route / Street	Location	Improvements	Est. Cost	County	MYP Years
		TAMP Category			Past Current
VARIOUS	HIGHWAY SAFETY IMPROVEMENT PROGRAM PROJECTS	SAFETY IMPROVEMENTS	\$31,624,000	DISTRICT-WIDE	5 2025-2029
		SAFETY			
VARIOUS	ON-CALL ENGINEERING	P.E. SURVEYS (PHASE I)	\$4,000,000	DISTRICT-WIDE	5 <b>2024</b>
		P.E. SURVEYS (PHASE II)	, ,,		
		MISCELLANEOUS IMPROVEMENTS			
VARIOUS	ON-CALL ENGINEERING	P.E. SURVEYS (PHASE I)	\$1,000,000	DISTRICT-WIDE	5 2025-2029
		P.E. SURVEYS (PHASE II)	,,,,,,,,,,,,,,,,,,,,,,,,,,,,,,,,,,,,,,,		
		MISCELLANEOUS IMPROVEMENTS			
VARIOUS	ON-CALL ENGINEERING	P.E. (ROW)	\$2,000,000	DISTRICT-WIDE	5 <b>2024</b>
			<del>+</del> =,,		
		MISCELLANEOUS IMPROVEMENTS			
VARIOUS	ON-CALL ENGINEERING	P.E. (ROW)	\$2,000,000	DISTRICT-WIDE	5 2025-2029
		, - ,	. ,,,		
		MISCELLANEOUS IMPROVEMENTS			

Route / Street	Location	Improvements	Est. Cost	County	MY	P Years
	•	TAMP Category		•	Pas	t Current
VARIOUS	VARIOUS (TRAFFIC SIGNAL PE)	PRELIMINARY ENGINEERING	\$1,000,000	DISTRICT-WIDE	2	2024
		MISCELLANEOUS IMPROVEMENTS				
VARIOUS	ON-CALL ENGINEERING	P.E. (PHASE I) P.E. (PHASE II)	\$500,000	DISTRICT-WIDE	2	2024
	BRIDGE BUNDLING PROJECT					
		MISCELLANEOUS IMPROVEMENTS				
VARIOUS	ON-CALL ENGINEERING	P.E. (PHASE I) P.E. (PHASE II)	\$2,000,000	DISTRICT-WIDE MADISON	1	2024
	ILLINOIS SPECIAL BRIDGE PROGRAM PROJECT.					
		MISCELLANEOUS IMPROVEMENTS				
VARIOUS	ON-CALL ENGINEERING	P.E. (PHASE I) P.E. (PHASE II)	\$6,750,000	DISTRICT-WIDE	5	2024
		MISCELLANEOUS IMPROVEMENTS				
VARIOUS	ON-CALL ENGINEERING	P.E. (PHASE I) P.E. (PHASE II)	\$3,500,000	DISTRICT-WIDE	5	2025-2029
		MISCELLANEOUS IMPROVEMENTS				

Route / Street	Location	Improvements	Est. Cost	County	MYP Years
•	•	TAMP Category		•	Past Current
VARIOUS	ON-CALL ENGINEERING	P.E. SOILS (PHASE I) P.E. SOILS (PHASE II)	\$2,000,000	DISTRICT-WIDE	5 <b>2024</b>
		MISCELLANEOUS IMPROVEMENTS			
VARIOUS	ON-CALL ENGINEERING	P.E. SOILS (PHASE I) P.E. SOILS (PHASE II)	\$2,000,000	DISTRICT-WIDE	5 2025-2029
		MISCELLANEOUS IMPROVEMENTS			
VARIOUS	ON-CALL ENGINEERING	CONSTRUCTION ENGINEERING	\$1,500,000	DISTRICT-WIDE	5 2024
		MISCELLANEOUS IMPROVEMENTS			
VARIOUS	ON-CALL ENGINEERING	CONSTRUCTION ENGINEERING	\$500,000	DISTRICT-WIDE	2 2025-2029
	BRIDGE BUNDLING PROJECT	MISCELLANEOUS IMPROVEMENTS			
VARIOUS	ON-CALL ENGINEERING	CONSTRUCTION ENGINEERING	\$5,500,000	DISTRICT-WIDE	5 2025-2029
		MISCELLANEOUS IMPROVEMENTS			

Location	Improvements	Est. Cost	County	ן ועון	P Years
	TAMP Category		•	Pas	st Current
DEEP WELL & PUMP REPAIRS	MISCELLANEOUS	\$100,000	MADISON ST. CLAIR	2	2024
	MISCELLANEOUS IMPROVEMENTS				
MISCELLANEOUS LAND ACQUISITION	LAND ACQUISITION	\$500,000	DISTRICT-WIDE	6	2024
	MISCELLANEOUS IMPROVEMENTS				
MISCELLANEOUS LAND ACQUISITION	LAND ACQUISITION	\$890,000	DISTRICT-WIDE	5	2025-2029
	MISCELLANEOUS IMPROVEMENTS				
PRE-LAND ACQUISITION ACTIVITY	PRE-ACQUISITION ACTIVITY	\$500,000	DISTRICT-WIDE	3	2024
	MISCELLANEOUS IMPROVEMENTS				
PRE-LAND ACQUISITION ACTIVITY	PRE-ACQUISITION ACTIVITY	\$1,000,000	DISTRICT-WIDE	2	2025-2029
	MISCELLANEOUS IMPROVEMENTS				
POST-LAND ACQUISITION ACTIVITY	POST-ACQUISITION ACTIVITY	\$300,000	DISTRICT-WIDE	3	2024
	MISCELLANEOUS IMPROVEMENTS				
	MISCELLANEOUS LAND ACQUISITION  MISCELLANEOUS LAND ACQUISITION  PRE-LAND ACQUISITION ACTIVITY  PRE-LAND ACQUISITION ACTIVITY	MISCELLANEOUS IMPROVEMENTS  MISCELLANEOUS LAND ACQUISITION  LAND ACQUISITION  MISCELLANEOUS IMPROVEMENTS  MISCELLANEOUS IMPROVEMENTS  MISCELLANEOUS IMPROVEMENTS  MISCELLANEOUS IMPROVEMENTS  PRE-LAND ACQUISITION ACTIVITY  PRE-ACQUISITION ACTIVITY  PRE-ACQUISITION ACTIVITY  PRE-ACQUISITION ACTIVITY  PRE-ACQUISITION ACTIVITY  MISCELLANEOUS IMPROVEMENTS  POST-LAND ACQUISITION ACTIVITY  POST-ACQUISITION ACTIVITY  POST-ACQUISITION ACTIVITY	MISCELLANEOUS LAND ACQUISITION  MISCELLANEOUS IMPROVEMENTS  MISCELLANEOUS LAND ACQUISITION  LAND ACQUISITION  MISCELLANEOUS IMPROVEMENTS  MISCELLANEOUS IMPROVEMENTS  MISCELLANEOUS IMPROVEMENTS  PRE-LAND ACQUISITION ACTIVITY  PRE-ACQUISITION ACTIVITY  PRE-ACQUISITION ACTIVITY  PRE-ACQUISITION ACTIVITY  PRE-ACQUISITION ACTIVITY  PRE-ACQUISITION ACTIVITY  POST-ACQUISITION ACTIVITY  \$1,000,000  POST-LAND ACQUISITION ACTIVITY  POST-ACQUISITION ACTIVITY  \$300,000	MISCELLANEOUS IMPROVEMENTS  PRE-LAND ACQUISITION ACTIVITY  PRE-ACQUISITION ACTIVITY  S1,000,000  DISTRICT-WIDE  MISCELLANEOUS IMPROVEMENTS  POST-LAND ACQUISITION ACTIVITY  POST-ACQUISITION ACTIVITY  S300,000  DISTRICT-WIDE	MISCELLANEOUS IMPROVEMENTS  MISCELLANEOUS IMPROVEMENTS  MISCELLANEOUS LAND ACQUISITION  LAND ACQUISITION  LAND ACQUISITION  MISCELLANEOUS IMPROVEMENTS  MISCELLANEOUS LAND ACQUISITION  LAND ACQUISITION  LAND ACQUISITION  MISCELLANEOUS IMPROVEMENTS  PRE-LAND ACQUISITION ACTIVITY  PRE-ACQUISITION ACTIVITY  PRE-ACQUISITION ACTIVITY  PRE-ACQUISITION ACTIVITY  PRE-ACQUISITION ACTIVITY  PRE-ACQUISITION ACTIVITY  PRE-ACQUISITION ACTIVITY  POST-ACQUISITION ACTIVITY  \$1,000,000  DISTRICT-WIDE  2  POST-LAND ACQUISITION ACTIVITY  POST-ACQUISITION ACTIVITY  \$300,000  DISTRICT-WIDE  3

Route / Street	Location	Improvements	Est. Cost	County	MY	P Years
		TAMP Category			Pas	t Current
VARIOUS	POST-LAND ACQUISITION ACTIVITY	POST-ACQUISITION ACTIVITY	\$600,000	DISTRICT-WIDE	2	2025-2029
		MISCELLANEOUS IMPROVEMENTS				
VARIOUS	MISCELLANEOUS UTILITIES	UTILITY ADJUSTMENT	\$200,000	DISTRICT-WIDE	3	2024
		MISCELLANEOUS IMPROVEMENTS				
VARIOUS	MISCELLANEOUS UTILITIES	UTILITY ADJUSTMENT	\$700,000	DISTRICT-WIDE	2	2025-2029
		MISCELLANEOUS IMPROVEMENTS				
VARIOUS	VARIOUS LOCATIONS (ISAS)	ARCHAEOLOGICAL SURVEY	\$1,000,000	DISTRICT-WIDE	1	2024
		MISCELLANEOUS IMPROVEMENTS				
VARIOUS	DISTRICT MISCELLANEOUS	MISCELLANEOUS PROJECTS	\$500,000	DISTRICT-WIDE	1	2024
		MISCELLANEOUS IMPROVEMENTS				
VARIOUS	PAVEMENT PATCHING	PATCHING	\$1,200,000	DISTRICT-WIDE	1	2024
		MISCELLANEOUS IMPROVEMENTS				

## FY 2024-2029 Rebuild Illinois Highway Improvement Program District 8 State Highways

Route / Street	Location	Improvements	Est. Cost	County	MYP Years
		TAMP Category			Past Current
VARIOUS	PAVEMENT PATCHING	PATCHING	\$800,000	DISTRICT-WIDE	4 2025-2029
		MISCELLANEOUS IMPROVEMENTS			
VARIOUS	GUARDRAIL & MEDIAN CABLE INSTALLATION	GUARDRAIL MEDIAN CABLE MISCELLANEOUS IMPROVEMENTS	\$1,100,000	DISTRICT-WIDE	4 2024
VARIOUS	GUARDRAIL & MEDIAN CABLE INSTALLATION	GUARDRAIL MEDIAN CABLE MISCELLANEOUS IMPROVEMENTS	\$2,200,000	DISTRICT-WIDE	4 2025-2029
VARIOUS	CONGESTION MITIGATION AIR QUALITY	MISCELLANEOUS PROJECTS	\$562,000	DISTRICT-WIDE	6 2024
		MISCELLANEOUS IMPROVEMENTS			
VARIOUS	CONGESTION MITIGATION AIR QUALITY	MISCELLANEOUS PROJECTS	\$2,810,000	DISTRICT-WIDE	5 2025-2029
		MISCELLANEOUS IMPROVEMENTS			

Route / Street	Location	Improvements	Est. Cost	County	MYP Years
•	•	TAMP Category		•	Past Current
VARIOUS	UTILITY ENGINEERING COORDINATION	P.E. SUBSURFACE UTILITIES	\$1,000,000	DISTRICT-WIDE	5 <b>2024</b>
		MISCELLANEOUS IMPROVEMENTS			
VARIOUS	UTILITY ENGINEERING COORDINATION	P.E. SUBSURFACE UTILITIES	\$1,000,000	DISTRICT-WIDE	5 2025-2029
		MISCELLANEOUS IMPROVEMENTS			
VARIOUS	RR FLAGGER AGREEMENT	RR FLAGGER	\$200,000	DISTRICT-WIDE	3 <b>2024</b>
		MISCELLANEOUS IMPROVEMENTS			
VARIOUS	RR FLAGGER AGREEMENT	RR FLAGGER	\$700,000	DISTRICT-WIDE	2 2025-2029
		MISCELLANEOUS IMPROVEMENTS			

**DISTRICT 8** 

FY 2024-2027

**PROPOSED LOCAL PROJECTS** 

Route / Street	Location	Improvements	Est. Cost	County	MYP Years
		TAMP Category			Past Current
I 255	AT IMBS STATION RD & DAVIS ST FERRY RD IN DUPO	BRIDGE (NEW)	\$42,442,000	ST. CLAIR	17 <b>2024</b>
	SAFETEA-LU HIGH PRIORITY PROJECT. STATE AND/OR LO	CAL MATCH REQUIRED.			
		INITIAL CONSTRUCTION - BRIDGES			
l 255	AT IMBS STATION RD & DAVIS ST FERRY RD IN DUPO	CONSTRUCTION ENGINEERING	\$3,000,000	ST. CLAIR	6 2024
		INITIAL CONSTRUCTION - BRIDGES			
ILL 162	AT OLD TROY RD IN MARYVILLE	INTERSECTION RECONSTN	\$500,000	MADISON	1 2024
		RECONSTRUCTION - PAVEMENTS			
3RD ST	EWING AVE TO MCCAMBRIDGE AVE IN MADISON Miles = 0.28	STANDARD OVERLAY	\$608,000	MADISON	5 <b>2024</b>
		REHABILITATION - PAVEMENTS			
6TH ST	PINE ST TO OLIVE ST IN HIGHLAND Miles = 0.22	STANDARD OVERLAY	\$730,000	MADISON	4 2024
		REHABILITATION - PAVEMENTS			

Route / Street	Location	Improvements	Est. Cost	County	MY	P Years
	•	TAMP Category		•	Pas	t Current
6TH ST	OLIVE ST TO POPLAR ST IN HIGHLAND Miles = 0.13	RECONSTRUCTION	\$528,000	MADISON	3	2024
		RECONSTRUCTION - PAVEMENTS				
BEAUMONT AVE	N 3RD ST TO ILL 140 IN GREENVILLE Miles = 0.93	STANDARD OVERLAY	\$500,000	BOND	2	2025-2029
		REHABILITATION - PAVEMENTS				
BLUFF RD	AT CARR CREEK 0.1 MI S OF COLUMBIA	BRIDGE SUPERSTRUCTURE REPLACE	\$1,603,000	MONROE	7	2025-2029
	ILLINOIS SPECIAL BRIDGE PROGRAM LOCAL PROJECT; CO	ONTINGENT UPON LOCAL AGENCY PROVIDING MA	ATCHING FUNDS.			
	,	REHABILITATION - BRIDGES				
		NEIWBEIMHON BRIBGES				
BOND AVE	S 57TH ST TO 0.5 MI S IN CENTREVILLE	SIDEWALKS	\$763,000	ST. CLAIR	4	2024
		MISCELLANEOUS IMPROVEMENTS				
BROWN ST	AT ROCK SPRINGS 0.5 MI W OF ILL 140 IN ALTON	CULVERT REPLACEMENT	\$500,000	MADISON	3	2024
		RECONSTRUCTION - BRIDGES				
CAMPGROUND TRAIL	AT LITTLE BEAVER CREEK 1.5 MI S OF DUDLEYVILLE RD	BRIDGE REPLACEMENT	\$500,000	BOND	2	2024
		RECONSTRUCTION - BRIDGES				

Route / Street	Location	Improvements	Est. Cost	County	MYP Years
		TAMP Category			Past Current
CENTER GROVE RD	OVER MCT BIKE TRAIL	BRIDGE REPLACEMENT	\$2,500,000	MADISON	3 <b>2024</b>
		RECONSTRUCTION - BRIDGES			
CH 2	ILL 267 TO MACOUPIN CO LINE Miles = 3.07	STANDARD OVERLAY	\$763,000	GREENE	5 <b>2024</b>
		REHABILITATION - PAVEMENTS			
CH 8 AVISTON RD	OLD US 50 TO ILL 161 Miles = 4.83	STANDARD OVERLAY	\$2,500,000	CLINTON	2 2025-2029
		REHABILITATION - PAVEMENTS			
CH 8 ALBERS RD	ILL 161 TO I-64 Miles = 2.92	STANDARD OVERLAY	\$1,000,000	CLINTON	2 2024
		REHABILITATION - PAVEMENTS			
CH 12 OLD ILL 156 E MAIN ST	BLUFF RD (N) TO S MEYER ST Miles = 2.21	RECONSTRUCTION	\$900,000	MONROE	1 2025-2029
		RECONSTRUCTION - PAVEMENTS			
CH 12 OLD ILL 156	AT DENNIS HOLLOW AT ECL OF VALMEYER	BRIDGE REPLACEMENT	\$400,000	MONROE	4 2025-2029
		RECONSTRUCTION - BRIDGES			

•			County	1	P Years
•	TAMP Category			Pas	t Current
CH 10 TO NEW MARIGOLD RD Miles = 1.94	STANDARD OVERLAY	\$900,000	WASHINGTON	3	2025-2029
	REHABILITATION - PAVEMENTS				
AT BOND BRANCH 1.3 MI E OF ILL 127	BRIDGE REPLACEMENT	\$750,000	CLINTON	2	2025-2029
	RECONSTRUCTION - BRIDGES				
ILL 163 TO FRANK SCOTT PKWY	SHOULDER REPAIR	\$1,250,000	ST. CLAIR	2	2024
	MISCELLANEOUS IMPROVEMENTS				
COLLINSVILLE RD TO N 45TH ST IN FAIRMONT CITY Miles = 0.56	STANDARD OVERLAY	\$719,000	ST. CLAIR	1	2025-2029
	REHABILITATION - PAVEMENTS				
COLLINSVILLE RD TO N 45TH ST IN FAIRMONT CITY	CONSTRUCTION ENGINEERING	\$64,000	ST. CLAIR	1	2025-2029
	REHABILITATION - PAVEMENTS				
COUGAR DR: ILLINI DR TO JUNCTION DR; JUNCTION DR: COUGAR DR TO ILL 159 IN GLEN CARBON Miles = 0.36	STANDARD OVERLAY	\$584,000	MADISON	2	2025-2029
	REHABILITATION - PAVEMENTS				
	AT BOND BRANCH 1.3 MI E OF ILL 127  ILL 163 TO FRANK SCOTT PKWY  COLLINSVILLE RD TO N 45TH ST IN FAIRMONT CITY Miles = 0.56  COLLINSVILLE RD TO N 45TH ST IN FAIRMONT CITY  COUGAR DR: ILLINI DR TO JUNCTION DR; JUNCTION DR: COUGAR DR TO ILL 159 IN GLEN CARBON	AT BOND BRANCH 1.3 MI E OF ILL 127  BRIDGE REPLACEMENT  RECONSTRUCTION - BRIDGES  ILL 163 TO FRANK SCOTT PKWY  SHOULDER REPAIR  MISCELLANEOUS IMPROVEMENTS  COLLINSVILLE RD TO N 45TH ST IN FAIRMONT CITY  STANDARD OVERLAY  REHABILITATION - PAVEMENTS  COLLINSVILLE RD TO N 45TH ST IN FAIRMONT CITY  CONSTRUCTION ENGINEERING  REHABILITATION - PAVEMENTS  COUGAR DR: ILLINI DR TO JUNCTION DR; JUNCTION DR: COUGAR DR TO ILL 159 IN GLEN CARBON  Miles = 0.36	AT BOND BRANCH 1.3 MI E OF ILL 127  BRIDGE REPLACEMENT  \$750,000  RECONSTRUCTION - BRIDGES  ILL 163 TO FRANK SCOTT PKWY  SHOULDER REPAIR \$1,250,000  MISCELLANEOUS IMPROVEMENTS  COLLINSVILLE RD TO N 45TH ST IN FAIRMONT CITY STANDARD OVERLAY Miles = 0.56  REHABILITATION - PAVEMENTS  COLLINSVILLE RD TO N 45TH ST IN FAIRMONT CITY CONSTRUCTION ENGINEERING REHABILITATION - PAVEMENTS  COUGAR DR: ILLINI DR TO JUNCTION DR; JUNCTION DR: COUGAR DR TO ILL 159 IN GLEN CARBON Miles = 0.36	Miles = 1.94  REHABILITATION - PAVEMENTS  AT BOND BRANCH 1.3 MI E OF ILL 127  BRIDGE REPLACEMENT \$750,000 CLINTON  RECONSTRUCTION - BRIDGES  ILL 163 TO FRANK SCOTT PKWY  SHOULDER REPAIR \$1,250,000 ST. CLAIR  MISCELLANEOUS IMPROVEMENTS  COLLINSVILLE RD TO N 45TH ST IN FAIRMONT CITY REHABILITATION - PAVEMENTS  COLLINSVILLE RD TO N 45TH ST IN FAIRMONT CITY CONSTRUCTION ENGINEERING \$64,000 ST. CLAIR  REHABILITATION - PAVEMENTS  COUGAR DR: ILLINI DR TO JUNCTION DR: JUNCTION DR: COUGAR DR TO ILL 159 IN GLEN CARBON  Miles = 0.36  MADISON	AT BOND BRANCH 1.3 MI E OF ILL 127  BRIDGE REPLACEMENT  RECONSTRUCTION - BRIDGES  ILL 163 TO FRANK SCOTT PKWY  SHOULDER REPAIR  \$1,250,000  ST. CLAIR  2  COLLINSVILLE RD TO N 45TH ST IN FAIRMONT CITY  REHABILITATION - PAVEMENTS  COLLINSVILLE RD TO N 45TH ST IN FAIRMONT CITY  REHABILITATION - PAVEMENTS  COLLINSVILLE RD TO N 45TH ST IN FAIRMONT CITY  REHABILITATION - PAVEMENTS  COLLINSVILLE RD TO N 45TH ST IN FAIRMONT CITY  REHABILITATION - PAVEMENTS  COLLINSVILLE RD TO N 45TH ST IN FAIRMONT CITY  STANDARD OVERLAY  \$544,000  MADISON  2  COUGAR DR: ILLINI DR TO JUNCTION DR: JUNCTION DR: COUGAR DR TO ILL 159 IN GLEN CARBON  Miles = 0.36

Route / Street	Location	Improvements	Est. Cost	County	MYP Years
	•	TAMP Category		•	Past Current
COUGAR DR JUNCTION DR	COUGAR DR: ILLINI DR TO JUNCTION DR; JUNCTION DR: COUGAR DR TO ILL 159 IN GLEN CARBON	CONSTRUCTION ENGINEERING	\$52,000	MADISON	2 2025-2029
		REHABILITATION - PAVEMENTS			
DOUGLAS/ FREEBURG RD	AT RICHLAND CREEK 1 MI E OF ILL 159	BRIDGE REPLACEMENT	\$400,000	ST. CLAIR	3 2025-2029
		RECONSTRUCTION - BRIDGES			
DR MARTIN LUTHER KING JR DR	COLLINSVILLE AVE TO 8TH ST Miles = 0.25	STANDARD OVERLAY	\$720,000	ST. CLAIR	3 2024
		REHABILITATION - PAVEMENTS			
DR MARTIN LUTHER KING JR DR	COLLINSVILLE AVE TO 8TH ST	CONSTRUCTION ENGINEERING	\$40,000	ST. CLAIR	3 2024
		REHABILITATION - PAVEMENTS			
DR MARTIN LUTHER KING JR DR	N 10 ST TO COLUMBIA PL IN EAST ST LOUIS Miles = 0.43	STANDARD OVERLAY	\$726,000	ST. CLAIR	1 2025-2029
		REHABILITATION - PAVEMENTS			
DR MARTIN LUTHER KING JR DR	N 10 ST TO COLUMBIA PL IN EAST ST LOUIS	CONSTRUCTION ENGINEERING	\$58,000	ST. CLAIR	1 2025-2029
		REHABILITATION - PAVEMENTS			

Location	Improvements	Est. Cost	County	MYP Years
•	TAMP Category		•	Past Current
E WOODLAND RIDGE RD: CEDAR BLUFF DR TO BLUFF MEADOWS DR; CEDAR BLUFF DR: E WOODLAND RIDGE RD TO S MEYER AVE; S MEYER AVE: CEDAR BLUFF DR TO ILL 156 IN VALMEYER Miles = 0.81	STANDARD OVERLAY	\$700,000	MONROE	1 2025-2029
	REHABILITATION - PAVEMENTS			
COTTER ST TO 2ND ST IN WOOD RIVER Miles = 0.45	STANDARD OVERLAY	\$427,000	MADISON	2 2025-2029
	REHABILITATION - PAVEMENTS			
COTTER ST TO 2ND ST IN WOOD RIVER	CONSTRUCTION ENGINEERING	\$51,000	MADISON	2 2025-2029
	REHABILITATION - PAVEMENTS			
2ND ST TO 6TH ST IN WOOD RIVER Miles = 0.47	STANDARD OVERLAY	\$565,000	MADISON	1 2025-2029
	REHABILITATION - PAVEMENTS			
2ND ST TO 6TH ST IN WOOD RIVER	CONSTRUCTION ENGINEERING	\$68,000	MADISON	1 2025-2029
	REHABILITATION - PAVEMENTS			
	E WOODLAND RIDGE RD: CEDAR BLUFF DR TO BLUFF MEADOWS DR; CEDAR BLUFF DR: E WOODLAND RIDGE RD TO S MEYER AVE; S MEYER AVE: CEDAR BLUFF DR TO ILL 156 IN VALMEYER Miles = 0.81  COTTER ST TO 2ND ST IN WOOD RIVER Miles = 0.45  COTTER ST TO 2ND ST IN WOOD RIVER  2ND ST TO 6TH ST IN WOOD RIVER Miles = 0.47	E WOODLAND RIDGE RD: CEDAR BLUFF DR TO BLUFF MEADOWS DR; CEDAR BLUFF DR TO BLUFF MEADOWS DR; CEDAR BLUFF DR: E WOODLAND RIDGE RD TO S MEYER AVE; S MEYER AVE: CEDAR BLUFF DR TO ILL 156 IN VALMEYER Miles = 0.81  REHABILITATION - PAVEMENTS  COTTER ST TO 2ND ST IN WOOD RIVER Miles = 0.45  REHABILITATION - PAVEMENTS  COTTER ST TO 2ND ST IN WOOD RIVER  CONSTRUCTION ENGINEERING  REHABILITATION - PAVEMENTS  2ND ST TO 6TH ST IN WOOD RIVER  STANDARD OVERLAY  REHABILITATION - PAVEMENTS  2ND ST TO 6TH ST IN WOOD RIVER  CONSTRUCTION ENGINEERING  REHABILITATION - PAVEMENTS  2ND ST TO 6TH ST IN WOOD RIVER  CONSTRUCTION ENGINEERING  CONSTRUCTION ENGINEERING	E WOODLAND RIDGE RD: CEDAR BLUFF DR TO BLUFF MEADOWS DR: CEDAR BLUFF DR: E WOODLAND RIDGE RD TO S MEYER AVE; S MEYER AVE: CEDAR BLUFF DR TO ILL 156 IN VALMEYER Miles = 0.81  REHABILITATION - PAVEMENTS  COTTER ST TO 2ND ST IN WOOD RIVER  STANDARD OVERLAY  \$427,000  REHABILITATION - PAVEMENTS  COTTER ST TO 2ND ST IN WOOD RIVER  CONSTRUCTION ENGINEERING  \$51,000  REHABILITATION - PAVEMENTS  2ND ST TO 6TH ST IN WOOD RIVER  STANDARD OVERLAY  \$565,000  REHABILITATION - PAVEMENTS  2ND ST TO 6TH ST IN WOOD RIVER  REHABILITATION - PAVEMENTS  2ND ST TO 6TH ST IN WOOD RIVER  CONSTRUCTION ENGINEERING  \$68,000	E WOODLAND RIDGE RD: CEDAR BLUFF DR TO BLUFF MEADOWS DR; CEDAR BLUFF DR: E WOODLAND RIDGE RD TO S MEYER AVE; S MEYER AVE: CEDAR BLUFF DR TO ILL 156 IN VALMEYER Miles = 0.81  REHABILITATION - PAVEMENTS  COTTER ST TO 2ND ST IN WOOD RIVER  STANDARD OVERLAY  \$427,000  MADISON  REHABILITATION - PAVEMENTS  COTTER ST TO 2ND ST IN WOOD RIVER  CONSTRUCTION ENGINEERING  \$51,000  MADISON  REHABILITATION - PAVEMENTS  2ND ST TO 6TH ST IN WOOD RIVER  STANDARD OVERLAY  \$565,000  MADISON  REHABILITATION - PAVEMENTS  2ND ST TO 6TH ST IN WOOD RIVER  CONSTRUCTION ENGINEERING  \$68,000  MADISON  REHABILITATION - PAVEMENTS

Route / Street	Location	Improvements	Est. Cost	County	MYP Years
		TAMP Category			Past Current
ERWIN PLEGGE BLVD	OLD BETHALTO RD TO ASHBROOK ST IN BETHALTO Miles = 0.49	STANDARD OVERLAY	\$290,000	MADISON	1 2025-2029
		REHABILITATION - PAVEMENTS			
ERWIN PLEGGE BLVD	OLD BETHALTO RD TO ASHBROOK ST IN BETHALTO	CONSTRUCTION ENGINEERING	\$40,000	MADISON	1 2025-2029
		REHABILITATION - PAVEMENTS			
		TELLINGIE INTIGET TAVELLETTE			
ESIC DR	ILL 157 TO UNIVERSITY DR IN EDWARDSVILLE Miles = 0.48	STANDARD OVERLAY	\$280,000	MADISON	2 2025-2029
		REHABILITATION - PAVEMENTS			
ESIC DR	ILL 157 TO UNIVERSITY DR IN EDWARDSVILLE	CONSTRUCTION ENGINEERING	\$34,000	MADISON	2 2025-2029
		REHABILITATION - PAVEMENTS			
		REPRESENTION TAVENERIO			
FALLING SPRINGS RD	ILL CENTRAL GULF RR TO NICKELL AVE IN SAUGET	LIGHTING	\$409,000	ST. CLAIR	2 2025-2029
		MISCELLANEOUS IMPROVEMENTS			
		miodele interest in the remember of			
FALLING SPRINGS RD	ILL CENTRAL GULF RR TO NICKELL AVE IN SAUGET	CONSTRUCTION ENGINEERING	\$33,000	ST. CLAIR	2 2025-2029
		MISCELLANEOUS IMPROVEMENTS			

Route / Street	Location	Improvements	Est. Cost	County	MY	P Years
		TAMP Category			Past	Current
FRANK SCOTT PKWY	CROSS ST IN SHILOH TO ILL 158 Miles = 1.61	NEW CONSTRUCTION	\$6,800,000	ST. CLAIR	11	2024
	SAFETEA-LU HIGH PRIORITY PROJECT. STATE AND/OR L IMPLEMENT. THIS EARMARK WILL BE FUNDED SEPARATELY.	OCAL MATCH REQUIRED. PROJECT MAY REQUIRE	ADDITIONAL STATE AN	ND OR LOCAL FUNDS TO		
		INITIAL CONSTRUCTION - PAVEMENTS				
FREEBURG AVE	AT ILL 158 & ILL 13 IN BELLEVILLE	INTERSECTION RECONSTN	\$1,000,000	ST. CLAIR	7	2024
		RECONSTRUCTION - PAVEMENTS				
GHENT RD	CHRISTINA CT TO N MAIN ST IN COLUMBIA Miles = 0.30	RECONSTRUCTION	\$690,000	MONROE	2	2025-2029
		RECONSTRUCTION - PAVEMENTS				
HARTMAN LN	AT CENTRAL PARK DR IN O'FALLON	INTERSECTION IMPROVEMENT	\$398,000	ST. CLAIR	4	2024
		SAFETY				
HOLLOW AVE	0.1 MI W OF WAGGONER AVE TO N HICKORY ST Miles = 0.49	RECONSTRUCTION	\$1,500,000	JERSEY	2	2024
		RECONSTRUCTION - PAVEMENTS				

Route / Street	Location	Improvements	Est. Cost	County	MYP Years
•		TAMP Category			Past Current
KASKASKIA RD	LL RD TO MM RD Miles = 1.41	RECONSTRUCTION	\$2,050,000	MONROE	2 2025-2029
		RECONSTRUCTION - PAVEMENTS			
KEEBLER RD	LORRY LN TO N OF W MAIN ST Miles = 0.28	STANDARD OVERLAY	\$409,000	MADISON	3 2024
		REHABILITATION - PAVEMENTS			
KEEBLER RD	LORRY LN TO N OF W MAIN ST	CONSTRUCTION ENGINEERING	\$39,000	MADISON	3 2024
		REHABILITATION - PAVEMENTS			
KINGSBURY DR KENWOOD DR GILBERT ST	N 17TH ST TO KINSELLA AVE IN SWANSEA Miles = 0.49	STANDARD OVERLAY	\$564,000	ST. CLAIR	2 2025-2029
		REHABILITATION - PAVEMENTS			
KINGSBURY DR KENWOOD DR GILBERT ST	N 17TH ST TO KINSELLA AVE IN SWANSEA	CONSTRUCTION ENGINEERING	\$68,000	ST. CLAIR	2 2025-2029
GIEBERT ST		REHABILITATION - PAVEMENTS			
KINOKA RD	E OF NB I-57 RAMP TO ILL 37 Miles = 1.21	STANDARD OVERLAY	\$1,875,000	MARION	2 2025-2029
		REHABILITATION - PAVEMENTS			

Route / Street	Location	Improvements	Est. Cost	County	M	YP Years
	•	TAMP Category		•	Pa	ast Current
KLINE RD	AT FLAT CREEK 1 MI NW OF VERNON	BRIDGE REPLACEMENT	\$500,000	MARION	4	2024
		RECONSTRUCTION - BRIDGES				
LEBANON RD	OVER CSX RR 0.2 MI E OF CLAY SCHOOL RD TO 0.5 MI W OF LONGHI RD	RR GRADE SEPARATION	\$1,484,000	MADISON	2	2024
		INITIAL CONSTRUCTION - BRIDGES				
LEE RD	AT SUGAR CREEK 3.8 MI W OF ST ROSE RD	BRIDGE REPLACEMENT	\$1,625,000	MADISON CLINTON	2	2025-2029
		RECONSTRUCTION - BRIDGES				
LINCOLN AVE STATE ST	LINCOLN AVE: E JACKSON ST TO STATE ST; STATE ST: WILLOW DR TO SMILEY ST IN O'FALLON Miles = 1.34	STANDARD OVERLAY	\$745,000	ST. CLAIR	1	2025-2029
		REHABILITATION - PAVEMENTS				
LONGACRE DR	UNION HILL RD TO ILL 159 Miles = 1.01	STANDARD OVERLAY	\$561,000	ST. CLAIR	3	2024
		REHABILITATION - PAVEMENTS				
LONGACRE DR	UNION HILL RD TO ILL 159	CONSTRUCTION ENGINEERING	\$16,000	ST. CLAIR	3	2024
		REHABILITATION - PAVEMENTS				

Location	Improvements	Est. Cost	County	MYP Years
	TAMP Category		•	Past Current
27TH ST TO 25TH ST IN GRANITE CITY Miles = 0.35	STANDARD OVERLAY	\$624,000	MADISON	1 2025-2029
	REHABILITATION - PAVEMENTS			
27TH ST TO 25TH ST IN GRANITE CITY	CONSTRUCTION ENGINEERING	\$59,000	MADISON	1 2025-2029
	REHABILITATION - PAVEMENTS			
25TH ST TO 23RD ST IN GRANITE CITY Miles = 0.29	STANDARD OVERLAY	\$545,000	MADISON	2 2025-2029
	REHABILITATION - PAVEMENTS			
25TH ST TO 23RD ST IN GRANITE CITY	CONSTRUCTION ENGINEERING	\$52,000	MADISON	2 2025-2029
	REHABILITATION - PAVEMENTS			
14TH ST TO 12TH ST IN MADISON Miles = 0.23	STANDARD OVERLAY	\$416,000	MADISON	2 2025-2029
	REHABILITATION - PAVEMENTS			
14TH ST TO 12TH ST IN MADISON	CONSTRUCTION ENGINEERING	\$40,000	MADISON	2 2025-2029
	REHABILITATION - PAVEMENTS			
	27TH ST TO 25TH ST IN GRANITE CITY Miles = 0.35  27TH ST TO 25TH ST IN GRANITE CITY  25TH ST TO 23RD ST IN GRANITE CITY Miles = 0.29  25TH ST TO 23RD ST IN GRANITE CITY Miles = 0.23	TAMP Category  27TH ST TO 25TH ST IN GRANITE CITY  STANDARD OVERLAY  REHABILITATION - PAVEMENTS  27TH ST TO 25TH ST IN GRANITE CITY  CONSTRUCTION ENGINEERING  REHABILITATION - PAVEMENTS  25TH ST TO 23RD ST IN GRANITE CITY  Miles = 0.29  REHABILITATION - PAVEMENTS  25TH ST TO 23RD ST IN GRANITE CITY  CONSTRUCTION ENGINEERING  REHABILITATION - PAVEMENTS  14TH ST TO 12TH ST IN MADISON  STANDARD OVERLAY  Miles = 0.23  REHABILITATION - PAVEMENTS  14TH ST TO 12TH ST IN MADISON  CONSTRUCTION ENGINEERING  REHABILITATION - PAVEMENTS  14TH ST TO 12TH ST IN MADISON  CONSTRUCTION ENGINEERING	TAMP Category  27TH ST TO 25TH ST IN GRANITE CITY  STANDARD OVERLAY  S624,000  REHABILITATION - PAVEMENTS  27TH ST TO 25TH ST IN GRANITE CITY  CONSTRUCTION ENGINEERING  \$59,000  REHABILITATION - PAVEMENTS  25TH ST TO 23RD ST IN GRANITE CITY  STANDARD OVERLAY  \$545,000  REHABILITATION - PAVEMENTS  25TH ST TO 23RD ST IN GRANITE CITY  CONSTRUCTION ENGINEERING  \$52,000  REHABILITATION - PAVEMENTS  14TH ST TO 12TH ST IN MADISON  Miles = 0.23  REHABILITATION - PAVEMENTS  14TH ST TO 12TH ST IN MADISON  CONSTRUCTION ENGINEERING  \$416,000  14TH ST TO 12TH ST IN MADISON  CONSTRUCTION ENGINEERING  \$40,000	TAMP Category  27TH ST TO 25TH ST IN GRANITE CITY  STANDARD OVERLAY  \$624,000 MADISON  REHABILITATION - PAVEMENTS  27TH ST TO 25TH ST IN GRANITE CITY  CONSTRUCTION ENGINEERING  REHABILITATION - PAVEMENTS  25TH ST TO 23RD ST IN GRANITE CITY  STANDARD OVERLAY  \$545,000 MADISON  REHABILITATION - PAVEMENTS  25TH ST TO 23RD ST IN GRANITE CITY  CONSTRUCTION ENGINEERING  \$52,000 MADISON  REHABILITATION - PAVEMENTS  14TH ST TO 12TH ST IN MADISON  STANDARD OVERLAY  \$416,000 MADISON  MADISON  14TH ST TO 12TH ST IN MADISON  CONSTRUCTION ENGINEERING  \$40,000 MADISON  MADISON

Location	Improvements	Est. Cost	County	MYP Years
	TAMP Category			Past Current
12TH ST TO 7TH ST IN MADISON Miles = 0.33	STANDARD OVERLAY	\$532,000	MADISON	3 <b>2024</b>
	REHABILITATION - PAVEMENTS			
12TH ST TO 7TH ST IN MADISON	CONSTRUCTION ENGINEERING	\$51,000	MADISON	3 2024
	REHABILITATION - PAVEMENTS			
7TH ST TO 3RD ST IN MADISON Miles = 0.29	STANDARD OVERLAY	\$540,000	MADISON	4 2024
	REHABILITATION - PAVEMENTS			
E OF MAIN ST TO SHILOH HEIGHTS DR IN SHILOH	SAFETY IMPROVEMENTS	\$570,000	ST. CLAIR	2 2025-2029
	SAFETY			
E OF MAIN ST TO SHILOH HEIGHTS DR IN SHILOH	CONSTRUCTION ENGINEERING	\$64,000	ST. CLAIR	2 2025-2029
	SAFETY			
AT ILL 4 IN LEBANON	INTERSECTION IMPROVEMENT	\$2,003,000	ST. CLAIR	1 2024
	SAFETY			
	12TH ST TO 7TH ST IN MADISON Miles = 0.33  12TH ST TO 7TH ST IN MADISON  7TH ST TO 3RD ST IN MADISON Miles = 0.29  E OF MAIN ST TO SHILOH HEIGHTS DR IN SHILOH  E OF MAIN ST TO SHILOH HEIGHTS DR IN SHILOH	12TH ST TO 7TH ST IN MADISON Miles = 0.33  REHABILITATION - PAVEMENTS  12TH ST TO 7TH ST IN MADISON  CONSTRUCTION ENGINEERING  REHABILITATION - PAVEMENTS  7TH ST TO 3RD ST IN MADISON  STANDARD OVERLAY  Miles = 0.29  REHABILITATION - PAVEMENTS  E OF MAIN ST TO SHILOH HEIGHTS DR IN SHILOH  SAFETY IMPROVEMENTS  E OF MAIN ST TO SHILOH HEIGHTS DR IN SHILOH  CONSTRUCTION ENGINEERING  SAFETY  AT ILL 4 IN LEBANON  INTERSECTION IMPROVEMENT	TAMP Category  12TH ST TO 7TH ST IN MADISON  STANDARD OVERLAY  \$532,000  REHABILITATION - PAVEMENTS  12TH ST TO 7TH ST IN MADISON  CONSTRUCTION ENGINEERING  \$51,000  REHABILITATION - PAVEMENTS  TH ST TO 3RD ST IN MADISON  STANDARD OVERLAY  \$540,000  REHABILITATION - PAVEMENTS  E OF MAIN ST TO SHILOH HEIGHTS DR IN SHILOH  SAFETY  E OF MAIN ST TO SHILOH HEIGHTS DR IN SHILOH  CONSTRUCTION ENGINEERING  \$64,000  SAFETY  AT ILL 4 IN LEBANON  INTERSECTION IMPROVEMENT  \$2,003,000	TÂMP Category  12TH ST TO 7TH ST IN MADISON  STANDARD OVERLAY  \$532,000 MADISON  REHABILITATION - PAVEMENTS  12TH ST TO 7TH ST IN MADISON  CONSTRUCTION ENGINEERING  S51,000 MADISON  REHABILITATION - PAVEMENTS  7TH ST TO 3RD ST IN MADISON  STANDARD OVERLAY  \$540,000 MADISON  MILES = 0.29  REHABILITATION - PAVEMENTS  E OF MAIN ST TO SHILOH HEIGHTS DR IN SHILOH  SAFETY  E OF MAIN ST TO SHILOH HEIGHTS DR IN SHILOH  CONSTRUCTION ENGINEERING  S464,000 ST. CLAIR  SAFETY  AT ILL 4 IN LEBANON  INTERSECTION IMPROVEMENT  \$2,003,000 ST. CLAIR

Route / Street	Location	Improvements	Est. Cost	County	MYP Years
	•	TAMP Category		•	Past Current
MCALLISTER ST	ILL 4 TO HERMAN ST IN LEBANON Miles = 0.16	RECONSTRUCTION	\$475,000	ST. CLAIR	8 <b>2024</b>
		RECONSTRUCTION - PAVEMENTS			
MILTON RD	WORDEN AVE TO EDGEWOOD AVE IN ALTON Miles = 0.32	STANDARD OVERLAY	\$550,000	MADISON	2 2025-2029
		REHABILITATION - PAVEMENTS			
MILTON RD	WORDEN AVE TO EDGEWOOD AVE IN ALTON	CONSTRUCTION ENGINEERING	\$66,000	MADISON	2 2025-2029
		REHABILITATION - PAVEMENTS			
MOUSETTE LN	I-255 TO CAROL ST IN CAHOKIA HEIGHTS	LIGHTING	\$504,000	ST. CLAIR	1 2025-2029
		MISCELLANEOUS IMPROVEMENTS			
MOUSETTE LN	I-255 TO CAROL ST IN CAHOKIA HEIGHTS	CONSTRUCTION ENGINEERING	\$48,000	ST. CLAIR	1 2025-2029
		MISCELLANEOUS IMPROVEMENTS			
N 17TH ST	ILL 161 TO N MAIN ST	P.E. (PHASE II)	\$100,000	ST. CLAIR	1 2025-2029
		RECONSTRUCTION - PAVEMENTS			

Route / Street	Location	Improvements	Est. Cost	County	MYP Years
		TAMP Category			Past Current
N 17TH ST	ILL 161 TO N MAIN ST Miles = 1.94	RECONSTRUCTION	\$850,000	ST. CLAIR	1 2025-2029
		RECONSTRUCTION - PAVEMENTS			
N 17TH ST	ILL 161 TO N MAIN ST	CONSTRUCTION ENGINEERING	\$32,000	ST. CLAIR	1 2025-2029
		RECONSTRUCTION - PAVEMENTS			
N GREEN MOUNT RD	S OF FRANK SCOTT PKWY TO 0.3 MI N OF LEBANON AVE IN SHILOH	P.E. (PHASE I)	\$80,000	ST. CLAIR	2 2025-2029
		REHABILITATION - PAVEMENTS			
N GREEN MOUNT RD	AT RICHLAND CREEK 0.1 MI S OF FRANK SCOTT PKWY IN SHILOH	P.E. (FEASIBILITY STUDY)	\$250,000	ST. CLAIR	1 2025-2029
		MISCELLANEOUS IMPROVEMENTS			
NE 250 AVE	AT UNNAMED STREAM 2.4 MI N OF ILL 108	P.E. (PHASE I)	\$56,000	GREENE	2 2025-2029
		RECONSTRUCTION - BRIDGES			
NE 250 AVE	AT UNNAMED STREAM 2.4 MI N OF ILL 108	BRIDGE REPLACEMENT	\$320,000	GREENE	2 2025-2029
		RECONSTRUCTION - BRIDGES			

Route / Street	Location	Improvements	Est. Cost	County	MYP Years
	•	TAMP Category		•	Past Current
NORTH RD ILL 161 EXT	AT POPLAR CREEK 0.5 MI N OF HELM	BRIDGE REPLACEMENT	\$1,570,000	MARION	4 2025-2029
	ILLINOIS SPECIAL BRIDGE PROGRAM LOCAL PROJECT; CO	ONTINGENT UPON LOCAL AGENCY PROVIDING M	IATCHING FUNDS.		
		RECONSTRUCTION - BRIDGES			
NORTH RD ILL 161 EXT	AT POPLAR CREEK 0.5 MI N OF HELM	CONSTRUCTION ENGINEERING	\$144,000	MARION	2 2025-2029
	ILLINOIS SPECIAL BRIDGE PROGRAM LOCAL PROJECT; CO	ONTINGENT UPON LOCAL AGENCY PROVIDING N	IATCHING FUNDS.		
		RECONSTRUCTION - BRIDGES			
OLD COLLINSVILLE	AT RICHLAND CREEK 0.1 MI S OF CREEKSIDE DR IN SWANSEA	BRIDGE REPLACEMENT	\$1,330,000	ST. CLAIR	1 2025-2029
	ILLINOIS SPECIAL BRIDGE PROGRAM LOCAL PROJECT; CO	ONTINGENT UPON LOCAL AGENCY PROVIDING M	IATCHING FUNDS.		
		RECONSTRUCTION - BRIDGES			
OLD COLLINSVILLE	AT RICHLAND CREEK 0.1 MI S OF CREEKSIDE DR IN SWANSEA	CONSTRUCTION ENGINEERING	\$48,000	ST. CLAIR	1 2025-2029
	ILLINOIS SPECIAL BRIDGE PROGRAM LOCAL PROJECT; CO	ONTINGENT UPON LOCAL AGENCY PROVIDING M	IATCHING FUNDS.		
		RECONSTRUCTION - BRIDGES			
OLD RIPLEY RD	AT SHOAL CREEK 2.8 MI N OF OLD RIPLEY	BRIDGE REPLACEMENT	\$2,100,000	BOND	1 2025-2029
		RECONSTRUCTION - BRIDGES			

Route / Street	Location	Improvements	Est. Cost	County	MYP Years
		TAMP Category			Past Current
OTTERVILLE RD	MAIN ST IN OTTERVILLE TO ILL 3 Miles = 3.83	RECONSTRUCTION	\$1,250,000	JERSEY	1 2025-2029
		RECONSTRUCTION - PAVEMENTS			
PALOMINO DR	AT BRANCH LITTLE PIASA 0.3 MI W OF INDIAN LAKE RD	BRIDGE REPLACEMENT	\$325,000	JERSEY	2 2025-2029
		RECONSTRUCTION - BRIDGES			
PANAMA AVE	N OF SORENTO AVE TO RENKEN LN	P.E. (PHASE I)	\$1,000,000	BOND	1 2025-2029
		REHABILITATION - PAVEMENTS			
PIERCE LN	0.2 MI N OF STAMPER LN TO STAMPER LN IN GODFREY Miles = 0.16	RECONSTRUCTION	\$529,000	MADISON	4 2024
		RECONSTRUCTION - PAVEMENTS			
PROVIDENCE RD	SE 450 ST TO 1.1 MI S OF SE 450 ST IN JALAPA	P.E. (PHASE II)	\$100,000	GREENE	1 2025-2029
		REHABILITATION - PAVEMENTS			
PROVIDENCE RD	SE 450 ST TO 1.1 MI S OF SE 450 ST IN JALAPA Miles = 1.06	STANDARD OVERLAY	\$1,000,000	GREENE	1 2025-2029
		REHABILITATION - PAVEMENTS			

Route / Street	Location	Improvements	Est. Cost	County	MYP Years
		TAMP Category			Past Current
PROVIDENCE RD	1.4 MI N OF SE 625 ST IN JALAPA TO SE 625 ST	P.E. (PHASE I) P.E. (PHASE II)	\$100,000	GREENE	2 <b>2024</b>
		REHABILITATION - PAVEMENTS			
PROVIDENCE RD	1.4 MI N OF SE 625 ST IN JALAPA TO SE 625 ST Miles = 1.44	STANDARD OVERLAY	\$840,000	GREENE	2 2025-2029
		REHABILITATION - PAVEMENTS			
QUEENY AVE FALLING SPRINGS RD CURTIS STEINBERG DR	QUEENY AVE: 0.1 MI W OF ILL 3 TO FALLING SPRINGS RD; FALLING SPRINGS RD: QUEENY AVE TO CURTIS STEINBERG DR; CURTIS STEINBERG DR: FALLING SPRINGS RD TO W OF SAUGET BUSINESS BLVD	LIGHTING	\$680,000	ST. CLAIR	3 2024
		MISCELLANEOUS IMPROVEMENTS			
QUEENY AVE FALLING SPRINGS RD CURTIS STEINBERG DR	QUEENY AVE: 0.1 MI W OF ILL 3 TO FALLING SPRINGS RD; FALLING SPRINGS RD: QUEENY AVE TO CURTIS STEINBERG DR; CURTIS STEINBERG DR: FALLING SPRINGS RD TO W OF SAUGET BUSINESS BLVD	CONSTRUCTION ENGINEERING	\$52,000	ST. CLAIR	3 2024
		MISCELLANEOUS IMPROVEMENTS			
RIGGIN RD	BOUSE RD TO ILL 162 / EDWARDSVILLE RD IN TROY Miles = 0.87	RECONSTRUCTION	\$791,000	MADISON	1 2025-2029
		RECONSTRUCTION - PAVEMENTS			

Route / Street	Location	Improvements	Est. Cost	County	MYP Years
	•	TAMP Category			Past Current
RIGGIN RD	BOUSE RD TO ILL 162 / EDWARDSVILLE RD IN TROY	CONSTRUCTION ENGINEERING	\$29,000	MADISON	1 2025-2029
		RECONSTRUCTION - PAVEMENTS			
S KOSSUTH ST E MADISON ST / URBANA RD	S KOSSUTH ST: WASHINGTON AVE TO E MADISON ST; E MADISON ST / URBANA RD: S KOSSUTH ST TO JOTHAM CT IN MILLSTADT	SIDEWALKS	\$574,000	ST. CLAIR	2 2025-2029
		MISCELLANEOUS IMPROVEMENTS	]		
S KOSSUTH ST E MADISON ST / URBANA RD	S KOSSUTH ST: WASHINGTON AVE TO E MADISON ST; E MADISON ST / URBANA RD: S KOSSUTH ST TO JOTHAM CT IN MILLSTADT	CONSTRUCTION ENGINEERING	\$56,000	ST. CLAIR	2 2025-2029
		MISCELLANEOUS IMPROVEMENTS	1		
S MORELAND RD	ILL 140 TO ILL 143 Miles = 4.99	STANDARD OVERLAY	\$2,600,000	MADISON	3 2024
		REHABILITATION - PAVEMENTS	]		
S UNIVERSITY DR (NORTHBOUND)	UNIVERSITY PARK DR TO STADIUM DR IN EDWARDSVILLE Miles = 0.90	STANDARD OVERLAY	\$646,000	MADISON	2 2025-2029
		REHABILITATION - PAVEMENTS	]		
S UNIVERSITY DR (NORTHBOUND)	UNIVERSITY PARK DR TO STADIUM DR IN EDWARDSVILLE	CONSTRUCTION ENGINEERING	\$52,000	MADISON	2 2025-2029
		REHABILITATION - PAVEMENTS	]		
			1		

Route / Street	Location	Improvements	Est. Cost	County	MYP Years
		TAMP Category			Past Current
SHANGHAI RD	AT EAST FORK KASKASKIA RIVER 1.3 MI W OF ST. PETER RD	BRIDGE REPLACEMENT	\$465,000	MARION	1 2025-2029
		RECONSTRUCTION - BRIDGES			
SHANGHAI RD	AT EAST FORK KASKASKIA RIVER 1.3 MI W OF ST. PETER RD	CONSTRUCTION ENGINEERING	\$36,000	MARION	1 2025-2029
		RECONSTRUCTION - BRIDGES			
SILVER CREEK RD	AT SILVER CREEK TRIB E OF BEST LN	BRIDGE REPLACEMENT	\$1,200,000	MADISON	4 2024
		RECONSTRUCTION - BRIDGES			
SPOTSYLVANIA ST	S VAN BUREN ST TO NEW BALDWIN RD IN NEW ATHENS Miles = 0.98	STANDARD OVERLAY	\$483,000	ST. CLAIR	2 2024
		REHABILITATION - PAVEMENTS			
SPOTSYLVANIA ST	S VAN BUREN ST TO NEW BALDWIN RD IN NEW ATHENS	CONSTRUCTION ENGINEERING	\$38,000	ST. CLAIR	2 2024
		REHABILITATION - PAVEMENTS			
ST LOUIS AVE	BROADWAY ST TO COTTER ST IN EAST ALTON Miles = 0.38	STANDARD OVERLAY	\$570,000	MADISON	1 2025-2029
		REHABILITATION - PAVEMENTS			

Route / Street	Location	Improvements	Est. Cost	County	MYP Years
		TAMP Category			Past Current
ST LOUIS AVE	BROADWAY ST TO COTTER ST IN EAST ALTON	CONSTRUCTION ENGINEERING	\$68,000	MADISON	1 2025-2029
		REHABILITATION - PAVEMENTS			
STOLLE RD	AT TRIPLE LAKES RD	INTERSECTION IMPROVEMENT	\$1,167,000	ST. CLAIR	3 2024
		SAFETY			
STOLLE RD	AT TRIPLE LAKES RD	CONSTRUCTION ENGINEERING	\$72,000	ST. CLAIR	3 2024
		SAFETY			
SULLIVAN DR	HUNTWOOD RD TO ILL 161 IN BELLEVILLE Miles = 0.71	STANDARD OVERLAY	\$744,000	ST. CLAIR	1 2024
		REHABILITATION - PAVEMENTS			
SULLIVAN DR	HUNTWOOD RD TO ILL 161 IN BELLEVILLE	CONSTRUCTION ENGINEERING	\$32,000	ST. CLAIR	1 2024
		REHABILITATION - PAVEMENTS			
SUMMIT AVE	ALCO DR TO DOONER DR IN COLLINSVILLE Miles = 0.06	STANDARD OVERLAY	\$390,000	MADISON	1 2025-2029
		REHABILITATION - PAVEMENTS			

Route / Street	Location	Improvements	Est. Cost	County	MYP Years
		TAMP Category			Past Current
SUMMIT AVE	ALCO DR TO DOONER DR IN COLLINSVILLE	CONSTRUCTION ENGINEERING	\$52,000	MADISON	1 2025-2029
		REHABILITATION - PAVEMENTS			
TOLLE LN	GODFREY RD TO 0.3 MI E OF GODFREY RD IN GODFREY Miles = 0.25	RECONSTRUCTION	\$595,000	MADISON	2 2025-2029
		RECONSTRUCTION - PAVEMENTS			
TOLLE LN	UP RR TO HUMBERT RD IN GODFREY Miles = 0.24	RECONSTRUCTION	\$613,000	MADISON	1 2025-2029
		RECONSTRUCTION - PAVEMENTS			
TRIPLE LAKES RD	AT PRAIRIE DUPONT CREEK 0.1 MI S OF ILL 157	BRIDGE REPLACEMENT	\$3,610,000	ST. CLAIR	3 2024
	ILLINOIS SPECIAL BRIDGE PROGRAM LOCAL PROJECT; (	CONTINGENT UPON LOCAL AGENCY PROVIDING I	MATCHING FUNDS.		
		RECONSTRUCTION - BRIDGES			
TRIPLE LAKES RD	AT PRAIRIE DUPONT CREEK 0.1 MI S OF ILL 157	CONSTRUCTION ENGINEERING	\$192,000	ST. CLAIR	2 2024
	ILLINOIS SPECIAL BRIDGE PROGRAM LOCAL PROJECT; (	CONTINGENT UPON LOCAL AGENCY PROVIDING I	MATCHING FUNDS.		
		RECONSTRUCTION - BRIDGES			

Route / Street	Location	Improvements	Est. Cost	County	MY	P Years
		TAMP Category			Pas	t Current
TROY BLVD	ILL 162 TO COLLINSVILLE RD Miles = 0.65	NEW CONSTRUCTION	\$2,500,000	MADISON	4	2025-2029
		INITIAL CONSTRUCTION - PAVEMENTS				
TROY RD	S OF FRANKLIN AVE TO S OF 4TH AVE IN EDWARDSVILLE Miles = 0.33	STANDARD OVERLAY	\$602,000	MADISON	3	2024
		REHABILITATION - PAVEMENTS				
TROY RD	S OF FRANKLIN AVE TO S OF 4TH AVE IN EDWARDSVILLE	CONSTRUCTION ENGINEERING	\$67,000	MADISON	3	2024
		REHABILITATION - PAVEMENTS				
VARIOUS	DISTRICTWIDE CMAQ PROJECTS	MISCELLANEOUS PROJECTS	\$6,874,000	DISTRICT-WIDE	6	2024
		MISCELLANEOUS IMPROVEMENTS				
VARIOUS	DISTRICTWIDE CMAQ PROJECTS	MISCELLANEOUS PROJECTS	\$20,588,000	DISTRICT-WIDE	5	2025-2029
		MISCELLANEOUS IMPROVEMENTS				
W AIRLINE DR	MAIN ST TO 9TH ST IN EAST ALTON Miles = 0.63	STANDARD OVERLAY	\$570,000	MADISON	3	2024
		REHABILITATION - PAVEMENTS				

Route / Street	Location	Improvements	Est. Cost	County	MYP Years
		TAMP Category			Past Current
W AIRLINE DR	MAIN ST TO 9TH ST IN EAST ALTON	CONSTRUCTION ENGINEERING	\$55,000	MADISON	3 <b>2024</b>
		REHABILITATION - PAVEMENTS			
W MAIN ST	37TH ST TO 28TH ST IN BELLEVILLE Miles = 0.62	STANDARD OVERLAY	\$830,000	ST. CLAIR	1 2025-2029
		REHABILITATION - PAVEMENTS			
W MAIN ST	37TH ST TO 28TH ST IN BELLEVILLE	CONSTRUCTION ENGINEERING	\$20,000	ST. CLAIR	1 2025-2029
		REHABILITATION - PAVEMENTS			
WOOD RIVER AVE	WOOD RIVER NCL TO S OF ECKHARD AVE Miles = 0.54	STANDARD OVERLAY	\$575,000	MADISON	6 2024
		REHABILITATION - PAVEMENTS			
WOOD RIVER AVE	S OF ECKHARD AVE TO FERGUSON AVE IN WOOD RIVER	STANDARD OVERLAY	\$451,000	MADISON	5 2024
	Miles = 0.47	REHABILITATION - PAVEMENTS			

# **DISTRICT OVERVIEW** FY 2024-2029



# **DISTRICT 9**

**1,462** MILES OF HIGHWAYS



**763** BRIDGES



9 MILLION
MILES OF TRAVEL
DAILY



\$1.4 BILLION FOR IMPROVEMENTS DURING FY 2024-2029

# MAJOR DISTRICT HIGHWAY PROJECTS BY COUNTY

#### **ALEXANDER**

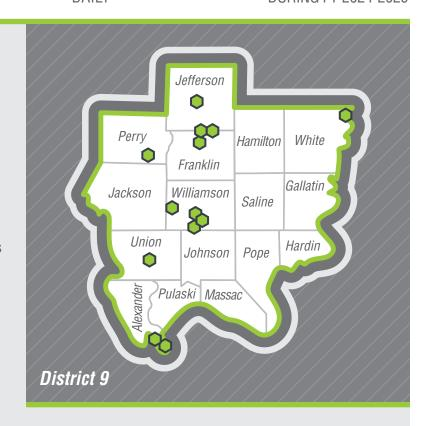
- **U.S. 51/60/62:** \$116 million for bridge replacement over the Ohio River 1 mile south of Cairo.
- **1-57:** \$50 million for bridge painting and bridge deck overlay for the Mississippi River Bridge in Cairo.

#### **FRANKLIN**

 Illinois 154: \$18.3 million for bridge replacement and adding a bikeway from Larry Foster Parkway to Illinois 37.

#### FRANKLIN & JEFFERSON

- I-57: \$143 million for additional lanes for 16.5 miles and bridge replacements along critical freight corridor from 2.5 miles south of Illinois 154 to the I-64 south tri-level interchange in Mount Vernon.
- Illinois 37: \$36.6 million for resurfacing 13.8 miles from Campground Road in Bonnie to Illinois 14 in Benton.



#### **JEFFERSON**

• I-57/I-64: \$48 million for interchange reconstruction and bridge replacement at the Illinois 15 interchange in Mount Vernon.

#### **PERRY**

• Illinois 152: \$13.5 million for resurfacing 6.8 miles from Illinois 127 to U.S. 51.

#### UNION

Illinois 146: \$10.5 million for reconstruction of 1.4 miles from Illinois 127 to Old U.S. 51 in Anna.

#### WHITE

• I-64: \$160 million for a bridge replacement at Wabash River.

#### WILLIAMSON

- 1-57: \$48 million for additional lanes for 7.9 miles from I-24 to south of Old Illinois 13 in Marion.
- Illinois 13: \$39 million for additional lanes for 2 miles and bridge replacement from Spillway Road to Shawnee Trail.
- I-24: \$24.2 million for resurfacing 13.6 miles and bridge deck overlays from I-57 to U.S. 45 north of Vienna.
- Illinois 37: \$17.9 million for resurfacing 7.8 miles, new shoulders, intersection reconstruction and utility adjustments from Wildcat Drive to Illinois 148.



Route / Street	Location	Improvements	Est. Cost	County	MYP Years
		TAMP Category			Past Current
l 24	I-57 INTCHG IN WILLIAMSON CO TO US 45 N OF VIENNA Miles = 13.64	SMART OVERLAY	\$21,000,000	JOHNSON WILLIAMSON	5 <b>2024</b>
		PRESERVATION - PAVEMENTS			
l 24 l 57	I-57 INTCHG IN WILLIAMSON CO TO US 45 N OF VIENNA	BRIDGE DECK OVERLAY	\$3,200,000	JOHNSON WILLIAMSON	4 2024
		PRESERVATION - BRIDGES			
I 24	OVER PULLEY'S MILL RD & LITTLE SALINE CREEK 1.7 MI SW OF I-57	BRIDGE DECK OVERLAY BRIDGE PAINTING	\$3,400,000	JOHNSON	4 2024
		PRESERVATION - BRIDGES			
I 24	FT MASSAC REST AREA IN METROPOLIS	PARKING IMPROVEMENT	\$2,000,000	MASSAC	1 2025-2029
		MISCELLANEOUS IMPROVEMENTS			

Route / Street	Location	Improvements	Est. Cost	County	MYP Years
	•	TAMP Category		•	Past Current
I 24	OHIO RIVER BRIDGE AT ECL OF METROPOLIS	BRIDGE DECK OVERLAY BRIDGE REPAIR	\$8,000,000	MASSAC	8 2025-2029
	ILLINOIS LEAD AGENCY; KENTUCKY AND ILLINOIS WILL S	SHARE COST EQUALLY.			
		PRESERVATION - BRIDGES			
l 24	OHIO RIVER BRIDGE AT ECL OF METROPOLIS	BRIDGE PAINTING	\$20,000,000	MASSAC	4 2025-2029
	ILLINOIS LEAD AGENCY; KENTUCKY AND ILLINOIS WILL S	SHARE COST EQUALLY.			
		PRESERVATION - BRIDGES			
I 24	OHIO RIVER BRIDGE AT ECL OF METROPOLIS	BRIDGE DECK REPAIRS	\$750,000	MASSAC	1 2024
	ILLINOIS LEAD AGENCY; KENTUCKY AND ILLINOIS WILL S	SHARE COST EQUALLY.			
		MAINTENANCE - BRIDGES			
I 57	MISSISSIPPI RIVER BRIDGE AT WCL OF CAIRO	BRIDGE PAINTING	\$40,000,000	ALEXANDER	5 2025-2029
	ILLINOIS LEAD AGENCY; MISSOURI AND ILLINOIS WILL SE	HARE COST EQUALLY.			
		PRESERVATION - BRIDGES			
l 57	MISSISSIPPI RIVER BRIDGE AT WCL OF CAIRO	CONSTRUCTION ENGINEERING	\$4,000,000	ALEXANDER	2 2025-2029
	ILLINOIS LEAD AGENCY; MISSOURI AND ILLINOIS WILL SE	HARE COST EQUALLY.			
		PRESERVATION - BRIDGES			

Route / Street	Location	Improvements	Est. Cost	County	MYP Years
		TAMP Category			Past Current
l 57	MISSISSIPPI RIVER BRIDGE AT WCL OF CAIRO	BRIDGE DECK OVERLAY	\$6,000,000	ALEXANDER	2 2025-2029
	ILLINOIS LEAD AGENCY; MISSOURI AND ILLINOIS WILL SHA	ARE COST EQUALLY.			
		PRESERVATION - BRIDGES			
I 57 US 51	MISSISSIPPI RIVER IN CAIRO TO PERKS RD 1.2 MI S OF UNION CO LINE	MICROSURFACING JOINT REPAIR	\$1,400,000	ALEXANDER PULASKI	1 2024
		PRESERVATION - PAVEMENTS			
I 57 US 51	MISSISSIPPI RIVER IN CAIRO TO 1.3 MI N OF MOUNDS RD Miles = 8.96	RECONSTRUCTION	\$80,000,000	ALEXANDER PULASKI	4 2025-2029
Roadway Information		RECONSTRUCTION - PAVEMENTS			
	<u>x Pct NHS</u> 3.0 Y		1		
•	3.1 Y				
I 57 US 51	1.3 MI N OF MOUNDS RD TO PULASKI RD Miles = 4.12	STANDARD OVERLAY	\$8,000,000	PULASKI	3 2025-2029
Roadway Information		REHABILITATION - PAVEMENTS			
Miles AADT Truck	<u>x Pct NHS</u> 3.1 Y		ı		
I 57 US 51	PULASKI RD TO PERKS RD Miles = 7.64	STANDARD OVERLAY	\$13,000,000	PULASKI	4 2025-2029
Roadway Information		REHABILITATION - PAVEMENTS			
	<u>x Pct NHS</u> 3.3 Y		'		

Location	Improvements	Est. Cost	County	MYP Years
	TAMP Category			Past Current
AT CACHE RIVER 3.8 MI S OF UNION CO LINE	BRIDGE REPLACEMENT	\$14,000,000	PULASKI	1 2025-2029
	RECONSTRUCTION - BRIDGES		Structure Informati Str Number AAD	
			0770005 7,350	
			0770000 7,550	
AT CACHE RIVER 3.2 MI S OF UNION CO LINE	BRIDGE DECK OVERLAY	\$2,000,000	PULASKI	1 2025-2029
	PRESERVATION - BRIDGES			
LITTLE CREEK 1.5 MI S OF UNION CO LINE	BRIDGE REPLACEMENT	\$12,000,000	PULASKI	4 2025-2029
	RECONSTRUCTION - BRIDGES		Structure Informati Str Number AAD	
			0770013 7,350	0 58 Y
			0770014 7,350	0 58 Y
OVER CYPRESS RD AT BIG CREEK 0.2 MI E OF DONGOLA	BRIDGE REPLACEMENT	\$12,000,000	UNION	2 2025-2029
	RECONSTRUCTION - BRIDGES		Structure Informati	on
			Str Number AAD	T Truck Pct NHS
			0910004 7,050	0 49 Y
US 51 INTCHG NE OF DONGOLA	CULVERT REPAIR	\$150,000	UNION	4 2025-2029
	MAINTENANCE - BRIDGES			
	AT CACHE RIVER 3.8 MI S OF UNION CO LINE  AT CACHE RIVER 3.2 MI S OF UNION CO LINE  LITTLE CREEK 1.5 MI S OF UNION CO LINE  OVER CYPRESS RD AT BIG CREEK 0.2 MI E OF DONGOLA	AT CACHE RIVER 3.8 MI S OF UNION CO LINE  BRIDGE REPLACEMENT  RECONSTRUCTION - BRIDGES  AT CACHE RIVER 3.2 MI S OF UNION CO LINE  BRIDGE DECK OVERLAY  PRESERVATION - BRIDGES  LITTLE CREEK 1.5 MI S OF UNION CO LINE  BRIDGE REPLACEMENT  RECONSTRUCTION - BRIDGES  OVER CYPRESS RD AT BIG CREEK 0.2 MI E OF DONGOLA  RECONSTRUCTION - BRIDGES  US 51 INTCHG NE OF DONGOLA  CULVERT REPAIR	AT CACHE RIVER 3.8 MI S OF UNION CO LINE  RECONSTRUCTION - BRIDGES  AT CACHE RIVER 3.2 MI S OF UNION CO LINE  BRIDGE DECK OVERLAY  \$2,000,000  PRESERVATION - BRIDGES  LITTLE CREEK 1.5 MI S OF UNION CO LINE  BRIDGE REPLACEMENT  \$12,000,000  RECONSTRUCTION - BRIDGES  OVER CYPRESS RD AT BIG CREEK 0.2 MI E OF DONGOLA  RECONSTRUCTION - BRIDGES  US 51 INTCHG NE OF DONGOLA  CULVERT REPAIR  \$150,000	TAMP Category

Route / Street	Location	Improvements	Est. Cost	County	MYP Years
		TAMP Category			Past Current
I 57	2 MI S OF ILL 146 INTCHG	CULVERT REPAIR	\$150,000	UNION	4 2025-2029
		MAINTENANCE - BRIDGES			
l 57	1.9 MI S OF ILL 146 INTCHG	CULVERT REPAIR	\$150,000	UNION	4 2025-2029
		MAINTENANCE - BRIDGES			
l 57	1.8 MI S OF ILL 146 INTCHG	CULVERT REPAIR	\$200,000	UNION	4 2025-2029
		MAINTENANCE - BRIDGES			
		IIII IIIVIEL BIIIBEE			
I 57 (NORTHBOUND)	ILL 146 EXIT RAMP	CULVERT REPAIR	\$200,000	UNION	4 2025-2029
		MAINTENANCE - BRIDGES			
I 57	I-24 TO 0.7 MI S OF OLD ILL 13 IN MARION Miles = 7.85	ADDITIONAL LANES	\$48,000,000	WILLIAMSON	2 2025-2029
	DATA DRIVEN DECISIONS PROJECT ILLINOIS COMPETITIVE FREIGHT PROGRAM PROJECT.				
		INITIAL CONSTRUCTION - PAVEMENTS			

Route / Street	Location	Improvements	Est. Cost	County	MYP Years
		TAMP Category			Past Current
I 57	0.3 MI N OF GRASSY RD	CULVERT REPAIR	\$200,000	WILLIAMSON	4 2025-2029
		MAINTENANCE - BRIDGES			
I 57	CRAB ORCHARD CREEK 2 MI S OF MAIN ST IN MARION	BRIDGE DECK OVERLAY	\$600,000	WILLIAMSON	2 2025-2029
		PRESERVATION - BRIDGES			
I 57	OVER OLD ILL 13 IN MARION	BRIDGE DECK OVERLAY	\$1,000,000	WILLIAMSON	1 2025-2029
		PRESERVATION - BRIDGES			
I 57	OVER COE RR 0.5 MI S OF ILL 13 IN MARION	BRIDGE DECK OVERLAY	\$600,000	WILLIAMSON	2 2025-2029
		PRESERVATION - BRIDGES			
I 57	OVER ILL 13 IN MARION	BRIDGE DECK OVERLAY	\$1,000,000	WILLIAMSON	2 2025-2029
		PRESERVATION - BRIDGES			

Route / Street	Location	Improvements	Est. Cost	County	MYP Years
		TAMP Category			Past Current
I 57	CEDAR GROVE RD (OVERHEAD) 1.6 MI N OF ILL 13 N OF MARION	BRIDGE REPLACEMENT	\$3,500,000	WILLIAMSON	2 2025-2029
		RECONSTRUCTION - BRIDGES		Structure Information Str Number AADT	Truck Det MUC
				1000054 1,750	Truck Pct NHS 10 N
I 57	LAKE CREEK 0.3 MI S OF JOHNSTON CITY INTCHG	BRIDGE DECK OVERLAY	\$600,000	WILLIAMSON	2 2025-2029
		PRESERVATION - BRIDGES	1		
			1		
I 57	HERRIN RD (OVERHEAD) AT WCL OF JOHNSTON CITY	BRIDGE REPLACEMENT	\$9,000,000	WILLIAMSON	5 2025-2029
		RECONSTRUCTION - BRIDGES	]	Structure Information	
				Str Number         AADT           1000040         6,500	Truck Pct NHS 6 N
I 57	AT TR 23 (STIRITZ RD) (OVERHEAD) 1.2 MI N OF JOHNSTON CITY	BRIDGE REPLACEMENT	\$5,000,000	WILLIAMSON	10 2025-2029
		RECONSTRUCTION - BRIDGES	]	Structure Information	
			_	Str Number         AADT           1000053         1,000	Truck Pct NHS 23 N
I 57	ILL 149 (OVERHEAD) IN WEST FRANKFORT	BRIDGE DECK OVERLAY BRIDGE REPAIR BRIDGE JOINT REPLACE/REPAIR	\$750,000	FRANKLIN	1 2024
		PRESERVATION - BRIDGES	]		

Route / Street	Location	Improvements	Est. Cost	County	MYP Years
	•	TAMP Category			Past Current
l 57	2.5 MI S OF ILL 154 TO ATCHISON CREEK S OF BONNIE Miles = 10.23	ADDITIONAL LANES	\$75,000,000	FRANKLIN JEFFERSON	5 2025-2029
		INITIAL CONSTRUCTION - PAVEMENTS			
l 57	AT GUN CREEK 1.4 MI N OF ILL 154 & AT MARCUM BRANCH 2.4 MI S OF ILL 154	BRIDGE REPLACEMENT	\$20,000,000	FRANKLIN	4 2025-2029
		RECONSTRUCTION - BRIDGES		Structure Information Str Number AADT	Truck Pct NHS
				0280013 18,500	47 Y
				0280014 18,500	47 Y
				0280011 17,800	47 Y
				0280012 17,800	47 Y
I 57	ATCHISON CREEK S OF BONNIE TO I-64 S TRI-LEVEL INTCHG IN MT VERNON Miles = 6.25	ADDITIONAL LANES	\$48,000,000	JEFFERSON	4 2024
		INITIAL CONSTRUCTION - PAVEMENTS			
		INITIAL CONSTRUCTION - PAVEMENTS			
I 57	AT CASEY FORK 1.8 MI S OF I-64 & AT DODDS CREEK 2.2 MI S OF I-64	BRIDGE REPLACEMENT BRIDGE DECK OVERLAY	\$6,600,000	JEFFERSON	4 2024
		RECONSTRUCTION - BRIDGES		Structure Information	
				Str Number AADT	Truck Pct NHS
				0410003 18,850	45 Y
				0410004 18,850	45 Y

Route / Street	Location	Improvements	Est. Cost	County	MYP Years
		TAMP Category			Past Current
I 57 I 64	ILL 15 INTCHG IN MT VERNON	INTERCHANGE RECONSTRUCTION BRIDGE REPLACEMENT	\$45,000,000	JEFFERSON	5 2025-2029
		RECONSTRUCTION - PAVEMENTS		Structure Information           Str Number         AADT           0410025         18,100	Truck Pct NHS 17 Y
I 57 I 64	ILL 15 INTCHG IN MT VERNON	LAND ACQUISITION	\$500,000	JEFFERSON	5 2024
		RECONSTRUCTION - PAVEMENTS			
I 57 I 64	ILL 15 INTCHG IN MT VERNON	LAND ACQUISITION	\$1,500,000	JEFFERSON	2 2025-2029
		RECONSTRUCTION - PAVEMENTS			
I 57 I 64	ILL 15 INTCHG IN MT VERNON	UTILITY ADJUSTMENT	\$1,000,000	JEFFERSON	5 2025-2029
		RECONSTRUCTION - PAVEMENTS			

Route / Street	Location	Improvements	Est. Cost	County	MYP Years
		TAMP Category			Past Current
I 57 I 64	OVER EVW RR S OF I-57/64 N TRI-LEVEL INTCHG	BRIDGE REPLACEMENT	\$15,000,000	JEFFERSON	2 2025-2029
		RECONSTRUCTION - BRIDGES		Structure Information Str Number AADT	Truck Pct NHS
				0410012 22,900	42 Y
				0410013 22,900	42 Y
I 57 I 64	OVER EVW RR S OF I-57/64 N TRI-LEVEL INTCHG	RR FLAGGER	\$600,000	JEFFERSON	2 2025-2029
		RECONSTRUCTION - BRIDGES			
I 64	ILL 37 INTCHG (EB) S OF MT VERNON	BRIDGE REPLACEMENT	\$10,000,000	JEFFERSON	11 2025-2029
		RECONSTRUCTION - BRIDGES		Structure Information Str Number AADT	Truck Pct NHS
				0410068 6,000 0410067 6,850	43 Y 39 Y
l 64	0.2 MI E OF ILL 37	BRIDGE REPLACEMENT	\$18,000,000	JEFFERSON	5 2025-2029
		RECONSTRUCTION - BRIDGES		Structure Information Str Number AADT 0410090 6,000	Truck Pct NHS 43 Y
				0410089 6,000	43 Y

Route / Street	Location	Improvements	Est. Cost	County	MYP Years
		TAMP Category			Past Current
I 64	0.2 MI E OF ILL 37	RR FLAGGER	\$750,000	JEFFERSON	5 2025-2029
		RECONSTRUCTION - BRIDGES			
I 64	VARIOUS BRIDGES E OF MT VERNON	BRIDGE DECK OVERLAY	\$3,600,000	JEFFERSON	5 2025-2029
		PRESERVATION - BRIDGES			
I 64	ILL 142 INTCHG	BRIDGE DECK OVERLAY	\$500,000	JEFFERSON	2 <b>2024</b>
		PRESERVATION - BRIDGES			
I 64	TR 282 (OVERHEAD) 6.2 MI W OF ILL 1	BRIDGE REPLACEMENT	\$4,500,000	WHITE	4 2025-2029
		RECONSTRUCTION - BRIDGES		Structure Information Str Number AADT 0970041 75	Truck Pct NHS 14 N
I 64	AT LITTLE WABASH RIVER 4.8 MI W OF ILL 1	BRIDGE DECK OVERLAY	\$3,000,000	WHITE	1 2025-2029
		PRESERVATION - BRIDGES			

Route / Street	t Location	Improvements	Est. Cost	County	MYP Years
		TAMP Category			Past Current
I 64	AT FRENCH CREEK 1 MI W OF ILL 1	BRIDGE DECK OVERLAY	\$800,000	WHITE	2 <b>2024</b>
		PRESERVATION - BRIDGES			
I 64	WABASH RIVER BRIDGES	BRIDGE REPLACEMENT	\$160,000,000	WHITE	11 2024
	ILLINOIS LEAD AGENCY; INDIANA AND ILLINOIS WILL S	SHARE COST EQUALLY.			
		RECONSTRUCTION - BRIDGES		Structure Information Str Number AADT	Truck Pct NHS
				0970003 7,900	39 Y
				0970004 7,900	39 Y
US 45	WAYNE CO LINE TO ILL 14 S OF ENFIELD Miles = 12.31	STANDARD OVERLAY	\$5,200,000	WHITE	3 2025-2029
Roadway Information	tion	REHABILITATION - PAVEMENTS			
Miles AADT 12.31 2,005	Truck Pct NHS 22.4 N				
US 45	1.5 MI N OF ENFIELD	BRIDGE REPLACEMENT	\$1,000,000	WHITE	6 2025-2029
		RECONSTRUCTION - BRIDGES		Structure Information Str Number AADT	Truck Pct NHS
				0970023 1,900	22 N
US 45	0.5 MI S OF ILL 14	CULVERT REPLACEMENT	\$740,000	WHITE	3 2025-2029
	BRIDGE BUNDLING PROJECT				
		MISCELLANEOUS IMPROVEMENTS			

Route / Street	Location	Improvements	Est. Cost	County	MYP Years
		TAMP Category			Past Current
US 45	1.2 MI S OF ILL 14	CULVERT REPLACEMENT	\$740,000	WHITE	3 2025-2029
	BRIDGE BUNDLING PROJECT				
		MISCELLANEOUS IMPROVEMENTS			
US 45	2 MI S OF ILL 14	CULVERT REPLACEMENT	\$740,000	WHITE	3 2025-2029
	BRIDGE BUNDLING PROJECT				
		MISCELLANEOUS IMPROVEMENTS			
US 45	2.4 MI N OF NORRIS CITY NCL	CULVERT REPLACEMENT	\$300,000	WHITE	8 2024
		MISCELLANEOUS IMPROVEMENTS			
US 45	1.4 MI N OF NORRIS CITY NCL	CULVERT REPLACEMENT	\$740,000	WHITE	2 2025-2029
	BRIDGE BUNDLING PROJECT				
		MISCELLANEOUS IMPROVEMENTS			
US 45	1.3 MI N OF NORRIS CITY NCL	CULVERT REPLACEMENT	¢740.000	WHITE	3 2025-2029
05 45	1.3 WITH OF NORRIS CITY NCL	CULVERT REPLACEMENT	\$740,000	VVIIIE	3 2025-2029
	BRIDGE BUNDLING PROJECT				
		MISCELLANEOUS IMPROVEMENTS			

Route / Street	Location	Improvements	Est. Cost	County	MYP Years
		TAMP Category			Past Current
US 45	1.5 MI N OF GALLATIN CO LINE	CULVERT REPLACEMENT	\$300,000	WHITE	6 <b>2024</b>
		MISCELLANEOUS IMPROVEMENTS			
US 45	0.1 MI N OF ILL 141	CULVERT REPLACEMENT	\$300,000	WHITE	1 2024
		MISCELLANEOUS IMPROVEMENTS			
US 45 ILL 141	INT US 45 & ILL 141	INTERSECTION RECONSTN	\$2,000,000	WHITE GALLATIN	3 2025-2029
		SAFETY			
US 45	N OF 4TH ST IN ELDORADO	CULVERT REPLACEMENT	\$250,000	SALINE	4 2025-2029
		MISCELLANEOUS IMPROVEMENTS			
US 45 ILL 34	POPLAR ST INT IN HARRISBURG	INTERSECTION RECONSTN	\$2,000,000	SALINE	5 2024
		SAFETY			

Rou	te / Street	Location	Improvements	Est. Cost	County	MY	P Years
			TAMP Category			Pas	t Current
US 45		WHITE CO LINE TO 0.3 MI N OF TEXAS CITY RD S OF ILL 141 Miles = 2.80	STANDARD OVERLAY	\$1,200,000	SALINE GALLATIN	1	2025-2029
Roadwa	ay Information		REHABILITATION - PAVEMENTS	]			
Miles 1.35	AADT Truck F 4,200 16.2			-			
1.45	4,200 16.2						
US 45 ILL 34		POPLAR ST TO ILL 145 IN HARRISBURG Miles = 0.89	STANDARD OVERLAY	\$500,000	SALINE	2	2025-2029
Roadwa	ay Information		REHABILITATION - PAVEMENTS	1			
Miles 0.89		PCT NHS N		1			
US 45		STREAM 0.5 MI SW OF CARRIER MILLS	BRIDGE REPLACEMENT	\$800,000	SALINE	4	2025-2029
			RECONSTRUCTION - BRIDGES		Structure Information Str Number AADT 0830009 1,800	Truck 10	Pct NHS N
US 45		STREAM 1.2 MI SW OF CARRIER MILLS	BRIDGE REPLACEMENT	\$800,000	SALINE	4	2025-2029
			RECONSTRUCTION - BRIDGES	]	Structure Information Str Number AADT	Truck	Pct NHS
					0830010 1,800	10	N
US 45		STREAM 1 MI S OF NEW BURNSIDE	CULVERT REPLACEMENT	\$800,000	JOHNSON	6	2024
			RECONSTRUCTION - BRIDGES		Structure Information Str Number AADT	Truck	Pct NHS
					0442007 1,500	15	

Route / Street	Location	Improvements	Est. Cost	County	MYP Years
		TAMP Category			Past Current
US 45	3.2 MI S OF ILL 166 SW OF OZARK	CULVERT REPLACEMENT	\$250,000	JOHNSON	3 2025-2029
		MISCELLANEOUS IMPROVEMENTS			
US 45	2.4 MI NE OF I-24	CULVERT REPLACEMENT	\$250,000	JOHNSON	3 2025-2029
		MISCELLANEOUS IMPROVEMENTS			
US 45	ILL 169 TO NCL OF METROPOLIS Miles = 10.54	STANDARD OVERLAY	\$4,200,000	MASSAC	1 2025-2029
Roadway Information	1	REHABILITATION - PAVEMENTS			
Miles AADT Tr 10.54 2,797	ruck Pct NHS 9.5 N				
US 45	BELGRADE RD TO OHIO RIVER BRIDGE IN BROOKPORT Miles = 4.90	STANDARD OVERLAY	\$2,300,000	MASSAC	5 2024
Roadway Information Miles AADT Tr 4.90 5,567	n ruck Pct NHS 2.8 N	REHABILITATION - PAVEMENTS			
US 51	WASHINGTON CO LINE TO RAVEN RD N OF TAMAROA Miles = 2.52	STANDARD OVERLAY SHOULDER RECONSTRUCTION	\$1,750,000	PERRY	2 2024
Roadway Information		REHABILITATION - PAVEMENTS			
Miles AADT Tr 2.52 1,750	ruck Pct NHS 9.7 N				

Route / Street	Location	Improvements	Est. Cost	County	MYP Years
		TAMP Category			Past Current
	RAVEN RD 4.7 MI N OF TAMAROA TO 0.2 MI S OF ILL 154 N OF DUQUOIN Miles = 6.99	STANDARD OVERLAY	\$2,900,000	PERRY	1 2025-2029
Roadway Information	A NUO	REHABILITATION - PAVEMENTS			
Miles AADT Truck F 6.75 2,430 7.8	P <u>ct NHS</u> 3 N				
0.24 4,650 6.2	2 Y				
US 51	COLLIER CREEK 0.2 MI N OF TAMAROA	BRIDGE REPLACEMENT	\$900,000	PERRY	14 <b>2024</b>
		RECONSTRUCTION - BRIDGES		Structure Information	
				Str Number         AADT           0730002         2,050	Truck Pct NHS 8 N
	0.3 MI S OF ILL 154 TO STACY AVE IN DUQUOIN Miles = 3.92	STANDARD OVERLAY	\$1,600,000	PERRY	1 2025-2029
Roadway Information		REHABILITATION - PAVEMENTS			
Miles         AADT         Truck F           3.92         4,628         6.5	Pct NHS 5 Y				
	STACY AVE TO ILL 152 IN DUQUOIN Miles = 0.82	RECONSTRUCTION	\$5,000,000	PERRY	5 <b>2024</b>
Roadway Information		RECONSTRUCTION - PAVEMENTS			
Miles         AADT         Truck F           0.82         4,809         10.0	Pct NHS D Y				
US 51	2.6 MI N OF ILL 149 N OF DESOTO	BRIDGE SUPERSTRUCTURE REPLACE	\$2,500,000	JACKSON	5 2025-2029
		REHABILITATION - BRIDGES		Structure Information Str Number AADT	Truck Pct NHS
				0390052 5,400	7 Y

Route / Street	Location	Improvements	Est. Cost	County	MYP Years
		TAMP Category			Past Current
US 51	2.6 MI N OF ILL 149 N OF DESOTO	RR FLAGGER	\$500,000	JACKSON	1 2025-2029
		REHABILITATION - BRIDGES			
US 51	OLD US 51 (S ILLINOIS AVE) TO 0.1 MI N OF MAKANDA RD Miles = 3.75	STANDARD OVERLAY	\$1,500,000	JACKSON	1 2025-2029
Roadway Information		REHABILITATION - PAVEMENTS			
Miles AADT True	ck Pct NHS 7.8 Y		l		
US 51	3.7 MI S OF ILL 146	CULVERT REPLACEMENT	\$740,000	UNION	3 2025-2029
	BRIDGE BUNDLING PROJECT				
		MISCELLANEOUS IMPROVEMENTS			
US 51	35TH ST IN CAIRO TO OHIO RIVER BRIDGE Miles = 2.58	STANDARD OVERLAY	\$1,400,000	ALEXANDER	1 2025-2029
Roadway Information	Γ	REHABILITATION - PAVEMENTS			
Miles AADT True	ck Pct NHS 21.7 Y				
US 51	OHIO RIVER BRIDGE 1 MI S OF CAIRO	BRIDGE REPLACEMENT	\$116,000,000	ALEXANDER	2 2025-2029
US 60					
US 62	KENTUCKY LEAD AGENCY; ILLINOIS' SHARE OF THE COST.				
		RECONSTRUCTION - BRIDGES			

Route / Str	reet Location	Improvements	Est. Cost	County	MYP Years
		TAMP Category			Past Current
ILL 1	N OF I-64 WB ENT RAMP TO S OF TR 2400 N Miles = 0.70	PAVEMENT REPLACEMENT	\$1,100,000	WHITE	1 2025-2029
		RECONSTRUCTION - PAVEMENTS			
ILL 1	FRENCH CREEK 2 MI S OF GRAYVILLE	BRIDGE REPLACEMENT	\$1,800,000	WHITE	6 2025-2029
		RECONSTRUCTION - BRIDGES		Structure Information	
				Str Number         AADT           0970005         3,900	Truck Pct NHS 16 Y
ILL 1	SCL OF CROSSVILLE	CULVERT REPLACEMENT	\$750,000	WHITE	8 2025-2029
ILL 14					
		MISCELLANEOUS IMPROVEMENTS			
ILL 1	NORRIS CITY RD TO US 45 Miles = 1.31	STANDARD OVERLAY	\$800,000	WHITE	1 2025-2029
Roadway Infor	mation	REHABILITATION - PAVEMENTS			
Miles AAD7 1.31 2,30					
ILL 1	ROBB CREEK 2.5 MI S OF CROSSVILLE	BRIDGE REPLACEMENT	\$750,000	WHITE	14 2025-2029
		MISCELLANEOUS IMPROVEMENTS			

Route / Street	Location	Improvements	Est. Cost	County	MYP Years
		TAMP Category			Past Current
ILL 1	1.6 MI S OF CARMI	CULVERT REPLACEMENT	\$740,000	WHITE	3 2025-2029
	BRIDGE BUNDLING PROJECT				
		MISCELLANEOUS IMPROVEMENTS			
ILL 1	2.8 MI S OF CARMI	CULVERT REPLACEMENT	\$740,000	WHITE	3 2025-2029
	BRIDGE BUNDLING PROJECT	MISCELLANEOUS IMPROVEMENTS			
ILL 1	GRINDSTONE CREEK 3 MI S OF CARMI	BRIDGE REPLACEMENT	\$750,000	WHITE	2 2025-2029
		RECONSTRUCTION - BRIDGES		Structure Information Str Number AADT 0970011 3,150	Truck Pct NHS
ILL 1 US 45	INT ILL 1 & US 45 IN NORRIS CITY	INTERSECTION RECONSTN	\$1,800,000	WHITE	3 2025-2029
		SAFETY			
ILL 1	ILL 141 INT	INTERSECTION RECONSTN	\$750,000	WHITE GALLATIN	1 2025-2029
		SAFETY			

Route / Street	Location	Improvements	Est. Cost	County	MYP Years
		TAMP Category			Past Current
ILL 1	WHITE CO LINE TO ILL 13 Miles = 11.84	STANDARD OVERLAY	\$4,800,000	GALLATIN	3 2025-2029
	Pct NHS	REHABILITATION - PAVEMENTS			
11.84 1,361 28.	.2 N				
ILL 1	CRAWFORD CREEK 4.3 MI N OF ILL 13	BRIDGE REPLACEMENT	\$1,800,000	GALLATIN	11 2025-2029
		RECONSTRUCTION - BRIDGES		Structure Information	Tours Dat NUC
				Str Number         AADT           0300019         1,250	Truck Pct NHS 31 N
ILL 1 OLD ILL 13	ILL 1: ILL 13 TO 2 MI S; OLD ILL 13: ILL 13 TO 0.2 MI E OF ILL 1 Miles = 3.22	STANDARD OVERLAY	\$1,300,000	GALLATIN	5 2025-2029
Roadway Information		REHABILITATION - PAVEMENTS			
Miles AADT Truck 2.04 1,800 28					
1.18 38 0.					
ILL 1	0.1 MI S OF GRATER RD TO HARDIN CO LINE Miles = 8.49	DESIGNED OVERLAY	\$3,800,000	GALLATIN	7 2024
Roadway Information Miles AADT Truck 8.49 1,545 32		REHABILITATION - PAVEMENTS			

Route / Street	Location	Improvements	Est. Cost	County	MYP Years
•		TAMP Category			Past Current
ILL 3	STREAM 1.8 MI S OF RANDOLPH CO LINE	CULVERT REPLACEMENT	\$900,000	JACKSON	16 <b>2024</b>
		RECONSTRUCTION - BRIDGES		Structure Information Str Number AADT 0392013 2,250	Truck Pct NHS 18 Y
				0392013 2,250	10 1
ILL 3	0.1 MI SE OF RADDLE RD	CULVERT REPLACEMENT	\$900,000	JACKSON	7 <b>2024</b>
		RECONSTRUCTION - BRIDGES		Structure Information Str Number AADT	Truck Pct NHS
				0392014 2,250	18 Y
ILL 3	TALBOTT HOLLOW 1.1 MI NW OF ILL 151	CULVERT REPLACEMENT	\$900,000	JACKSON	7 2024
		RECONSTRUCTION - BRIDGES	ı	Structure Information	
	l	RECONSTRUCTION - BRIDGES		Str Number AADT	Truck Pct NHS
				0392015 2,250	18 Y
ILL 3	WORTHEN BAYOU 1.2 MI S OF ILL 149	BRIDGE REPLACEMENT	\$2,000,000	JACKSON	4 2025-2029
		RECONSTRUCTION - BRIDGES	ı	Structure Information	
	l	NEGONO INGOTION - BRIDGEO		Str Number AADT	Truck Pct NHS
				0390026 1,050	17 Y
ILL 3	0.5 MI N OF POWER PLANT RD TO 0.1 MI S OF GRAND TOWER RD Miles = 2.20	STANDARD OVERLAY	\$600,000	JACKSON	1 2025-2029
Roadway Information		REHABILITATION - PAVEMENTS			
	Pct NHS 3.8 Y		'		

Route / Street	Location	Improvements	Est. Cost	County	MY	P Years
	•	TAMP Category		•	Pas	t Current
	S OF HOWARDTON RD IN GRAND TOWER TO UNION CO LINE Miles = 4.51	STANDARD OVERLAY	\$2,100,000	JACKSON	5	2024
Roadway Information	D.4. NIIIO	REHABILITATION - PAVEMENTS				
Miles AADT Truck F 4.51 1,400 17.1	Pct NHS 1 Y					
	JACKSON CO LINE TO ILL 146 IN WARE Miles = 9.00	STANDARD OVERLAY	\$4,000,000	UNION	5	2024
Roadway Information		REHABILITATION - PAVEMENTS				
Miles         AADT         Truck F           9.00         1,494         14.5	Pot NHS 5 Y					
	ALEXANDER CO LINE TO ILL 146 IN WARE Miles = 8.05	STANDARD OVERLAY	\$3,200,000	UNION	2	2024
Roadway Information		REHABILITATION - PAVEMENTS				
Miles AADT Truck F 8.05 4,925 12.4	Pot NHS 4 Y					
	ILL 3/146 INT AT THE CAPE T TO UNION CO LINE Miles = 3.50	STANDARD OVERLAY	\$1,100,000	ALEXANDER	4	2024
Roadway Information Miles AADT Truck F	Pct NHS	REHABILITATION - PAVEMENTS				
3.50 5,663 13.3						
	0.1 MI W OF OLD ILL 3 IN THEBES TO TWENTE CROSSING RD Miles = 4.67	SMART OVERLAY	\$1,500,000	ALEXANDER	3	2025-2029
		PRESERVATION - PAVEMENTS				

Route / Street	Location	Improvements	Est. Cost	County	MYP Years
		TAMP Category			Past Current
ILL 3	3.2 MI SE OF THEBES	CULVERT REPLACEMENT	\$250,000	ALEXANDER	3 2025-2029
		MISCELLANEOUS IMPROVEMENTS			
ILL 3	PIGEON ROOST CREEK E OF FAYEVILLE RD IN OLIVE BRANCH	BRIDGE REPLACEMENT	\$2,000,000	ALEXANDER	1 2025-2029
		RECONSTRUCTION - BRIDGES		Structure Information	
				<u>Str Number AADT</u> 0020011 3,700	Truck Pct NHS 11 N
ILL 3	2.2 MI E OF ILL 127 TO 2 MI S OF ILL 127 Miles = 4.21	STANDARD OVERLAY	\$1,600,000	ALEXANDER	1 2025-2029
Roadway Information		REHABILITATION - PAVEMENTS			
	k Pct NHS 13.3 N				
ILL 3	DRAINAGE DITCH 0.5 MI W OF ILL 127	BRIDGE REPLACEMENT	\$1,800,000	ALEXANDER	6 2025-2029
		RECONSTRUCTION - BRIDGES		Structure Information	
	ı			Str Number         AADT           0020012         2,850	Truck Pct NHS 11 N
ILL 3	AT LAKE CREEK 0.5 MI S OF ILL 127	BRIDGE DECK OVERLAY	\$1,000,000	ALEXANDER	1 2025-2029
		PRESERVATION - BRIDGES			

Route / Street	Location	Improvements	Est. Cost	County	MYP Years
		TAMP Category			Past Current
ILL 3	AT CACHE RIVER 2.8 MI S OF ILL 127	BRIDGE DECK OVERLAY	\$1,000,000	ALEXANDER	1 2025-2029
		PRESERVATION - BRIDGES			
ILL 4	ILL 150 TO ILL 151 IN AVA Miles = 10.91	DESIGNED OVERLAY	\$4,400,000	PERRY JACKSON RANDOLPH	5 <b>2024</b>
Roadway Information		REHABILITATION - PAVEMENTS			
	<u>ck Pct NHS</u> 12.4 N		'		
	13.4 N				
ILL 4	0.8 MI N OF CAMPBELL HILL	CULVERT REPLACEMENT	\$250,000	JACKSON	3 2025-2029
		MISCELLANEOUS IMPROVEMENTS			
ILL 13	BIG MUDDY RIVER E OF ILL 127 IN MURPHYSBORO	BRIDGE SUBSTRUCTURE REHAB	\$3,000,000	JACKSON	2 2025-2029
		REHABILITATION - BRIDGES		Structure Information Str Number AADT	Truck Pct NHS
				0390075 7,600	5 Y
ILL 13	BIG MUDDY RIVER E OF ILL 127 IN MURPHYSBORO	BRIDGE JOINT REPLACE/REPAIR BRIDGE APPROACH ROADWAY	\$1,000,000	JACKSON	1 2025-2029
		MAINTENANCE - BRIDGES			
					_

Route / Street	Location	Improvements	Est. Cost	County	MYP Years
		TAMP Category			Past Current
ILL 13 (WESTBOUND)	WALL ST TO MARION ST IN CARBONDALE Miles = 0.29	RECONSTRUCTION	\$2,500,000	JACKSON	5 2025-2029
Roadway Information Miles AADT Truck	CPct NHS	RECONSTRUCTION - PAVEMENTS			
	4.4 Y				
ILL 13 (EASTBOUND)	WALL ST TO LEWIS LN IN CARBONDALE Miles = 0.56	RECONSTRUCTION	\$5,000,000	JACKSON	1 2025-2029
Roadway Information		RECONSTRUCTION - PAVEMENTS			
	<u>CPct_NHS</u> 5.0 Y				
ILL 13	E OF SPILLWAY RD TO SHAWNEE TRAIL Miles = 1.95	ADDITIONAL LANES	\$19,000,000	WILLIAMSON	2 2025-2029
	DATA DRIVEN DECISIONS PROJECT				
		INITIAL CONSTRUCTION - PAVEMENTS			
ILL 13	1.1 MI E OF JACKSON CO LINE	BRIDGE REPLACEMENT	\$5,000,000	WILLIAMSON	5 2025-2029
		RECONSTRUCTION - BRIDGES		Structure Information Str Number AADT 1000018 11,700	Truck Pct NHS 4 Y
				1000010 11,700	
ILL 13	1.6 MI E OF JACKSON CO LINE	BRIDGE REPLACEMENT	\$5,000,000	WILLIAMSON	5 2025-2029
		RECONSTRUCTION - BRIDGES		Structure Information Str Number AADT	Truck Pct NHS
				1000020 10,650	5 Y

Route / Street	Location	Improvements	Est. Cost	County	MYP Years
		TAMP Category			Past Current
ILL 13	0.3 MI W OF CAMBRIA RD; 0.2 MI E OF CAMBRIA RD	BRIDGE REPLACEMENT	\$10,000,000	WILLIAMSON	2 2025-2029
	DATA DRIVEN DECISIONS PROJECT				
		RECONSTRUCTION - BRIDGES		Structure Information	T 1 D 1 1110
				<u>Str Number AADT</u> 1000066 11,700	Truck Pct NHS 4 Y
				1000067 10,650	5 Y
ILL 13	DIVISION ST IN CARTERVILLE TO BRIGGS RD IN HERRIN Miles = 3.90	SMART OVERLAY	\$3,600,000	WILLIAMSON	1 2025-2029
		PRESERVATION - PAVEMENTS			
			-		
ILL 13	ILL 148 IN HERRIN TO SKYLINE DR IN MARION Miles = 2.01	SMART OVERLAY	\$1,600,000	WILLIAMSON	1 2025-2029
		PRESERVATION - PAVEMENTS			
ILL 13	E OF SINCLAIR DR TO W OF ILL 37 Miles = 1.97	SMART OVERLAY	\$2,000,000	WILLIAMSON	2 2024
		PRESERVATION - PAVEMENTS			
ILL 13 (WESTBOUND)	CRAB ORCHARD CREEK IN MARION TO SALINE CO LINE Miles = 10.14	SMART OVERLAY	\$4,000,000	WILLIAMSON	1 2024
		PRESERVATION - PAVEMENTS			

Route / Street	Location	Improvements	Est. Cost	County	MYP Years
		TAMP Category			Past Current
	MIDDLE FORK SALINE RIVER 1.6 MI E OF HARRISBURG	BRIDGE REPLACEMENT	\$5,000,000	SALINE	7 2025-2029
		RECONSTRUCTION - BRIDGES		Structure Information	
				<u>Str Number AADT</u> 0830045 3,250	Truck Pct NHS 11 Y
	LINDALE RD TO GALLATIN CO LINE Miles = 5.17	STANDARD OVERLAY	\$1,800,000	SALINE	1 2025-2029
Roadway Information		REHABILITATION - PAVEMENTS			
Miles AADT Truck F 5.17 3,062 10.7	Pct NHS 7 Y				
ILL 13	2.5 MI W OF ILL 1 AT EQUALITY ECL	BRIDGE REPLACEMENT	\$5,000,000	GALLATIN	4 2025-2029
		RECONSTRUCTION - BRIDGES		Structure Information Str Number AADT	Truck Pct NHS
				0300015 3,500	11 Y
	ILL 1 TO KENTUCKY STATE LINE IN OLD SHAWNEETOWN Miles = 8.85	STANDARD OVERLAY	\$4,000,000	GALLATIN	9 2025-2029
Roadway Information		REHABILITATION - PAVEMENTS			
Miles AADT Truck F 8.85 2,776 15.3	Pct NHS 3 Y				
ILL 13	STREAM 1 MI E OF SHAWNEETOWN	BRIDGE REPLACEMENT	\$2,500,000	GALLATIN	2 2025-2029
		RECONSTRUCTION - BRIDGES		Structure Information	
			1	Str Number         AADT           0300001         2,500	Truck Pct NHS 15 Y

Route / Street	Location	Improvements	Est. Cost	County		P Years
		TAMP Category			Pas	t Current
ILL 14	US 51 TO OLD ROUTE 14 Miles = 1.70	STANDARD OVERLAY SHOULDER RECONSTRUCTION	\$1,800,000	PERRY	5	2025-2029
Roadway Information	II. D. ( All IG	REHABILITATION - PAVEMENTS				
	<u>k Pct NHS</u> 3.4 N					
ILL 14	US 51 TO OLD ROUTE 14	LAND ACQUISITION	\$800,000	PERRY	5	2025-2029
		REHABILITATION - PAVEMENTS				
ILL 14	US 51 TO OLD ROUTE 14	UTILITY ADJUSTMENT	\$250,000	PERRY	5	2025-2029
		REHABILITATION - PAVEMENTS				
ILL 14	0.8 MI E OF US 51 IN DUQUOIN	CULVERT REPLACEMENT	\$300,000	PERRY	1	2025-2029
		MISCELLANEOUS IMPROVEMENTS				
ILL 14	ILL 148 IN CHRISTOPHER TO N COURT ST IN WEST CITY Miles = 5.74	STANDARD OVERLAY	\$2,200,000	FRANKLIN	4	2025-2029
	<u>k Pct NHS</u> 7.6 Y	REHABILITATION - PAVEMENTS				

Route	e / Street	Location	Improvements	Est. Cost	County	MYP Years
ILL 14		I-57 TO ILL 37 IN BENTON Miles = 0.51	TAMP Category  DESIGNED OVERLAY CURB AND GUTTER STORM SEWER (NEW)	\$5,000,000	FRANKLIN	Past         Current           5         2025-2029
Roadway Miles 0.51	/ Information AADT Truck I 10,540 4.	<u>Pct NHS</u> 4 N	REHABILITATION - PAVEMENTS			
ILL 14		I-57 TO ILL 37 IN BENTON	LAND ACQUISITION	\$1,500,000	FRANKLIN	5 <b>2024</b>
ILL 14		I-57 TO ILL 37 IN BENTON	REHABILITATION - PAVEMENTS  LAND ACQUISITION	\$1,550,000	FRANKLIN	2 2025-2029
			REHABILITATION - PAVEMENTS			
ILL 14		I-57 TO ILL 37 IN BENTON	UTILITY ADJUSTMENT	\$500,000	FRANKLIN	5 2025-2029
			REHABILITATION - PAVEMENTS			

Route / Street	Location	Improvements	Est. Cost	County	MY	P Years
		TAMP Category			Pas	t Current
ILL 14	ILL 37 IN BENTON TO HAMILTON CO LINE Miles = 13.00	STANDARD OVERLAY	\$5,800,000	FRANKLIN	5	2025-2029
Roadway Information Miles AADT Truck 13.00 2,157 14	Pct NHS 2 N	REHABILITATION - PAVEMENTS				
ILL 14	1 MI E OF ILL 37 IN BENTON	CULVERT REPLACEMENT	\$400,000	FRANKLIN	6	2025-2029
		MISCELLANEOUS IMPROVEMENTS				
ILL 14	STREAM 4.1 MI E OF BENTON ECL	BRIDGE REPLACEMENT	\$1,200,000	FRANKLIN	6	2025-2029
		RECONSTRUCTION - BRIDGES		Structure Information Str Number AADT 0280025 1,950	Truck I	Pct NHS N
ILL 14	SUGAR CAMP CREEK 3.9 MI W OF HAMILTON CO LINE	BRIDGE REPLACEMENT	\$2,000,000	FRANKLIN	1	2025-2029
		RECONSTRUCTION - BRIDGES		Structure Information           Str Number         AADT           0280029         1,600	Truck I	Pct NHS N
ILL 14	SULLIVAN BRANCH 0.8 MI E OF FRANKLIN CO LINE	BRIDGE DECK OVERLAY	\$400,000	HAMILTON	2	2024
		PRESERVATION - BRIDGES				

Location	Improvements	Est. Cost	County	MY	P Years
•	TAMP Category			Pas	st Current
BEAR CREEK W OF FAIRGROUND RD IN MCLEANSBORO	BRIDGE REPLACEMENT	\$1,000,000	HAMILTON	6	2024
	RECONSTRUCTION - BRIDGES		Structure Information Str Number AADT	Truck	Pct NHS
			0330004 3,150	9	N
0.1 MI W OF VETERANS DR IN MCLEANSBORO	CULVERT REPLACEMENT	\$740,000	HAMILTON	4	2025-2029
BRIDGE BUNDLING PROJECT					
	MISCELLANEOUS IMPROVEMENTS				
0.6 MI E OF MCLEANSBORO ECL	CULVERT REPLACEMENT	\$250,000	HAMILTON	3	2025-2029
	MISCELLANEOUS IMPROVEMENTS				
4.6 MI E OF MCLEANSBORO ECL	CULVERT REPLACEMENT	\$250,000	HAMILTON	3	2025-2029
	MISCELLANEOUS IMPROVEMENTS				
0.2 MI W OF WHITE CO LINE	CULVERT REPLACEMENT	\$740,000	HAMILTON	4	2025-2029
BRIDGE BUNDLING PROJECT	MISCELLANEOUS IMPROVEMENTS				
	BEAR CREEK W OF FAIRGROUND RD IN MCLEANSBORO  0.1 MI W OF VETERANS DR IN MCLEANSBORO  BRIDGE BUNDLING PROJECT  0.6 MI E OF MCLEANSBORO ECL  4.6 MI E OF MCLEANSBORO ECL	BEAR CREEK W OF FAIRGROUND RD IN MCLEANSBORO  RECONSTRUCTION - BRIDGES  0.1 MI W OF VETERANS DR IN MCLEANSBORO  BRIDGE BUNDLING PROJECT  MISCELLANEOUS IMPROVEMENTS  0.6 MI E OF MCLEANSBORO ECL  CULVERT REPLACEMENT  MISCELLANEOUS IMPROVEMENTS  4.6 MI E OF MCLEANSBORO ECL  CULVERT REPLACEMENT  MISCELLANEOUS IMPROVEMENTS  0.2 MI W OF WHITE CO LINE  CULVERT REPLACEMENT  CULVERT REPLACEMENT  MISCELLANEOUS IMPROVEMENTS	BEAR CREEK W OF FAIRGROUND RD IN MCLEANSBORO  RECONSTRUCTION - BRIDGES  0.1 MI W OF VETERANS DR IN MCLEANSBORO  BRIDGE BUNDLING PROJECT  MISCELLANEOUS IMPROVEMENTS  0.6 MI E OF MCLEANSBORO ECL  CULVERT REPLACEMENT  \$250,000  MISCELLANEOUS IMPROVEMENTS  4.6 MI E OF MCLEANSBORO ECL  CULVERT REPLACEMENT  \$250,000  MISCELLANEOUS IMPROVEMENTS  0.2 MI W OF WHITE CO LINE  CULVERT REPLACEMENT  \$740,000	BEAR CREEK W OF FAIRGROUND RD IN  RECONSTRUCTION - BRIDGES  Structure Information SIR Number AADT 0330004 3,150  0.1 MI W OF VETERANS DR IN MCLEANSBORO  CULVERT REPLACEMENT  MISCELLANEOUS IMPROVEMENTS  4.6 MI E OF MCLEANSBORO ECL  CULVERT REPLACEMENT  MISCELLANEOUS IMPROVEMENTS  4.6 MI E OF MCLEANSBORO ECL  CULVERT REPLACEMENT  MISCELLANEOUS IMPROVEMENTS  4.6 MI E OF MCLEANSBORO ECL  CULVERT REPLACEMENT  MISCELLANEOUS IMPROVEMENTS  4.6 MI E OF MCLEANSBORO ECL  CULVERT REPLACEMENT  MISCELLANEOUS IMPROVEMENTS  4.6 MI E OF MCLEANSBORO ECL  CULVERT REPLACEMENT  S250,000  HAMILTON  MISCELLANEOUS IMPROVEMENTS  4.6 MI W OF WHITE CO LINE  CULVERT REPLACEMENT  \$740,000  HAMILTON  HAMILTON	BEAR CREEK W OF FAIRGROUND RD IN BRIDGE REPLACEMENT \$1,000,000 HAMILTON 6  RECONSTRUCTION - BRIDGES  STRUCTURE Information SIT Number AADT Truck O330004 3,150 9  0.1 MI W OF VETERANS DR IN MCLEANSBORO CULVERT REPLACEMENT  MISCELLANEOUS IMPROVEMENTS  0.6 MI E OF MCLEANSBORO ECL  CULVERT REPLACEMENT  MISCELLANEOUS IMPROVEMENTS  4.6 MI E OF MCLEANSBORO ECL  CULVERT REPLACEMENT  \$250,000 HAMILTON  3  MISCELLANEOUS IMPROVEMENTS  0.2 MI W OF WHITE CO LINE  CULVERT REPLACEMENT  \$740,000 HAMILTON  3  4  4  4  4  4  4  4  4  4  4  4  4

Route / Street	Location	Improvements	Est. Cost	County	MYP Years
		TAMP Category			Past Current
ILL 14	FOX RIVER SLOUGH 4.3 MI E OF CROSSVILLE ECL	BRIDGE DECK OVERLAY	\$500,000	WHITE	2 2025-2029
		PRESERVATION - BRIDGES			
ILL 15	WASHINGTON CO LINE TO 0.4 MI W OF MT VERNON WCL Miles = 9.19	SMART OVERLAY	\$3,500,000	JEFFERSON	5 2025-2029
		PRESERVATION - PAVEMENTS			
ILL 15	RYSE CREEK 3.6 MI E OF WASHINGTON CO LINE	BRIDGE REPLACEMENT	\$1,550,000	JEFFERSON	4 2025-2029
		RECONSTRUCTION - BRIDGES		Structure Information Str Number AADT 0410019 2,300	Truck Pct NHS 8 N
ILL 15	3.6 MI E OF WASHINGTON CO LINE	CULVERT REPLACEMENT	\$250,000	JEFFERSON	8 2025-2029
		MISCELLANEOUS IMPROVEMENTS			
ILL 15	3.8 MI E OF WASHINGTON CO LINE	CULVERT REPLACEMENT	\$250,000	JEFFERSON	4 2025-2029
		MISCELLANEOUS IMPROVEMENTS			

Route / Street	Location	Improvements	Est. Cost	County	MYP Years
	·	TAMP Category		•	Past Current
ILL 15	0.5 MI W OF MT VERNON	BRIDGE REPLACEMENT	\$1,000,000	JEFFERSON	3 2025-2029
		RECONSTRUCTION - BRIDGES		Structure Information Str Number AADT 0410024 5,500	Truck Pct NHS
ILL 15	BEAR CREEK 1 MI W OF MARKHAM CITY	BRIDGE REPLACEMENT	\$1,200,000	JEFFERSON	4 2025-2029
		RECONSTRUCTION - BRIDGES		Structure Information Str Number AADT 0410028 3,400	Truck Pct NHS 8 Y
ILL 15	6.2 MI E OF MT VERNON	CULVERT REHABILITATION	\$250,000	JEFFERSON	4 2025-2029
		MISCELLANEOUS IMPROVEMENTS			
ILL 15	0.1 MI W OF WAYNE CO LINE	CULVERT REHABILITATION	\$250,000	JEFFERSON	3 2025-2029
		MISCELLANEOUS IMPROVEMENTS			
ILL 34	STREAMS 2.4 MI & 2.6 MI E OF BENTON	BRIDGE DECK OVERLAY	\$800,000	FRANKLIN	2 2024
		PRESERVATION - BRIDGES			

Route / Street	Location	Improvements	Est. Cost	County	MYP Years
	•	TAMP Category			Past Current
ILL 34	0.9 MI SE OF THOMPSONVILLE ECL	CULVERT REPLACEMENT	\$750,000	FRANKLIN	6 2025-2029
		RECONSTRUCTION - BRIDGES		Structure Information Str Number AADT	Truck Pct NHS
				0282008 1,950	12 N
ILL 34	1.5 MI E OF FRANKLIN CO LINE	CULVERT REPLACEMENT	\$300,000	SALINE	4 2025-2029
		MISCELLANEOUS IMPROVEMENTS			
ILL 34	2.4 MI E OF FRANKLIN CO LINE	CULVERT REPLACEMENT	\$300,000	SALINE	4 2025-2029
		MISCELLANEOUS IMPROVEMENTS			
ILL 34	0.2 MI E OF HARCO RD 1.4 MI W OF GALATIA TO 0.2 MI E OF WEBBER CEMETERY RD 1.2 MI E OF GALATIA Miles = 3.61	STANDARD OVERLAY	\$1,500,000	SALINE	1 2025-2029
Roadway Information Miles AADT True 3.61 3,462	ok Pct NHS 9.8 N	REHABILITATION - PAVEMENTS			
ILL 34 ILL 145	CREEK 3.2 MI S OF US 45	CULVERT REPLACEMENT	\$250,000	SALINE	8 2025-2029
		MISCELLANEOUS IMPROVEMENTS			

Route / Street	Location	Improvements	Est. Cost	County	MYP Years
		TAMP Category			Past Current
ILL 34	STREAM 0.2 MI N OF POPE CO LINE	BRIDGE REPLACEMENT	\$1,000,000	SALINE	11 2025-2029
		RECONSTRUCTION - BRIDGES		Structure Information Str Number AADT	Truck Pct NHS
				0830023 1,900	12 N
ILL 34	0.1 MI SE OF POPE CO LINE	BRIDGE JOINT REPLACE/REPAIR	\$400,000	HARDIN	7 2024
		PRESERVATION - BRIDGES			
ILL 34	0.7 MI S OF POPE CO LINE	CULVERT REPLACEMENT	\$250,000	HARDIN	6 2025-2029
		MISCELLANEOUS IMPROVEMENTS			
ILL 34	1.5 MI N OF ILL 146	CULVERT REPLACEMENT	\$250,000	HARDIN	6 2025-2029
		MISCELLANEOUS IMPROVEMENTS			
ILL 37	MARION CO LINE TO N&S RR 3.5 MI S OF DIX Miles = 5.88	STANDARD OVERLAY	\$2,400,000	JEFFERSON	1 2025-2029
	ck Pct NHS 6.4 N	REHABILITATION - PAVEMENTS			

Rout	te / Street	Location	Improvements	Est. Cost	County	MYP Years
			TAMP Category			Past Current
ILL 37		2.5 MI S OF DIX SCL	CULVERT REPLACEMENT	\$300,000	JEFFERSON	6 2025-2029
			MISCELLANEOUS IMPROVEMENTS			
ILL 37		N&S RR 3.5 MI S OF DIX TO E HUTCHINSON RD 0.4 MI N OF MT VERNON NCL Miles = 3.16	STANDARD OVERLAY	\$1,500,000	JEFFERSON	5 2025-2029
Roadwa Miles 3.16	ay Information AADT Truck 4,125 5.	Pct NHS .5 N	REHABILITATION - PAVEMENTS			
ILL 37		E HUTCHISON RD 0.4 MI N OF MT VERNON NCL TO 0.5 MI N OF I-64 Miles = 5.05	STANDARD OVERLAY	\$2,400,000	JEFFERSON	1 2025-2029
Roadwa	y Information		REHABILITATION - PAVEMENTS			
Miles 2.40	AADT Truck	Pct NHS .3 N				
2.65		.0 Y				
ILL 37		CAMPGROUND RD IN BONNIE TO FRANKLIN CO LINE Miles = 5.50	DESIGNED OVERLAY NEW SHOULDERS	\$12,000,000	JEFFERSON	6 2025-2029
Roadwa Miles 5.50		Pct NHS .4 N	REHABILITATION - PAVEMENTS			

Route / Street	Location	Improvements	Est. Cost	County	MYP Years
		TAMP Category		•	Past Current
ILL 37	CAMPGROUND RD IN BONNIE TO FRANKLIN CO LINE	LAND ACQUISITION	\$1,500,000	JEFFERSON	5 2025-2029
		REHABILITATION - PAVEMENTS			
ILL 37	CAMPGROUND RD IN BONNIE TO FRANKLIN CO LINE	UTILITY ADJUSTMENT	\$2,000,000	JEFFERSON	5 2025-2029
		REHABILITATION - PAVEMENTS			
ILL 37	SCL BONNIE	BRIDGE REPLACEMENT	\$600,000	JEFFERSON	3 2025-2029
		MISCELLANEOUS IMPROVEMENTS			
ILL 37	FRANKLIN CO LINE TO ILL 14 IN BENTON Miles = 8.25	DESIGNED OVERLAY NEW SHOULDERS	\$16,500,000	FRANKLIN	5 2025-2029
Roadway Information Miles AADT Tru 8.25 5,279	ick Pct NHS 5.7 N	REHABILITATION - PAVEMENTS			

Route	e / Street	Location	Improvements	Est. Cost	County	M	'P Years
			TAMP Category			Pas	t Current
ILL 37		FRANKLIN CO LINE TO ILL 14 IN BENTON	UTILITY ADJUSTMENT	\$4,000,000	FRANKLIN	5	2025-2029
			REHABILITATION - PAVEMENTS				
ILL 37		N DOUGLAS ST IN WEST FRANKFORT TO WILLIAMSON CO LINE Miles = 3.18	STANDARD OVERLAY	\$1,500,000	FRANKLIN	1	2025-2029
Roadway	y Information		REHABILITATION - PAVEMENTS				
<u>Miles</u> 3.18	7,210 5.9	PCL NHS D N					
ILL 37		SCL OF JOHNSTON CITY TO ILL 13 IN MARION Miles = 4.93	STANDARD OVERLAY	\$2,400,000	WILLIAMSON	5	2025-2029
Roadway Miles	<b>y Information</b> AADT Truck F	Pot NHS	REHABILITATION - PAVEMENTS				
4.93	8,310 6.1						
ILL 37		AT BOULEVARD ST, MAIN ST & BOYTON ST IN MARION	TRAF SIGNAL MODERNIZATION	\$480,000	WILLIAMSON	1	2024
			MISCELLANEOUS IMPROVEMENTS				
ILL 37		AT BOYTON ST IN MARION	TRAF SIGNAL MODERNIZATION INTERSECTION RECONSTN INTERSECTION IMPROVEMENT	\$3,500,000	WILLIAMSON	5	2025-2029
			MISCELLANEOUS IMPROVEMENTS				

Route / Street	Location	Improvements	Est. Cost	County		P Years
		TAMP Category			Past	Current
ILL 37	AT BOYTON ST IN MARION	LAND ACQUISITION	\$1,000,000	WILLIAMSON	5	2025-2029
		MISCELLANEOUS IMPROVEMENTS				
ILL 37	AT BOYTON ST IN MARION	UTILITY ADJUSTMENT	\$500,000	WILLIAMSON	5	2025-2029
		MISCELLANEOUS IMPROVEMENTS				
ILL 37	0.1 MI N OF WILDCAT DR TO ILL 148 Miles = 7.84	DESIGNED OVERLAY NEW SHOULDERS INTERSECTION RECONSTN	\$17,000,000	WILLIAMSON	5	2024
Roadway Informati Miles AADT 7.84 4,311	ion Truck Pct NHS 12.6 N	REHABILITATION - PAVEMENTS				
ILL 37	0.1 MI N OF WILDCAT DR TO ILL 148	UTILITY ADJUSTMENT	\$900,000	WILLIAMSON	5	2024
		REHABILITATION - PAVEMENTS				
ILL 37	WILLIAMSON CO LINE TO ILL 146 W OF VIENNA Miles = 12.18	STANDARD OVERLAY	\$4,800,000	JOHNSON	1	2025-2029
Roadway Informati Miles AADT 12.18 2,636	ion Truck Pct NHS 13.9 N	REHABILITATION - PAVEMENTS				

Route / Street	Location	Improvements	Est. Cost	County	MYP Years
		TAMP Category			Past Current
ILL 37	CACHE RIVER 0.6 MI N OF GOINES LN NW OF KARNAK	BRIDGE REPLACEMENT	\$2,000,000	JOHNSON PULASKI	2 2025-2029
		RECONSTRUCTION - BRIDGES		Structure Information Str Number AADT	Truck Pct NHS
				0770020 1,550	15 N
ILL 37	0.8 MI N OF OLMSTEAD NCL	CULVERT REPLACEMENT	\$250,000	PULASKI	3 2025-2029
		MISCELLANEOUS IMPROVEMENTS			
ILL 37	0.8 MI N OF OLMSTEAD NCL	CULVERT REPLACEMENT	\$250,000	PULASKI	1 2025-2029
		MISCELLANEOUS IMPROVEMENTS			
ILL 37	INT OLD US 51 AT MOUNDS NATIONAL CEMETERY	INTERSECTION RECONSTN	\$2,500,000	PULASKI	5 2025-2029
		SAFETY			
ILL 127	OPOSSUM CREEK 0.3 MI N OF PINCKNEYVILLE NCL	BRIDGE REPLACEMENT	\$1,200,000	PERRY	6 2025-2029
		RECONSTRUCTION - BRIDGES		Structure Information Str Number AADT	Truck Pct NHS
				0730021 4,100	8 Y

Route / Street	Location	Improvements	Est. Cost	County	MYP Years
		TAMP Category			Past Current
ILL 127	ILL 149 IN MURPHYSBORO TO OLD BRICK RD Miles = 1.05	STANDARD OVERLAY	\$500,000	JACKSON	1 2025-2029
Roadway Information	n	REHABILITATION - PAVEMENTS			
Miles AADT Ti 1.05 4,700	ruck Pct NHS 2.7 N				
ILL 127	OLD ILL 13 IN MURPHYSBORO TO UNION CO LINE Miles = 10.82	SMART OVERLAY	\$3,500,000	JACKSON	3 2025-2029
		PRESERVATION - PAVEMENTS			
ILL 127	OLD ILL 13 IN MURPHYSBORO	INTERSECTION RECONSTN	\$2,800,000	JACKSON	5 2025-2029
		SAFETY			
ILL 127	OLD ILL 13 IN MURPHYSBORO	LAND ACQUISITION	\$250,000	JACKSON	5 2025-2029
		SAFETY			
ILL 127	AT CHESTNUT ST IN ALTO PASS	EROSION CONTROL	\$300,000	UNION	1 2024
		MISCELLANEOUS IMPROVEMENTS			

Route / Street	Location	Improvements	Est. Cost	County	MYP Years
		TAMP Category			Past Current
ILL 127	STREAM 1.2 MI N OF ILL 146	CULVERT REPLACEMENT	\$740,000	UNION	14 2025-2029
	BRIDGE BUNDLING PROJECT				
		RECONSTRUCTION - BRIDGES		Structure Information	T   D   NIIO
			-	<u>Str Number AADT</u> 0912005 1,400	Truck Pct NHS 4 N
ILL 127	HARTLINE CREEK 2.3 MI S OF UNION CO LINE	BRIDGE REPLACEMENT	\$1,000,000	ALEXANDER	2 2025-2029
		RECONSTRUCTION - BRIDGES		Structure Information	
				Str Number         AADT           0020027         900	Truck Pct NHS 5 N
ILL 141	GALLATIN CO LINE AT NEW HAVEN TO WABASH RIVER Miles = 5.62	STANDARD OVERLAY	\$2,100,000	WHITE	4 2025-2029
Roadway Information Miles AADT To 5.62 4,109	n ruck Pct NHS 15.0 N	REHABILITATION - PAVEMENTS			
ILL 142	STREAM 1.8 MI S OF MT VERNON SCL	BRIDGE REPLACEMENT	\$750,000	JEFFERSON	5 2025-2029
		RECONSTRUCTION - BRIDGES		Structure Information Str Number AADT	Truck Pct NHS
ILL 142	DODDS CREEK 0.2 MI NW OF LOG CABIN LN W OF OPDYKE	BRIDGE REPLACEMENT	\$900,000	0410043 3,600 JEFFERSON	3 N 4 2025-2029
		RECONSTRUCTION - BRIDGES		Structure Information Str Number AADT	Truck Pct NHS
				0410044 3,600	3 N

Route / Stre	et Location	Improvements	Est. Cost	County	MYP Years
-		TAMP Category			Past Current
ILL 142	TRIB ROCKY BRANCH 1.4 MI SW OF BELLE RIVE ECL	BRIDGE DECK OVERLAY	\$400,000	JEFFERSON	2 <b>2024</b>
		PRESERVATION - BRIDGES			
ILL 142	JEFFERSON CO LINE TO 0.1 MI N OF GOLF COURSE RD IN MCLEANSBORO Miles = 11.99	STANDARD OVERLAY	\$4,800,000	HAMILTON	1 2025-2029
Roadway Inforn		REHABILITATION - PAVEMENTS			
Miles AADT 11.99 2,707	Truck Pct NHS 8.2 N				
ILL 142	0.2 MI NW OF MCLEANSBORO WCL	CULVERT REPLACEMENT	\$740,000	HAMILTON	3 2025-2029
	BRIDGE BUNDLING PROJECT				
		MISCELLANEOUS IMPROVEMENTS			
ILL 142	HAMILTON CO LINE TO US 45 IN ELDORADO Miles = 7.19	STANDARD OVERLAY	\$3,000,000	SALINE	5 2025-2029
Roadway Inform Miles AADT 7.19 2,121	Truck Pct NHS	REHABILITATION - PAVEMENTS			
ILL 142	US 45 IN ELDORADO TO 4.2 MI SE Miles = 4.20	STANDARD OVERLAY	\$1,600,000	SALINE	5 2025-2029
Roadway Inform Miles AADT 4.20 2,289	Truck Pct NHS	REHABILITATION - PAVEMENTS			

Route / Street	Location	Improvements	Est. Cost	County	MYP Years
		TAMP Category			Past Current
ILL 142	0.8 MI E OF US 45 E OF ELDORADO	CULVERT REPLACEMENT	\$250,000	SALINE	3 2025-2029
		MISCELLANEOUS IMPROVEMENTS			
ILL 142	1.4 MI SE OF ELDORADO ECL	CULVERT REPLACEMENT	\$250,000	SALINE	6 2025-2029
		MISCELLANEOUS IMPROVEMENTS			
ILL 145	ILL 34 TO POPE CO LINE Miles = 3.39	STANDARD OVERLAY	\$2,000,000	SALINE	8 2025-2029
Roadway Informati	ion	REHABILITATION - PAVEMENTS			
Miles AADT 3.39 1,997	Truck Pct NHS 10.3 N				
ILL 145	HAYES CREEK 1.9 MI E OF ILL 147 E OF GLENDALE	BRIDGE REPLACEMENT	\$1,500,000	POPE	2 2025-2029
		RECONSTRUCTION - BRIDGES		Structure Information Str Number AADT 0760011 1,450	Truck Pct NHS 7 N
ILL 145	BRANCH SUGAR CREEK 2.6 MI N OF ILL 146	BRIDGE REPLACEMENT	\$800,000	POPE	2 2025-2029
		RECONSTRUCTION - BRIDGES		Structure Information Str Number AADT 0760014 1,150	Truck Pct NHS 16 N

Route / Str	reet Location	Improvements	Est. Cost	County	MYP Years
		TAMP Category			Past Current
ILL 146	MISSISSIPPI RIVER AT CAPE GIRARDEAU	BRIDGE CLEANING	\$70,000	ALEXANDER	3 2025-2029
	MISSOURI LEAD AGENCY; ILLINOIS' SHARE OF THE COST.				
		PRESERVATION - BRIDGES			
ILL 146	MISSISSIPPI RIVER AT CAPE GIRARDEAU  MISSOURI LEAD AGENCY; ILLINOIS' SHARE OF THE COST.	BRIDGE JOINT REPLACE/REPAIR BRIDGE DECK SEALING BRIDGE REPAIR	\$6,500,000	ALEXANDER	4 2025-2029
		PRESERVATION - BRIDGES			
ILL 146	ILL 3 IN WARE TO ILL 127 0.3 MI W OF JONESBORO Miles = 5.38	STANDARD OVERLAY	\$1,800,000	UNION	1 2025-2029
Roadway Infor	rmation	REHABILITATION - PAVEMENTS	7		
Miles AAD7 5.38 4,76			1		
ILL 146	CLEAR CREEK 2 MI E OF ILL 3	BRIDGE REPLACEMENT	\$6,000,000	UNION	2 2025-2029
		RECONSTRUCTION - BRIDGES		Structure Information Str Number AADT 0910060 4,700	Truck Pct NHS
ILL 146 ILL 127	0.6 MI W OF JONESBORO WCL	CULVERT REPLACEMENT	\$740,000	UNION	4 2025-2029
	BRIDGE BUNDLING PROJECT				
		RECONSTRUCTION - BRIDGES		Structure Information Str Number AADT	Truck Pct NHS
				0912012 5,550	14 Y

Rout	e / Street	Location	Improvements	Est. Cost	County	M	P Years
			TAMP Category			Pas	t Current
ILL 146 ILL 127		LL 127 W OF JONESBORO TO ILL 127 IN JONESBORO Miles = 2.49	DESIGNED OVERLAY	\$1,200,000	UNION	5	2024
	y Information AADT Truck P	ct NHS	REHABILITATION - PAVEMENTS				
Miles 2.49	5,532 12.4						
ILL 146		LL 127 IN JONESBORO TO OLD US 51 IN ANNA Miles = 1.40	RECONSTRUCTION	\$10,000,000	UNION	5	2025-2029
Roadwa	y Information		RECONSTRUCTION - PAVEMENTS				
<u>Miles</u> 1.40	AADT Truck P 9,764 8.3	ct NHS Y					
ILL 146	I	LL 127 IN JONESBORO TO OLD US 51 IN ANNA	LAND ACQUISITION	\$500,000	UNION	5	2025-2029
			RECONSTRUCTION - PAVEMENTS				
ILL 146		OLD US 51 IN ANNA TO 0.1 MI E OF US 51 Miles = 1.22	STANDARD OVERLAY	\$1,000,000	UNION	1	2025-2029
Roadwa	y Information		REHABILITATION - PAVEMENTS				
Miles 1.22		ct NHS Y					
ILL 146		0.9 MI E OF I-57 TO JOHNSON CO LINE Miles = 4.65	STANDARD OVERLAY	\$2,200,000	UNION	5	2025-2029
Roadwa Miles 4.65	y Information AADT Truck P 2,555 15.3	ct NHS N	REHABILITATION - PAVEMENTS				

Route / Str	eet Location	Improvements	Est. Cost	County	MYP Years
	•	TAMP Category			Past Current
ILL 146	TRIB BUCK RUN 1.9 MI E OF UNION CO LINE	CULVERT REPLACEMENT	\$1,000,000	JOHNSON	1 2025-2029
		RECONSTRUCTION - BRIDGES		Structure Information Str Number AADT	Truck Pct NHS
				0442008 2,600	12 N
ILL 146	0.1 MI E OF ILL 37 TO 0.1 MI W OF 11TH ST IN VIENNA Miles = 3.76	STANDARD OVERLAY	\$1,500,000	JOHNSON	1 2025-2029
Roadway Infor	mation	REHABILITATION - PAVEMENTS			
Miles AAD 3.76 3,83	Truck Pct NHS				
ILL 146	0.1 MI W OF 11TH ST TO W OF INDUSTRIAL DR IN VIENNA Miles = 1.14	STANDARD OVERLAY	\$600,000	JOHNSON	1 2024
Roadway Infor	mation	REHABILITATION - PAVEMENTS			
Miles AAD 6,23					
ILL 146	OLD METROPOLIS RD IN VIENNA TO POPE CO LINE Miles = 9.67	STANDARD OVERLAY	\$3,400,000	JOHNSON	5 2025-2029
Roadway Infor	mation	REHABILITATION - PAVEMENTS			
Miles AAD 9.67 2,20					
ILL 146	0.9 MI E OF I-24	CULVERT REPLACEMENT	\$350,000	JOHNSON	7 2024
		MISCELLANEOUS IMPROVEMENTS			

Route / Street	Location	Improvements	Est. Cost	County	MYP Years
		TAMP Category			Past Current
	JOHNSON CO LINE TO ADAMS ST IN GOLCONDA Miles = 12.76	STANDARD OVERLAY	\$5,000,000	POPE	1 2025-2029
Roadway Information		REHABILITATION - PAVEMENTS			
Miles AADT Truck Pct NHS 12.76 1,622 7.5 N					
	MAIN ST IN GOLCONDA TO HARDIN CO LINE Miles = 9.03	STANDARD OVERLAY	\$3,800,000	POPE	1 2025-2029
Roadway Information		REHABILITATION - PAVEMENTS			
Miles         AADT         Truck F           9.03         1,442         12.7	P <u>ct NHS</u> 1 N				
ILL 146	LUSK CREEK 0.1 MI N OF GOLCONDA NCL	BRIDGE REPLACEMENT	\$5,000,000	POPE	6 2025-2029
		RECONSTRUCTION - BRIDGES		Structure Information Str Number AADT	Truck Pct NHS
				0760005 2,550	8 N
	POPE CO LINE TO ILL 1 Miles = 15.45	STANDARD OVERLAY	\$6,000,000	HARDIN	1 2025-2029
Roadway Information		REHABILITATION - PAVEMENTS			
Miles         AADT         Truck F           15.45         1,661         19.8	P <u>ct NHS</u> 3 N		,		
ILL 146	HOSICK CREEK 0.8 MI E OF ELIZABETHTOWN NCL	BRIDGE REPLACEMENT	\$2,000,000	HARDIN	2 2025-2029
		RECONSTRUCTION - BRIDGES		Structure Information	
				<u>Str Number AADT</u> 0350011 1,500	Truck Pct NHS 32 N

Route / Stre	et Location	Improvements	Est. Cost	County	MYP Years
		TAMP Category			Past Current
ILL 147	OVER IC RR 0.7 MI E OF JOHNSON CO LINE	BRIDGE REPLACEMENT	\$3,600,000	POPE	2 2025-2029
		RECONSTRUCTION - BRIDGES		Structure Information Str Number AADT	Truck Pct NHS
				0760021 425	6 N
ILL 147	OVER IC RR 0.7 MI E OF JOHNSON CO LINE	RR FLAGGER	\$600,000	POPE	2 2025-2029
		RECONSTRUCTION - BRIDGES			
ILL 148	0.4 MI W OF ILL 37 TO FRANKLIN CO LINE Miles = 17.36	STANDARD OVERLAY	\$6,000,000	JEFFERSON	5 2025-2029
Roadway Inform	ation	REHABILITATION - PAVEMENTS			
Miles AADT 17.36 3,266	Truck Pct NHS 7.0 N				
ILL 148 ILL 154	JEFFERSON CO LINE TO 1.9 MI S OF ILL 154 Miles = 3.97	STANDARD OVERLAY	\$1,500,000	FRANKLIN	1 2025-2029
Roadway Inform		REHABILITATION - PAVEMENTS			
Miles AADT 3.97 3,891	Truck Pct NHS 6.7 N				
ILL 148	N OF 11TH ST IN CHRISTOPHER	CULVERT REPLACEMENT	\$300,000	FRANKLIN	4 2025-2029
		MISCELLANEOUS IMPROVEMENTS			

Rout	te / Street	Location	Improvements	Est. Cost	County	MY	P Years
			TAMP Category			Pas	t Current
ILL 148	ŀ	0.8 MI S OF FRANKLIN CO LINE TO 17TH ST IN HERRIN Miles = 1.93	STANDARD OVERLAY	\$800,000	WILLIAMSON	1	2025-2029
	y Information		REHABILITATION - PAVEMENTS				
Miles 1.93							
ILL 148		HERRIN ST TO HEMLOCK ST IN HERRIN Miles = 1.28	STANDARD OVERLAY	\$1,200,000	WILLIAMSON	7	2025-2029
Roadwa	y Information		REHABILITATION - PAVEMENTS				
Miles 1.28	AADT Truck Po 14,583 4.0	c <u>t NHS</u> Y					
	14,000 4.0	<u>'</u>					
ILL 148	,	AT WOLF CREEK 1 MI N OF I-57	BRIDGE DECK OVERLAY	\$400,000	WILLIAMSON	2	2024
			PRESERVATION - BRIDGES				
ILL 149	2	2.7 MI E OF ILL 3	CULVERT REPAIR	\$300,000	JACKSON	4	2025-2029
			MAINTENANCE - BRIDGES				
ILL 149		2.8 MI E OF ILL 3	CULVERT REPAIR	\$300,000	JACKSON	7	2025-2029
			MAINTENANCE - BRIDGES				

Rout	te / Street	Location	Improvements	Est. Cost	County	MY	P Years
			TAMP Category			Pas	t Current
ILL 149		JACKSON CO LINE TO FRANKLIN CO LINE Miles = 2.96	STANDARD OVERLAY	\$1,400,000	WILLIAMSON	5	2024
Roadwa Miles 2.96	y Information AADT Truck   3,762 4.	Pct NHS 6 N	REHABILITATION - PAVEMENTS				
ILL 149		WILLIAMSON CO LINE TO 1.5 MI E OF ILL 184 E OF ROYALTON Miles = 4.64	STANDARD OVERLAY	\$2,200,000	FRANKLIN	5	2024
Miles 3.19	y Information AADT Truck   3,090 5.	6 N	REHABILITATION - PAVEMENTS				
1.45	2,247 4.	6 N					
ILL 149		1.6 MI W OF ILL 148 IN ZEIGLER TO 0.8 MI W OF WEST FRANKFORT WCL Miles = 6.65	STANDARD OVERLAY	\$2,600,000	FRANKLIN	1	2025-2029
Roadwa	y Information		REHABILITATION - PAVEMENTS				
Miles	AADT Truck	Pct NHS					
1.57 5.08	2,850 6. 3,044 5.						
ILL 149		2 MI W OF I-57 W OF WEST FRANKFORT	CULVERT REPLACEMENT	\$350,000	FRANKLIN	8	2024
			MISCELLANEOUS IMPROVEMENTS				

Rout	e / Street	Location	Improvements	Est. Cost	County	MY	P Years
			TAMP Category			Past	Current
ILL 149		0.2 MI W OF ORIENT RD W OF WEST FRANKFORT TO I-57 Miles = 1.43	DESIGNED OVERLAY	\$1,400,000	FRANKLIN	6	2024
Roadwa	y Information		REHABILITATION - PAVEMENTS				
Miles 1.43		ct NHS Y					
ILL 149		AT ILL 149 INTCHG (W SIDE RAMP INT)	INTERSECTION RECONSTN	\$2,400,000	FRANKLIN	1	2024
			SAFETY				
ILL 149	,	AT ILL 149 INTCHG (E SIDE RAMP INT)	INTERSECTION RECONSTN	\$2,400,000	FRANKLIN	1	2024
			SAFETY				
ILL 149	•	E MAIN ST IN WEST FRANKFORT TO ILL 34 IN THOMPSONVILLE Miles = 7.70	STANDARD OVERLAY	\$3,000,000	FRANKLIN	1	2025-2029
	y Information		REHABILITATION - PAVEMENTS				
Miles 7.70	AADT Truck P 2,265 9.9	ct NHS N					
ILL 150		ILL 4 TO 0.2 MI N OF REESES HILL RD N OF CUTLER Miles = 3.03	STANDARD OVERLAY	\$1,200,000	PERRY	2	2025-2029
	y Information		REHABILITATION - PAVEMENTS				
<u>Miles</u> 3.03	AADT Truck P 1,089 18.2	ct NHS N					

Route / Street	Location	Improvements	Est. Cost	County	MYP Years
		TAMP Category			Past Current
ILL 150	0.2 MI N OF REESES HILL RD N OF CUTLER TO ILL 154 Miles = 2.85	STANDARD OVERLAY	\$1,400,000	PERRY	5 2025-2029
Roadway Information Miles AADT Truck   2.85 900 26.	Pct NHS 7 N	REHABILITATION - PAVEMENTS			
ILL 150	0.4 MI W OF CUTLER WCL	CULVERT REPLACEMENT	\$740,000	PERRY	2 2025-2029
	BRIDGE BUNDLING PROJECT	MISCELLANEOUS IMPROVEMENTS			
ILL 150	0.3 MI W OF CUTLER-TRICO RD IN CUTLER	CULVERT REPLACEMENT	\$740,000	PERRY	3 2025-2029
	BRIDGE BUNDLING PROJECT	MISCELLANEOUS IMPROVEMENTS			
ILL 151	ILL 4 IN AVA TO ILL 3 Miles = 7.84	STANDARD OVERLAY	\$3,200,000	JACKSON	1 2025-2029
Roadway Information Miles AADT Truck I 7.84 781 20.	Pct NHS 1 N	REHABILITATION - PAVEMENTS			
ILL 151	2 MI S OF AVA SCL	CULVERT REPLACEMENT	\$800,000	JACKSON	4 2025-2029
		RECONSTRUCTION - BRIDGES		Structure Information Str Number AADT 0392005 850	Truck Pct NHS 22 N

Route / Street	Location	Improvements	Est. Cost	County	MYP Years
•	•	TAMP Category		•	Past Current
ILL 151	3.8 MI N OF ILL 3	CULVERT REPLACEMENT	\$250,000	JACKSON	3 2025-2029
		MISCELLANEOUS IMPROVEMENTS			
ILL 152	ILL 127 TO US 51 Miles = 6.76	STANDARD OVERLAY NEW SHOULDERS	\$12,000,000	PERRY	5 2025-2029
	<u>Pct NHS</u> 3.0 N	REHABILITATION - PAVEMENTS			
ILL 152	ILL 127 TO US 51	LAND ACQUISITION	\$1,500,000	PERRY	5 2025-2029
		REHABILITATION - PAVEMENTS			
ILL 152	0.4 MI W OF SOURGUM RD W OF DUQUOIN	CULVERT REPLACEMENT	\$740,000	PERRY	2 2025-2029
	BRIDGE BUNDLING PROJECT	MISCELLANEOUS IMPROVEMENTS			
ILL 154	RANDOLPH CO LINE TO GRANT ST IN PINCKNEYVILLE Miles = 11.36	STANDARD OVERLAY	\$4,500,000	PERRY	1 2025-2029
	Pct NHS 5.3 N	REHABILITATION - PAVEMENTS			

Rout	e / Street	Location	Improvements	Est. Cost	County		P Years
			TAMP Category			Pas	t Current
ILL 154		3.5 MI E OF RANDOLPH CO LINE	CULVERT REPLACEMENT	\$350,000	PERRY	3	2024
			MISCELLANEOUS IMPROVEMENTS				
ILL 154 ILL 13		GRANT ST TO S WALNUT ST IN PINCKNEYVILLE Miles = 0.36	RECONSTRUCTION	\$2,000,000	PERRY	5	2025-2029
Roadwa	y Information		RECONSTRUCTION - PAVEMENTS				
Miles 0.36	AADT Truck P 7,650 6.9						
ILL 154 ILL 13		GRANT ST TO S WALNUT ST IN PINCKNEYVILLE	LAND ACQUISITION	\$250,000	PERRY	5	2025-2029
			RECONSTRUCTION - PAVEMENTS				
ILL 154		BEAUCOUP CREEK E OF PINCKNEYVILLE	BRIDGE REPLACEMENT	\$6,200,000	PERRY	4	2025-2029
			RECONSTRUCTION - BRIDGES		Structure Information Str Number AADT 0730015 6,400	Truck 10	Pct NHS Y
ILL 154		US 51 N OF DUQUOIN TO ILL 148 S OF SESSER Miles = 10.25	DESIGNED OVERLAY	\$3,600,000	PERRY FRANKLIN	2	2025-2029
	y Information		REHABILITATION - PAVEMENTS				
Miles 3.73	AADT Truck P 2,508 21.2						
6.52	2,755 13.5						

Rout	te / Street	Location	Improvements	Est. Cost	County	MYP Years
			TAMP Category		•	Past Current
ILL 154		ILL 148 TO BNSF RR IN SESSER Miles = 0.36	DESIGNED OVERLAY	\$400,000	FRANKLIN	2 2025-2029
Roadwa Miles 0.36	y Information AADT Truck Po 4,100 9.6	ct NHS N	REHABILITATION - PAVEMENTS			
ILL 154	ŀ	REND LAKE 3.3 MI E OF SESSER ECL	BRIDGE REPLACEMENT	\$4,000,000	FRANKLIN	2 2025-2029
			RECONSTRUCTION - BRIDGES		Structure Information Str Number AADT 0280050 3,100	Truck Pct NHS 18 N
ILL 154	I	REND LAKE 4.4 MI E OF SESSER ECL	BRIDGE REPLACEMENT	\$6,000,000	FRANKLIN	2 2025-2029
			RECONSTRUCTION - BRIDGES		Structure Information Str Number AADT	Truck Pct NHS
					0280051 3,100	18 N
ILL 154		LARRY FOSTER PKWY TO FITZGERRELL PARK DR AT REND LAKE	BRIDGE REPLACEMENT BIKEWAY	\$17,000,000	FRANKLIN	5 2025-2029
			RECONSTRUCTION - BRIDGES		Structure Information Str Number AADT 0280052 3,100	Truck Pct NHS 18 N
ILL 154		LARRY FOSTER PKWY TO FITZGERRELL PARK DR AT REND LAKE	UTILITY ADJUSTMENT	\$250,000	FRANKLIN	5 2025-2029
			RECONSTRUCTION - BRIDGES			

Rout	e / Street	Location	Improvements	Est. Cost	County		P Years
			TAMP Category			Pas	t Current
ILL 154		FITZGERRELL PARK DR AT REND LAKE TO ILL 37 Miles = 2.32	DESIGNED OVERLAY	\$1,000,000	FRANKLIN	2	2025-2029
Roadwa Miles 2.32	y Information AADT Truck P 3,173 16.4	ct NHS N	REHABILITATION - PAVEMENTS				
ILL 166		KIMMEL ORCHARD RD W OF CREAL SPRINGS TO JOHNSON CO LINE Miles = 4.73	STANDARD OVERLAY	\$1,800,000	WILLIAMSON	1	2025-2029
	y Information		REHABILITATION - PAVEMENTS				
Miles 4.73	AADT Truck P 1,218 10.8	ct NHS N					
ILL 166		SUGAR CREEK AT ECL OF CREAL SPRINGS	BRIDGE REPLACEMENT	\$1,200,000	WILLIAMSON	13	2025-2029
			RECONSTRUCTION - BRIDGES		Structure Information Str Number AADT 1000031 1,150	Truck 11	Pct NHS N
ILL 166		0.9 MI N OF US 45 AT NCL OF NEW BURNSIDE	CULVERT REPLACEMENT	\$250,000	JOHNSON	3	2025-2029
			MISCELLANEOUS IMPROVEMENTS				
ILL 169		STREAM 0.4 MI W OF KARNAK WCL	BRIDGE REPLACEMENT	\$1,000,000	PULASKI	5	2025-2029
			RECONSTRUCTION - BRIDGES		Structure Information Str Number AADT	Truck	Pct NHS
					0770023 2,000	10	N

Route / Stree	et Location	Improvements	Est. Cost	County	MYP Years
		TAMP Category			Past Current
ILL 184	ILL 14 IN MULKEYTOWN TO ILL 149 N OF ROYALTON Miles = 5.80	STANDARD OVERLAY	\$2,800,000	FRANKLIN	1 2025-2029
Roadway Informa	ation	REHABILITATION - PAVEMENTS			
Miles AADT 5.80 1,695	Truck Pct NHS 9.1 N				
ILL 242	0.4 MI S OF 2000 N ST S OF BELLE PRAIRIE	CULVERT REPLACEMENT	\$400,000	HAMILTON	3 2024
		MISCELLANEOUS IMPROVEMENTS			
ILL 242 FIELD ENT	FIELD ENT 5.7 MI S OF WAYNE CO LINE	JURISDICTIONAL TRANSFER	\$600,000	HAMILTON	4 2025-2029
		MISCELLANEOUS IMPROVEMENTS			
ILL 242 FIELD ENT	FIELD ENT 6.1 MI S OF WAYNE CO LINE	JURISDICTIONAL TRANSFER	\$600,000	HAMILTON	4 2025-2029
		MISCELLANEOUS IMPROVEMENTS			

Route / Street	Location	Improvements	Est. Cost	County	MY	P Years
		TAMP Category			Pas	t Current
HERRIN RD CH 9	CAMBRIA RD: ILL 149 TO HERRIN RD; HERRIN RD: CAMBRIA RD TO MAYOR CALIPER DR; MAYOR CALIPER DR / DIVISION ST: HERRIN DR TO S OF COLP Miles = 5.07	STANDARD OVERLAY	\$2,400,000	WILLIAMSON	5	2024
Deadway Information		REHABILITATION - PAVEMENTS				
Roadway Information Miles AADT Truck P		REHABILITATION - PAVEIVIENTS				
2.51 4,533 6.4 1.54 5,533 2.7						
1.02 2,800 5.0						
CAMBRIA RD	ILL 149 IN HURST TO HERRIN RD ROUNDABOUT	SHOULDER RECONSTRUCTION MILLED RUMBLE STRIP	\$350,000	WILLIAMSON	1	2024
		SAFETY				
	ILL 37 TO STATE GAME FARM ENT Miles = 0.85	STANDARD OVERLAY	\$400,000	JEFFERSON	4	2025-2029
Roadway Information Miles AADT Truck P	ect NHS	REHABILITATION - PAVEMENTS				
0.85 200 0.0						
	GIANT CITY PARK ENT TO US 51 IN MAKANDA Miles = 2.34	DESIGNED OVERLAY	\$1,000,000	JACKSON	2	2025-2029
Roadway Information		REHABILITATION - PAVEMENTS				
Miles AADT Truck P 1.80 509 6.1	<u>ect NHS</u> N					
0.54 275 0.0	) N					

NORRIS CITY RD	2024 2025-2029
PITTSBURG RD E OF MARION   Miles = 1.56	2024
N 6TH ST	
N 6TH ST	
Roadway Information	
Miles         AADT         Truck Pct         NHS           0.75         1,627         5.2         N    NORRIS CITY RD  US 45 TO ILL 1 IN NORRIS CITY Miles = 0.75  STANDARD OVERLAY  \$400,000 WHITE  1  REHABILITATION - PAVEMENTS	 025-2029
0.75         1,627         5.2         N           NORRIS CITY RD         US 45 TO ILL 1 IN NORRIS CITY Miles = 0.75         STANDARD OVERLAY         \$400,000         WHITE         1           Roadway Information Miles AADT Truck Pct NHS         REHABILITATION - PAVEMENTS	025-2029
Miles = 0.75  Roadway Information Miles AADT Truck Pct NHS  REHABILITATION - PAVEMENTS	025-2029
Miles AADT Truck Pct NHS	
Miles AADT Truck Pct NHS	
OLD ILL 13         1 MI E OF ILL 127         CULVERT REPLACEMENT         \$740,000         JACKSON         3	025-2029
BRIDGE BUNDLING PROJECT	
MISCELLANEOUS IMPROVEMENTS	
OLD ILL 13 CRAB ORCHARD CREEK 0.6 MI W OF GIANT CITY RD BRIDGE REPLACEMENT \$1,400,000 JACKSON 11 E OF CARBONDALE	2025-2029
RECONSTRUCTION - BRIDGES Structure Information	
<u>Str Number AADT Truck</u> 0390039 3,500 4	t NHS

Route / Street	Location	Improvements	Est. Cost	County	MYP Years
		TAMP Category			Past Current
OLD ILL 13	CREEK 0.9 MI E OF GIANT CITY RD	CULVERT REPLACEMENT	\$350,000	JACKSON	8 2025-2029
		MISCELLANEOUS IMPROVEMENTS			
OLD ILL 13	WCL OF CARTERVILLE TO ILL 148 Miles = 3.21	STANDARD OVERLAY	\$1,200,000	WILLIAMSON	1 2025-2029
Roadway Information		REHABILITATION - PAVEMENTS			
Miles AADT Truck I	Pct NHS 5 N				
3.21 1,448 5.	5 N				
OLD ILL 13 CRAB ORCHARD RD	ILL 13 W CONNECTOR TO ILL 13 E CONNECTOR IN CRAB ORCHARD Miles = 1.79	STANDARD OVERLAY	\$800,000	WILLIAMSON	5 2025-2029
De advisiv lufarmatian		REHABILITATION - PAVEMENTS			
	Pct NHS	REHADILITATION - PAVEIVIENTS			
0.91 1,600 0.					
0.28 550 12. 0.60 400 0.					
0.60 400 0.	U N				
OLD ILL 13	HARCO RD TO WCL OF HARRISBURG Miles = 5.36	STANDARD OVERLAY	\$2,200,000	SALINE	5 2025-2029
Roadway Information Miles AADT Truck I 5.36 476 8.	Pct NHS 4 N	REHABILITATION - PAVEMENTS			

Route / Street	Location	Improvements	Est. Cost	County	MYP Years
		TAMP Category			Past Current
OLD ILL 13	4.6 MI W OF HARRISBURG WCL	CULVERT REPLACEMENT	\$250,000	SALINE	4 2025-2029
		MISCELLANEOUS IMPROVEMENTS			
OLD ILL 13	0.4 MI W OF HARRISBURG WCL	CULVERT REPLACEMENT	\$250,000	SALINE	4 2025-2029
		MISCELLANEOUS IMPROVEMENTS			
OLD ILL 3	ILL 3 0.1 MI S OF LEVEE RD TO ILL 3 IN THEBES Miles = 2.20	STANDARD OVERLAY	\$800,000	ALEXANDER	5 2025-2029
Roadway Informati Miles AADT	i <b>on</b> Truck Pct NHS	REHABILITATION - PAVEMENTS			
2.05 107 0.15 125	0.0 N 0.0 N				
OLD ILL 37	0.1 MI NE OF ILL 37 N OF MT VERNON	CULVERT REPLACEMENT	\$250,000	JEFFERSON	3 2025-2029
		MISCELLANEOUS IMPROVEMENTS			
OLD ILL 37	N ILL 37 CONNECTOR TO S ILL 37 CONNECTOR Miles = 1.85	DESIGNED OVERLAY	\$1,000,000	JEFFERSON	4 2024
	Truck Pct NHS	REHABILITATION - PAVEMENTS			
1.85 246	0.0 N				

Route / Street	Location	Improvements	Est. Cost	County	MYP Years
OLD SHAWNEETOWN RD	OLD SHAWNEETOWN RD: ILL 13 TO WASHINGTON	TAMP Category  DESIGNED OVERLAY	\$900,000	GALLATIN	Past   Current   1 2025-2029
WASHINGTON ST SHAWNEETOWN RD	ST; WASHINGTON ST: OLD SHAWNEETOWN RD TO MAIN ST; SHAWNEETOWN RD: WASHINGTON ST TO ILL 13 Miles = 1.81				
Roadway Information		REHABILITATION - PAVEMENTS			
Miles AADT Truck 1.62 252 0.					
0.19 300 0.					
OLD US 51	CLAY LICK BRANCH 0.1 MI N OF UNION CO LINE	CULVERT REPLACEMENT	\$750,000	JACKSON	7 2025-2029
		RECONSTRUCTION - BRIDGES		Structure Information	
				Str Number         AADT           0392007         850	Truck Pct NHS 7 N
OLD US 51	W OF LOCUST ST IN COBDEN	CULVERT REPLACEMENT	\$250,000	UNION	3 2025-2029
		MISCELLANEOUS IMPROVEMENTS			
OLD US 51	ILL 146 TO US 51 IN ANNA Miles = 0.65	STANDARD OVERLAY	\$350,000	UNION	1 2025-2029
Roadway Information Miles AADT Truck 0.65 1,752 5.	Pct NHS 4 N	REHABILITATION - PAVEMENTS			
OLD US 51	0.8 MI S OF SCL OF DONGOLA	CULVERT REPLACEMENT	\$740,000	UNION	2 2025-2029
	BRIDGE BUNDLING PROJECT				
		MISCELLANEOUS IMPROVEMENTS			

Route / Street	Location	Improvements	Est. Cost	County	MYP Years
		TAMP Category			Past Current
OLD US 51	0.5 MI S OF UNION CO LINE	CULVERT REPLACEMENT	\$250,000	PULASKI	3 2025-2029
		MISCELLANEOUS IMPROVEMENTS			
OLD US 51	NORTH ST IN PULASKI	CULVERT REPLACEMENT	\$300,000	PULASKI	7 2025-2029
		MISCELLANEOUS IMPROVEMENTS			
SWEETS DR	REED STATION RD TO 0.5 MI W Miles = 0.52	STANDARD OVERLAY	\$350,000	JACKSON	1 2025-2029
Roadway Information Miles AADT True 0.52	<u>ck Pct NHS</u> 0.0 N	REHABILITATION - PAVEMENTS			
					_
TR 318	DRAINAGE DITCH 0.7 MI W OF JOHNSON CITY (OFF HERRIN RD)	BRIDGE REPLACEMENT	\$250,000	WILLIAMSON	1 2025-2029
		RECONSTRUCTION - BRIDGES		Structure Information Str Number AADT 1005002 800	Truck Pct NHS 22 N
VARIOUS	MISCELLANEOUS LAND ACQUISITION	LAND ACQUISITION	\$750,000	DISTRICT-WIDE	5 2024
		MISCELLANEOUS IMPROVEMENTS			

Route / Street	Location	Improvements	Est. Cost	County	MY	P Years
		TAMP Category			Pas	t Current
VARIOUS	MISCELLANEOUS LAND ACQUISITION	LAND ACQUISITION	\$1,000,000	DISTRICT-WIDE	5	2025-2029
		MISCELLANEOUS IMPROVEMENTS				
VARIOUS	RIGHT-OF-WAY SURVEYS	P.E. SURVEYS (ROW)	\$200,000	DISTRICT-WIDE	5	2024
		MISCELLANEOUS IMPROVEMENTS				
VARIOUS	RIGHT-OF-WAY SURVEYS	P.E. SURVEYS (ROW)	\$1,000,000	DISTRICT-WIDE	4	2025-2029
		MISCELLANEOUS IMPROVEMENTS				
VARIOUS	ON-CALL ENGINEERING	PRELIMINARY ENGINEERING	\$2,000,000	DISTRICT-WIDE	2	2024
		MISCELLANEOUS IMPROVEMENTS				
VARIOUS	DISTRICT MISCELLANEOUS	MISCELLANEOUS PROJECTS	\$20,000	DISTRICT-WIDE	2	2024
		MISCELLANEOUS IMPROVEMENTS				
VARIOUS	DISTRICTWIDE GUARDRAIL HIT & RUN	GUARDRAIL	\$300,000	DISTRICT-WIDE	6	2024
		MISCELLANEOUS IMPROVEMENTS				

Route / Street	Location	Improvements	Est. Cost	County	MYP Years
		TAMP Category			Past Currer
VARIOUS	DISTRICTWIDE GUARDRAIL HIT & RUN	GUARDRAIL	\$1,000,000	DISTRICT-WIDE	5 2025-202
		MISCELLANEOUS IMPROVEMENTS			
VARIOUS	MISCELLANEOUS UTILITY ADJUSTMENTS	UTILITY ADJUSTMENT	\$458,000	DISTRICT-WIDE	6 2024
		MISCELLANEOUS IMPROVEMENTS			
VARIOUS	MISCELLANEOUS UTILITY ADJUSTMENTS	UTILITY ADJUSTMENT	\$1,214,000	DISTRICT-WIDE	5 2025-202
		MISCELLANEOUS IMPROVEMENTS			
VARIOUS	ADA IMPROVEMENTS	ADA IMPROVEMENTS	\$150,000	DISTRICT-WIDE	6 2024
		MISCELLANEOUS IMPROVEMENTS			
VARIOUS	ADA IMPROVEMENTS	ADA IMPROVEMENTS	\$750,000	DISTRICT-WIDE	5 2025-202
		MISCELLANEOUS IMPROVEMENTS			
VARIOUS	HIGHWAY SAFETY IMPROVEMENT PROGRAM PROJECTS	SAFETY IMPROVEMENTS	\$3,372,000	DISTRICT-WIDE	6 2024
		SAFETY			

Route / Street	Location	Improvements	Est. Cost	County		P Years
	•	TAMP Category			Past	Current
VARIOUS	HIGHWAY SAFETY IMPROVEMENT PROGRAM PROJECTS	SAFETY IMPROVEMENTS	\$20,158,000	DISTRICT-WIDE	5	2025-2029
		SAFETY				
VARIOUS	PAVEMENT PRESERVATION	SMART OVERLAY	\$3,000,000	DISTRICT-WIDE	5	2025-2029
		PRESERVATION - PAVEMENTS				
VARIOUS	STRUCTURE PRESERVATION	BRIDGE JOINT REPLACE/REPAIR	\$3,000,000	DISTRICT-WIDE	5	2025-2029
		PRESERVATION - BRIDGES				
VARIOUS	BRIDGE ENGINEERING	PRELIMINARY ENGINEERING	\$2,000,000	DISTRICT-WIDE	4	2024
		MISCELLANEOUS IMPROVEMENTS				
VARIOUS	BRIDGE ENGINEERING	PRELIMINARY ENGINEERING	\$2,000,000	DISTRICT-WIDE	2	2025-2029
		MISCELLANEOUS IMPROVEMENTS				

Route / Street	Location	Improvements	Est. Cost	County	MYP	Years
		TAMP Category			Past	Current
VARIOUS	BRIDGE ENGINEERING FOR BRIDGE BUNDLING	PRELIMINARY ENGINEERING	\$1,000,000	DISTRICT-WIDE	2	2024
	BRIDGE BUNDLING PROJECT					
		MISCELLANEOUS IMPROVEMENTS				
VARIOUS	BRIDGE ENGINEERING FOR BRIDGE BUNDLING	PRELIMINARY ENGINEERING	\$578,000	DISTRICT-WIDE	2 2	2025-2029
	BRIDGE BUNDLING PROJECT					
		MISCELLANEOUS IMPROVEMENTS				
VARIOUS	BRIDGE INSPECTION	PRELIMINARY ENGINEERING	\$200,000	DISTRICT-WIDE	1 2	2025-2029
		MISCELLANEOUS IMPROVEMENTS				
VARIOUS	VARIOUS CONSTRUCTION ENGINEERING	CONSTRUCTION ENGINEERING	\$2,900,000	DISTRICT-WIDE	2	2024
		MISCELLANEOUS IMPROVEMENTS				
VARIOUS	VARIOUS CONSTRUCTION ENGINEERING	CONSTRUCTION ENGINEERING	\$2,000,000	DISTRICT-WIDE	1 2	2025-2029
		MISCELLANEOUS IMPROVEMENTS				

Route / Street	Location	Improvements	Est. Cost	County	MYF	<b>Years</b>
		TAMP Category			Past	Current
VARIOUS	VARIOUS GEOTECHNICAL ENGINEERING	PRELIMINARY ENGINEERING	\$400,000	DISTRICT-WIDE	2	2024
		MISCELLANEOUS IMPROVEMENTS				
VARIOUS	VARIOUS CONSTRUCTION ENGINEERING FOR BRIDGE BUNDLING	CONSTRUCTION ENGINEERING	\$1,500,000	DISTRICT-WIDE	2 2	2025-2029
	BRIDGE BUNDLING PROJECT					
		MISCELLANEOUS IMPROVEMENTS				
VARIOUS	WETLAND MITIGATION AT LOUISVILLE CORPS DISTRICT	LAND ACQUISITION	\$300,000	DISTRICT-WIDE	1	2024
		MISCELLANEOUS IMPROVEMENTS				
VARIOUS	VARIOUS TREE REPLACEMENT	MISCELLANEOUS	\$20,000	DISTRICT-WIDE	2	2024
		MISCELLANEOUS IMPROVEMENTS				
VARIOUS	VARIOUS TREE REPLACEMENT	MISCELLANEOUS	\$20,000	DISTRICT-WIDE	2 :	2025-2029
		MISCELLANEOUS IMPROVEMENTS				

Location	Improvements	Est. Cost	County	MYP Years
	TAMP Category			Past Current
W I-57 RAMPS TO ILL 37 IN DIX Miles = 0.90	DESIGNED OVERLAY	\$600,000	JEFFERSON	4 2025-2029
n	REHABILITATION - PAVEMENTS			
ruck Pct NHS 10.4 N				
HERRIN RD TO MERIDIAN RD AT WALKERS BLUFF Miles = 1.73	NEW CONSTRUCTION	\$16,000,000	WILLIAMSON	1 2025-2029
	INITIAL CONSTRUCTION - PAVEMENTS			
HERRIN RD TO MERIDIAN RD AT WALKERS BLUFF	ARCHAEOLOGICAL SURVEY	\$1,000,000	WILLIAMSON	1 2025-2029
	INITIAL CONSTRUCTION - PAVEMENTS			
	W I-57 RAMPS TO ILL 37 IN DIX Miles = 0.90  Truck Pct NHS 10.4 N  HERRIN RD TO MERIDIAN RD AT WALKERS BLUFF Miles = 1.73	TAMP Category  W I-57 RAMPS TO ILL 37 IN DIX Miles = 0.90  REHABILITATION - PAVEMENTS  REHABILITATION - PAVEMENTS  NEW CONSTRUCTION  INITIAL CONSTRUCTION - PAVEMENTS  HERRIN RD TO MERIDIAN RD AT WALKERS BLUFF Miles = 1.73  INITIAL CONSTRUCTION - PAVEMENTS  HERRIN RD TO MERIDIAN RD AT WALKERS BLUFF ARCHAEOLOGICAL SURVEY	TAMP Category  W I-57 RAMPS TO ILL 37 IN DIX Miles = 0.90  REHABILITATION - PAVEMENTS  REHABILITATION - PAVEMENTS  REHABILITATION - PAVEMENTS  NEW CONSTRUCTION \$16,000,000  INITIAL CONSTRUCTION - PAVEMENTS  RERIN RD TO MERIDIAN RD AT WALKERS BLUFF ARCHAEOLOGICAL SURVEY \$1,000,000	TAMP Category  W I-57 RAMPS TO ILL 37 IN DIX Miles = 0.90  REHABILITATION - PAVEMENTS  REHABILITATION - PAVEMENTS  HERRIN RD TO MERIDIAN RD AT WALKERS BLUFF Miles = 1.73  NEW CONSTRUCTION  \$16,000,000  WILLIAMSON  INITIAL CONSTRUCTION - PAVEMENTS

**DISTRICT 9** 

FY 2024-2027

**PROPOSED LOCAL PROJECTS** 

Route / Street	Location	Improvements	Est. Cost	County	MYP Year	rs
		TAMP Category			Past Curre	ent
900 E RD	AT DRAINAGE DITCH 2.5 MI E OF BURNT PRAIRIE	BRIDGE REPLACEMENT	\$200,000	WHITE	8 2025-20	029
		RECONSTRUCTION - BRIDGES				
900 E RD	AT DRAINAGE DITCH 2.5 MI E OF BURNT PRAIRIE	CONSTRUCTION ENGINEERING	\$8,000	WHITE	8 2025-20	029
		RECONSTRUCTION - BRIDGES				
CH 1 CENTERVILLE RD	AT SKILLET FORK 4 MI N OF CARMI	BRIDGE REPLACEMENT	\$6,290,000	WHITE	1 2025-20	029
	ILLINOIS SPECIAL BRIDGE PROGRAM LOCAL PROJECT; CO	ONTINGENT UPON LOCAL AGENCY PROVIDING M	IATCHING FUNDS.			
		RECONSTRUCTION - BRIDGES				
CH 1 CENTERVILLE RD	AT SKILLET FORK 4 MI N OF CARMI	CONSTRUCTION ENGINEERING	\$100,000	WHITE	1 2025-20	029
	ILLINOIS SPECIAL BRIDGE PROGRAM LOCAL PROJECT; CO	ONTINGENT UPON LOCAL AGENCY PROVIDING M	IATCHING FUNDS.			
		RECONSTRUCTION - BRIDGES				
CH 1 NEW COLUMBIA RD	BENTON RD TO 2.3 MI S Miles = 2.30	STANDARD OVERLAY	\$600,000	MASSAC	3 2025-20	029
		REHABILITATION - PAVEMENTS				

Route / Street	Location	Improvements	Est. Cost	County	MYI	P Years
	•	TAMP Category		•	Past	Current
CH 3 LAKE RD	ILL 127 TO W CROSS ST Miles = 5.57	STANDARD OVERLAY	\$1,600,000	UNION	1	2025-2029
		REHABILITATION - PAVEMENTS				
CH 3 BELKNAP RD	E MAIN ST TO US 45 Miles = 3.92	STANDARD OVERLAY	\$2,000,000	JOHNSON	1	2024
		REHABILITATION - PAVEMENTS				
CH 3 BASSETT RD	PETERS CREEK RD TO ILL 146 Miles = 3.85	STANDARD OVERLAY	\$1,000,000	HARDIN	1	2024
		REHABILITATION - PAVEMENTS				
CH 3 BASSETT RD	PETERS CREEK RD TO ILL 146	CONSTRUCTION ENGINEERING	\$32,000	HARDIN	1	2024
		REHABILITATION - PAVEMENTS				
CH 4 GRAPEVINE TRAIL	AT CLEAR CREEK DITCH 2.5 MI E OF MCCLURE	LAND ACQUISITION	\$52,000	ALEXANDER	2	2025-2029
	ILLINOIS SPECIAL BRIDGE PROGRAM LOCAL PROJECT; C	CONTINGENT UPON LOCAL AGENCY PROVIDING MA	ATCHING FUNDS.			
		RECONSTRUCTION - BRIDGES				

Route / Street	Location	Improvements	Est. Cost	County	MYP Years
		TAMP Category			Past Current
CH 4 GRAPEVINE TRAIL	AT CLEAR CREEK DITCH 2.5 MI E OF MCCLURE	BRIDGE REPLACEMENT	\$6,728,000	ALEXANDER	3 2025-2029
	ILLINOIS SPECIAL BRIDGE PROGRAM LOCAL PROJECT; C	ONTINGENT UPON LOCAL AGENCY PROVIDING M	IATCHING FUNDS.		
		RECONSTRUCTION - BRIDGES			
CH 4 GRAPEVINE TRAIL	AT CLEAR CREEK DITCH 2.5 MI E OF MCCLURE	CONSTRUCTION ENGINEERING	\$673,000	ALEXANDER	3 2025-2029
	ILLINOIS SPECIAL BRIDGE PROGRAM LOCAL PROJECT; C	ONTINGENT UPON LOCAL AGENCY PROVIDING M	IATCHING FUNDS.		
		RECONSTRUCTION - BRIDGES			
CH 6 UNIONVILLE RD	PELL RD TO MOUNT STERLING RD Miles = 4.20	STANDARD OVERLAY	\$1,100,000	MASSAC	1 2025-2029
		REHABILITATION - PAVEMENTS			
CH 6 UNIONVILLE RD	PELL RD TO MOUNT STERLING RD	CONSTRUCTION ENGINEERING	\$8,000	MASSAC	1 2025-2029
		REHABILITATION - PAVEMENTS			
CH 7 E PARK ST RD	OLD DUQUOIN RD TO FRANKLIN CO LINE Miles = 3.72	STANDARD OVERLAY	\$880,000	PERRY	1 2025-2029
		REHABILITATION - PAVEMENTS			

Route / Street	Location	Improvements	Est. Cost	County	MYP Years
		TAMP Category			Past Current
CH 7 SHAWNEE COLLEGE RD	AT UNNAMED CREEK 2 MI SE OF ULLIN	CULVERT REPLACEMENT	\$740,000	PULASKI	5 2025-2029
		RECONSTRUCTION - BRIDGES			
CH 7 SHAWNEE COLLEGE RD	AT UNNAMED CREEK 2 MI SE OF ULLIN	CONSTRUCTION ENGINEERING	\$28,000	PULASKI	5 2025-2029
		RECONSTRUCTION - BRIDGES			
CH 7 CH 25 EPWORTH RD	CARMI ECL TO 1300 N RD Miles = 3.11	STANDARD OVERLAY	\$1,500,000	WHITE	6 <b>2024</b>
		REHABILITATION - PAVEMENTS			
CH 7 CH 25 EPWORTH RD	CARMI ECL TO 1300 N RD	CONSTRUCTION ENGINEERING	\$12,000	WHITE	6 <b>2024</b>
		REHABILITATION - PAVEMENTS			
CH 8 WING HILL RD	0.4 MI E OF COBDEN TO US 51 Miles = 1.31	STANDARD OVERLAY	\$813,000	UNION	2 2024
		REHABILITATION - PAVEMENTS			
CH 8 WING HILL RD	0.4 MI E OF COBDEN TO US 51	CONSTRUCTION ENGINEERING	\$10,000	UNION	1 2024
		REHABILITATION - PAVEMENTS			

Route / Street	Location	Improvements	Est. Cost	County	MYP Y	ears
		TAMP Category			Past Cı	urrent
CH 8 OZARK RD	US 45 TO POPE CO LINE Miles = 3.98	DESIGNED OVERLAY	\$1,500,000	JOHNSON	2 202	25-2029
		REHABILITATION - PAVEMENTS				
CH 8 CRESTWOOD RD	AT BARNES CREEK 7.2 MI N OF BROOKPORT	BRIDGE REPLACEMENT	\$300,000	MASSAC	2 202	25-2029
		RECONSTRUCTION - BRIDGES				
CH 8 RIDGEWAY RD	ILL 142 TO GALLATIN CO LINE Miles = 1.42	STANDARD OVERLAY	\$400,000	SALINE	1 202	25-2029
		REHABILITATION - PAVEMENTS				
CH 8 RIDGEWAY RD	ILL 142 TO GALLATIN CO LINE	CONSTRUCTION ENGINEERING	\$30,000	SALINE	1 202	25-2029
		REHABILITATION - PAVEMENTS				
CH 9 WOODLAWN RD	0.4 MI N OF I-64 TO 0.2 MI S OF I-64 N OF WOODLAWN Miles = 0.58	DESIGNED OVERLAY	\$1,500,000	JEFFERSON	2 202	25-2029
		REHABILITATION - PAVEMENTS				
CH 11 TODDS MILL RD	ILL 127 TO WHITE WALNUT RD Miles = 4.09	STANDARD OVERLAY	\$820,000	PERRY	1 202	25-2029
		REHABILITATION - PAVEMENTS				

Route / Street	Location	Improvements	Est. Cost	County	MYP Years
		TAMP Category			Past Current
CH 19 HARCO RD	ILL 34 TO ILL 13 Miles = 8.04	STANDARD OVERLAY	\$1,679,000	SALINE	1 2025-2029
		REHABILITATION - PAVEMENTS			
CH 21 NEW CHURCH RD	ILL 13 TO ILL 154 Miles = 4.35	STANDARD OVERLAY	\$850,000	PERRY	1 2025-2029
		REHABILITATION - PAVEMENTS			
CH 22 GRAND TOWER RD	MARKET ST TO ILL 3 Miles = 1.59	STANDARD OVERLAY	\$485,000	JACKSON	1 2025-2029
		REHABILITATION - PAVEMENTS			
CH 26 SPILLWAY RD	ILL 13 TO HAYTON SCHOOL RD Miles = 5.45	STANDARD OVERLAY	\$1,500,000	WILLIAMSON	3 2025-2029
		REHABILITATION - PAVEMENTS			
CH 26 PANKEY RD	US 45 TO WALNUT GROVE RD Miles = 4.82	STANDARD OVERLAY	\$650,000	SALINE	1 2025-2029
		REHABILITATION - PAVEMENTS			
CH 26 PANKEY RD	US 45 TO WALNUT GROVE RD	CONSTRUCTION ENGINEERING	\$60,000	SALINE	1 2025-2029
		REHABILITATION - PAVEMENTS			

Route / Street	Location	Improvements	Est. Cost	County	MY	P Years
	•	TAMP Category			Pas	t Current
CH 36 MINE 21 RD	JEFFERSON CO LINE TO ILL 154 Miles = 2.52	STANDARD OVERLAY	\$840,000	FRANKLIN JEFFERSON	1	2024
		REHABILITATION - PAVEMENTS				
DALE RD	ANDERSON SCHOOL RD TO ILL 142 Miles = 4.66	STANDARD OVERLAY	\$1,020,000	HAMILTON	2	2025-2029
		REHABILITATION - PAVEMENTS				
DALE RD	ANDERSON SCHOOL RD TO ILL 142	CONSTRUCTION ENGINEERING	\$14,000	HAMILTON	2	2025-2029
		REHABILITATION - PAVEMENTS				
E COLLEGE ST	AT PILES FORK CREEK 0.1 MI E OF S WALL ST	CULVERT REPLACEMENT	\$644,000	JACKSON	4	2024
		RECONSTRUCTION - BRIDGES				
E COLLEGE ST	AT PILES FORK CREEK 0.1 MI E OF S WALL ST	CONSTRUCTION ENGINEERING	\$56,000	JACKSON	4	2024
		RECONSTRUCTION - BRIDGES				
E OAK ST	N WALL ST TO RENDLEMAN RD IN CARBONDALE Miles = 0.48	NEW CONSTRUCTION	\$4,242,000	JACKSON	1	2025-2029
		INITIAL CONSTRUCTION - PAVEMENTS				

Route / Street	Location	Improvements	Est. Cost	County	MYF	<b>Years</b>
	•	TAMP Category		•	Past	Current
ELDORADO BLKTP	SALINE CO LINE TO ILL 1 Miles = 5.03	STANDARD OVERLAY	\$1,400,000	GALLATIN	2	2024
		REHABILITATION - PAVEMENTS				
ELDORADO BLKTP	SALINE CO LINE TO ILL 1	CONSTRUCTION ENGINEERING	\$60,000	GALLATIN	2	2024
		REHABILITATION - PAVEMENTS				
GALATIA RD	CEDAR POINT RD TO ILL 34 Miles = 1.55	STANDARD OVERLAY	\$550,000	SALINE	4	2024
		REHABILITATION - PAVEMENTS				
GALATIA RD	CEDAR POINT RD TO ILL 34	CONSTRUCTION ENGINEERING	\$60,000	SALINE	4	2024
		REHABILITATION - PAVEMENTS				
GREENS MARKET RD	ILL 127 TO KATHLEEN RD Miles = 3.51	STANDARD OVERLAY	\$750,000	PERRY	1	2025-2029
		REHABILITATION - PAVEMENTS				
GREENS MARKET RD	AT SIXMILE CREEK 1 MI W OF US 51	BRIDGE REPLACEMENT	\$1,294,000	PERRY	4	2025-2029
	ILLINOIS SPECIAL BRIDGE PROGRAM LOCAL PRO	JECT; CONTINGENT UPON LOCAL AGENCY PROVIDING MA	ATCHING FUNDS.			
		RECONSTRUCTION - BRIDGES				

Route / Street	Location	Improvements	Est. Cost	County	MYP Years
		TAMP Category			Past Current
GREENS MARKET RD	AT SIXMILE CREEK 1 MI W OF US 51	CONSTRUCTION ENGINEERING	\$45,000	PERRY	4 2025-2029
	ILLINOIS SPECIAL BRIDGE PROGRAM LOCAL PROJECT; CO	ONTINGENT UPON LOCAL AGENCY PROVIDING I	MATCHING FUNDS.		
		RECONSTRUCTION - BRIDGES			
LOVERS LN MCHANEY ST	LOVERS LN: ILL 13 TO MCHANEY ST; MCHANEY ST: LOVERS LN TO FEAZEL ST Miles = 1.36	STANDARD OVERLAY	\$300,000	SALINE	3 2025-2029
		REHABILITATION - PAVEMENTS			
			_		_
LOVERS LN MCHANEY ST	LOVERS LN: ILL 13 TO MCHANEY ST; MCHANEY ST: LOVERS LN TO FEAZEL ST	CONSTRUCTION ENGINEERING	\$30,000	SALINE	3 2025-2029
		REHABILITATION - PAVEMENTS			
N HORRELL AVE ST. LOUIS ST	N HORRELL AVE: N OF 9TH ST TO FRANKFORT DR; ST. LOUIS ST: N HORRELL AVE TO ILL 149 Miles = 0.81	DESIGNED OVERLAY WIDENING EXISTING PAVEMENT	\$1,500,000	FRANKLIN	6 2025-2029
		REHABILITATION - PAVEMENTS	7		
NUNERT RD	W JACOB RD TO LAKE ST Miles = 3.76	DESIGNED OVERLAY	\$400,000	JACKSON	2 2025-2029
		REHABILITATION - PAVEMENTS			
OLD FAIRFIELD RD	ILL 15 TO CAMPGROUND LN Miles = 3.37	STANDARD OVERLAY	\$1,400,000	JEFFERSON	3 2025-2029
		REHABILITATION - PAVEMENTS			

Route / Street	Location	Improvements	Est. Cost	County	MYF	P Years
		TAMP Category		•	Past	Current
OLD FAIRFIELD RD	ILL 15 TO CAMPGROUND LN	CONSTRUCTION ENGINEERING	\$4,000	JEFFERSON	2	2025-2029
		REHABILITATION - PAVEMENTS	]			
OLD ROUTE 146 LOOP	AT DUTCHMAN CREEK 1.5 MI E OF ILL 37	BRIDGE REPLACEMENT	\$1,167,000	JOHNSON	2	2025-2029
	ILLINOIS SPECIAL BRIDGE PROGRAM LOCAL PROJECT; C	ONTINGENT UPON LOCAL AGENCY PROVIDING M	NATCHING FUNDS.			
		RECONSTRUCTION - BRIDGES				
OLD ROUTE 146 LOOP	AT DUTCHMAN CREEK 1.5 MI E OF ILL 37	CONSTRUCTION ENGINEERING	\$60,000	JOHNSON	2	2025-2029
	ILLINOIS SPECIAL BRIDGE PROGRAM LOCAL PROJECT; C	ONTINGENT UPON LOCAL AGENCY PROVIDING N	NATCHING FUNDS.			
		RECONSTRUCTION - BRIDGES	]			
PENTECOST RD OLD BAINBRIDGE TRAIL W MAIN ST / OLD ROUTE 13	PENTECOST RD: S OF W DEYOUNG ST TO OLD ROUTE 13; OLD BAINBRIDGE TRAIL: S OF W DEYOUNG ST TO OLD ROUTE 13; W MAIN ST / OLD ROUTE 13: N PLAINS AVE TO BOSWELL RD Miles = 5.64	STANDARD OVERLAY	\$945,000	WILLIAMSON	4	2024
0		REHABILITATION - PAVEMENTS	]			
PENTECOST RD OLD BAINBRIDGE TRAIL W MAIN ST / OLD ROUTE 13	PENTECOST RD: S OF W DEYOUNG ST TO OLD ROUTE 13; OLD BAINBRIDGE TRAIL: S OF W DEYOUNG ST TO OLD ROUTE 13; W MAIN ST / OLD ROUTE 13: N PLAINS AVE TO BOSWELL RD	CONSTRUCTION ENGINEERING	\$32,000	WILLIAMSON	4	2024
OLD NOUTE 13		REHABILITATION - PAVEMENTS				

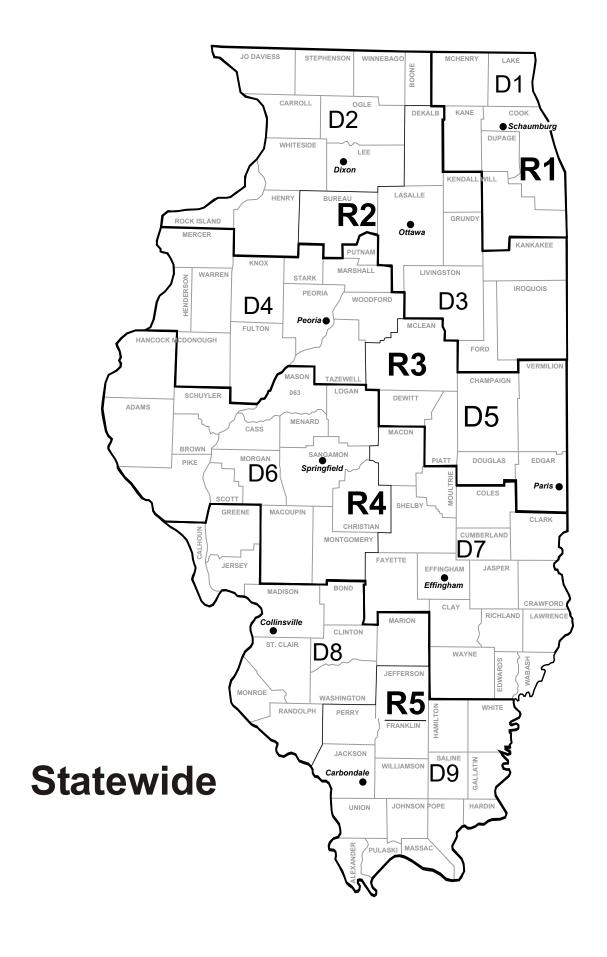
Route / Street	Location	Improvements	Est. Cost	County	MYP Ye	ears
		TAMP Category			Past Cu	rrent
POWER PLANT RD	LAKE OF EGYPT RD TO COUNTRY CLUB RD Miles = 0.89	STANDARD OVERLAY	\$591,000	WILLIAMSON	1 20	024
		REHABILITATION - PAVEMENTS				
REED CEMETERY RD DECATUR RD	STOTLAR RD TO CRENSHAW RD Miles = 1.45	STANDARD OVERLAY	\$750,000	WILLIAMSON	1 2025	5-2029
		REHABILITATION - PAVEMENTS				
RICHVIEW RD	FAIRDRIVE LN TO SHILOH DR Miles = 6.18	STANDARD OVERLAY	\$2,029,000	JEFFERSON	2 20	024
		REHABILITATION - PAVEMENTS				
ROYALTON RD	US 51 TO FRANKLIN CO LINE Miles = 5.02	DESIGNED OVERLAY	\$1,345,000	JACKSON	3 20	024
		REHABILITATION - PAVEMENTS				
S ACCESS RD	GRAND AVE TO 0.5 MI S IN HERRIN Miles = 0.51	NEW CONSTRUCTION	\$2,130,000	WILLIAMSON	8 2025	5-2029
	SAFETEA-LU HIGH PRIORITY PROJECT. STATE AND/OR LOTTHIS EARMARK WILL BE FUNDED SEPARATELY.	OCAL MATCH REQUIRED.				
		INITIAL CONSTRUCTION - PAVEMENTS				

Route / Street	Location	Improvements	Est. Cost	County	MY	P Years
		TAMP Category			Pas	t Current
S ACCESS RD	GRAND AVE TO 0.5 MI S IN HERRIN	CONSTRUCTION ENGINEERING	\$89,000	WILLIAMSON	5	2025-2029
		INITIAL CONSTRUCTION - PAVEMENTS				
TICK RIDGE RD	ILL 37 TO MASSAC CO LINE Miles = 6.32	STANDARD OVERLAY	\$1,150,000	PULASKI	5	2024
		REHABILITATION - PAVEMENTS				
TICK RIDGE RD	AT POST CREEK CUT-OFF 4 MI E OF GRAND CHAIN	BRIDGE REPLACEMENT	\$3,131,000	PULASKI	6	2024
	ILLINOIS SPECIAL BRIDGE PROGRAM LOCAL PROJECT; C	ONTINGENT UPON LOCAL AGENCY PROVIDING M	ATCHING FUNDS.			
		RECONSTRUCTION - BRIDGES				
TICK RIDGE RD	AT POST CREEK CUT-OFF 4 MI E OF GRAND CHAIN	CONSTRUCTION ENGINEERING	\$283,000	PULASKI	6	2024
	ILLINOIS SPECIAL BRIDGE PROGRAM LOCAL PROJECT; C	ONTINGENT UPON LOCAL AGENCY PROVIDING M	ATCHING FUNDS.			
		RECONSTRUCTION - BRIDGES				
TOLLE RD	E BREEZEWAY RD TO N MILLER LAKE LN Miles = 5.60	STANDARD OVERLAY	\$1,600,000	JEFFERSON	4	2025-2029
		REHABILITATION - PAVEMENTS				

Route / Street	Location	Improvements	Est. Cost	County	MYP Years
		TAMP Category			Past Current
TOWN CREEK RD	ILL 3 TO 0.1 MI SW OF GRIMSBY RD Miles = 1.50	STANDARD OVERLAY	\$550,000	JACKSON	7 2025-2029
		REHABILITATION - PAVEMENTS			
TR 17 UNION SPRINGS RD	AT MILL CREEK 2 MI E OF ALTO PASS	BRIDGE REPLACEMENT	\$300,000	UNION	2 2025-2029
		RECONSTRUCTION - BRIDGES			
TR 17 UNION SPRINGS RD	AT MILL CREEK 2 MI E OF ALTO PASS	CONSTRUCTION ENGINEERING	\$8,000	UNION	2 2025-2029
		RECONSTRUCTION - BRIDGES			
TR 99 SCHLENKER RD	AT BRADSHAW CREEK 2 MI W OF LICK CREEK RD	BRIDGE REPLACEMENT	\$300,000	UNION	2 2025-2029
		RECONSTRUCTION - BRIDGES			
TR 99 SCHLENKER RD	AT BRADSHAW CREEK 2 MI W OF LICK CREEK RD	CONSTRUCTION ENGINEERING	\$8,000	UNION	2 2025-2029
		RECONSTRUCTION - BRIDGES			
TR 119 UNION GROVE RD	AT STREAM 0.1 MI SW OF ELDORADO	BRIDGE REPLACEMENT	\$220,000	SALINE	3 2025-2029
		RECONSTRUCTION - BRIDGES			

Route / Street	Location	Improvements	Est. Cost	County	MYP Years
		TAMP Category			Past Current
TR 119 UNION GROVE RD	AT STREAM 0.1 MI SW OF ELDORADO	CONSTRUCTION ENGINEERING	\$16,000	SALINE	3 2025-2029
		RECONSTRUCTION - BRIDGES			
TR 276 NEW HOPE RD	AT TRIB LICK CREEK 0.3 MI E OF CH 20	BRIDGE REPLACEMENT	\$300,000	UNION	3 2025-2029
		RECONSTRUCTION - BRIDGES			
TR 276 NEW HOPE RD	AT TRIB LICK CREEK 0.3 MI E OF CH 20	CONSTRUCTION ENGINEERING	\$8,000	UNION	2 2025-2029
		RECONSTRUCTION - BRIDGES			
TRUAX TRAER RD	ILL 127 TO BATTEAU RD Miles = 2.64	DESIGNED OVERLAY	\$750,000	JACKSON	2 2025-2029
		REHABILITATION - PAVEMENTS			
VARIOUS	VARIOUS LOCATIONS IN HAMILTON CO Miles = 35.50	CHIP SEAL-A1	\$540,000	HAMILTON	2 2024
		PRESERVATION - PAVEMENTS			
VARIOUS	VARIOUS LOCATIONS IN HAMILTON CO	CONSTRUCTION ENGINEERING	\$14,000	HAMILTON	2 2024
		PRESERVATION - PAVEMENTS			

Route / Street	Location	Improvements	Est. Cost	County	MYP Years
		TAMP Category			Past Current
W PLEASANT HILL RD	UNION HILL RD TO MCLAFFERTY RD	LAND ACQUISITION	\$24,000	JACKSON	2 <b>2024</b>
		RECONSTRUCTION - PAVEMENTS			
W PLEASANT HILL RD	UNION HILL RD TO MCLAFFERTY RD Miles = 0.50	RECONSTRUCTION	\$1,010,000	JACKSON	2 2025-2029
		RECONSTRUCTION - PAVEMENTS			



# TRANSPORTATION PROGRAM SUMMARY ILLINOIS DEPARTMENT OF TRANSPORTATION STATEWIDE LINE ITEMS FOR HIGHWAY PROJECTS

The FY 2024-2029 Proposed Highway Improvement Program includes \$2.6 billion for Statewide Line Item projects. These budget line items are used to reserve funds for types of work for which the need is anticipated but exact locations or other details are not known in program development. In some cases, actual projects are identified for these line items during the course of the current fiscal year. In other cases, the funds are reserved in the later years of the program for projects to be identified in subsequent programs. A complete list is included, but as examples, the statewide projects provide funding for:

- Work zone and highway safety
- Traffic control improvements
- Bridge maintenance activities
- Roadway-related improvements that are performed by non-state forces
- Emergency road and bridge repairs
- Federally mandated training programs and support services
- Economic Development Program
- Environmental studies
- Engineering for miscellaneous work statewide
- · Railroad crossing safety projects
- Local Truck Access Route Program (TARP)
- Illinois Transportation Enhancement Program
- Safe Routes to School Program

Route / Street	Location	Improvements	Est. Cost	County	MYF	P Years
		TAMP Category			Past	Current
VARIOUS	STIC (STATE TRANSPORTATION INNOVATION COUNCIL) INCENTIVE PROGRAM	PRELIMINARY ENGINEERING	\$125,000	VARIOUS	3	2024
		MISCELLANEOUS IMPROVEMENTS				
VARIOUS	STIC (STATE TRANSPORTATION INNOVATION COUNCIL) INCENTIVE PROGRAM	PRELIMINARY ENGINEERING	\$250,000	VARIOUS	2	2025-2029
		MISCELLANEOUS IMPROVEMENTS				
VARIOUS	COVID RELIEF - ROADSIDE HARDWARE REPAIRS	GUARDRAIL MEDIAN CABLE	\$100,000	STATE-WIDE	2	2024
		SAFETY				
VARIOUS	RAILROAD INTERCONNECT UPGRADES	RR INTERCONNECT	\$500,000		3	2024
		MISCELLANEOUS IMPROVEMENTS				
VARIOUS	RAILROAD INTERCONNECT UPGRADES	RR INTERCONNECT	\$1,000,000		2	2025-2029
		MISCELLANEOUS IMPROVEMENTS				
VARIOUS	CENTRAL MATERIALS TESTING & ENGINEERING SERVICES	CE QA/MATERIALS TESTING	\$500,000	VARIOUS	3	2024
		MISCELLANEOUS IMPROVEMENTS				

Route / Street	Location	Improvements	Est. Cost	County	MYP Ye	ars
		TAMP Category			Past Cu	rrent
VARIOUS	CENTRAL MATERIALS TESTING & ENGINEERING SERVICES	CE QA/MATERIALS TESTING	\$1,000,000	VARIOUS	2 2025	5-2029
		MISCELLANEOUS IMPROVEMENTS				
VARIOUS	OUTDOOR ADVERTISING ILLEGAL SIGN REMOVAL	MISCELLANEOUS	\$250,000	STATE-WIDE	3 20	024
		MISCELLANEOUS IMPROVEMENTS				
VARIOUS	OUTDOOR ADVERTISING ILLEGAL SIGN REMOVAL	MISCELLANEOUS	\$500,000	STATE-WIDE	2 2025	5-2029
		MISCELLANEOUS IMPROVEMENTS				
VARIOUS	BRIDGE PAINTING	BRIDGE PAINTING	\$22,000,000	STATE-WIDE	3 20	024
		PRESERVATION - BRIDGES				
VARIOUS	BRIDGE PAINTING	BRIDGE PAINTING	\$46,000,000	STATE-WIDE	2 2025	i-2029
		PRESERVATION - BRIDGES				
VARIOUS	MAJOR BRIDGE PREVENTIVE MAINTENANCE PROGRAM	BRIDGE REPAIR	\$12,000,000	STATE-WIDE	3 20	024
		PRESERVATION - BRIDGES				

Route / Street	Location	Improvements	Est. Cost	County	M`	YP Years
		TAMP Category			Pa	st Current
VARIOUS	MAJOR BRIDGE PREVENTIVE MAINTENANCE PROGRAM	BRIDGE REPAIR	\$24,000,000	STATE-WIDE	2	2025-2029
		PRESERVATION - BRIDGES				
VARIOUS	NATIONAL HIGHWAY FREIGHT PROGRAM	MISCELLANEOUS	\$54,609,000	STATE-WIDE	1	2024
		MISCELLANEOUS IMPROVEMENTS				
VARIOUS	NATIONAL HIGHWAY FREIGHT PROGRAM	MISCELLANEOUS	\$221,297,000	STATE-WIDE	1	2025-2029
		MISCELLANEOUS IMPROVEMENTS				
VARIOUS	CARBON REDUCTION	MISCELLANEOUS	\$285,833,000	STATE-WIDE	2	2025-2029
		ENVIRONMENTAL				
VARIOUS	PROTECT	MISCELLANEOUS	\$325,004,000	STATE-WIDE	1	2025-2029
		MISCELLANEOUS IMPROVEMENTS				
VARIOUS	LAND ACQUISITION VARIOUS CONSULTING TASKS	P.E. PROJECT MANAGERS	\$350,000	STATE-WIDE	3	2024
		MISCELLANEOUS IMPROVEMENTS				

Route / Street	Location	Improvements	Est. Cost	County	MYP Years
		TAMP Category			Past Current
VARIOUS	LAND ACQUISITION VARIOUS CONSULTING TASKS	P.E. PROJECT MANAGERS	\$700,000	STATE-WIDE	2 2025-2029
		MISCELLANEOUS IMPROVEMENTS			
VARIOUS	WEIGH STATIONS	WEIGH STATION REPAIRS	\$4,000,000	STATE-WIDE	3 2024
		MISCELLANEOUS IMPROVEMENTS			
VARIOUS	WEIGH STATIONS	WEIGH STATION REPAIRS	\$10,000,000	STATE-WIDE	2 2025-2029
		MISCELLANEOUS IMPROVEMENTS			
VARIOUS	REST AREA IMPROVEMENTS & RENOVATIONS	REST AREA IMPROVEMENT	\$19,000,000	STATE-WIDE	3 <b>2024</b>
		MISCELLANEOUS IMPROVEMENTS			
VARIOUS	REST AREA IMPROVEMENTS & RENOVATIONS	REST AREA IMPROVEMENT	\$38,000,000	STATE-WIDE	2 2025-2029
		MISCELLANEOUS IMPROVEMENTS			
VARIOUS	HIGHWAY SAFETY IMPROVEMENT PROGRAM PROJECTS	SAFETY IMPROVEMENTS	\$20,000,000	STATE-WIDE	3 2024
		SAFETY			

Route / Street	Location	Improvements	Est. Cost	County	MYP	Years
		TAMP Category			Past (	Current
VARIOUS	HIGHWAY SAFETY IMPROVEMENT PROGRAM PROJECTS	SAFETY IMPROVEMENTS	\$40,000,000	STATE-WIDE	2 20	)25-2029
		SAFETY				
VARIOUS	HIGHWAY SAFETY ENGINEERING	P.E. (PHASE I)	\$2,000,000	STATE-WIDE	3	2024
		MISCELLANEOUS IMPROVEMENTS				
VARIOUS	HIGHWAY SAFETY ENGINEERING	P.E. (PHASE I)	\$4,000,000	STATE-WIDE	2 20	)25-2029
		MISCELLANEOUS IMPROVEMENTS				
VARIOUS	HIGHWAY-RAILROAD CROSSINGS (STATE)	RR CROSSING IMPROVEMENT	\$10,000,000	STATE-WIDE	3	2024
		SAFETY				
VARIOUS	HIGHWAY-RAILROAD CROSSINGS (STATE)	RR CROSSING IMPROVEMENT	\$20,000,000	STATE-WIDE	1 20	)25-2029
		SAFETY				
VARIOUS	HIGHWAY-RAILROAD CROSSING SURFACE IMPROVEMENTS (STATE)	RR CROSSING IMPROVEMENT	\$2,000,000	STATE-WIDE	3	2024
		MISCELLANEOUS IMPROVEMENTS				

Route / Street	Location	Improvements	Est. Cost	County	MYP Year
		TAMP Category			Past Curr
VARIOUS	HIGHWAY-RAILROAD CROSSING SURFACE IMPROVEMENTS (STATE)	RR CROSSING IMPROVEMENT	\$4,000,000	STATE-WIDE	2 2025-2
		MISCELLANEOUS IMPROVEMENTS			
VARIOUS	UNDERWATER DIVING	P.E. (PHASE I)	\$500,000	STATE-WIDE	3 <b>202</b> 4
		MISCELLANEOUS IMPROVEMENTS			
VARIOUS	UNDERWATER DIVING	P.E. (PHASE I)	\$500,000	STATE-WIDE	1 2025-2
		MISCELLANEOUS IMPROVEMENTS			
VARIOUS	ILLINOIS BROADBAND CONNECTIONS PROGRAM	MISCELLANEOUS	\$1,000,000	STATE-WIDE	3 <b>202</b> 4
		MISCELLANEOUS IMPROVEMENTS			
VARIOUS	ILLINOIS BROADBAND CONNECTIONS PROGRAM	MISCELLANEOUS	\$2,000,000	STATE-WIDE	2 2025-2
		MISCELLANEOUS IMPROVEMENTS			
VARIOUS	FREEWAY SIGN & SIGN TRUSS REPAIR AND REPLACEMENT (COMBINED)	SIGN MAINTENANCE	\$13,000,000	STATE-WIDE	3 <b>202</b> 4
		MISCELLANEOUS IMPROVEMENTS			

Route / Street	Location	Improvements	Est. Cost	County	MY	P Years
		TAMP Category			Pas	t Current
VARIOUS	FREEWAY SIGN & SIGN TRUSS REPAIR AND REPLACEMENT (COMBINED)	SIGN MAINTENANCE	\$26,000,000	STATE-WIDE	2	2025-2029
		MISCELLANEOUS IMPROVEMENTS				
VARIOUS	PAVEMENT MARKING	PAVEMENT MARKING	\$18,000,000	STATE-WIDE	3	2024
		SAFETY				
VARIOUS	PAVEMENT MARKING	PAVEMENT MARKING	\$36,000,000	STATE-WIDE	2	2025-2029
		SAFETY				
VARIOUS	RAISED PAVEMENT MARKERS	RAISED PAVEMENT MARKERS	\$5,500,000	STATE-WIDE	3	2024
		SAFETY				
VARIOUS	RAISED PAVEMENT MARKERS	RAISED PAVEMENT MARKERS	\$11,000,000	STATE-WIDE	2	2025-2029
		SAFETY				
VARIOUS	DOWNSTATE SIGNAL COORDINATION & TIMING	PRELIMINARY ENGINEERING	\$500,000	STATE-WIDE	3	2024
		MISCELLANEOUS IMPROVEMENTS				

Route / Street	Location	Improvements	Est. Cost	County	MY	P Years
		TAMP Category			Pas	t Current
VARIOUS	DOWNSTATE SIGNAL COORDINATION & TIMING	PRELIMINARY ENGINEERING	\$1,000,000	STATE-WIDE	2	2025-2029
		MISCELLANEOUS IMPROVEMENTS				
VARIOUS	GUARDRAIL DELINEATION MAINTENANCE	GUARDRAIL	\$175,000	STATE-WIDE	3	2024
		SAFETY				
VARIOUS	GUARDRAIL DELINEATION MAINTENANCE	GUARDRAIL	\$350,000	STATE-WIDE	2	2025-2029
		SAFETY				
VARIOUS	MISCELLANEOUS TRAFFIC CONTROL	MISC TRAFFIC CONTROL	\$350,000	STATE-WIDE	3	2024
		MISCELLANEOUS IMPROVEMENTS				
VARIOUS	MISCELLANEOUS TRAFFIC CONTROL	MISC TRAFFIC CONTROL	\$700,000	STATE-WIDE	2	2025-2029
		MISCELLANEOUS IMPROVEMENTS				
VARIOUS	WORK ZONE SAFETY (STATE POLICE HIREBACK)	MISC TRAFFIC CONTROL	\$6,500,000	STATE-WIDE	3	2024
		SAFETY				

Route / Street	Location	Improvements	Est. Cost	County	MYP Years
		TAMP Category			Past Current
VARIOUS	WORK ZONE SAFETY (STATE POLICE HIREBACK)	MISC TRAFFIC CONTROL	\$13,000,000	STATE-WIDE	1 2025-2029
		SAFETY			
VARIOUS	SIGN TRUSS INSPECTION	PRELIMINARY ENGINEERING	\$500,000	STATE-WIDE	3 2024
		MISCELLANEOUS IMPROVEMENTS			
VARIOUS	SIGN TRUSS INSPECTION	PRELIMINARY ENGINEERING	\$1,000,000	STATE-WIDE	2 2025-2029
		MISCELLANEOUS IMPROVEMENTS			
VARIOUS	VEGETATION CONTROL/EMERALD ASH BORER CONTROL	MISCELLANEOUS	\$2,500,000	STATE-WIDE	3 2024
		ENVIRONMENTAL			
VARIOUS	VEGETATION CONTROL/EMERALD ASH BORER CONTROL	MISCELLANEOUS	\$5,200,000	STATE-WIDE	2 2025-2029
		ENVIRONMENTAL			
VARIOUS	PHOTO ENFORCEMENT ACTIVITIES	MISC TRAFFIC CONTROL	\$750,000	STATE-WIDE	3 2024
		SAFETY			

Route / Street	Location	Improvements	Est. Cost	County	MYP Years
		TAMP Category			Past Current
VARIOUS	PHOTO ENFORCEMENT ACTIVITIES	MISC TRAFFIC CONTROL	\$1,500,000	STATE-WIDE	2 2025-2029
		SAFETY			
VARIOUS	DYNAMIC MESSAGE / ITS MAINTENANCE	MISCELLANEOUS	\$800,000	STATE-WIDE	3 2024
		MISCELLANEOUS IMPROVEMENTS			
VARIOUS	DYNAMIC MESSAGE / ITS MAINTENANCE	MISCELLANEOUS	\$1,600,000	STATE-WIDE	2 2025-2029
		MISCELLANEOUS IMPROVEMENTS			
VARIOUS	MAINTENANCE OF HIGH TENSION MEDIAN CABLE BARRIER AND OTHER HIGHWAY SAFETY DEVICES	MEDIAN CABLE	\$7,000,000	STATE-WIDE	3 2024
		SAFETY			
VARIOUS	MAINTENANCE OF HIGH TENSION MEDIAN CABLE BARRIER AND OTHER HIGHWAY SAFETY DEVICES	MEDIAN CABLE	\$14,000,000	STATE-WIDE	2 2025-2029
		SAFETY			
VARIOUS	TRAFFIC SIGNAL MAST ARM REPLACEMENT	TRAF SIGNAL MODERNIZATION	\$3,500,000	STATE-WIDE	3 2024
		MISCELLANEOUS IMPROVEMENTS			

Route / Street	Location	Improvements	Est. Cost	County	MYP Years
		TAMP Category			Past Current
VARIOUS	TRAFFIC SIGNAL MAST ARM REPLACEMENT	TRAF SIGNAL MODERNIZATION	\$7,000,000	STATE-WIDE	2 2025-2029
		MISCELLANEOUS IMPROVEMENTS			
VARIOUS	HIGH MAST LIGHT TOWER REPLACEMENT	LIGHTING	\$2,000,000	STATE-WIDE	3 2024
		MISCELLANEOUS IMPROVEMENTS			
VARIOUS	HIGH MAST LIGHT TOWER REPLACEMENT	LIGHTING	\$4,000,000	STATE-WIDE	2 2025-2029
		MISCELLANEOUS IMPROVEMENTS			
VARIOUS	BIOLOGICAL & AGRICULTURAL SURVEYS	BIOLOGICAL SURVEYS AGRICULTURAL SURVEY	\$2,200,000	STATE-WIDE	3 2024
		ENVIRONMENTAL			
VARIOUS	BIOLOGICAL & AGRICULTURAL SURVEYS	BIOLOGICAL SURVEYS AGRICULTURAL SURVEY	\$4,400,000	STATE-WIDE	2 2025-2029
		ENVIRONMENTAL			
VARIOUS	HOMELAND SECURITY & TRANSPORTATION INFRASTRUCTURE PROTECTION	MISCELLANEOUS	\$2,000,000	STATE-WIDE	3 2024
		MISCELLANEOUS IMPROVEMENTS			

Route / Street	Location	Improvements	Est. Cost	County	MYP Years
		TAMP Category			Past Current
VARIOUS	HOMELAND SECURITY & TRANSPORTATION INFRASTRUCTURE PROTECTION	MISCELLANEOUS	\$4,000,000	STATE-WIDE	2 2025-2029
		MISCELLANEOUS IMPROVEMENTS			
VARIOUS	WEIGH IN MOTION DATA COLLECTION	MISCELLANEOUS	\$1,500,000	STATE-WIDE	3 <b>2024</b>
		MISCELLANEOUS IMPROVEMENTS			
VARIOUS	WEIGH IN MOTION DATA COLLECTION	MISCELLANEOUS	\$3,200,000	STATE-WIDE	2 2025-2029
		MISCELLANEOUS IMPROVEMENTS			
VARIOUS	ARCHAEOLOGICAL & HISTORICAL SURVEYS	ARCHAEOLOGICAL SURVEY HISTORICAL SURVEY	\$4,400,000	STATE-WIDE	3 2024
		ENVIRONMENTAL			
VARIOUS	ARCHAEOLOGICAL & HISTORICAL SURVEYS	ARCHAEOLOGICAL SURVEY HISTORICAL SURVEY	\$8,800,000	STATE-WIDE	2 2025-2029
		ENVIRONMENTAL			
VARIOUS	HAZARDOUS MATERIAL STUDIES (PHASE I)	HAZARDOUS MATERIAL PE	\$2,809,000	STATE-WIDE	3 2024
		ENVIRONMENTAL			

Route / Street	Location	Improvements	Est. Cost	County	MYP Years
		TAMP Category			Past Current
VARIOUS	HAZARDOUS MATERIAL STUDIES (PHASE I)	HAZARDOUS MATERIAL PE	\$5,758,000	STATE-WIDE	2 2025-2029
		ENVIRONMENTAL			
VARIOUS	HAZARDOUS MATERIAL SURVEYS (PHASE II)	HAZARDOUS MATERIAL PE	\$6,355,000	STATE-WIDE	3 2024
		ENVIRONMENTAL			
VARIOUS	HAZARDOUS MATERIAL SURVEYS (PHASE II)	HAZARDOUS MATERIAL PE	\$13,028,000	STATE-WIDE	2 2025-2029
		ENVIRONMENTAL			
VARIOUS	POLLINATOR HABITAT RESTORATION & PRESERVATION	MISCELLANEOUS	\$500,000	STATE-WIDE	3 2024
		ENVIRONMENTAL			
VARIOUS	POLLINATOR HABITAT RESTORATION & PRESERVATION	MISCELLANEOUS	\$1,000,000	STATE-WIDE	2 2025-2029
		ENVIRONMENTAL			
VARIOUS	AERIAL SURVEYS	PRELIMINARY ENGINEERING	\$325,000	STATE-WIDE	3 2024
		MISCELLANEOUS IMPROVEMENTS			

Route / Street	Location	Improvements	Est. Cost	County		P Years
		TAMP Category			Past	Current
VARIOUS	AERIAL SURVEYS	PRELIMINARY ENGINEERING	\$650,000	STATE-WIDE	2	2025-2029
		MISCELLANEOUS IMPROVEMENTS				
VARIOUS	WETLAND SURVEYS	P.E. SURVEYS (PHASE I)	\$1,700,000	STATE-WIDE	3	2024
		ENVIRONMENTAL				
VARIOUS	WETLAND SURVEYS	P.E. SURVEYS (PHASE I)	\$3,400,000	STATE-WIDE	2	2025-2029
		ENVIRONMENTAL				
VARIOUS	WETLAND MONITORING	PRELIMINARY ENGINEERING	\$250,000	STATE-WIDE	3	2024
		ENVIRONMENTAL				
VARIOUS	WETLAND MONITORING	PRELIMINARY ENGINEERING	\$500,000	STATE-WIDE	2	2025-2029
		ENVIRONMENTAL				
VARIOUS	NOISE ANALYSIS CONSULTANT	PRELIMINARY ENGINEERING	\$100,000	STATE-WIDE	3	2024
		ENVIRONMENTAL				

Route / Street	Location	Improvements	Est. Cost	County	MYP Years
		TAMP Category			Past Current
VARIOUS	NOISE ANALYSIS CONSULTANT	PRELIMINARY ENGINEERING	\$200,000	STATE-WIDE	2 2025-2029
		ENVIRONMENTAL			
VARIOUS	VARIOUS ENGINEERING TASKS IN CENTRAL OFFICE	PRELIMINARY ENGINEERING	\$2,125,000	STATE-WIDE	3 2024
		MISCELLANEOUS IMPROVEMENTS			
VARIOUS	VARIOUS ENGINEERING TASKS IN CENTRAL OFFICE	PRELIMINARY ENGINEERING	\$4,250,000	STATE-WIDE	2 2025-2029
		MISCELLANEOUS IMPROVEMENTS			
VARIOUS	EQUAL EMPLOYMENT OPPORTUNITY	TRAINING	\$9,000,000	STATE-WIDE	3 2024
		MISCELLANEOUS IMPROVEMENTS			
VARIOUS	EQUAL EMPLOYMENT OPPORTUNITY	TRAINING	\$18,000,000	STATE-WIDE	2 2025-2029
		MISCELLANEOUS IMPROVEMENTS			
VARIOUS	ASBESTOS INSPECTION	HAZARDOUS MATERIAL PE	\$250,000	STATE-WIDE	3 2024
		ENVIRONMENTAL			

Route / Street	Location	Improvements	Est. Cost	County	MY	P Years
		TAMP Category			Pas	t Current
VARIOUS	ASBESTOS INSPECTION	HAZARDOUS MATERIAL PE	\$500,000	STATE-WIDE	2	2025-2029
		ENVIRONMENTAL				
VARIOUS	OPERATIONS VARIOUS CONSULTING TASKS	P.E. (CONSULTANT TSL)	\$600,000	VARIOUS	3	2024
		MISCELLANEOUS IMPROVEMENTS				
VARIOUS	OPERATIONS VARIOUS CONSULTING TASKS	P.E. (CONSULTANT TSL)	\$1,200,000	VARIOUS	1	2025-2029
		MISCELLANEOUS IMPROVEMENTS				
VARIOUS	TEST TRACK OPERATIONS	PRELIMINARY ENGINEERING	\$400,000	VARIOUS	2	2024
		MISCELLANEOUS IMPROVEMENTS				
VARIOUS	TEST TRACK OPERATIONS	PRELIMINARY ENGINEERING	\$800,000	VARIOUS	2	2025-2029
		MISCELLANEOUS IMPROVEMENTS				
VARIOUS	OUTDOOR ADVERTISING CONTROL CONSULTANT	P.E. PROJECT MANAGERS	\$2,000,000	STATE-WIDE	3	2024
		MISCELLANEOUS IMPROVEMENTS				

Route / Street	Location	Improvements	Est. Cost	County	MYP Years
		TAMP Category			Past Current
VARIOUS	OUTDOOR ADVERTISING CONTROL CONSULTANT	P.E. PROJECT MANAGERS	\$4,000,000	STATE-WIDE	2 2025-2029
		MISCELLANEOUS IMPROVEMENTS			
VARIOUS	BRIDGE PAINTING ENGINEERING	PRELIMINARY ENGINEERING CONSTRUCTION ENGINEERING	\$1,800,000	STATE-WIDE	3 2024
		MISCELLANEOUS IMPROVEMENTS			
VARIOUS	BRIDGE PAINTING ENGINEERING	PRELIMINARY ENGINEERING CONSTRUCTION ENGINEERING	\$1,800,000	STATE-WIDE	1 2025-2029
		MISCELLANEOUS IMPROVEMENTS			
VARIOUS	BRIDGE FABRICATION INSPECTION	CONSTRUCTION ENGINEERING	\$500,000	STATE-WIDE	3 2024
		MISCELLANEOUS IMPROVEMENTS			
VARIOUS	BRIDGE FABRICATION INSPECTION	CONSTRUCTION ENGINEERING	\$1,000,000	STATE-WIDE	2 2025-2029
		MISCELLANEOUS IMPROVEMENTS			
VARIOUS	BRIDGE PROJECTS MISCELLANEOUS (P.E. II)	P.E. (PHASE II)	\$5,000,000	STATE-WIDE	3 2024
		MISCELLANEOUS IMPROVEMENTS			

Route / Street	Location	Improvements	Est. Cost	County	MYP Y	
		TAMP Category			Past C	urrent
VARIOUS	BRIDGE PROJECTS MISCELLANEOUS (P.E. II)	P.E. (PHASE II)	\$10,000,000	STATE-WIDE	1 202	25-2029
		MISCELLANEOUS IMPROVEMENTS				
VARIOUS	ENGINEERING SERVICES FOR BUREAU OF RESEARCH	PRELIMINARY ENGINEERING	\$1,000,000	STATE-WIDE	3 2	2024
		MISCELLANEOUS IMPROVEMENTS				
VARIOUS	ENGINEERING SERVICES FOR BUREAU OF RESEARCH	PRELIMINARY ENGINEERING	\$2,000,000	STATE-WIDE	2 202	25-2029
		MISCELLANEOUS IMPROVEMENTS				
VARIOUS	PAVEMENT TESTING, ENGINEERING EVALUATIONS & PERFORMANCE MONITORING	CE QA/MATERIALS TESTING	\$1,000,000	STATE-WIDE	3 2	2024
		MISCELLANEOUS IMPROVEMENTS				
VARIOUS	PAVEMENT TESTING, ENGINEERING EVALUATIONS & PERFORMANCE MONITORING	CE QA/MATERIALS TESTING	\$2,000,000	STATE-WIDE	2 202	25-2029
		MISCELLANEOUS IMPROVEMENTS				
VARIOUS	RESERVE FOR EMERGENCIES & OTHER HIGHWAY NEEDS	EMERGENCY RESERVE	\$5,000,000	STATE-WIDE	5 2	2024
		MISCELLANEOUS IMPROVEMENTS				

Route / Street	Location	Improvements	Est. Cost	County	MYP Years
		TAMP Category			Past Current
VARIOUS	RESERVE FOR EMERGENCIES & OTHER HIGHWAY NEEDS	EMERGENCY RESERVE	\$10,000,000	STATE-WIDE	5 2025-2029
		MISCELLANEOUS IMPROVEMENTS			
VARIOUS	CHANGE ORDER RESERVE	MISCELLANEOUS	\$50,000,000	STATE-WIDE	5 <b>2024</b>
		MISCELLANEOUS IMPROVEMENTS			
VARIOUS	CONTRACT MAINTENANCE	CONTRACT MAINTENANCE STANDARD OVERLAY	\$56,300,000	STATE-WIDE	3 2024
		MISCELLANEOUS IMPROVEMENTS			
VARIOUS	CONTRACT MAINTENANCE	CONTRACT MAINTENANCE STANDARD OVERLAY	\$116,000,000	STATE-WIDE	2 2025-2029
		MISCELLANEOUS IMPROVEMENTS			

**STATEWIDE** 

FY 2024-2027

**PROPOSED LOCAL PROJECTS** 

Route / Street	Location	Improvements	Est. Cost	County	MY	P Years
		TAMP Category			Pas	t Current
VARIOUS	ADDITIONAL LOCAL STATE APPROPRIATION	MISCELLANEOUS PROJECTS	\$30,288,000		4	2024
		MISCELLANEOUS IMPROVEMENTS				
VARIOUS	ADDITIONAL LOCAL STATE APPROPRIATION	MISCELLANEOUS PROJECTS	\$150,000,000		3	2025-2029
		MISCELLANEOUS IMPROVEMENTS				
VARIOUS	HIGHWAY SAFETY IMPROVEMENT PROGRAM PROJECTS (LOCAL)	SAFETY IMPROVEMENTS	\$34,053,000	STATE-WIDE	4	2024
		SAFETY				
VARIOUS	HIGHWAY SAFETY IMPROVEMENT PROGRAM PROJECTS (LOCAL)	SAFETY IMPROVEMENTS	\$106,701,000	STATE-WIDE	3	2025-2029
		SAFETY				
VARIOUS	ENHANCEMENT PROJECTS (LOCAL)	MISCELLANEOUS PROJECTS	\$79,709,000	STATE-WIDE	4	2024
		MISCELLANEOUS IMPROVEMENTS				
VARIOUS	TMA PORTION OF TAP (LOCAL)	MISCELLANEOUS PROJECTS	\$25,500,000	STATE-WIDE	2	2024
		MISCELLANEOUS IMPROVEMENTS				

Route / Street	Location	Improvements	Est. Cost	County		P Years
		TAMP Category			Pas	t Current
VARIOUS	ENHANCEMENT PROJECTS (LOCAL)	MISCELLANEOUS PROJECTS	\$246,292,000	STATE-WIDE	3	2025-2029
		MISCELLANEOUS IMPROVEMENTS				
VARIOUS	TMA PORTION OF TAP (LOCAL)	MISCELLANEOUS PROJECTS	\$76,500,000	STATE-WIDE	2	2025-2029
		MISCELLANEOUS IMPROVEMENTS				
VARIOUS	SAFE ROUTES TO SCHOOLS PROGRAM	MISCELLANEOUS	\$3,750,000	STATE-WIDE	4	2024
		MISCELLANEOUS IMPROVEMENTS				
VARIOUS	SAFE ROUTES TO SCHOOLS PROGRAM	MISCELLANEOUS	\$11,250,000	STATE-WIDE	3	2025-2029
		MISCELLANEOUS IMPROVEMENTS				
VARIOUS	STATE PARK PROJECTS	PAVING	\$9,250,000	STATE-WIDE	4	2024
		MISCELLANEOUS IMPROVEMENTS				
VARIOUS	STATE PARK PROJECTS	PAVING	\$27,750,000	STATE-WIDE	3	2025-2029
		MISCELLANEOUS IMPROVEMENTS				

Route / Street	Location	Improvements	Est. Cost	County		P Years
		TAMP Category			Past	Current
VARIOUS	STATE PARK PROJECTS	P.E. (PHASE I) P.E. (PHASE II)	\$750,000	STATE-WIDE	4	2024
		MISCELLANEOUS IMPROVEMENTS				
VARIOUS	STATE PARK PROJECTS	P.E. (PHASE I) P.E. (PHASE II)	\$2,250,000	STATE-WIDE	3	2025-2029
		MISCELLANEOUS IMPROVEMENTS				
VARIOUS	HIGHWAY-RAILROAD CROSSINGS (LOCAL)	RR CROSSING IMPROVEMENT	\$6,815,000	STATE-WIDE	4	2024
		MISCELLANEOUS IMPROVEMENTS				
VARIOUS	HIGHWAY-RAILROAD CROSSINGS (LOCAL)	RR CROSSING IMPROVEMENT	\$20,352,000	STATE-WIDE	3	2025-2029
		MISCELLANEOUS IMPROVEMENTS				
VARIOUS	LOCAL TRUCK ACCESS ROUTE PROGRAM (TARP)	MISCELLANEOUS	\$7,000,000	STATE-WIDE	4	2024
		REHABILITATION - PAVEMENTS				
VARIOUS	LOCAL TRUCK ACCESS ROUTE PROGRAM (TARP)	MISCELLANEOUS	\$21,000,000	STATE-WIDE	3	2025-2029
		REHABILITATION - PAVEMENTS				

Route / Street	Location	Improvements	Est. Cost	County	MY	P Years
		TAMP Category			Pas	t Current
VARIOUS	BLR&S MANUAL UPDATE & VARIOUS ENGINEERING TASKS	PRELIMINARY ENGINEERING	\$500,000	STATE-WIDE	4	2024
		MISCELLANEOUS IMPROVEMENTS				
VARIOUS	BLR&S MANUAL UPDATE & VARIOUS ENGINEERING TASKS	PRELIMINARY ENGINEERING	\$1,500,000	STATE-WIDE	3	2025-2029
		MISCELLANEOUS IMPROVEMENTS				
VARIOUS	ENVIRONMENTAL SURVEYS FOR LOCAL AGENCIES	P.E. SURVEYS (PHASE I)	\$700,000	STATE-WIDE	4	2024
		MISCELLANEOUS IMPROVEMENTS				
VARIOUS	ENVIRONMENTAL SURVEYS FOR LOCAL AGENCIES	P.E. SURVEYS (PHASE I)	\$2,100,000	STATE-WIDE	3	2025-2029
		MISCELLANEOUS IMPROVEMENTS				
VARIOUS	ARCHAEOLOGICAL SURVEYS FOR LOCAL AGENCIES	P.E. SURVEYS (PHASE I)	\$2,050,000	STATE-WIDE	4	2024
		MISCELLANEOUS IMPROVEMENTS				
VARIOUS	ARCHAEOLOGICAL SURVEYS FOR LOCAL AGENCIES	P.E. SURVEYS (PHASE I)	\$6,150,000	STATE-WIDE	3	2025-2029
		MISCELLANEOUS IMPROVEMENTS				

Route / Street	Location	Improvements	Est. Cost	County	MYP Years
•		TAMP Category		•	Past Current
VARIOUS	ECONOMIC DEVELOPMENT PROJECTS (LOCAL)	NEW CONSTRUCTION RECONSTRUCTION	\$10,000,000	STATE-WIDE	4 2024
		MISCELLANEOUS IMPROVEMENTS			
VARIOUS	ECONOMIC DEVELOPMENT PROJECTS (LOCAL)	NEW CONSTRUCTION RECONSTRUCTION	\$30,000,000	STATE-WIDE	3 2025-2029
		MISCELLANEOUS IMPROVEMENTS			